Planting Your Living Shoreline Project

Paul Silva Natural Resource Specialist Coastal Fisheries Texas Parks & Wildlife Department



What is a Living Shoreline?

Living shoreline is a broad term that encompasses a range of shoreline stabilization techniques along estuarine coasts, bays, sheltered coastlines, and tributaries. A living shoreline has a footprint that is made up mostly of native material. It incorporates vegetation or other living, natural "soft" elements alone or in combination with some type of harder shoreline structure (e.g. oyster reefs or rock sills) for added stability. Living shorelines connect the land and water to stabilize the shoreline, reduce erosion, and provide ecosystem services, like valuable habitat, that enhances coastal resilience.

What are Ecosystem Services



LIVING SHORELINES SUPPORT RESILIENT COMMUNITIES

Living shorelines use plants or other natural elements—sometimes in combination with harder shoreline structures—to stabilize estuarine coasts, bays, and tributaries.



One square mile of salt marsh stores the carbon equivalent of 76,000 gal of gas annually.



Marshes trap sediments from tidal waters, grow in elevation as sea level rises.



Living shorelines improve water quality, provide allowing them to fisheries habitat, increase biodiversity, and promote recreation.

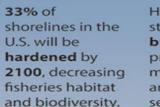


Marshes and oyster reefs act as natural barriers to waves, 15 ft of marsh can absorb 50% of incoming wave energy.



Living shorelines are more resilient against storms than bulkheads.







Hard shoreline structures like **bulkheads** prevent natural marsh migration and may create seaward erosion.

The National Centers for Coastal Ocean Science | coastalscience.noaa.gov Some graphics courtesy of the Integration and Application Network, University of Maryland Center for Environmental Science (ian.umces.edu/symbols/

Living Shoreline Options

Dagger Island – Redfish Bay

Permitting

Permit approval and legal compliance: Compliance with all federal, state, and local <u>laws, regulations, and</u> <u>permits</u> for proposed restoration activities must be ensured prior to implementation.

Depends on the size and location of living shoreline

- US Army Corps of Engineers
 - Nationwide 13, 27 and 54
 - Individual
- Texas General Land Office-Lease of state land
- Texas Parks and Wildlife Department
 - Introduction of Fish, Shellfish and Aquatic Plants
 - Aquatic Resources Relocation Permit
 - Sand, gravel and Marl permit

TPWD highly recommends coordinating with adjacent landowners.

TPWD Permits

 <u>Permit to Introduce Fish, Shellfish or Aquatic Plants into Public Waters</u> (Introduction Permit): a permit is required to place or stock any fish, shellfish or aquatic plant into state waters.

		Permit to Introduce tic Plants into Public		lish or	(No Fee Required
For	assistance completing	this form, please call 512-389-47	42 or email IFperm	its@tpwd.tex	as.gov.
at least 3 before applic If you have not	0 days before the prop ation submission is re-	onsidered unless fully completed , bosed introduction. Consultation w quired for aquatic resource reloca al biologist, please call or email the	ith local or regional tions and recomme	fisheries bio nded for all a	logists pplicants.
Effective Septemb enforcement under	ber 1, 2015, Texas Parks	a & Wildlife is required to collect Social e, Section 231.302 and Federal Statut			
Name:		Soci	al Security #:		
Address:					
	Street	City		State	Zip
PUBLIC WAT	ER WHERE ORGA	INISMS WILL BE INTRODUCE	ED (address or G	PS coordina	ates):
PUBLIC WAT	ER WHERE ORGA	NISMS WILL BE INTRODUCI	ED (address or G	PS coordina (YYYY) _/	ites): /
EXPECTED D For relocations WHAT IS THE Fish Stocki Other – Ple	ER WHERE ORGA	NISMS WILL BE INTRODUCE	ED (address or G	PS coordina	ites): /
EXPECTED D For relocations WHAT IS THE Fish Stocki Other – Ple SPECIES TO	ER WHERE ORGA	NISMS WILL BE INTRODUCI CTION:	ED (address or G	PS coordina (YYYY) // Rese is question)	ites): /
EXPECTED D For relocations WHAT IS THE Fish Stocki Other – Ple SPECIES TO	ER WHERE ORGA	NISMS WILL BE INTRODUCI CTION:	ED (address or G (MM / DD) he activity? he Relocation	PS coordina (YYYY) // Rese is question)	ites): /
PUBLIC WAT EXPECTED D For relocations WHAT IS THE Fish Stocki Other – Ple SPECIES TO Com	ER WHERE ORGA	NISMS WILL BE INTRODUCI CTION:	ED (address or G (MM / DD) he activity? he Relocation	PS coordina (YYYY) // Rese is question)	ites): /
PUBLIC WAT EXPECTED D For relocation WHAT IS THE Fish Stocki Other – Ple SPECIES TO Com 1)	ER WHERE ORGA	NISMS WILL BE INTRODUCI CTION:	ED (address or G (MM / DD) he activity? he Relocation	PS coordina (YYYY) // Rese is question)	ites): /

Common Name	Scientific Name	Number	Size
5)			
6)			
7)			
8)			
6)			
5. SOURCE OF ORGANISMS:			
7. COMMENTS:			
B. AFFIDAVIT: I certify that			
(1) all the information provided ab			
(2) that I have received and read (31 TAC Ch. 57C:			
http://texreg.sos.state.tx.us/public	c/readtac\$ext.ViewTAC?tac_view	=5&ti=31&pt=2&ch=57&sch=	=C&rl=Y).
I understand that under Texas Pe	enal Code §37.10, it is a felony to	make a false statement on t	his form.
Signature of Applica	ant	Date	
	ase return completed application		
	Permit Coordinator, Inland Fisheri exas Parks and Wildlife Departm		
	4200 Smith School Road		
	Austin, Texas 78744		
	ur request more efficiently, you		lications
IPp	ermits@tpwd.texas.gov or fax t	0. 012-389-4405	
xas Parks and Wildlife Department mainta	the later of the second s	and think from an and a second second	



TPWD Permits

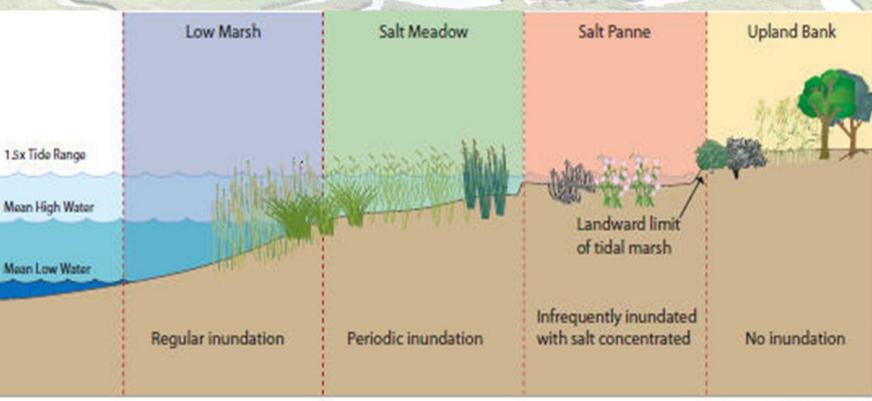
- <u>Aquatic Resources Relocation Permit</u>: permit required to relocate organisms (fish, mussels, shellfish) due to impacts from construction or maintenance project that require temporary diversion of water from streams, ponds, lakes, stilling basins, flood control structures or bays.
- Sand, Gravel, Shell or Marl Permit:

Required if project would disturb or take the bed materials of a perennial stream, or if the stream bed is more than 30 feet wide between the banks.

Plant Considerations Using your site analysis, determine what type of environment/environments you want create:

Submerged and Intertidal

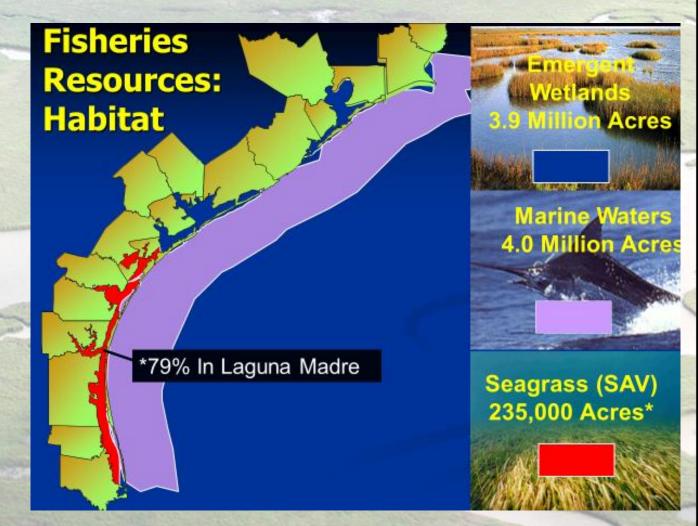
- Coastal marsh
- Seagrass
- Tidal flat
- Oyster



Plant depictions courtery of IAN symbol library

Submerged Aquatic Vegetation (SAV)

Submerged marine flowering plant which means that it can produce a new plant from a seedling. Pollen and fruit created by different flowers are released into the water where they will unite with pollen and fruit from other seagrass pants. They can also expand through the growth of their rhizomes



Submerged Aquatic Vegetation (SAV)



Turtle Grass (Thalassia testudinum)




Shoal Grass (Halodule wrightii)

Manatee Grass (Syringodium filiforme)



Widgeon Grass (Ruppia maritima)



Star Grass (Halophila engelmannii)

Low Marsh Plants

The low marsh area is flooded daily during high tides. This marsh zone traps sediment and provides important aquatic habitat for small fishes and crabs while it is flooded. During low tides, the low marsh zone is exposed which provides access to food and cover for wetland and terrestrial animals.



Spartina alterniflora Smooth Cordgrass



Juncus roemerianus Black needlerush Bolboschoenus robustus Saltmarsh bulrush



Avicennia germinans Black Mangrove

High Marsh Plants

The high marsh area is only flooded during extreme high tides and storm events. This marsh zone provides valuable storm protection and provides a buffer to intercept and filter stormwater runoff and groundwater flowing from the adjacent upland. There is greater plant diversity in this zone compared to the low marsh due to less flooding.



Salicornia spp. Glasswort



Distichlis littoralis Shoregrass



Batis maritima Saltwort



Iva frutescens Marsh elder Disticulis spicata Seashore saltgrass



Borrichia frutescens Sea Oxeye Daisy

Planting Methodology

Harvesting

- 1. Notify TPWD of harvest activity
- 2. Stake out harvest site with pvc or wood stakes
- Remove one 15 cm (6 inch) diameter plug per one square meter within the borrow area. (post-hole digger, coring tool, sharpshooter shovel)
 Place plug in container to transport, keep plug moist and out of direct sunlight
- 5. Transport to planting site

Planting Methodology

Planting

- 1. Notify TPWD of planting activities
- 2. Mark planting area with pvc or wood stakes
- 3. Confirm elevations are acceptable for survival success
- 4. Excavate hole to same depth as harvest site (plugging or coring tool)
- 5. Insert sprig into hole and pack soil around stem.
- 6. Planting on 3-foot centers is most common interval
- 7. Optimum planting period is between March and May
- 8. Monitor after 60-days, 6 months, 1 year then annually

Where Do I Acquire Plants

- Commercial Nurseries
 - Private Land
 - Navigation Districts
 - State Owned Land
- Ask the local contractors

Costs

- Varies on several aspects of the "living shoreline"
 - Type of shoreline created
 - Size of project
 - Location and ease of access
 - Sediment
 - Types and diversity of plants
 - "no-cost" or purchased plants
 - Monitoring requirements
 - "self built" or contractors

Costs

- Construction can cost up to \$5,000 per linear foot
- Annual maintenance is typically less than \$100 per linear foot

In general, the more natural the shoreline the cheaper it is*:

- Smooth Cordgrass \$1-2/ft
- Recycled oyster bags \$75/ft
- Granite rock \$125-350/ft
- Bulkheads \$125-500/ft
- Rip Rap revetment \$18-35/cu yd

*Does not include engineering or installation costs

Funding Sources

National Fish & Wildlife Foundation	Texas Parks & Wildlife Dept
Environmental Protection Agency	Texas Parks & Wildlife Foundation
NOAA/NMFS • CZMA • CZMERR • OCM	 Texas General Land Office CMP CEPRA CIAP
N. American Wetland Conservation Act	Conservation Groups CCA/BCT DU
CBBEP/GBF/SAB	Sea Grant

Information Sources

- Federal and Stage Agencies
 - NOAA, NMFS, USFWS
 - TPWD, TGLO, TCEQ, Sea Grant
- Non-governmental Entities
 - Coastal Bend Bays Foundation, Galveston Bay Foundation
 - Universities
- Environmental Groups
 - CCA, SEA, Sierra Club, International Whooping Crane Foundation
- Environmental Contractors https://www.swg.usace.army.mil/Portals/26/docs/regulatory/Env %20Consultant%20List%20August%202020.pdf?ver=2020-08-20-102405-447

Questions??? Paul Silva Natural Resource Specialist Coastal Fisheries Texas Parks & Wildlife Department 361-825-3204 paul.silva@tpwd.Texas.gov

