Coastal Bend Bays & Estuaries Program

Protecting and Restoring the Bays & Estuaries of the Texas Coastal Bend



Rosario Martinez Senior Project Manager rmartinez@cbbep.org

Coastal Bend Bays & Estuaries Program

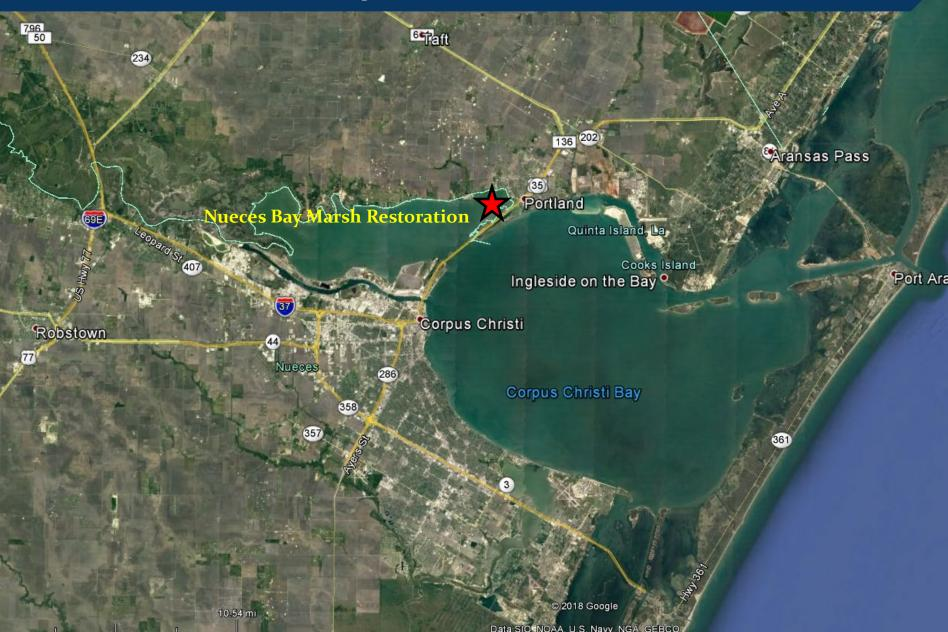
Coastal Bend Bays & Estuaries Program is dedicated to protecting and restoring the health and productivity of the bays and estuaries in the Texas Coastal Bend, while supporting continued economic growth and public use of the bays.

- Local non-profit 501(c)(3)
 Established in 1999
- Non-regulatory, voluntary partnership effort



Priorities





•160 acre marsh created

- Multiple partners
- Volunteers

Funding Source	Funding
	Amount
Coastal Conservation Association	\$24,000
GLO Coastal Impact Assistance Program	\$2,339,000
GLO Coastal Management Program	\$1,066,798
GLO Coastal Erosion Planning Response Act	\$475,000
Environmental Protection Agency	\$97,097
Hollomon Price Foundation	\$20,000
Texas Commission on Environmental Quality	\$799,925
USFWS Coastal Program	\$50,000
USFWS American Recovery and	\$455,000
Reinvestment Act	
Total	\$5,326,820







Placement of Rock Along Outer Berm
Completed in January 2014








• *Spartina alterniflora* planted along length of berm





April 2019
Oysters found along entire length of berm





Copano Bay

ayside

188

81

NOAA, U.S. Navy, NGA, GEBCO

202)

136

361

Bayside Living Shoreline

Aransas Bay

3036

8 mi

- Installation of a wave break
- Spartina alterniflora planting


Me We a way the fill

E ie

• Completed in 2003



Observations in 2010 *Spartina alterniflora* expanded



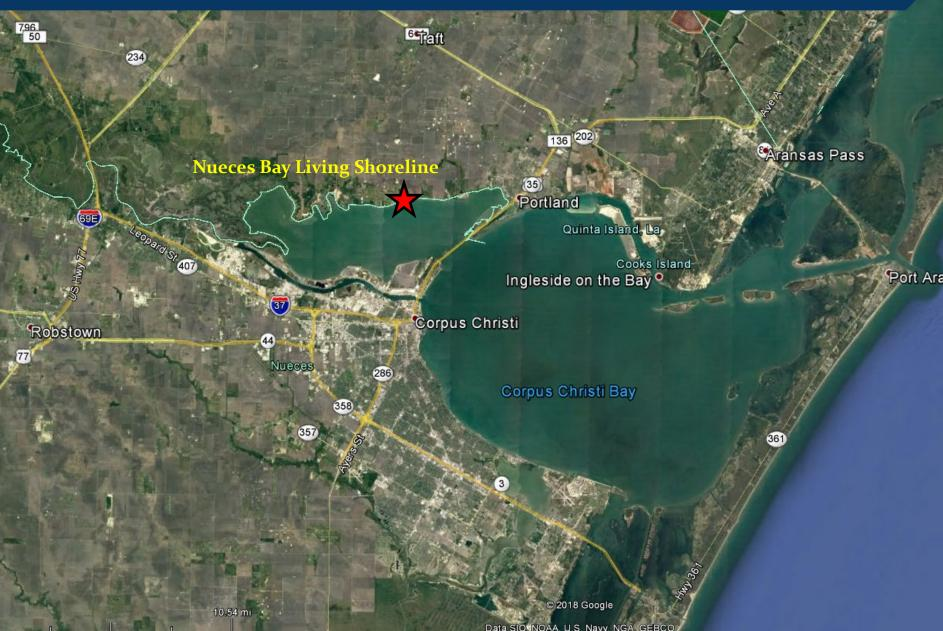








Nueces Bay Living Shoreline



Nueces Bay Living Shoreline, TX

Planted *Spartina alterniflora*Completed in 2003





Nueces Bay Living Shoreline, TX

• Google Earth Image 2004




• Google Earth Image 2011



Portland, Nueces Bay, TX

Observations in July 2019Well Established Vegetation





Loyola Beach, Kleberg County, TX

Neubauer Rock

Kleberg

Lovola Beach Living Shorelin

Sarita

Bishop

28 Riviera

77

Baffin Bay

Google Earth

© 2018 Google Data SIO, NOAA, U.S. Navy, NGA, GEBCO

^{fung Ave} Kingsville

OL BUS 77B

Rock Island

South E

Loyola Beach, Kleberg County, TX

150 Feet of Living Shoreline
Erosion rate of 1.1 ft/yr
Rock, Filter Fabric, Fill Material, Native Vegetation






Seashore Dropseed (*Sporobolus virginicus*)
Gulf Cordgrass (*Spartina spartinae*)
Completed in 2003

Loyola Beach, Kleberg County, TX

Observations in July 2019Well Established Vegetation





Contact Information

(361) 336-0304 rmartinez@cbbep.org info@cbbep.org

Stay Connected www.cbbep.org

You Tube Check us out and Subscribe!



CONTACT INFORMATION

Kiersten Stanzel Director of Partnerships

Coastal Bend Bays & Estuaries Program 615 N. Upper Broadway Suite 1200 Corpus Christi, TX 78401

Phone: 361-336-0315 Email: kstanzel@cbbep.org

I would like to stay up-to-date on CBBEP's conservation efforts. Please sign me up for CBBEP's e-newsletters.

Email

Coastal Bend Bays & Estuaries Program is a 501(c)(3) organization. CBBEP's Federal Tax ID number is 74-2924909. I am interested in learning more about ...

Coastal Bird Program
Environmental Educational Programs
Land Conservation Program

Water Quality Projects

Habitat Restoration

Recreation & Public Access Projects

I would like to get involved in the following ways ...

Volunteer with:

Coastal Bird Program

Environmental Education Program

Trash Cleanups and Other Special Events

Spread the word

Donate

The best way to follow up with me is by ...

Email: _____