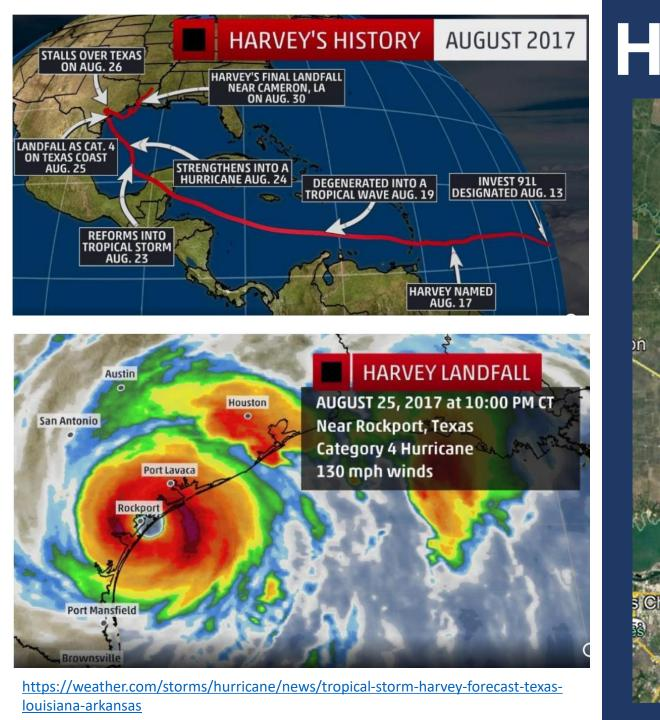


Hurricane Harvey & Living Shorelines Resilience

Kristin Hames, Natural Resource Specialist GLO

Texas General Land Office • George P. Bush, Commissioner



Texas General Land Office Harvey George P. Bush, Commissioner Woodsboro Copano Bay Copaño 2 Ridge Aransas Aransas Bay Rockport Taft Aransas Pass

Portland

Port Aransas

Christic Corpus Christi

Corpus Christi Bay Data SIO, NOAA, U.S. Navy, NGA, GEBCO

(1)3

Driscoll Rooke Covenant Park

Bayside, TX

The park had lost a significant portion of its shoreline due to erosion. This land loss was endangering the park, public fishing pier, road, and nearby houses. The Copano Bay Soil and Water Conservation District (**CCBSWCD**) worked with Coastal Bend Bays and Estuaries Program (**CBBEP**) to create a hybrid living shoreline project comprised of:

- Gently grade the eroding bluff
- Install articulated mat ~500 ft
- Build a sheet pile breakwater ~ 500 ft
- Plant Spartina alterniflora
- Project size ~25,500 square feet (0.59 acres)

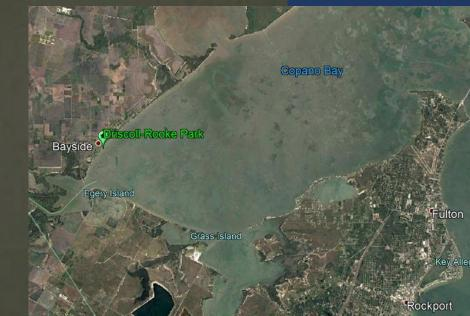


02/25/2020



Google Earth aerial of storm damage 08.29.2017

4 days after landfall



https://oklahoman.com/gallery/6037159/flooding-and-damage-from-tropical-storm-harvey





08/25/2017 Harvey



09/20/2017 (After)

Copano Ridge 2 Rockport, TX

This project was constructed to protect existing bulkheads and upland residential lots from erosion caused by high wave energy and to provide marsh habitat. Breakwaters were installed to protect the existing and newly planted marsh vegetation. Over time, oysters have colonized the breakwaters, contributing to the ecosystem's habitat and the structure's overall effectiveness.

- Existing bulkhead
- Rock rubble breakwater: 1,570 linear feet
- *Spartina alternifora* planted: 13,068 square feet (0.3 acres)
- Project size ~108,340 square feet (2.49 acres)



NOAA overflight aerial of storm damage 08.27.2017

Copano Village

Rockport

Copano Ridge 2 💡

2 days after landfall

Ľ

Bayside

Esri Community Maps Contributors, Texas Parks & Wildlife, BuildingFootprintUSA, Esri, H

Texas General Land Office George P. Bush, Commissioner










2017

08/25/2017


Harvey



09.29.2017 (After)



Harvey



01.31.2020 (After – Google Earth imagery)

01.02.2017 (Before – Google Earth imagery)



Present day – projects show expanding or stable *Spartina alterniflora* growth, all project components remain intact and functional

Copano Ridge 2, Rockport TX 02/2<u>5/2020</u>

Driscoll Rooke Covenant Park, Bayside TX 02/25/2020



Texas General Land Office George P. Bush, Commissioner

