Action Plan

Grantee: Texas - GLO

Grant: P-17-TX-48-HIM1

Status:	Reviewed and Approved			
Grant Number	LOCCS Authorized Amount	Grant Award Amount	Estimated PI/RL Funds	Total Budget
B-17-DM-48-0001	\$ 5,024,215,000.00	\$ 5,024,215,000.00	\$ 9,102,029.81	\$ 5,033,317,029.81
B-18-DP-48-0001	\$ 652,175,000.00	\$ 652,175,000.00	\$ 0.00	\$ 652,175,000.00
<u>Total:</u>	\$ 5,676,390,000.00	\$ 5,676,390,000.00	\$ 9,102,029.81	<u>\$ 5,685,492,029.81</u>

Funding Sources

No Funding Sources Found

Narratives

Disaster Damage:

In 2017, communities that had not yet had a chance to fully recover from the 2015 and 2016 floods were impacted again. Hurricane Harvey, a regenerated tropical depression, made landfall on August 25, 2017, as a Category 4 hurricane, bringing with it extreme wind gusts and, in some places, up to 60 inches of rain in 5 days. The hurricane caused catastrophic flooding and at least 82 human fatalities,due in part to the weather system stalling over the Texas coast. The windspeeds recorded over South Texas may have been underestimated, especially near the coast and close to the eyewall of Hurricane Harvey, as many observation stations were disabled prior to landfall of the eye of the hurricane; however, a peak wind gust of 150 mph was reported near Rockport.

Hurricane Harvey made landfall twice and is viewed by many as three separate events: the initial landfall in Aransas County; unprecedented rainfall in the Houston metroplex and surrounding areas; and the second landfall on August 29, 2017, in southeast Texas near the cities of Orange, Beaumont, and Port Arthur. These events caused not only wind damage but also widespread flooding.

The 49 CDBG-DR eligible counties affected by Hurricane Harvey cover 15 percent or 39,496 square miles of land area in the state and contain approximately 32 percent of the state's population. The land area affected is roughly the size of the state of Kentucky.7 Nearly 8.9 million Texans live in the affected counties.

The two catastrophic characteristics of Hurricane Harvey: (1) hurricane-force winds and (2) a slow-moving storm bringing historic rainfall and flooding.

By the time the rain stopped, Hurricane Harvey had dumped almost a year's worth of rainfall in just a few days. So much rain fell during the hurricane that the National Weather Service had to update the color charts on their graphics in order to effectively map it. Two additional shades of purple were added to represent rainfall totals for 20-30 inches and "greater than 40 inches" ranges.



Recovery Needs:

Recognizing the state's long and well-documented history of flooding, hurricanes, wildfires, and droughts, as well as its ongoing efforts to mitigate future disaster effects in its most vulnerable Page 17 of 213 areas, the GLO continues its commitment to rebuilding while prioritizing resiliency. In assessing unmet needs, it is important to consider the additional costs of safeguarding housing and community infrastructure investments from future disasters. As such, Texas will not only assess projects and consider state-run programs that replace or repair lost property but will also seek to invest resources in efforts that promise to mitigate damage from a wide range future disaster types. Although this can increase costs initially, mitigating efforts can greatly reduce the cost of future damages by a ratio of 6:1. The success of this long-term recovery practice was seen firsthand during Hurricane Harvey. Resilient-enhanced projects from previous CDBG-DR efforts suffered less damage from Hurricane Harvey: construction projects designed to prevent future flooding, mitigate further loss, and decrease evacuation times.

Single family home resiliency solutions are expected to add approximately 10 to 15 percent to the total cost per home; multi-family resiliency solutions add 15 to 20 percent to the total cost per project; and infrastructure resiliency solutions add 15 to 20 percent to the total cost per project. Resiliency solutions are varied and dependent on the respective area's Threat and Hazard Identification and Risk Assessment (THIRA).

Single family home resiliency solutions may include elevating the first floor of habitable area; breakaway ground floor walls; reinforced roofs; storm shutters; use of ENERGY STAR appliances and fixtures; and mold and mildew resistant products. Multi-family resiliency solutions include elevation; retention basins; fire-safe landscaping; firewalls; and landscaped floodwalls.

Buyout programs support hazard mitigation, floodplain management goals, and resiliency by removing homeowners from the floodplain, thus eliminating vulnerability to future flooding situations. After homes are purchased, the structures are demolished or relocated. The land reverts to a natural floodplain, converts into a retention area, or is retained as green space for recreational purposes. The buyout option serves multiple objectives and provides a resiliency option versus rebuilding within a floodplain. Buyouts help prevent repetitive loss and extreme risk to human health and safety. Buyouts conducted sooner rather than later prevent homeowners from making repairs and investing funds in properties that they then may not want to sell.

Project Summary

Project #	Project Title	Grantee Activity #	Activity Title	Grantee Program
0001	Administration	ADMIN[INF PD HOLDING]	Administration	
		ADMIN[LBAP PD HOLDING]		
		ADMINISTRATION		
		HCADMIN_DA_NA_19-147- 002-B490 HouADMIN_DA_NA_21-134-	HOLL Administration	
		000-C788	HOO Administration	
0002	Planning	HCPLAN_DA_NA_19-147- 002-B490	Harris County Planning	
		HouPLN_DA_NA_21-134- 000-C788	HOU Planning	
		PLANNING	State Planning	
		Planning[H5b]_20-152-000- C177_TexasA&MUniversity	Planning	
		Planning[H5b]_20-165-000- C238_TexasA&MUniversity		
		Planning[H5b]_21-245-000- D081_TexasA&MUniversity		
		Planning[H5b]_21-245-000- D082_TexasA&MUniversity		
		Planning[H5b]_22-093-000- D262_TexasA&MUniversit		



HouBP_DA_LMI_21-134-000- HOU Buyout

C788_ACQ

HouBP_DA_LMI_21-134-000- HOU Relocation Assistance

C788 RA

HouERP_DA_LMI_21-134-

HOU Economic Revitalization

000-C788 HouHBAP-2_DA_LMI_21-**HOU Homebuyer Assistance**

134-000-C788

HouHBAP-2_DA_UN_21-

134-000-C788

HouHBAP_DA_LMI_21-134- HOU Homebuyer Assistance

000-C788

HouHBAP_DA_UN_21-134-

000-C788

HouHoAP[CM]_DA_LMI_21- HOU HAP City Managed Rehab. and Recon.

134-000-C788 HouHoAP[CM]_DA_UN_21-

134-000-C788

HouHoAP[Reimb]_DA_LMI_2 HOU HAP Reimbursement

1-134-000-C788

HouHoAP[Reimb]_DA_UN_2

1-134-000-C788

HouMFRP_DA_LMI_21-134- HOU Multifamily Rental

000-C788

HouPS_DA_LMI_21-134-000- HOU Public Services

C788

HouSFDP_DA_LMI_21-134-

000-C788 HouSRP_DA_LMI_21-134**HOU Single Family** Development HOU Small Rental

000-C788

HCARP_DA_LMI_19-147-

002-B490

HCARP_DA_LMI_19-147-

002-B490_PS

HCBP_DA_LMH_19-147-

HC Buyout & Acquisition

002-B490 HA

HCBP_DA_LMHI_19-147-

002-B490_HI

HCBP_DA_LMI_19-147-002-

B490_ACQ

HCBP_DA_LMI_19-147-002-B490 RA

HCBP_DA_UN_19-147-002-

B490 HI HCComBP_DA_LMI_19-147- HC Commercial Buyout

002-B490_ACQ

HCComBP_DA_LMI_19-147-

002-B490_RA

HCCompApp_DA_LMI_19-

147-002-B490_F&D

HCCompApp_DA_LMI_19-

147-002-B490_PF

HCCompApp_DA_LMI_19-147-002-B490_PS

HCCompApp_DA_LMI_19-

147-002-B490_SF

HCCompApp_DA_UN_19-

147-002-B490_F&D

HCHAP_DA_LMI_19-147-

002-B490

HCHAP_DA_LMI_19-147-

002-B490_PS

HCHAP_DA_UN_19-147-

002-B490

HCHAP_DA_UN_19-147-

002-B490_PS

HCHRP_DA_LMI_19-147-

002-B490

HCHRP_DA_UN_19-147-

3

002-B490

HC Affordable Rental Program

Flood and Drainage Facilities

Public Facilities

Public Services

Sewer Facilities

Flood and Drainage

HC HAP

HC Reimbursement



0004

Harris County

		HCMOD_DA_LMI_19-147- 002-B490_F&D	Flood and Drainage Facilities
		HCMOD_DA_LMI_19-147-	Public Facilities
		002-B490_PF HCMOD_DA_LMI_19-147-	Sewer Facilities
		002-B490_SF HCMOD_DA_UN_19-147-	Flood and Drainage
		002-B490_F&D HCMOD_DA_UN_19-147-	Public Facilities
		002-B490_PF	
		HCPS_DA_LMA_19-147-002- B490	
		HCPS_DA_LMI_19-147-002- B490	Public Services
		HCSFNC_DA_LMI_19-147- 002-B490	HC Single Family New Construction
0005	Homeowner Assistance Program	HAP[AACOG]_SMID_LMI	HAP - AACOG
		HAP[AACOG]_SMID_UN	
		HAP[BVCOG]_SMID_LMI	HAP - BVCOG
		HAP[BVCOG]_SMID_UN	
		HAP[CAPCOG]_HMID_LMI	HAP - CAPCOG
		HAP[CAPCOG]_SMID_LMI	
		HAP[CAPCOG]_SMID_UN	
		HAP[CBCOG]_HMID_LMI	HAP - CBCOG
		HAP[CBCOG]_HMID_UN	
		HAP[CBCOG]_SMID_LMI	
		HAP[CBCOG]_SMID_UN	HAD DETCOC
		HAP[DETCOG]_HMID_LMI	HAP - DETCOG
		HAP[DETCOG]_HMID_UN HAP[DETCOG]_SMID_LMI	
		HAP[DETCOG]_SMID_UN	
		HAP[GCRPC]_HMID_LMI	HAP - GCRPC
		HAP[GCRPC]_HMID_UN	17.1 GOIN G
		HAP[GCRPC]_SMID_LMI	
		HAP[GCRPC]_SMID_UN	
		HAP[HGAC]_HMID_LMI	HAP - HGAC
		HAP[HGAC]_HMID_UN	
		HAP[HGAC]_SMID_LMI	
		HAP[HGAC]_SMID_UN	
		HAP[SETRPC]_HMID_LMI	HAP - SETRPC
		HAP[SETRPC]_HMID_UN	
0006	Local Infrastructure Program	INF_HMID_LMHI_20-065- 092-C257_FortBendCounty	Acquisition - Housing Incentives
		INF_HMID_LMI_20-065-001-	Street Improvements
		B947_Galveston INF_HMID_LMI_20-065-003-	Sewer Facilities
		B965_Liberty INF_HMID_LMI_20-065-004-	
		B995_Sinton	Flood and Dusinger Facility
		INF_HMID_LMI_20-065-006- C004_GalvestonCounty	riood and Drainage Facilities
		INF_HMID_LMI_20-065-007- C010_ChambersCounty	Sewer Facilities
		INF_HMID_LMI_20-065-008- C011_lowaColony	Flood and Drainage Facilities
		4	

INF_HMID_LMI_20-065-009-C022_Cleveland_F&D INF HMID LMI 20-065-009- Sewer Facilities C022_Cleveland_SF INF_HMID_LMI_20-065-010-C027_Conroe INF_HMID_LMI_20-065-013- Street Improvements C049_JasperCounty INF_HMID_LMI_20-065-014- Sewer Facilities C053_Shepherd INF HMID LMI 20-065-017-C058_Anahuac INF_HMID_LMI_20-065-018- Street Improvements C064_PolkCounty INF_HMID_LMI_20-065-022-C079 EastBernard INF_HMID_LMI_20-065-024- Sewer Facilities C083_Angleton INF_HMID_LMI_20-065-025-C086_Mathis INF_HMID_LMI_20-065-026- Flood and Drainage Facilities C093_SantaFe_F&D INF_HMID_LMI_20-065-026- Street Improvements C093_SantaFe_SI INF_HMID_LMI_20-065-027-C092_Nome INF_HMID_LMI_20-065-028- Water Facilities C091_FayetteCounty INF_HMID_LMI_20-065-029- Flood and Drainage Facilities C096 Dickinson INF_HMID_LMI_20-065-030-C097_Columbus INF_HMID_LMI_20-065-031-C101 Jasper INF_HMID_LMI_20-065-034- Sewer Facilities C113_Pinehurst_SF INF_HMID_LMI_20-065-034- Street Improvements C113_Pinehurst_SI INF_HMID_LMI_20-065-037-C118 Brookside INF_HMID_LMI_20-065-038- Flood and Drainage Facilities C119_Brookshire_F&D INF_HMID_LMI_20-065-038- Street Improvements C119_Brookshire_SI INF_HMID_LMI_20-065-039-C120_Groves_SI INF_HMID_LMI_20-065-040- Sewer Facilities C121_Woodloch INF_HMID_LMI_20-065-042- Flood and Drainage Facilities C128_Hitchcock_F&D INF_HMID_LMI_20-065-042- Sewer Facilities C128_Hitchcock_SF INF_HMID_LMI_20-065-043- Street Improvements C129_Liverpool INF_HMID_LMI_20-065-045- Flood and Drainage Facilities C131_HolidayLakes INF_HMID_LMI_20-065-046- Sewer Facilities C138_Rosenberg INF_HMID_LMI_20-065-048- Flood and Drainage Facilities C142_BayCity INF_HMID_LMI_20-065-049- Street Improvements C156_China INF_HMID_LMI_20-065-050- Sewer Facilities C158_Freeport INF_HMID_LMI_20-065-054- Flood and Drainage Facilities C164_Fulton_F&D INF_HMID_LMI_20-065-054- Street Improvements C164 Fulton SI INF_HMID_LMI_20-065-055- Flood and Drainage Facilities C165_Victoria INF_HMID_LMI_20-065-057-C169_Refugio_F&D



INF_HMID_LMI_20-065-057- Sewer Facilities C169_Refugio_SF INF_HMID_LMI_20-065-057- Street Improvements C169_Refugio_SI INF_HMID_LMI_20-065-057- Water Facilities C169_Refugio_WF INF_HMID_LMI_20-065-060- Public Facilities C175_Alvin_PF INF_HMID_LMI_20-065-060- Sewer Facilities C175_Alvin_SF INF HMID LMI 20-065-060- Water Facilities C175_Alvin_WF INF_HMID_LMI_20-065-061- Sewer Facilities C176_WestColumbia INF_HMID_LMI_20-065-062- Street Improvements C180 WallerCounty INF_HMID_LMI_20-065-064- Flood and Drainage Facilities C182_CalhounCounty_F&D INF_HMID_LMI_20-065-064- Public Facilities C182_CalhounCounty_PF INF_HMID_LMI_20-065-066-C192_Robstown INF_HMID_LMI_20-065-068- Street Improvements C194_Bayside INF_HMID_LMI_20-065-069- Flood and Drainage Facilities C195_Lumberton INF_HMID_LMI_20-065-070- Street Improvements C196_Woodsboro INF HMID LMI 20-065-071- Flood and Drainage Facilities C198_PortLavaca_F&D INF_HMID_LMI_20-065-071- Street Improvements C198_PortLavaca_SI INF_HMID_LMI_20-065-072- Flood and Drainage Facilities C199_VillageofJonesCreek INF_HMID_LMI_20-065-073- Sewer Facilities C200_Kirbyville INF_HMID_LMI_20-065-077- Flood and Drainage Facilities C219_MissouriCity INF_HMID_LMI_20-065-078-C221_SanPatricioCounty INF_HMID_LMI_20-065-080- Sewer Facilities C233_Richwood INF_HMID_LMI_20-065-081- Flood and Drainage Facilities C234_Wharton INF_HMID_LMI_20-065-082- Street Improvements C235_PattonVillage INF_HMID_LMI_20-065-083- Flood and Drainage Facilities C236_TexasCity INF_HMID_LMI_20-065-084- Water Facilities C243_PortNeches_WF INF_HMID_LMI_20-065-086- Flood and Drainage Facilities C247_Ingleside INF_HMID_LMI_20-065-087- Sewer Facilities C248_TylerCounty_SF INF_HMID_LMI_20-065-087- Street Improvements C248 TylerCounty SI INF_HMID_LMI_20-065-087- Water Facilities C248_TylerCounty_WF INF_HMID_LMI_20-065-088- Sewer Facilities C249_SourLake_SF INF_HMID_LMI_20-065-090- Flood and Drainage Facilities C252_Rockport INF HMID LMI 20-065-091- Public Facilities C254_NuecesCounty_PF INF_HMID_LMI_20-065-Street Improvements



091-C254_NuecesCounty_SI Street Improvements

INF_HMID_LMI_20-065-092- Acquisition General C257_FortBendCounty_ACQ

INF_HMID_LMI_20-065-092- Flood and Drainage Facilities C257_FortBendCounty_F&D

INF_HMID_LMI_20-065-093- Street Improvements C261_SanJacintoCounty

INF_HMID_LMI_20-065-094- Flood and Drainage Facilities C262_VictoriaCounty_F&D

INF_HMID_LMI_20-065-094- Street Improvements C262_VictoriaCounty_SI

INF_HMID_LMI_20-065-095-C264_LibertyCounty INF_HMID_LMI_20-065-097-C269_Taft INF_HMID_LMI_20-065-098-

INF_HMID_LMI_20-065-098- Flood and Drainage C270_AransasCounty_F&D

INF_HMID_LMI_20-065-098- Street Improvements C270_AransasCounty_SI

INF_HMID_LMI_20-065-101C274_NewtonCounty
INF_HMID_LMI_20-065-102C275_Silsbee
INF_HMID_LMI_20-065-102C275_Silsbee_SI
Street Improvements

INF_HMID_LMI_20-065-105- Flood and Drainage Facilities C287_LaMarque INF_HMID_LMI_20-065-106-C288_Pearland INF_HMID_LMI_20-065-107-C294_WhartonCounty_F&D

INF_HMID_LMI_20-065-107- Sewer Facilities C294_WhartonCounty_SF

INF_HMID_LMI_20-065-109- Flood and Drainage Facilities C303_AransasPass_F&D

INF_HMID_LMI_20-065-109- Sewer Facilities C303_AransasPass_SF INF_HMID_LMI_20-065-110- Flood and Drainage Facilities C306_RefugioCounty_F&D

INF_HMID_LMI_20-065-110- Public Facilities C306_RefugioCounty_PF

INF_HMID_LMI_20-065-110- Sewer Facilities C306_RefugioCounty_SF

INF_HMID_LMI_20-065-110- Street Improvements C306_RefugioCounty_SI

INF_HMID_LMI_20-065-110- Water Facilities C306_RefugioCounty_WF

INF_HMID_LMI_20-065-113- Flood and Drainage Facilities C310_Baytown INF_HMID_LMI_20-065-114- Sewer Facilities C313_Gregory INF_HMID_LMI_20-065-117- Street Improvements C378_PlumGrove INF_HMID_LMI_20-065-118- Flood and Drainage Facilities C388_BrazoriaCounty



INF HMID LMI 20-065-119-C390_WestOrange_F&D INF_HMID_LMI_20-065-119- Public Facilities C390_WestOrange_PF INF HMID LMI 20-065-119- Sewer Facilities C390_WestOrange_SF INF_HMID_LMI_20-065-119- Street Improvements C390_WestOrange_SI INF_HMID_LMI_20-065-120- Flood and Drainage Facilities C407_Vidor_F&D INF_HMID_LMI_20-065-120- Street Improvements C407_Vidor_SI INF_HMID_LMI_20-065-121- Flood and Drainage Facilities C408_JeffersonCounty_F&D INF_HMID_LMI_20-065-123- Street Improvements C430_MatagordaCounty_SI INF_HMID_LMI_20-065-127- Sewer Facilities C438_Danbury INF HMID LMI 20-065-135-C481_MontBelvieu INF_HMID_LMI_20-065-136- Flood and Drainage C491_MontgomeryCounty_F INF_HMID_LMI_20-065-140-C594_Orange_F&D INF HMID LMI 20-065-140- Public Facilities C594_Orange_PF INF_HMID_LMI_20-065-142- Flood and Drainage C782_PortArthur_F&D INF_HMID_LMI_20-065-144- Water Facilities C843_Beaumont_WF INF_HMID_LMI_20-065-145- Flood and Drainage C857_HardinCounty_F&D INF_HMID_LMI_20-065-145- Public Facilities C857_HardinCounty_PF INF_HMID_LMI_20-065-145- Street Improvements C857_HardinCounty_SI INF_HMID_LMI_20-065-146- Flood and Drainage C865_RoseCity_F&D INF_HMID_LMI_20-065-152- Sewer Facilities C921_Kountze_SF INF_HMID_LMI_20-065-152- Street Improvements C921_Kountze_SI INF_HMID_LMI_GranteeSup Infrastructure Grantee Support for Subrecipient HMID LMI port[H5b]_ACQ Acquisition - General Activities INF_HMID_LMI_GranteeSup Infrastructure Grantee Support port[H5b]_F&D for Subrecipient HMID LMI Reconstruction of a Public Improvement INF_HMID_LMI_GranteeSup Infrastructure Grantee Support for Subrecipient HMID LMI port[H5b]_HI Housing Incentives Activities INF_HMID_LMI_GranteeSup Infrastructure Grantee Support port[H5b]_PF for Subrecipient HMID LMI Public Facilities Activities INF_HMID_LMI_GranteeSup Infrastructure Grantee Support port[H5b]_SI for Subrecipient HMID LMI Street Improvement Activities INF_HMID_LMI_GranteeSu Infrastructure Grantee



pport[H5b]_WSF

Support for Subrecipient HMID LMI Water or Sewer lines or

systems Activities Planning Study

INF_HMID_NA_20-065-098-C270_AransasCounty_PLAN

INF_HMID_NA_20-065-107-C294_WhartonCounty_PLAN

INF_HMID_NA_20-065-120-C407_Vidor_PLAN INF_HMID_NA_20-065-121-C408_JeffersonCounty_PLA

INF_HMID_NA_GranteeSupp Infrastructure Grantee Support

ort[H5b]_PLAN

for Subrecipient HMID Planning Activities Clearance and Demolition

INF_HMID_SB_20-065-120-C407_Vidor_C&D

INF_HMID_SB_GranteeSupp Infrastructure Grantee Support ort[H5b]_C&D

for Subrecipient HMID SB Clearance and Demolition Activities

Street Improvements

Sewer Facilities

Street Improvements

INF_HMID_UN_20-065-013-C049_JasperCounty

INF_HMID_UN_20-065-027-C092 Nome

INF_HMID_UN_20-065-029-Flood and Drainage Facilities C096_Dickinson

INF_HMID_UN_20-065-039-

C120_Groves_SF INF_HMID_UN_20-065-039-C120_Groves_SI

INF_HMID_UN_20-065-049-C156_China

INF_HMID_UN_20-065-064-**Public Facilities** C182_CalhounCounty_PF

INF_HMID_UN_20-065-069-C195_Lumberton

INF_HMID_UN_20-065-079-C231_ColoradoCounty

Street Improvements

Flood and Drainage Facilities

INF_HMID_UN_20-065-084-C243_PortNeches_SF INF_HMID_UN_20-065-087-C248_TylerCounty_WF

Water Facilities

Sewer Facilities

INF HMID UN 20-065-090-C252_Rockport

INF_HMID_UN_20-065-093-C261_SanJacintoCounty

Flood and Drainage Facilities

Street Improvements

INF_HMID_UN_20-065-094-C262_VictoriaCounty_F&D

Flood and Drainage Facilities

INF_HMID_UN_20-065-095-C264 LibertyCounty INF_HMID_UN_20-065-098-C270_AransasCounty_PF

Street Improvements **Public Facilities**

INF_HMID_UN_20-065-106- Flood and Drainage Facilities

C288_Pearland INF_HMID_UN_20-065-107-C294_WhartonCounty_F&D

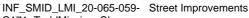
INF_HMID_UN_20-065-107- Sewer Facilities C294_WhartonCounty_SF



INF_HMID_UN_20-065-107- C294_WhartonCounty_WF	Water Facilities
INF_HMID_UN_20-065-109- C303_AransasPass_F&D	Flood and Drainage Facilities
INF_HMID_UN_20-065-110- C306_RefugioCounty_PF	Public Facilities
INF_HMID_UN_20-065-110- C306_RefugioCounty_SI	Street Improvements
INF_HMID_UN_20-065-114-	Sewer Facilities
C313_Gregory INF_HMID_UN_20-065-120-	Street Improvements
C407_Vidor_SI INF_HMID_UN_20-065-121-	Flood and Drainage
C408_JeffersonCounty_F&D	
INF_HMID_UN_20-065-123- C430_MatagordaCounty_SI	Street Improvements
INF_HMID_UN_20-065-125-C436_WoodbranchVillage	Water Facilities
INF_HMID_UN_20-065-126- C437_Dayton	Flood and Drainage Facilities
INF_HMID_UN_20-065-127- C438_Danbury	Sewer Facilities
INF_HMID_UN_20-065-129- C440_Portland	Flood and Drainage
INF_HMID_UN_20-065-131- C442_Simonton	
INF_HMID_UN_20-065-133- C445_CorpusChristi	
INF_HMID_UN_20-065-134- C451_Friendswood	
INF_HMID_UN_20-065-140- C594_Orange_F&D	
INF_HMID_UN_20-065-140- C594_Orange_PF	Public Facilities
INF_HMID_UN_20-065-141- C780_LeagueCity_F&D	Flood and Drainage
INF_HMID_UN_20-065-143- C811_PortAransas_F&D	
 INF_HMID_UN_20-065-145-	Public Facilities
C857_HardinCounty_PF	
INF_HMID_UN_20-065-147- C902_BevilOaks_SI	Street Improvements
INF_HMID_UN_20-065-148- C903_RoseHillAcres_SI	
INF_HMID_UN_20-065-149-	Flood and Drainage
C905_Nederland_F&D INF_HMID_UN_20-065-149-	Street Improvements
C905_Nederland_SI INF_HMID_UN_20-065-150- C911_OrangeCounty_F&D	Flood and Drainage Facilities
INF_HMID_UN_20-065-151- C916_TaylorLanding_SI	Street Improvements
INF_HMID_UN_20-065-153- C929_BridgeCity_F&D	Flood and Drainage Facilities
INF_HMID_UN_20-065-153- C929_BridgeCity_WF	Water Facilities
INF_HMID_UN_20-065-154- C933_PineForest_F&D	Flood and Drainage



INF_HMID_UN_GranteeSupp Infrastructure Grantee Support ort[H5b]_F&D for Subrecipient HMID UN Reconstruction of a Public Improvement INF_HMID_UN_GranteeSupp Infrastructure Grantee Support for Subrecipient HMID UN ort[H5b]_PF **Public Facilities Activities** INF_HMID_UN_GranteeSupp Infrastructure Grantee Support ort[H5b]_SI for Subrecipient HMID UN Street Improvement Activities INF_HMID_UN_GranteeSupp Infrastructure Grantee Support ort[H5b]_WSF for Subrecipient HMID UN Water or Sewer lines or systems Activities INF_SMID_LMI_20-065-002- Flood and Drainage Facilities B964_Moulton INF_SMID_LMI_20-065-011- Sewer Facilities C032_EagleLake INF_SMID_LMI_20-065-012- Street Improvements C039_Goliad INF_SMID_LMI_20-065-015- Flood and Drainage Facilities C054 NewWaverly INF_SMID_LMI_20-065-016- Sewer Facilities C056_BeeCounty_SF INF_SMID_LMI_20-065-016- Water Facilities C056_BeeCounty_WF INF_SMID_LMI_20-065-019- Sewer Facilities C065_PrairieView INF_SMID_LMI_20-065-020- Flood and Drainage Facilities C066_CaldwellCounty INF_SMID_LMI_20-065-023- Sewer Facilities C082 Ganado INF_SMID_LMI_20-065-032-C109_Edna INF_SMID_LMI_20-065-033-C111_LaWard_SF INF_SMID_LMI_20-065-033- Water Facilities C111 LaWard WF INF_SMID_LMI_20-065-035- Public Facilities C115_Wallis_PF INF_SMID_LMI_20-065-035- Sewer Facilities C115_Wallis_SF INF_SMID_LMI_20-065-036- Flood and Drainage Facilities C116_Hallettsville INF SMID LMI 20-065-041-C122_KarnesCounty INF_SMID_LMI_20-065-044- Street Improvements C130_Smiley INF_SMID_LMI_20-065-047- Public Facilities C139_Gonzales INF_SMID_LMI_20-065-051- Flood and Drainage Facilities C160_Nixon INF_SMID_LMI_20-065-052-C162_lola INF_SMID_LMI_20-065-053-C163_Shiner INF_SMID_LMI_20-065-056-C167_Bedias INF_SMID_LMI_20-065-058-C170_Somerville



INF SMID LMI 20-065-059-C171_ToddMission_F&D

C171_ToddMission_SI

INF_SMID_LMI_20-065-063- Flood and Drainage Facilities C181_Cuero_F&D

INF_SMID_LMI_20-065-063- Sewer Facilities

C181 Cuero SF

INF_SMID_LMI_20-065-063- Street Improvements

C181_Cuero_SI



INF_SMID_LMI_20-065-063- Water Facilities C181_Cuero_WF INF_SMID_LMI_20-065-064- Flood and Drainage C182_CalhounCounty_F&D INF_SMID_LMI_20-065-065- Street Improvements C184_AustinCounty INF_SMID_LMI_20-065-067- Sewer Facilities C193_Hempstead_SF INF_SMID_LMI_20-065-067- Water Facilities C193_Hempstead_WF INF_SMID_LMI_20-065-074- Street Improvements C201_Yorktown INF_SMID_LMI_20-065-075- Sewer Facilities C203_Gonzales_SF INF_SMID_LMI_20-065-076- Flood and Drainage Facilities C218_PointComfort_F&D INF_SMID_LMI_20-065-076- Street Improvements C218_PointComfort_SI INF_SMID_LMI_20-065-076- Water Facilities C218_PointComfort_WF INF_SMID_LMI_20-065-079- Flood and Drainage Facilities C231_ColoradoCounty INF_SMID_LMI_20-065-085-C246_Yoakum_F&D INF_SMID_LMI_20-065-085- Public Facilities C246_Yoakum_PF INF_SMID_LMI_20-065-085- Sewer Facilities C246_Yoakum_SF INF_SMID_LMI_20-065-085- Street Improvements C246_Yoakum_SI INF_SMID_LMI_20-065-085- Water Facilities C246_Yoakum_WF INF_SMID_LMI_20-065-096- Street Improvements C267_JacksonCounty INF_SMID_LMI_20-065-099-C271_GoliadCounty_SI INF_SMID_LMI_20-065-099- Water Facilities C271_GoliadCounty_WF INF SMID LMI 20-065-100- Flood and Drainage Facilities C273_GrimesCounty INF_SMID_LMI_20-065-103- Public Facilities C278_Seadrift_PF INF_SMID_LMI_20-065-103- Sewer Facilities C278_Seadrift_SF INF_SMID_LMI_20-065-103- Water Facilities C278_Seadrift_WF INF_SMID_LMI_20-065-104- Street Improvements C279_WalkerCounty INF_SMID_LMI_20-065-108-C295 Palacios INF_SMID_LMI_20-065-111- Flood and Drainage Facilities C308_MilamCounty INF_SMID_LMI_20-065-112-C309_Waelder_F&D INF_SMID_LMI_20-065-112- Sewer Facilities C309_Waelder_SF INF_SMID_LMI_20-065-123- Flood and Drainage Facilities C430_MatagordaCounty_F& D INF_SMID_LMI_20-065-123- Sewer Facilities C430_MatagordaCounty_SF





123-Water Facilities C430_MatagordaCounty_WF INF_SMID_LMI_20-065-139- Flood and Drainage C527_BastropCounty_F&D INF_SMID_LMI_24-074-001-E284_Somerville_F&D INF SMID LMI 24-074-004-E287_lola_F&D INF_SMID_LMI_24-074-005- Street Improvements E288_Bedias_SI INF_SMID_LMI_GranteeSup Infrastructure Grantee Support port[H5b]_F&D for Subrecipient SMID LMI Reconstruction of a Public Improvement INF_SMID_LMI_GranteeSup Infrastructure Grantee Support for Subrecipient SMID LMI port[H5b]_PF Public Facilities Activities INF_SMID_LMI_GranteeSup Infrastructure Grantee Support for Subrecipient SMID LMI port[H5b]_SI Street Improvement Activities INF_SMID_LMI_GranteeSup Infrastructure Grantee Support port[H5b]_WSF for Subrecipient SMID LMI Water or Sewer lines or systems Activities INF_SMID_NA_20-065-021-Infrastructure Planning Study C076 SabineCounty INF_SMID_NA_20-065-139-Planning Study C527_BastropCounty_PLAN INF_SMID_NA_GranteeSupp Infrastructure Grantee Support ort[H5b]_PLAN for Subrecipient SMID Planning Activities INF_SMID_UN_20-065-047-Water Facilities C139_Gonzales INF SMID UN 20-065-065-Street Improvements C184_AustinCounty INF_SMID_UN_20-065-096-C267_JacksonCounty INF_SMID_UN_20-065-099-**Public Facilities** C271 GoliadCounty PF INF_SMID_UN_20-065-104-Street Improvements C279_WalkerCounty INF_SMID_UN_20-065-104-Flood and Drainage Facilities C279_WalkerCounty_F&D INF_SMID_UN_20-065-111-Street Improvements C308_MilamCounty INF_SMID_UN_20-065-116-Flood and Drainage Facilities C377_Anderson INF_SMID_UN_20-065-123-Sewer Facilities C430_MatagordaCounty_SF INF_SMID_UN_20-065-124-Street Improvements C435_LeeCounty INF_SMID_UN_20-065-128-Flood and Drainage C439_Huntsville_F&D INF_SMID_UN_20-065-128-Street Improvements C439_Huntsville_SI INF_SMID_UN_20-065-132-Water Facilities C443_Sealy INF_SMID_UN_20-065-137-Flood and Drainage C503_Katy INF_SMID_UN_20-065-139-C527_BastropCounty_F&D INF_SMID_UN_20-065-139-Street Improvements C527_BastropCounty_SI INF SMID UN GranteeSupp Infrastructure Grantee Support ort[H5b]_F&D for Subrecipient SMID UN Reconstruction of a Public Improvement



INF_SMID_UN_GranteeSupp Infrastructure Grantee Support

ort[H5b]_PF

for Subrecipient SMID UN Public Facilities Activities

INF_SMID_UN_GranteeSupp Infrastructure Grantee Support

ort[H5b]_SI

for Subrecipient SMID UN Street Improvement Activities

INF_SMID_UN_GranteeSupp Infrastructure Grantee Support

ort[H5b]_WSF

for Subrecipient SMID UN Water or Sewer lines or

systems Activities

Buyout Program

LBAP_HMID_LMA_20-066-

Local Buyout/Acquisition Program

B956_MontgomeryCounty LBAP_HMID_LMA_20-066-

022-C166_RoseCity

LBAP HMID LMA 20-066-

023-C168_Vidor

LBAP_HMID_LMA_20-066-025-C202_BridgeCity

LBAP_HMID_LMA_20-066-029-C223_WestOrange LBAP_HMID_LMA_20-066-030-C224_Ingleside

LBAP_HMID_LMA_20-066-034-C232_PortArthur_ACQ LBAP_HMID_LMB_20-066-

001-

B956_MontgomeryCounty LBAP_HMID_LMB_20-066-004-C033_VictoriaCounty LBAP_HMID_LMB_20-066-005-C034 Wharton LBAP_HMID_LMB_20-066-

007-C041_Victoria LBAP_HMID_LMB_20-066-008-C043_TexasCity LBAP_HMID_LMB_20-066-009-C052_WhartonCounty

LBAP_HMID_LMB_20-066-010-C063_FayetteCounty LBAP_HMID_LMB_20-066-013-C095_LibertyCounty LBAP_HMID_LMB_20-066-015-C108_NewtonCounty

LBAP HMID LMB 20-066-017-C123_CorpusChristi LBAP_HMID_LMB_20-066-018-C125_PolkCounty LBAP_HMID_LMB_20-066-

019-C134_Nome LBAP_HMID_LMB_20-066-020-C135_SanJacintoCounty

LBAP_HMID_LMB_20-066-021-C137_SourLake LBAP_HMID_LMB_20-066-023-C168_Vidor LBAP_HMID_LMB_20-066-024-C178_Silsbee

LBAP_HMID_LMB_20-066-025-C202_BridgeCity LBAP_HMID_LMB_20-066-

031-C225_Jasper LBAP_HMID_LMB_20-066-036-C242_JeffersonCounty LBAP_HMID_LMB_20-066-

037-C245_Pearland LBAP_HMID_LMB_20-066-039-C258 Orange

LBAP_HMID_LMB_20-066-040-C259_Dickinson

Buyout Program

Acquisition - general

Buyout Program - Acquisition

Acquisition Program

Acquisition - general

Buyout Program

Buyout Program - Acquisition

Buyout Program

Acquisition - Buyout

Buyout Program

0007

LBAP HMID LMB 20-066-041-C266_HardinCounty LBAP_HMID_LMB_20-066-043-C300_JasperCounty LBAP_HMID_LMB_20-066-044-C314_Beaumont LBAP_HMID_LMB_20-066-048-C526_OrangeCounty LBAP_HMID_LMB_20-066-Acquisition Program 049-C772_LeagueCity_ACQ LBAP_HMID_LMH_20-066-Homeownership Assistance B956_MontgomeryCounty_D LBAP_HMID_LMH_20-066-**Buyout Program - Relocation** 001-Assistance B956_MontgomeryCounty_R LBAP_HMID_LMH_20-066-C033_VictoriaCounty_RA LBAP_HMID_LMH_20-066-Relocation Assistance 005-C034_Wharton_RA LBAP HMID LMH 20-066-007-C041_Victoria_RA LBAP_HMID_LMH_20-066-008-C043_TexasCity_RA LBAP_HMID_LMH_20-066-**Buyout Program - Relocation** 009-Assistance C052_WhartonCounty_RA LBAP_HMID_LMH_20-066-010-C063_FayetteCounty_RA LBAP_HMID_LMH_20-066-Relocation Assistance 013-C095_LibertyCounty_RA LBAP_HMID_LMH_20-066-Buyout Program - Down-015-Payment Assistance C108_NewtonCounty_DPA LBAP_HMID_LMH_20-066-**Buyout Program - Relocation** 015-Assistance C108_NewtonCounty_RA LBAP_HMID_LMH_20-066-**Buyout Program** 017-C123_CorpusChristi_RA LBAP_HMID_LMH_20-066-**Buyout Program - Relocation** 018-C125_PolkCounty_RA Assistance LBAP_HMID_LMH_20-066-020-C135_SanJacintoCounty_RA LBAP_HMID_LMH_20-066-Buyout Program - Down-023-C168 Vidor DPA **Payment Assistance** LBAP_HMID_LMH_20-066-**Buyout Program - Relocation** 023-C168_Vidor_RA Assistance LBAP_HMID_LMH_20-066-024-C178_Silsbee LBAP_HMID_LMH_20-066-025-C202_BridgeCity_RA LBAP HMID LMH 20-066-Acquisition Program - Down-029-C223_WestOrange_HA Payment Assistance LBAP_HMID_LMH_20-066-Acquisition Program -029-C223_WestOrange_RA Relocation Assistance LBAP_HMID_LMH_20-066-**Buyout Program - Relocation** 031-C225_Jasper_RA Assistance LBAP_HMID_LMH_20-066-Down-Payment Assistance 034-C232_PortArthur_DPA



LBAP_HMID_LMH_20-066-

034-C232_PortArthur_RA LBAP_HMID_LMH_20-066Relocation Assistance

Buyout Program - Down-

036-Payment Assistance C242_JeffersonCounty_DPA LBAP_HMID_LMH_20-066-**Buyout Program - Relocation** Assistance C242_JeffersonCounty_RA LBAP_HMID_LMH_20-066-Acquisition Program - Down-039-C258_Orange_DPA Payment Assistance LBAP HMID LMH 20-066-Acquisition Program -039-C258_Orange_RA Relocation Payments LBAP_HMID_LMH_20-066-Acquisition Program -041-C266_HardinCounty_RA Relocation Assistance LBAP_HMID_LMH_20-066-**Buyout Program - Relocation** 043-C300_JasperCounty_RA Assistance LBAP_HMID_LMH_20-066-Relocation Assistance 045-C444_Friendswood_RA LBAP_HMID_LMH_20-066-046-C455_GalvestonCounty_RA LBAP_HMID_LMH_20-066-Down-Payment Assistance 048-C526_OrangeCounty_DPA LBAP_HMID_LMH_20-066-**Buyout Program - Relocation** Assistance C526_OrangeCounty_RA LBAP_HMID_LMHI_20-066-Housing Incentives 001-B956_MontgomeryCounty_HI LBAP_HMID_LMHI_20-066-**Buyout Program - Housing** 004-C033 VictoriaCounty Incentives LBAP_HMID_LMHI_20-066-007-C041_Victoria LBAP_HMID_LMHI_20-066-008-C043_TexasCity LBAP_HMID_LMHI_20-066-009-C052_WhartonCounty LBAP_HMID_LMHI_20-066-010-C063_FayetteCounty LBAP_HMID_LMHI_20-066-013-C095_LibertyCounty LBAP_HMID_LMHI_20-066-**Buyout Program** 017-C123_CorpusChristi LBAP_HMID_LMHI_20-066-Buyout Program - Housing 018-C125_PolkCounty Incentives LBAP_HMID_LMHI_20-066-020-C135_SanJacintoCounty_HI LBAP_HMID_LMHI_20-066-023-C168_Vidor_HI LBAP_HMID_LMHI_20-066-024-C178_Silsbee LBAP_HMID_LMHI_20-066-025-C202_BridgeCity_HI LBAP_HMID_LMHI_20-066-Acquisition Program - Housing 029-C223 WestOrange Incentives LBAP_HMID_LMHI_20-066-**Buyout Program - Housing** 031-C225_Jasper Incentives LBAP_HMID_LMHI_20-066-Housing Incentives 034-C232_PortArthur_HI LBAP HMID LMHI 20-066-**Buyout Program - Housing** 036-C242_JeffersonCounty Incentives LBAP_HMID_LMHI_20-066-040-C259_Dickinson LBAP_HMID_LMHI_20-066-043-C300_JasperCounty LBAP_HMID_LMHI_20-066-044-C314_Beaumont



LBAP_HMID_LMHI_20-066-Housing Incentives 046-C455 GalvestonCounty HI LBAP_HMID_LMHI_20-066-Buyout Program - Housing 048-C526_OrangeCounty_HI Incentives LBAP_HMID_LMI_20-066-Acquisition - general 035-C237_PineForest LBAP HMID LMI 20-066-**Buyout Program** 037-C245_Pearland LBAP_HMID_LMI_20-066-Acquisition - general 038-C251_RoseHill LBAP_HMID_LMI_20-066-040-C259_Dickinson LBAP_HMID_LMI_20-066-Acquisition - Buyout 046-C455 GalvestonCounty ACQ LBAP_HMID_LMI_GranteeSu Grantee Support for pport[H5b]_ACQ Subrecipient HMID LMI Acquisition - General LBAP_HMID_LMI_GranteeSu Grantee Support for pport[H5b]_ACQ_B Subrecipient HMID LMI Acquisition - Buyout LBAP_HMID_LMI_GranteeSu Grantee Support for pport[H5b]_HA Subrecipient HMID LMI Homeownership Assistance LBAP_HMID_LMI_GranteeSu Grantee Support for pport[H5b]_HI Subrecipient HMID LMI Housing Incentives LBAP_HMID_LMI_GranteeSu Grantee Support for pport[H5b]_RA Subrecipient HMID LMI Relocation Assistance LBAP_HMID_UN_20-066-**Buyout Program** 001-B956_MontgomeryCounty LBAP_HMID_UN_20-066-Homeownership Assistance 001-B956_MontgomeryCounty_D PA LBAP_HMID_UN_20-066-Housing Incentives 001-B956_MontgomeryCounty_HI LBAP_HMID_UN_20-066-**Buyout Program - Relocation** Assistance B956_MontgomeryCounty_R LBAP_HMID_UN_20-066-**Buyout Program** 004-C033_VictoriaCounty LBAP_HMID_UN_20-066-005-C034 Wharton LBAP_HMID_UN_20-066-006-C038_FortBendCounty LBAP_HMID_UN_20-066-Buyout Program - Down-006-Payment Assistance C038 FortBendCounty DPA LBAP_HMID_UN_20-066-Buyout Program - Housing 006-Incentives C038_FortBendCounty_HI LBAP_HMID_UN_20-066-**Buyout Program - Relocation** 006-Assistance C038_FortBendCounty_RA LBAP_HMID_UN_20-066-**Buyout Program**



007-C041_Victoria LBAP_HMID_UN_20-066-

007-C041_Victoria_RA LBAP_HMID_UN_20-066-

008-C043_TexasCity LBAP_HMID_UN_20-066Relocation Assistance

Relocation Assistance

Buyout Program

Relocation Assistance 008-C043_TexasCity_RA LBAP_HMID_UN_20-066-**Buyout Program** 009-C052_WhartonCounty LBAP_HMID_UN_20-066-010-C063_FayetteCounty LBAP_HMID_UN_20-066-**Buyout Program - Relocation** 010-Assistance C063_FayetteCounty_RA LBAP HMID UN 20-066-**Buyout Program** 013-C095_LibertyCounty LBAP_HMID_UN_20-066-**Buyout Program - Relocation** 013-C095_LibertyCounty_RA Assistance LBAP HMID UN 20-066-**Buyout Program** 015-C108_NewtonCounty LBAP_HMID_UN_20-066-Buyout Program - Down-015-Payment Assistance C108_NewtonCounty_DPA LBAP_HMID_UN_20-066-**Buyout Program - Relocation** Assistance C108_NewtonCounty_RA LBAP_HMID_UN_20-066-Pending Cancellation 017-C123_CorpusChristi LBAP_HMID_UN_20-066-**Buyout Program** 018-C125_PolkCounty LBAP_HMID_UN_20-066-Relocation Assistance 018-C125_PolkCounty_RA LBAP HMID UN 20-066-**Buyout Program** 019-C134_Nome LBAP_HMID_UN_20-066-020-C135_SanJacintoCounty LBAP_HMID_UN_20-066-**Buyout Program - Relocation** 020-Assistance C135_SanJacintoCounty_RA LBAP_HMID_UN_20-066-**Buyout Program** 021-C137_SourLake LBAP_HMID_UN_20-066-023-C168_Vidor LBAP_HMID_UN_20-066-Buyout Program - Down-023-C168_Vidor_DPA Payment Assistance LBAP_HMID_UN_20-066-Buyout Program - Housing 023-C168_Vidor_HI Incentives LBAP_HMID_UN_20-066-Buyout Program - Relocation 023-C168_Vidor_RA Assistance LBAP_HMID_UN_20-066-**Buyout Program** 024-C178_Silsbee LBAP_HMID_UN_20-066-Buyout Program - Housing 024-C178 Silsbee HI Incentives LBAP_HMID_UN_20-066-**Buyout Program - Relocation** 024-C178_Silsbee_RA Assistance LBAP_HMID_UN_20-066-025-C202_BridgeCity_RA LBAP_HMID_UN_20-066-Acquisition - general 030-C224_Ingleside LBAP_HMID_UN_20-066-**Buyout Program** 031-C225_Jasper LBAP_HMID_UN_20-066-036-C242_JeffersonCounty LBAP_HMID_UN_20-066-Buyout Program - Down-Payment Assistance C242_JeffersonCounty_DPA LBAP_HMID_UN_20-066-Buyout Program - Housing 036-Incentives C242_JeffersonCounty_HI LBAP_HMID_UN_20-066-**Buyout Program - Relocation** Assistance C242_JeffersonCounty_RA LBAP_HMID_UN_20-066-Acquisition - general 038-C251 RoseHill



LBAP HMID UN 20-066-039-C258_Orange LBAP HMID UN 20-066-039-C258_Orange_DPA LBAP_HMID_UN_20-066-039-C258_Orange_RA LBAP_HMID_UN_20-066-040-C259_Dickinson LBAP_HMID_UN_20-066-040-C259_Dickinson_HI LBAP HMID UN 20-066-041-C266_HardinCounty LBAP_HMID_UN_20-066-043-C300_JasperCounty LBAP_HMID_UN_20-066-044-C314 Beaumont LBAP_HMID_UN_20-066-044-C314_Beaumont_HI LBAP_HMID_UN_20-066-045-C444_Friendswood LBAP_HMID_UN_20-066-045-C444_Friendswood_HI LBAP_HMID_UN_20-066-045-C444_Friendswood_RA

Acquisition Program - Down-Payment Assistance Acquisition Program -Relocation Payments **Buyout Program**

Acquisition - Buyout

Buyout Program - Housing Incentives **Buyout Program**

Buyout Program - Housing Incentives Acquisition - general Housing Incentives

Acquisition Program -Relocation Assistance

LBAP_HMID_UN_20-066-046-C455_GalvestonCounty_ACQ Acquisition - general

LBAP_HMID_UN_20-066-046-C455_GalvestonCounty_HI

LBAP_HMID_UN_20-066-046-C455_GalvestonCounty_RA

Acquisition Program -Relocation Assistance

Housing Incentives

LBAP_HMID_UN_20-066-048-C526_OrangeCounty LBAP_HMID_UN_20-066-048-C526_OrangeCounty_HI Incentives

Buyout Program

Buyout Program - Housing

LBAP_HMID_UN_20-066-048-C526_OrangeCounty_RA LBAP_HMID_UN_20-066-049-C772_LeagueCity LBAP_HMID_UN_GranteeSu Grantee Support for pport[H5b]_ACQ

Buyout Program - Relocation Assistance

Buyout Program

LBAP_HMID_UN_GranteeSu Grantee Support for pport[H5b]_ACQ_B

Subrecipient HMID UN Acquisition - General Subrecipient HMID UN Acquisition - Buyout

LBAP_HMID_UN_GranteeSu pport[H5b]_HA

Grantee Support for Subrecipient HMID UN Homeownership Assistance

LBAP_HMID_UN_GranteeSu Grantee Support for pport[H5b]_HI

Subrecipient HMID UN Housing Incentives LBAP_HMID_UN_GranteeSu Grantee Support for Subrecipient HMID UN Relocation Assistance

pport[H5b]_RA

LBAP_SMID_LMA_20-066-033-C229_GonzalesCounty

Buyout Program

LBAP_SMID_LMB_20-066-002-B957 AustinCounty LBAP_SMID_LMB_20-066-003-B966_GrimesCounty LBAP_SMID_LMB_20-066-011-C074_WallerCounty LBAP_SMID_LMB_20-066-012-C094_CaldwellCounty

LBAP SMID LMB 20-066-014-C106_LeeCounty LBAP_SMID_LMB_20-066-016-C112_TylerCounty LBAP_SMID_LMB_20-066-026-C215_MilamCounty LBAP_SMID_LMB_20-066-027-C220_GoliadCounty LBAP_SMID_LMB_20-066-028-C222_BastropCounty LBAP SMID LMB 20-066-032-C226_KarnesCounty LBAP_SMID_LMH_20-066-002-B957_AustinCounty_RA

Buyout Program - Relocation Assistance

LBAP_SMID_LMH_20-066-003-B966_GrimesCounty_DPA LBAP_SMID_LMH_20-066Buyout Program - Down-Payment Assistance

Buyout Program - Relocation 003-B966_GrimesCounty_RA Assistance

LBAP_SMID_LMH_20-066-011-C074_WallerCounty_RA

LBAP_SMID_LMH_20-066-012-C094_CaldwellCounty LBAP_SMID_LMH_20-066-

Buyout Program -016-C112_TylerCounty_DPA Downpayment Assistance

LBAP_SMID_LMH_20-066-016-C112_TylerCounty_RA LBAP_SMID_LMH_20-066-027-C220_GoliadCounty_RA Assistance

Relocation Assistance

Buyout Program - Relocation

LBAP_SMID_LMH_20-066-028-C222_BastropCounty_RA LBAP_SMID_LMH_20-066-032-C226_KarnesCounty LBAP_SMID_LMH_20-066-033-C229_GonzalesCounty

LBAP SMID LMHI 20-066-011-C074_WallerCounty LBAP_SMID_LMHI_20-066-016-C112_TylerCounty LBAP_SMID_LMI_GranteeSu Grantee Support for pport[H5b]_ACQ_B

Buyout Program - Housing Incentives

LBAP_SMID_LMI_GranteeSu Grantee Support for pport[H5b]_DPA

Subrecipient SMID LMI Acquisition - Buyout Subrecipient SMID LMI Homeownership Assistance

LBAP_SMID_LMI_GranteeSu Grantee Support for pport[H5b]_HI

Subrecipient SMID LMI Housing Incentives LBAP_SMID_LMI_GranteeSu Grantee Support for Subrecipient SMID LMI Relocation Assistance

Buyout Program

Buyout Program

pport[H5b]_RA LBAP SMID UN 20-066-

002-B957_AustinCounty LBAP_SMID_UN_20-066-002-B957_AustinCounty_RA

Buyout Program - Relocation Assistance

LBAP_SMID_UN_20-066-011-C074 WallerCounty LBAP_SMID_UN_20-066-011-C074 WallerCounty RA

Buyout Program - Relocation Assistance

LBAP_SMID_UN_20-066-016-C112_TylerCounty LBAP_SMID_UN_20-066-026-C215_MilamCounty

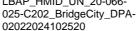
Buyout Program



		LBAP_SMID_UN_20-066- 027-C220_GoliadCounty LBAP_SMID_UN_20-066- 027-C220_GoliadCounty_RA	Buyout Program - Relocation Assistance
		LBAP_SMID_UN_20-066- 028-C222_BastropCounty LBAP_SMID_UN_20-066- 032-C226_KarnesCounty	Buyout Program
		LBAP_SMID_UN_20-066- 032-C226_KarnesCounty_RA	Buyout Program - Relocation Assistance
		LBAP_SMID_UN_20-066- 033-C229_GonzalesCounty	Buyout Program
		LBAP_SMID_UN_20-066- 033- C229_GonzalesCounty_RA	Buyout Program - Relocation Assistance
		LBAP_SMID_UN_GranteeSu pport[H5b]_ACQ_B	Subrecipient SMID UN Acquisition - Buyout
		LBAP_SMID_UN_GranteeSu pport[H5b]_RA	Subrecipient SMID UN Relocation Assistance
8000	Economic Revitalization Program	ERP_HMID_LMI	Economic Revitalization Program
		ERP_SMID_LMI	
0009	Homeowner Reimbursement	HRP_HMID_LMI	Homeowner Reimbursement Program
		HRP_HMID_UN	-
		HRP_SMID_LMI	
	22222	HRP_SMID_UN	
0010	PREPS Program	PREPS_HMID_UN	PREPS Program
0011	Affordable Rental Program	PREPS_SMID_UN ARP_HMID_LMI	Affordable Rental Program
0011	Allordable Remail Togram	ARP_SMID_LMI	Anordable Nemar Togram
0012	State-Managed Harris County	HAP[Harris]_HMID_LMI	HC HAP State Run
		HAP[Harris]_HMID_UN	
0013	State-Managed City of Houston	HAP[Houston]_HMID_LMI	City of Houston HAP
		HAP[Houston]_HMID_UN	
0014	State-Managed Harris County	HCFCD_DA_HMID_LMI_24- 033-000-E072 HCFCD_DA_HMID_UN_24- 033-000-E072	Flood and Drainage
0015	Disaster Recovery Reallocation	No activities in th	nis project
0100	Empty	No activities in th	nis project
0102	Empty 2	No activities in th	nis project
1111	State MI Local Buyout/Acquisition	No activities in th	nis project
1113	State MI Homeowner Assistance	No activities in th	nis project
5555	Program Income Transfer	HC_PI Transfer	HC Program Income Transfer Activity
		HC_ProgramIncomeTransfer	Activity
		Planning[H5b]_24-159-001- E580_TexasA&MUniversity- 12172024100705	Planning
9999	Restricted Balance	Error-delete-	Sewer Facilities
		12202023180609 HAP[CAPCOG]_HMID_UN- 02182022160330	HAP - CAPCOG



HAP[CTCOG]_SMID_LMI-HAP - CTCOG 12102021094836 HCAcaG DA LMI 19-147-HC SF Affordable Housing 002-B490-09162021104152 Preservation HCAcqG_DA_UN_19-147-002-B490-09162021104345 HCBP DA UN 19-147-002- HC Buyout & Acquisition B490_ACQ-12032021094158 HouBP_DA_UN_19-147-001- HOU Buyout B489-08122021093854 HouHoAP[AcqG]_DA_LMI_19 HOU HAP Acquistion -147-001-B489-08122021094037 HouHoAP[HM]_DA_LMI_19- HOU HAP Homeowner 147-001-B489-Managed Rehab. and Recon. 08122021094814 HouHoAP[HM]_DA_UN_19-147-001-B489-08122021094913 HouHoAP[IMAO]_DA_LMI_1 HOU HAP Interim Mortgage 9-147-001-B489-Assistance 08122021095026 HouHoAP[IMAO]_DA_UN_19 -147-001-B489-08122021095131 INF_HMID_LMB_20-065-136- Buyout Program C491_MontgomeryCounty_A CQ-05162024145542 INF_HMID_UN_20-065-120- Flood and Drainage Facilities C407_Vidor_F&D-06152023172551 LBAP[Subrecipient Reserve]- Local Buyout and Acquisition 11022023164011 Program LBAP_HMID_LMH_20-066-Acquisition Program - Down-022-C166_RoseCity_DPA-Payment Assistance 04102024105923 LBAP_HMID_LMH_20-066-Buyout Program -025-C202_BridgeCity_DPA-Homeownership Assistance 02022024102342 LBAP_HMID_LMH_20-066-**Buyout Program - Relocation** 031-C225_Jasper_RA-Assistance 09062023130013 LBAP_HMID_LMH_20-066-Acquisition Program - Down-038-C251_RoseHill_DPA-Payment Assistance 11022023163703 LBAP_HMID_LMHI_20-066-Acquisition Program - Housing 038-C251_RoseHill-Incentives 11022023163829 LBAP_HMID_LMHI_20-066-Acquisition Program -038-C251_RoseHill_RA-Relocation Assistance 11022023163738 LBAP_HMID_LMHI_20-066-Acquisition Program - Housing 039-C258_Orange-Incentives 11022023163907 LBAP_HMID_UN_20-066-**Buyout Program - Housing** 008-C043_TexasCity_HI-Incentives 03142024132957 LBAP_HMID_UN_20-066-010-C063_FayetteCounty_HI-11022023163938 LBAP_HMID_UN_20-066-Buyout Program -



LBAP_HMID_UN_20-066-025-C202_BridgeCity_HI-

Homeownership Assistance

Buyout Program - Housing

Incentives



02022024102659 Buyout Program - Housing Incentives

LBAP_HMID_UN_20-066-038-C251_RoseHill_DPA-08302023102816-11022023160937

Acquisition Program - Down-Payment Assistance

LBAP_HMID_UN_20-066038-C251_RoseHill_HI11022023163812
LBAP_HMID_UN_20-066LBAP_HMID_UN_20-066Acquisition Program -

038-C251_RoseHill_RA-11022023163721 LBAP_HMID_UN_20-066-039-C258_Orange_HI-Relocation Assistance
Acquisition Program - Housing
Incentives

11022023163848 LBAP_HMID_UN_20-066-043-Buyout Program - Relocation Assistance

C300_JasperCounty_RA-07102024112816 LBAP_SMID_LMH_20-066-026-C215_MilamCounty_RA-08072024121227

LBAP_SMID_LMHI_20-066-002-B957_AustinCounty-09092024135919 LBAP_SMID_UN_20-066-002-B957_AustinCounty_HI-11022023163954

Buyout Program - Housing Incentives

LBAP_SMID_UN_20-066- Buyout Program - Relocation 026-C215_MilamCounty_RA- Assistance 08072024121115

LBAP_SMID_UN_20-066- Pending Cancellation 028- C222_BastropCounty_HI-11022023163922

DELETED- DELETED-ACTIVITIES (Temporary)

No activities in this project

23



Activities

Project # / 0001 / Administration

Grantee Activity Number: ADMIN[INF PD HOLDING]

Activity Title: Administration

Activity Type:

Rehabilitation/reconstruction of a public improvement

Project Number:

0001

Projected Start Date:

06/24/2018

Project Draw Block by HUD:

Not Blocked

Activity Draw Block by HUD:

Not Blocked

Block Drawdown By Grantee:

Not Blocked

National Objective:

Not Applicable (for Planning/Administration or Unprogrammed

Funds only)

Activity Status:

Under Way

Project Title:

Administration

Projected End Date:

06/24/2025

Project Draw Block Date by HUD:

08/18/2026 by Steven Edwards

Activity Draw Block Date by HUD:

Total Budget:

Grant Number Total Budget Most Impacted and Distressed Budget

B-17-DM-48-0001 \$ 17,026,653.84 \$ 17,026,653.84

B-18-DP-48-0001 \$ 0.00 \$ 0.00

<u>Total:</u> **\$ 17,026,653.84 \$ 17,026,653.84**

Other Funds: \$ 0.00

Total: \$ 17,026,653.84

Benefit Report Type:

NΑ

Ancillary Activities

None

Projected Accomplishments Total



# of Targeted Section 3 Labor Hours			
# of Section 3 Labor Hours			
# of Total Labor Hours			
# cubic feet of stormwater storage adde	d		
# of Elevated Structures			
Activity funds eligible for DREF (Ike Onl	y)		
# of cable feet of public utility			
# of Linear miles of Public Improvement			
# of Linear feet of Public Improvement			
Proposed budgets for orga	nizations carrying o	-	
Responsible Organization		Organization Type	Proposed Budget
Texas General Land Office		State Agency	\$ 17,026,653.84
Location Description:			
N/A			
Activity Description:			
This activity drawn funds will be distrib 2024.	outred to the infrastructure a	ctivities in which state costs were applied	, to be completed in
Environmental Assessment	EXEMPT		
Environmental Reviews:	None		
Activity Attributes:	None		

None



Activity Supporting Documents:

Grantee Activity Number: ADMIN[LBAP PD HOLDING]

Activity Title: Administration

Activity Type:

Acquisition - buyout of residential properties

Project Number:

0001

Projected Start Date:

06/27/2019

Project Draw Block by HUD:

Not Blocked

Activity Draw Block by HUD:

Not Blocked

Block Drawdown By Grantee:

Not Blocked

National Objective:

Not Applicable (for Planning/Administration or Unprogrammed Funds only)

Activity Status:

Under Way

Project Title:

Administration

Projected End Date:

07/31/2026

Project Draw Block Date by HUD:

08/18/2026 by Steven Edwards

Activity Draw Block Date by HUD:

Total Budget:

Grant Number Total Budget Most Impacted and Distressed Budget

B-17-DM-48-0001 \$ 3,959,137.70 \$ 3,959,137.70

B-18-DP-48-0001 \$ 0.00 \$ 0.00

<u>Total:</u> **\$ 3,959,137.70 \$ 3,959,137.70**

Other Funds: \$ 0.00

Total: \$ 3,959,137.70

Benefit Report Type:

NA

Ancillary Activities

None

Proposed budgets for organizations carrying out Activity:

Responsible Organization Organization Type Proposed Budget



Horne LLP Unknown \$ 0.00

Texas General Land Office State Agency \$5,000,000.00

Location Description:

Areas impacted by disaster.

Activity Description:

Administration holding for Buyout & Acquisition Program.

Environmental Assessment: EXEMPT

Environmental Reviews: None

Activity Attributes: None

Activity Supporting Documents: None



Grantee Activity Number: ADMINISTRATION

Activity Title: Administration

Activity Type:

Administration

Project Number:

0001

Projected Start Date:

06/22/2018

Project Draw Block by HUD:

Not Blocked

Activity Draw Block by HUD:

Not Blocked

Block Drawdown By Grantee:

Not Blocked

National Objective:

Not Applicable (for Planning/Administration or Unprogrammed Funds only)

Activity Status:

Under Way

Project Title:

Administration

Projected End Date:

06/22/2025

Project Draw Block Date by HUD:

08/18/2026 by Steven Edwards

Activity Draw Block Date by HUD:

Total Budget:

Grant Number Total Budget Most Impacted and Distressed Budget

B-17-DM-48-0001 \$ 226,879,088.45 \$ 181,503,270.76

B-18-DP-48-0001 \$ 0.00 \$ 0.00

<u>Total:</u> **\$226,879,088.45 \$181,503,270.76**

Other Funds: \$ 0.00

Total: \$ 226,879,088.45

Benefit Report Type:

NA

Ancillary Activities

None

Proposed budgets for organizations carrying out Activity:

Responsible Organization Organization Type Proposed Budget



Texas General Land Office State Agency \$ 226,879,088.45

Location Description:

Areas impacted by disaster.

Activity Description:

State administrative costs including subrecipient administration costs will not exceed five (5) percent, \$251,210,750. Planning and administrative costs combined will not exceed 20 percent. The provisions outlined under 42 U.S.C. 5306(d) and 24 CFR \$570.489(a)(1)(i) and (iii) will not apply to the extent that they cap state administration expenditures and require a dollar-fordollar match of state funds for administrative costs exceeding \$100,000. Pursuant to 24 CFR §58.34(a)(3), except for applicable requirements of 24 CFR §58.6, administrative and management activities are exempt activities under this Action Plan. Once contracted, the GLO will allow the drawdown of pre-agreement costs associated with eligible disaster recovery activities dating back to the date of the disaster for subrecipients and the GLO with appropriate documentation. The GLO will retain the full 5% allocated for administrative costs associated with the CDBG-DR allocation for purposes of oversight, management, and reporting. The only exception will be an allowance for up to 2% of program amounts for costs associated with housing activities that require administrative type activities in Harris County and the city of Houston programs. Additionally, Harris County and Houston will be allowed to spend up to 10% of program amounts for costs directly related to implementation of housing activities and 6% for non-housing and infrastructure type activities. Once programs are identified by Harris County and Houston, administrative costs will be outlined in subsequent Action Plan Amendment budgets. Engineering and design activities will be capped at 15% of the total project award unless special services are necessary; subject to GLO approval. The GLO, Harris County, and the city of Houston will limit planning costs to 5% of each respective allocation to complete projects as defined in 24 CFR 570.205.

Environmental Assessment	: EXEMPT		
Environmental Reviews:	None		
Activity Attributes:	None		
Activity Supporting Documents:		None	



Grantee Activity Number: HCADMIN_DA_NA_19-147-002-B490

Activity Title: Administration

Activity Type:

Administration

Project Number:

0001

Projected Start Date:

02/10/2019

Project Draw Block by HUD:

Not Blocked

Activity Draw Block by HUD:

Not Blocked

Block Drawdown By Grantee:

Not Blocked

National Objective:

Not Applicable (for Planning/Administration or Unprogrammed Funds only)

Activity Status:

Under Way

Project Title:

Administration

Projected End Date:

08/15/2025

Project Draw Block Date by HUD:

08/18/2026 by Steven Edwards

Activity Draw Block Date by HUD:

Total Budget:

Grant Number Total Budget Most Impacted and Distressed Budget

B-17-DM-48-0001 \$ 4,353,211.50 \$ 4,353,211.50 B-18-DP-48-0001 \$ 16,608,750.00 \$ 16,608,750.00

Total: \$20,961,961.50 \$20,961,961.50

Other Funds: \$ 0.00

Total: \$ 20,961,961.50

Benefit Report Type:

NA

Ancillary Activities

None

Proposed budgets for organizations carrying out Activity:

Responsible Organization Organization Type Proposed Budget



Harris, County Local Government \$20,961,961.50

Location Description:

Activities shall take place in Harris County. Zip Codes 77001 - 77009, 77011-77096, 77098-77099, 77336, 77338-77339, 77345, 77346, 77357, 77375, 77377, 77379, 77383, 77388, 77389, 77396, 77401, 77411, 77413, 77429, 77433, 77447, 77449, 77450, 77477, 77479, 77484, 77489, 77491, 77493, 77494, 77502 - 77508, 77520 - 77521, 77523, 77530, 77532, 77536, 77546, 77547, 77562, 77571, 77572, 77581, 77586, 77587 and 77598.

Activity Description:

Harris County will use funding for administrative activities to utilize, expend and seek reimbursement for pre-award costs, for planning, purchase, and expansion of software systems; standing up of intake and call centers for Housing Programs; Program management; and administrative functions.

Environmental Assessment: EXEMPT

Environmental Reviews: None

Activity Attributes: None

Activity Supporting Documents: None



Grantee Activity Number: HouADMIN_DA_NA_21-134-000-C788

Activity Title: HOU Administration

Activity Type:

Administration

Project Number:

0001

Projected Start Date:

01/04/2019

Project Draw Block by HUD:

Not Blocked

Activity Draw Block by HUD:

Not Blocked

Block Drawdown By Grantee:

Not Blocked

National Objective:

Not Applicable (for Planning/Administration or Unprogrammed Funds only)

Activity Status:

Under Way

Project Title:

Administration

Projected End Date:

02/28/2028

Project Draw Block Date by HUD:

08/18/2026 by Steven Edwards

Activity Draw Block Date by HUD:

Total Budget:

Grant Number Total Budget Most Impacted and Distressed Budget

B-17-DM-48-0001 \$ 15,000,000.00 \$ 15,000,000.00

B-18-DP-48-0001 \$ 0.00 \$ 0.00

<u>Total:</u> **\$15,000,000.00 \$15,000,000.00**

Other Funds: \$ 0.00

Total: \$ 15,000,000.00

Benefit Report Type:

NA

Ancillary Activities

None

Proposed budgets for organizations carrying out Activity:

Responsible Organization Organization Type Proposed Budget



Houston, City of Local Government \$15,000,000.00

Location Description:

Activities to take place throughout in the City of Houston. Zip Codes 77001 - 77009, 77011 - 77051, 77053 - 77096, 77098, 77099, 77339, 77345, 77373, 77377, 77489 and 77530.

Activity Description:

The City of Houston will use funding for administrative activities to utilize, expand and seek reimbursement for pre-award cost, for planning, purchase, and expansion of software systems, standing up of intake and call centers for housing programs, program management, and administrative functions.

Environmental Assessment: EXEMPT

Environmental Reviews: None

Activity Attributes: None

Activity Supporting Documents: None

Project # / 0002 / Planning



Grantee Activity Number: HCPLAN_DA_NA_19-147-002-B490

Activity Status:

Projected End Date:

08/18/2026 by Steven Edwards

Project Draw Block Date by HUD:

Activity Draw Block Date by HUD:

Project Title:

Under Way

Planning

02/28/2026

Activity Title: Harris County Planning

Activity Type:

Planning

Project Number:

0002

Projected Start Date:

02/09/2019

Project Draw Block by HUD:

Not Blocked

Activity Draw Block by HUD:

Not Blocked

Block Drawdown By Grantee:

Not Blocked

National Objective:

Not Applicable (for Planning/Administration or Unprogrammed Funds only)

......

Total Budget:

Grant Number Total Budget Most Impacted and Distressed Budget

B-17-DM-48-0001 \$ 36,860,282.12 \$ 36,860,282.12

B-18-DP-48-0001 \$ 0.00 \$ 0.00

Total: \$ 36,860,282.12 \$ 36,860,282.12

Other Funds: \$ 0.00

Total: \$ 36,860,282.12

Benefit Report Type:

Area Benefit (Survey)

Ancillary Activities

None

Projected Beneficiaries Total Low Mod Low/Mod%

of Persons 0.0

Projected Accomplishments Total

of community engagement meetings/events

of Plans or Planning Products

Activity funds eligible for DREF (Ike Only)



Proposed budgets for organizations carrying out Activity:

Responsible Organization

Organization Type

Proposed Budget

Harris, County Local Government \$36,860,282.12

Location Description:

Activities shall take place in Harris County. Zip Codes 77001 - 77009, 77011-77096, 77098-77099, 77336, 77338-77339, 77345, 77346, 77357, 77365, 77373, 77375, 77377, 77379, 77383, 77388, 77389, 77396, 77401, 77411, 77413, 77429, 77433, 77447, 77449, 77450, 77477, 77479, 77484, 77489, 77491, 77493, 77494, 77502 - 77508, 77520 - 77521, 77523, 77530, 77532, 77536, 77546, 77547, 77562, 77571, 77572, 77581, 77586, 77587 and 77598.

Activity Description:

Harris County will invest sufficient planning funds to accurately identify unmet needs, which will ensure that projects are implemented in a manner to achieve successful completion. Planning activities will enhance programs, operations, and knowledge for recovery. Planning activities will be prioritized as activities for planning and operations of disaster response and recovery programs, including policy-planning and management-capacity building and studies or plans for flood control, drainage improvement, affordable housing and fair housing, emergency management/operations, disaster response and recovery, health, infrastructure improvements, or other efforts to further recovery from Hurricane Harvey or mitigate future disasters and establish plans for comprehensive response and recovery efforts.

	efforts to further recovery from Hurricane Harvey or mitigate future disasters and establish d recovery efforts.
Environmental Assessment	: EXEMPT
Environmental Reviews:	None
Activity Attributes:	None
Activity Supporting Documents:	None



Grantee Activity Number: HouPLN_DA_NA_21-134-000-C788

Activity Title: HOU Planning

Activity Type:

Planning

Project Number:

0002

Projected Start Date:

01/17/2019

Project Draw Block by HUD:

Not Blocked

Activity Draw Block by HUD:

Not Blocked

Block Drawdown By Grantee:

Not Blocked

National Objective:

Not Applicable (for Planning/Administration or Unprogrammed Funds only)

Activity Status:

Under Way

Project Title:

Planning

Projected End Date:

02/28/2028

Project Draw Block Date by HUD:

08/18/2026 by Steven Edwards

Activity Draw Block Date by HUD:

Total Budget:

Grant Number Total Budget Most Impacted and Distressed Budget

B-17-DM-48-0001 \$ 23,014,775.76 \$ 23,014,775.76

B-18-DP-48-0001 \$ 0.00 \$ 0.00

Total: \$23,014,775.76 \$23,014,775.76

Other Funds: \$ 0.00

Total: \$ 23,014,775.76

Benefit Report Type:

NA

Ancillary Activities

None

Projected Accomplishments Total

of community engagement meetings/events

of Plans or Planning Products 20

Activity funds eligible for DREF (Ike Only)



Responsible Organization

Organization Type

Proposed Budget

Houston, City of

Local Government

\$ 23,014,775.76

Location Description:

Activities to take place throughout in the City of Houston. Zip Codes 77001 - 77009, 77011 - 77051, 77053 - 77096, 77098, 77099, 77339, 77345, 77373, 77377, 77489 and 77530.

Activity Description:

The City of Houston planning activities will include community engagement to inform the City's recovery plan development and to support various city-wide housing activities. The City may also use these funds to study specific topics related to mitigation or resilience or plan for specific projects that could address impacts of Hurricane Harvey or the recurring nature of disasters in Houston. The types of studies or plans could include flood control, drainage improvement, resilient housing solutions, fair housing, homelessness, surge protection, economic development, infrastructure improvements, or other efforts to further recovery from Hurricane Harvey, mitigate future damages and establish plans for comprehensive recovery efforts.

recovery from numicane narvey, ming	ate ruture damages and	r establish plans for comprehensive recovery elloris.
Environmental Assessment	: EXEMPT	
Environmental Reviews:	None	
Activity Attributes:	None	
Activity Supporting Documents:	:	None



Grantee Activity Number: PLANNING

Activity Title: State Planning

Activity Type:

Planning

Project Number:

0002

Projected Start Date:

06/24/2018

Project Draw Block by HUD:

Not Blocked

Activity Draw Block by HUD:

Not Blocked

Block Drawdown By Grantee:

Not Blocked

National Objective:

Not Applicable (for Planning/Administration or Unprogrammed Funds only)

Activity Status:

Under Way

Project Title:

Planning

Projected End Date:

06/24/2025

Project Draw Block Date by HUD:

08/18/2026 by Steven Edwards

Activity Draw Block Date by HUD:

Total Budget:

Grant Number Total Budget Most Impacted and Distressed Budget

B-17-DM-48-0001 \$ 90,242,680.54 \$ 72,194,144.43 B-18-DP-48-0001 \$ 22,137,933.15 \$ 17,710,346.52

Total: \$ 112,380,613.69 \$ 89,904,490.95

Other Funds: \$ 0.00

Total: \$ 112,380,613.69

Benefit Report Type:

Area Benefit (Survey)

Ancillary Activities

None

Projected Beneficiaries Total Low Mod Low/Mod%

of Persons 0.0

Projected Accomplishments Total

of community engagement meetings/events



Responsible OrganizationOrganization TypeProposed BudgetTexas General Land OfficeState Agency\$ 112,380,613.69

Location Description:

Areas impacted by disaster.

Activity Description:

The GLO has allocated 5 percent for planning activities. Because of the vast nature of Hurricane Harvey disaster and the recurring nature of disasters in the region, the GLO will concentrate on regional approaches in addition to specific local solutions to promote sound longterm recovery.

Environmental Assessment: EXEMPT

Environmental Reviews: None

Activity Attributes: None

Activity Supporting Documents: None



Grantee Activity Number: Planning[H5b]_20-152-000-

C177 TexasA&MUniversity

Activity Title: Planning

Activity Type:

Planning

Project Number:

0002

Projected Start Date:

08/12/2020

Project Draw Block by HUD:

Not Blocked

Activity Draw Block by HUD:

Not Blocked

Block Drawdown By Grantee:

Not Blocked

National Objective:

Not Applicable (for Planning/Administration or Unprogrammed Funds only)

Activity Status:

Under Way

Project Title:

Planning

Projected End Date:

10/31/2025

Project Draw Block Date by HUD:

08/18/2026 by Steven Edwards

Activity Draw Block Date by HUD:

Total Budget:

Grant Number Total Budget Most Impacted and Distressed Budget

B-17-DM-48-0001 \$ 2,000,000.00 \$ 1,600,000.00

B-18-DP-48-0001 \$ 0.00 \$ 0.00

<u>Total:</u> **\$2,000,000.00 \$1,600,000.00**

Other Funds: \$ 0.00

Total: \$ 2,000,000.00

Benefit Report Type:

NA

Ancillary Activities



Responsible Organization

Organization Type

Proposed Budget

TEXAS A&M AGRILIFE EXTENSION SERVICE

Other

\$ 2,000,000.00

Location Description:

This project will support communities affected by Hurricane Harvey as identified by HUD and the State of Texas.

Activity Description:

The Texas Community Watershed Partners (TWCP) utilizes the Community Health and Resource Management (CHARM) scenario platform to help communities make informed planning decisions by hosting workshops throughout disaster-impacted areas.

Through post-Harvey community surveys, the Texas General Land Office (GLO) identified critical community needs, including better disaster information, comprehensive planning tools,

and capacity building activities.

The CHARM software is currently bolstering local planning efforts by running scenario planning workshops with local communities. When integrated with the disaster database project, this enhancement would provide local communities with the information, tools, and technical expertise to make informed planning decisions.

information, tools, and technical experti-	se to make informed planning decisions.
Environmental Assessment:	EXEMPT
Environmental Reviews:	None
Activity Attributes:	lone
Activity Supporting Documents:	None



Grantee Activity Number: Planning[H5b] 20-165-000-

C238 TexasA&MUniversity

Activity Status:

Projected End Date:

08/18/2026 by Steven Edwards

Project Draw Block Date by HUD:

Activity Draw Block Date by HUD:

Project Title:

Under Way

Planning

08/31/2023

Activity Title: Planning

Activity Type:

Planning

Project Number:

0002

Projected Start Date:

10/23/2020

Project Draw Block by HUD:

Not Blocked

Activity Draw Block by HUD:

Not Blocked

Block Drawdown By Grantee:

Not Blocked

National Objective:

Not Applicable (for Planning/Administration or Unprogrammed Funds only)

Total Budget:

Grant Number Most Impacted and Distressed Budget Total Budget

B-17-DM-48-0001 \$ 1,500,000.00 \$ 1,200,000.00

\$ 0.00 B-18-DP-48-0001 \$ 0.00

Total: \$ 1,500,000.00 \$ 1,200,000.00

Other Funds: \$ 0.00

Total: \$ 1,500,000.00

Benefit Report Type:

NA

Ancillary Activities



Responsible Organization

Organization Type

Proposed Budget

THE TEXAS A&M UNIVERSITY SYSTEM

Other

\$ 1,500,000.00

Location Description:

This project and system will assist in information collection and sharing for the State of Texas.

Activity Description:

The Texas GLO and A&M University are working to create and oversee a system capable of securing the state's disaster data needs, which will ultimately serve as a critical tool assisting Texas communities develop better disaster recovery and mitigation plans known as the Texas Disaster Information System (TDIS).

Environmental Assessment: EXEMPT

Environmental Reviews: None

Activity Attributes: None

Activity Supporting Documents: None



Grantee Activity Number: Planning[H5b]_21-245-000-

D081 TexasA&MUniversity

Activity Title: Planning

Activity Type:

Planning

Project Number:

0002

Projected Start Date:

02/14/2022

Project Draw Block by HUD:

Not Blocked

Activity Draw Block by HUD:

Not Blocked

Block Drawdown By Grantee:

Not Blocked

National Objective:

Not Applicable (for Planning/Administration or Unprogrammed Funds only)

N. . A

Activity Status:

Under Way

Project Title:

Planning

Projected End Date:

11/30/2027

Project Draw Block Date by HUD:

08/18/2026 by Steven Edwards

Activity Draw Block Date by HUD:

Total Budget:

Grant Number Total Budget Most Impacted and Distressed Budget

B-17-DM-48-0001 \$8,500,000.00 \$6,800,000.00

B-18-DP-48-0001 \$ 0.00 \$ 0.00

<u>Total:</u> **\$ 8,500,000.00 \$ 6,800,000.00**

Other Funds: \$ 0.00

Total: \$8,500,000.00

Benefit Report Type:

NA

Ancillary Activities



Responsible Organization

Organization Type

Proposed Budget

TEXAS A & M UNIVERSITY AT GALVESTON

Other

\$ 8,500,000.00

Location Description:

This project and system will assist in information collection and sharing for the State of Texas.

Activity Description:

The Texas GLO and A&M University are working to create and oversee a system capable of securing the state's disaster data needs, which will ultimately serve as a critical tool assisting Texas communities develop better disaster recovery and mitigation plans known as the Texas Disaster Information System (TDIS).

Environmental Assessment: EXEMPT

Environmental Reviews: None

Activity Attributes: None

Activity Supporting Documents: None



Grantee Activity Number: Planning[H5b] 21-245-000-

D082 TexasA&MUniversity

Activity Title: Planning

Activity Type:

Planning

Project Number:

0002

Projected Start Date:

03/18/2024

Project Draw Block by HUD:

Not Blocked

Activity Draw Block by HUD:

Not Blocked

Block Drawdown By Grantee:

Not Blocked

National Objective:

Not Applicable (for Planning/Administration or Unprogrammed Funds only)

Activity Status:

Under Way

Project Title:

Planning

Projected End Date:

11/15/2028

Project Draw Block Date by HUD:

08/18/2026 by Steven Edwards

Activity Draw Block Date by HUD:

Total Budget:

Grant Number Total Budget Most Impacted and Distressed Budget

B-17-DM-48-0001 \$ 10,000,000.00 \$ 8,000,000.00

B-18-DP-48-0001 \$ 0.00 \$ 0.00

<u>Total:</u> **\$ 10,000,000.00 \$ 8,000,000.00**

Other Funds: \$ 0.00

Total: \$ 10,000,000.00

Benefit Report Type:

NA

Ancillary Activities



 Responsible Organization
 Organization Type
 Proposed Budget

 TEXAS A & M UNIVERSITY AT GALVESTON
 Other
 \$ 10,000,000.00

Location Description:

Activity Description:

The Texas GLO and A&M University are working to create and oversee a system capable of securing the state's disaster data needs, which will ultimately serve as a critical tool assisting Texas communities develop better disaster recovery and mitigation plans known as the Texas Disaster Information System (TDIS).

plans known as the Texas Disaster Information System (TDIS).				
Environmental Assessment:				
Environmental Reviews:	None			
Activity Attributes:	None			
Activity Supporting Documents	None			



Grantee Activity Number: Planning[H5b]_22-093-000-

D262 TexasA&MUniversity

Activity Title: Planning

Activity Type:

Planning

Project Number:

0002

Projected Start Date:

09/17/2022

Project Draw Block by HUD:

Not Blocked

Activity Draw Block by HUD:

Not Blocked

Block Drawdown By Grantee:

Not Blocked

National Objective:

Not Applicable (for Planning/Administration or Unprogrammed Funds only)

Activity Status:

Under Way

Project Title:

Planning

Projected End Date:

06/30/2027

Project Draw Block Date by HUD:

08/18/2026 by Steven Edwards

Activity Draw Block Date by HUD:

Total Budget:

Grant Number Total Budget Most Impacted and Distressed Budget

B-17-DM-48-0001 \$ 2,086,380.00 \$ 1,669,104.00

B-18-DP-48-0001 \$ 0.00 \$ 0.00

<u>Total:</u> **\$ 2,086,380.00 \$ 1,669,104.00**

Other Funds: \$ 0.00

Total: \$ 2,086,380.00

Benefit Report Type:

NA

Ancillary Activities



 Responsible Organization
 Organization Type
 Proposed Budget

 TEXAS A&M AGRILIFE EXTENSION SERVICE
 Other
 \$ 0.00

Texas General Land Office State Agency \$ 0.00

Location Description:

This project will assist communities affected by Hurricane Harvey in the HUD identified most impacted and distressed areas.

Activity Description:

The Texas A&M AgriLife Extension Service's Green Infrastructure for Texas (GIFT) Program empowers Texans, such as those affected by disasters, to build resilient communities adaptable to social, economic, and environmental change. The GIFT Program provides necessary resources about nature-based solutions to stormwater management. Through outreach, coalitionbuilding, education, and on-the-ground projects, GIFT inspires communities to implement Green Infrastructure (GI) projects at any scale.

Environmental Assessment: EXEMPT

Environmental Reviews: None

Activity Attributes: None

Activity Supporting Documents: None

Project # / 0003 / City of Houston



Grantee Activity Number: HouBP_DA_LMI_21-134-000-C788_ACQ

Activity Title: HOU Buyout

Activity Type:

Acquisition - buyout of residential properties

Project Number:

0003

Projected Start Date:

01/04/2019

Project Draw Block by HUD:

Not Blocked

Activity Draw Block by HUD:

Not Blocked

Block Drawdown By Grantee:

Not Blocked

National Objective:

Low/Mod: Benefit to low- and moderate-income persons/families

Activity Status:

Under Way

Project Title:

City of Houston

Projected End Date:

02/28/2028

Project Draw Block Date by HUD:

08/18/2026 by Steven Edwards

Activity Draw Block Date by HUD:

Total Budget:

Grant Number Total Budget Most Impacted and Distressed Budget

B-17-DM-48-0001 \$ 42,771,139.10 \$ 42,771,139.10

B-18-DP-48-0001 \$ 0.00 \$ 0.00

<u>Total:</u> **\$42,771,139.10 \$42,771,139.10**

Other Funds: \$ 0.00

Total: \$ 42,771,139.10

Benefit Report Type:

Area Benefit (Census)

Ancillary Activities

None

Projected Beneficiaries Total Low Mod Low/Mod%

of Persons 37910 23155 8180 82.66

Projected Accomplishments Total

of Singlefamily Units

of Multifamily Units 626 # of Housing Units 626



Activity funds eligible for DREF (Ike Only)

Total acquisition compensation to owners

of Parcels acquired voluntarily

of Parcels acquired by admin settlement

of Parcels acquired by condemnation

of Properties

LMI%: 82.66

Proposed budgets for organizations carrying out Activity:

Responsible Organization Organization Type Proposed Budget

Houston, City of Local Government \$42,771,139.10

Location Description:

Activities to take place throughout in the City of Houston. Zip Codes 77001 - 77009, 77011 - 77051, 77053 - 77096, 77098, 77099, 77339, 77345, 77373, 77377, 77489 and 77530.

Activity Description:

The Harvey Buyout Program will remove multifamily housing units from areas with high flood risk. The acquisition of the existing multifamily properties and land will create green space, park amenities, and/or detention areas. This will serve to reduce density in vulnerable areas. The program is intended to assist residents with moving out of areas that have been impacted by multiple disasters or are at high risk of flooding from future disasters. The program is also intended to reduce the impact of future disasters by creation of open space and detention areas to help absorb water and mitigate street and residential flooding in the future. The acquisition of 5312 Clarewood Drive is dually funded with the 2016 Floods Buyout Program and the Harvey Buyout Program, with the beneficiaries of this project attributed to activity 19-076-008_MI_BP-LMI_Houston. Removing these housing units will serve 42,120 LMI beneficiaries. These activities will meet the low to moderate-income area benefit national objective.

Environmental Assessment: UNDERWAY

Environmental Reviews: None

Activity Attributes: None

Activity Supporting Documents: None



Grantee Activity Number: HouBP_DA_LMI_21-134-000-C788_RA

Activity Title: HOU Relocation Assistance

Activity Type:

Relocation payments and assistance

Project Number:

0003

Projected Start Date:

12/11/2018

Project Draw Block by HUD:

Not Blocked

Activity Draw Block by HUD:

Not Blocked

Block Drawdown By Grantee:

Not Blocked

National Objective:

Low/Mod: Benefit to low- and moderate-income persons/families

Activity Status:

Under Way

Project Title:

City of Houston

Projected End Date:

02/28/2028

Project Draw Block Date by HUD:

08/18/2026 by Steven Edwards

Activity Draw Block Date by HUD:

Total Budget:

Grant Number Total Budget Most Impacted and Distressed Budget

B-17-DM-48-0001 \$ 16,148,561.91 \$ 16,148,561.91

B-18-DP-48-0001 \$ 0.00 \$ 0.00

Total: \$ 16,148,561.91 \$ 16,148,561.91

Other Funds: \$ 0.00

Total: \$ 16,148,561.91

Benefit Report Type:

Direct (Households)

Ancillary Activities

Projected Beneficiaries	Total	Low	Mod	Low/Mod%
# Renter Households	626		626	100.00
# Owner Households				0.0
# of Households	626		626	100.00



Responsible Organization

Organization Type

Proposed Budget

Houston, City of

Local Government

\$ 16,148,561.91

Location Description:

Activities to take place throughout in the City of Houston. Zip Codes 77001 - 77009, 77011 - 77051, 77053 - 77096, 77098, 77099, 77339, 77345, 77373, 77377, 77489 and 77530.

Activity Description:

The City of Houston will offer relocation assistance that will assist multifamily units from areas with high flood risk. The Program is voluntary and is intended to assist residents with moving out of areas that have been impacted by multiple disasters or are at high risk of flooding from future disasters. The Program is also intended to reduce the impact of future disasters while encouraging targeted revitalization efforts and the creation of open space. The Program will remove an estimated 626 multifamily units from areas with high flood risk. These activities will meet low to the moderate-income national objective and will serve 626 LMI beneficiaries under direct assistance.

Environmental Assessment:	EXEMPT		
Environmental Reviews:	None		
Activity Attributes:	lone		
Activity Supporting Documents:		None	



Grantee Activity Number: HouERP_DA_LMI_21-134-000-C788

Activity Title: HOU Economic Revitalization

Activity Type:

Econ. development or recovery activity that creates/retains jobs

Project Number:

0003

Projected Start Date:

01/18/2019

Project Draw Block by HUD:

Not Blocked

Activity Draw Block by HUD:

Not Blocked

Block Drawdown By Grantee:

Not Blocked

National Objective:

Low/Mod: Benefit to low- and moderate-income persons/families

Activity Status:

Under Way

Project Title:

City of Houston

Projected End Date:

02/28/2028

Project Draw Block Date by HUD:

08/18/2026 by Steven Edwards

Activity Draw Block Date by HUD:

Total Budget:

Grant Number Total Budget Most Impacted and Distressed Budget

B-17-DM-48-0001 \$ 24,168,107.08 \$ 24,168,107.08

B-18-DP-48-0001 \$ 0.00 \$ 0.00

Total: \$24,168,107.08 \$24,168,107.08

Other Funds: \$ 0.00

Total: \$ 24,168,107.08

Benefit Report Type:

Direct (Person)

Ancillary Activities

None

Projected Beneficiaries	Total	Low	Mod	Low/Mod%
# of Persons	150		150	100.00
# of Permanent Jobs Retained				0.0
# of Permanent Jobs Created	150		150	100.00

Total

Projected Accomplishments

of Businesses



Responsible Organization Organization Type Proposed Budget

Houston, City of Local Government \$24,168,107.08

Location Description:

Activities to take place throughout in the City of Houston. Zip Codes 77001 - 77009, 77011 - 77051, 77053 - 77096, 77098, 77099, 77339, 77345, 77373, 77377, 77489 and 77530.

Activity Description:

Activity Attributes:

The City of Houston will offer an Economic Revitalization Program, which will support a comprehensive recovery. The Activity will include creation or retention of jobs for LMI persons through the provision of capital and technical assistance to businesses, including microenterprises. Assistance will be provided through grants. Economic revitalization activities will meet the low to the moderate-income national objective.

moderate-income national objective.	The bo provided through grante. Economic fortaineation activities will most the low to the
Environmental Assessment:	EXEMPT
Environmental Reviews:	None

Activity Supporting Documents: None



Grantee Activity Number: HouHBAP-2 DA LMI 21-134-000-C788

Activity Title: HOU Homebuyer Assistance Round 2

Activity Type:

Homeownership Assistance to low- and moderate-income

Project Number:

0003

Projected Start Date:

04/09/2025

Project Draw Block by HUD:

Not Blocked

Activity Draw Block by HUD:

Not Blocked

Block Drawdown By Grantee:

Not Blocked

National Objective:

Low/Mod: Benefit to low- and moderate-income persons/families

Activity Status:

Under Way

Project Title:

City of Houston

Projected End Date:

02/28/2028

Project Draw Block Date by HUD:

08/18/2026 by Steven Edwards

Activity Draw Block Date by HUD:

Total Budget:

Grant Number Total Budget Most Impacted and Distressed Budget

B-17-DM-48-0001 \$ 13,860,000.00 \$ 13,860,000.00

B-18-DP-48-0001 \$ 0.00 \$ 0.00

\$ 13,860,000.00 Total: \$ 13,860,000.00

Other Funds: \$ 0.00

\$ 13,860,000.00 Total:

Benefit Report Type:

Direct (Households)

Ancillary Activities

None

Projected Beneficiaries Total Mod Low/Mod% Low # Owner Households 100 100 100.00 100.00 # of Households 100 100

Projected Accomplishments Total # of Singlefamily Units

of Multifamily Units



of Housing Units 100

Proposed budgets for organizations carrying out Activity:

Responsible Organization

Organization Type

Proposed Budget

Houston, City of

Local Government

\$ 13,860,000.00

Location Description:

Activities to take place throughout in the City of Houston. Zip Codes 77001 - 77009, 77011 - 77051, 77053 - 77096, 77098, 77099, 77339, 77345, 77373, 77377, 77489 and 77530.

Activity Description:

The City of Houston will provide a Homebuyer Assistance Program, which will assist eligible applicant households earning up to 80% of the AMI with purchasing a home. The Homebuyer Assistance Program will prioritize households that were impacted by Hurricane Harvey to facilitate the movement of LMI households into new homes after their homes were damaged by Hurricane Harvey. Assistance may include Down-payment Assistance, closing-cost assistance, principal buydowns, and other direct financial assistance to homebuyers to finance the purchase of a home. The maximum amount of assistance to be provided under the Program per unit is up to one hundred twenty-five thousand dollars (\$125,000). These activities will meet the moderate income national objective.

Environmental Assessment	: EXEMPT		
Environmental Reviews:	None		
Activity Attributes:	None		
Activity Supporting Documents:		None	



Grantee Activity Number: HouHBAP-2_DA_UN_21-134-000-C788

Activity Title: HOU Homebuyer Assistance Round 2

Activity Type:

Homeownership Assistance (with waiver only)

Project Number:

0003

Projected Start Date:

04/09/2025

Project Draw Block by HUD:

Not Blocked

Activity Draw Block by HUD:

Not Blocked

Block Drawdown By Grantee:

Not Blocked

National Objective:

Urgent Need: A community development need having a particular urgency because existing conditions pose a serious and immediate

threat to the health and welfare of the community

Activity Status:

Under Way

Project Title:

City of Houston

Projected End Date:

02/28/2028

Project Draw Block Date by HUD:

08/18/2026 by Steven Edwards

Activity Draw Block Date by HUD:

Total Budget:

Grant Number Total Budget Most Impacted and Distressed Budget

B-17-DM-48-0001 \$ 5,940,000.00 \$ 5,940,000.00

B-18-DP-48-0001 \$ 0.00 \$ 0.00

Total: \$5,940,000.00 \$5,940,000.00

Other Funds: \$ 0.00

Total: \$ 5,940,000.00

Benefit Report Type:

Direct (Households)

Ancillary Activities

None

Projected Beneficiaries Total Low Mod Low/Mod%

 # Owner Households
 54
 0.00

 # of Households
 54
 0.00

Projected Accomplishments Total

of Singlefamily Units 54



of Housing Units 54

Proposed budgets for organizations carrying out Activity:

Responsible Organization Organization Type Proposed Budget

Houston, City of Local Government \$ 5,940,000.00

Location Description:

Activities to take place throughout in the City of Houston. Zip Codes 77001 - 77009, 77011 - 77051, 77053 - 77096, 77098, 77099, 77339, 77345, 77373, 77377, 77489 and 77530.

Activity Description:

The City of Houston will provide a Homebuyer Assistance Program, which will assist eligible applicant households earning up to 120% of the AMI with purchasing a home. The Homebuyer Assistance Program will prioritize households that were impacted by Hurricane Harvey to facilitate the movement of LMI households into new homes after their homes were damaged by Hurricane Harvey. Assistance may include Down-payment Assistance, closing-cost assistance, principal buydowns, and other direct financial assistance to homebuyers to finance the purchase of a home. The maximum amount of assistance to be provided under the Program per unit is up to one hundred twenty-five thousand dollars (\$125,000). These activities will meet the urgent need national objective.

Environmental Assessment	: EXEMPT		
Environmental Reviews:	None		
Activity Attributes:	None		
Activity Supporting Documents:		None	



Grantee Activity Number: HouHBAP_DA_LMI_21-134-000-C788

Activity Title: HOU Homebuyer Assistance

Activity Type:

Homeownership Assistance to low- and moderate-income

Project Number:

0003

Projected Start Date:

01/04/2019

Project Draw Block by HUD:

Not Blocked

Activity Draw Block by HUD:

Not Blocked

Block Drawdown By Grantee:

Not Blocked

National Objective:

Low/Mod: Benefit to low- and moderate-income persons/families

Activity Status:

Under Way

Project Title:

City of Houston

Projected End Date:

02/28/2028

Project Draw Block Date by HUD:

08/18/2026 by Steven Edwards

Activity Draw Block Date by HUD:

Total Budget:

Grant Number Total Budget Most Impacted and Distressed Budget

B-17-DM-48-0001 \$ 10,659,214.56 \$ 10,659,214.56

B-18-DP-48-0001 \$ 0.00 \$ 0.00

Total: \$10,659,214.56 \$10,659,214.56

Other Funds: \$ 0.00

Total: \$ 10,659,214.56

Benefit Report Type:

Direct (Households)

Ancillary Activities

None

 Projected Beneficiaries
 Total
 Low
 Mod
 Low/Mod%

 # Owner Households
 285
 285
 100.00

 # of Households
 285
 285
 100.00

Projected Accomplishments
of Singlefamily Units

285

of Housing Units 285



Responsible Organization

Organization Type

Proposed Budget

Houston, City of Local Government

\$ 10,659,214.56

Location Description:

Activities to take place throughout in the City of Houston. Zip Codes 77001 - 77009, 77011 - 77051, 77053 - 77096, 77098, 77099, 77339, 77345, 77373, 77377, 77489 and 77530.

Activity Description:

The City of Houston will provide a Homebuyer Assistance Program, which will assist eligible applicant households earning up to 80% of the AMI with purchasing a home. The Homebuyer Assistance Program will prioritize households that were impacted by Hurricane Harvey to facilitate the movement of LMI households into new homes after their homes were damaged by Hurricane Harvey. Assistance may include Down-payment Assistance, closing-cost assistance, principal buydowns, and other direct financial assistance to homebuyers to finance the purchase of a home. These activities will meet low to the moderate-income national objective.

national objective.			
Environmental Assessment	: EXEMPT		
Environmental Reviews:	None		
Activity Attributes:	None		
Activity Supporting Documents:		None	



Grantee Activity Number: HouHBAP_DA_UN_21-134-000-C788

Activity Title: HOU Homebuyer Assistance

Activity Type:

Homeownership Assistance (with waiver only)

Project Number:

0003

Projected Start Date:

01/04/2019

Project Draw Block by HUD:

Not Blocked

Activity Draw Block by HUD:

Not Blocked

Block Drawdown By Grantee:

Not Blocked

National Objective:

Urgent Need: A community development need having a particular urgency because existing conditions pose a serious and immediate

threat to the health and welfare of the community

Activity Status:

Under Way

Project Title:

City of Houston

Projected End Date:

02/28/2028

Project Draw Block Date by HUD:

08/18/2026 by Steven Edwards

Activity Draw Block Date by HUD:

Total Budget:

Grant Number Total Budget Most Impacted and Distressed Budget

B-17-DM-48-0001 \$ 7,721,092.73 \$ 7,721,092.73

B-18-DP-48-0001 \$ 0.00 \$ 0.00

<u>Total:</u> **\$7,721,092.73 \$7,721,092.73**

Other Funds: \$ 0.00

Total: \$ 7,721,092.73

Benefit Report Type:

Direct (Households)

Ancillary Activities

None

Projected Beneficiaries Total Low Mod Low/Mod%

 # Owner Households
 303
 0.00

 # of Households
 303
 0.00

Projected Accomplishments
of Singlefamily Units
200



of Multifamily Units

of Housing Units 200

Proposed budgets for organizations carrying out Activity:

Responsible Organization Organization Type Proposed Budget

Houston, City of Local Government \$7,721,092.73

Location Description:

Activities to take place throughout in the City of Houston. Zip Codes 77001 - 77009, 77011 - 77051, 77053 - 77096, 77098, 77099, 77339, 77345, 77373, 77377, 77489 and 77530.

Activity Description:

Activity Attributes:

The City of Houston will provide a Homebuyer Assistance Program, which will assist eligible applicant households earning up to 120% of the AMI with purchasing a home. The Homebuyer Assistance Program will prioritize households that were impacted by Hurricane Harvey to facilitate the movement of LMI households into new homes after their homes were damaged by Hurricane Harvey. Assistance may include Down-payment Assistance, closing-cost assistance, principal buydowns, and other direct financial assistance to homebuyers to finance the purchase of a home. These activities will meet the urgent need national objective.

financial assistance to homebuyers to fin objective.	ance the purchase of a home.	These activities will meet the urgent need national
Environmental Assessment:	EXEMPT	

Environmental Reviews: None

Activity Supporting Documents: None



Grantee Activity Number: HouHoAP[CM]_DA_LMI_21-134-000-C788

Activity Title: HOU HAP City Managed Rehab. and Recon.

Activity Type:

Rehabilitation/reconstruction of residential structures

Project Number:

0003

Projected Start Date:

01/17/2019

Project Draw Block by HUD:

Not Blocked

Activity Draw Block by HUD:

Not Blocked

Block Drawdown By Grantee:

Not Blocked

National Objective:

Low/Mod: Benefit to low- and moderate-income persons/families

Activity Status:

Under Way

Project Title:

City of Houston

Projected End Date:

02/28/2028

Project Draw Block Date by HUD:

08/18/2026 by Steven Edwards

Activity Draw Block Date by HUD:

Total Budget:

Grant Number Total Budget Most Impacted and Distressed Budget

B-17-DM-48-0001 \$ 55,812,557.65 \$ 55,812,557.65

B-18-DP-48-0001 \$ 0.00 \$ 0.00

<u>Total:</u> **\$ 55,812,557.65 \$ 55,812,557.65**

Other Funds: \$ 0.00

Total: \$ 55,812,557.65

Benefit Report Type:

Direct (Households)

Ancillary Activities

None

 Projected Beneficiaries
 Total
 Low
 Mod
 Low/Mod%

 # Owner Households
 281
 281
 100.00

 # of Households
 281
 281
 100.00

Projected Accomplishments

of Singlefamily Units

281

of Housing Units 281



of Targeted Section 3 Labor Hours

of Section 3 Labor Hours

of Total Labor Hours

of Elevated Structures

98

of Substantially Rehabilitated Units

ELI Households (0-30% AMI)

Activity funds eligible for DREF (Ike Only)

#Units with other green

#Units deconstructed

#Sites re-used

#Units exceeding Energy Star

#Units with bus/rail access

#Low flow showerheads

#Low flow toilets

#Units with solar panels

#Dishwashers replaced

#Clothes washers replaced

#Refrigerators replaced

#Light fixtures (outdoors) replaced

#Light Fixtures (indoors) replaced

#Replaced hot water heaters

#Replaced thermostats

#Efficient AC added/replaced

#High efficiency heating plants

#Additional Attic/Roof Insulation

#Energy Star Replacement Windows

of Properties

Proposed budgets for organizations carrying out Activity:

Responsible Organization Organization Type Proposed Budget Houston, City of Local Government \$ 55,812,557.65

Location Description:

Activities to take place throughout in the City of Houston. Zip Codes 77001 - 77009, 77011 - 77051, 77053 - 77096, 77098, 77099, 77339, 77345, 77373, 77377, 77489 and 77530.

Activity Description:

The City of Houston will manage and complete the construction process for the rehabilitation or reconstruction of damaged homes on behalf of homeowners. The City anticipates contracting with a firm(s) to provide design and construction services for the rehabilitation or reconstruction of damaged properties. These activities will meet low to the moderate-income national objective.



Environmental Assessment: UNDERWAY

Environmental Reviews: None

Activity Attributes: None

Activity Supporting Documents: None



Grantee Activity Number: HouHoAP[CM]_DA_UN_21-134-000-C788

Activity Title: HOU HAP City Managed Rehab. and Recon.

Activity Type:

Rehabilitation/reconstruction of residential structures

Project Number:

0003

Projected Start Date:

01/18/2019

Project Draw Block by HUD:

Not Blocked

Activity Draw Block by HUD:

Not Blocked

Block Drawdown By Grantee:

Not Blocked

National Objective:

Urgent Need: A community development need having a particular urgency because existing conditions pose a serious and immediate

threat to the health and welfare of the community

Activity Status:

Under Way

Project Title:

City of Houston

Projected End Date:

02/28/2028

Project Draw Block Date by HUD:

08/18/2026 by Steven Edwards

Activity Draw Block Date by HUD:

Total Budget:

Grant Number Total Budget Most Impacted and Distressed Budget

B-17-DM-48-0001 \$ 503,600.99 \$ 503,600.99

B-18-DP-48-0001 \$ 0.00 \$ 0.00

<u>Total:</u> **\$503,600.99 \$503,600.99**

Other Funds: \$ 0.00

Total: \$ 503,600.99

Benefit Report Type:

Direct (Households)

Ancillary Activities

None

Projected Beneficiaries	Total	Low	Mod	Low/Mod%
# Renter Households				0.0
# Owner Households	11			0.00
# of Households	11			0.00

Projected Accomplishments Total



of Singlefamily Units 3 # of Multifamily Units # of Housing Units 3 # of Targeted Section 3 Labor Hours # of Section 3 Labor Hours # of Total Labor Hours # of Elevated Structures 1 # of Substantially Rehabilitated Units # ELI Households (0-30% AMI) Activity funds eligible for DREF (Ike Only) #Units with other green **#Units deconstructed** #Sites re-used

#Units with bus/rail access

#Units exceeding Energy Star

#Low flow showerheads

#Low flow toilets

#Units with solar panels

#Dishwashers replaced

#Clothes washers replaced

#Refrigerators replaced

#Light fixtures (outdoors) replaced

#Light Fixtures (indoors) replaced

#Replaced hot water heaters

#Replaced thermostats

#Efficient AC added/replaced

#High efficiency heating plants

#Additional Attic/Roof Insulation

#Energy Star Replacement Windows

of Properties

Proposed budgets for organizations carrying out Activity:

Responsible OrganizationOrganization TypeProposed BudgetHouston, City ofLocal Government\$ 503,600.99

Location Description:

Activities to take place throughout in the City of Houston. Zip Codes 77001 - 77009, 77011 - 77051, 77053 - 77096, 77098, 77099, 77339, 77345, 77373, 77377, 77489 and 77530.

Activity Description:

The City of Houston will manage and complete the construction process for the rehabilitation or reconstruction of damaged homes on behalf of homeowners. The City anticipates contracting with a firm(s) to provide design and construction services for the rehabilitation or reconstruction of damaged properties. These activities will



meet the urgent need national objective.

Environmental Assessment: UNDERWAY

Environmental Reviews: None

Activity Attributes: None

Activity Supporting Documents: None



Grantee Activity Number: HouHoAP[Reimb]_DA_LMI_21-134-000-C788

Activity Title: HOU HAP Reimbursement

Activity Type:

Rehabilitation/reconstruction of residential structures

Project Number:

0003

Projected Start Date:

01/18/2019

Project Draw Block by HUD:

Not Blocked

Activity Draw Block by HUD:

Not Blocked

Block Drawdown By Grantee:

Not Blocked

National Objective:

Low/Mod: Benefit to low- and moderate-income persons/families

Activity Status:

Under Way

Project Title:

City of Houston

Projected End Date:

02/28/2028

Project Draw Block Date by HUD:

08/18/2026 by Steven Edwards

Activity Draw Block Date by HUD:

Total Budget:

Grant Number Total Budget Most Impacted and Distressed Budget

B-17-DM-48-0001 \$ 7,440,381.40 \$ 7,440,381.40

B-18-DP-48-0001 \$ 0.00 \$ 0.00

Total: \$7,440,381.40 \$7,440,381.40

Other Funds: \$ 0.00

Total: \$ 7,440,381.40

Benefit Report Type:

Direct (Households)

Ancillary Activities

None

Projected Beneficiaries	Total	Low	Mod	Low/Mod%
# Renter Households				0.0
# Owner Households	222		222	100.00
# of Households	222		222	100.00

Projected Accomplishments
of Singlefamily Units

222



of Multifamily Units

of Housing Units

of Targeted Section 3 Labor Hours

of Section 3 Labor Hours

of Total Labor Hours

of Elevated Structures

of Substantially Rehabilitated Units

ELI Households (0-30% AMI)

Activity funds eligible for DREF (Ike Only)

#Units with other green

#Units deconstructed

#Sites re-used

#Units exceeding Energy Star

#Units with bus/rail access

#Low flow showerheads

#Low flow toilets

#Units with solar panels

#Dishwashers replaced

#Clothes washers replaced

#Refrigerators replaced

#Light fixtures (outdoors) replaced

#Light Fixtures (indoors) replaced

#Replaced hot water heaters

#Replaced thermostats

#Efficient AC added/replaced

#High efficiency heating plants

#Additional Attic/Roof Insulation

#Energy Star Replacement Windows

of Properties

Proposed budgets for organizations carrying out Activity:

Responsible Organization

Organization Type

222

Proposed Budget

Houston, City of

Local Government

\$ 7,440,381.40

Location Description:

Activities to take place throughout in the City of Houston. Zip Codes 77001 - 77009, 77011 - 77051, 77053 - 77096, 77098, 77099, 77339, 77345, 77373, 77377, 77489 and 77530.

Activity Description:

The City of Houston will offer a reimbursement option to households will have completed partial or full repairs on their homes before applying to the Program. These activities will meet low to the moderate-income national objective.



Environmental Assessment: UNDERWAY

Environmental Reviews: None

Activity Attributes: None

Activity Supporting Documents: None



Grantee Activity Number: HouHoAP[Reimb] DA UN 21-134-000-C788

Activity Title: HOU HAP Reimbursement

Activity Type:

Rehabilitation/reconstruction of residential structures

Project Number:

0003

Projected Start Date:

01/17/2019

Project Draw Block by HUD:

Not Blocked

Activity Draw Block by HUD:

Not Blocked

Block Drawdown By Grantee:

Not Blocked

National Objective:

Urgent Need: A community development need having a particular urgency because existing conditions pose a serious and immediate

threat to the health and welfare of the community

Activity Status:

Under Way

Project Title:

City of Houston

Projected End Date:

02/28/2028

Project Draw Block Date by HUD:

08/18/2026 by Steven Edwards

Activity Draw Block Date by HUD:

Total Budget:

Most Impacted and Distressed Budget Grant Number Total Budget

B-17-DM-48-0001 \$ 4,673,909.60 \$ 4,673,909.60

B-18-DP-48-0001 \$ 0.00 \$ 0.00

Total: \$4,673,909.60 \$ 4,673,909.60

Other Funds: \$ 0.00

Total: \$ 4,673,909.60

Benefit Report Type:

Direct (Households)

Ancillary Activities

None

Projected Beneficiaries Total Mod Low/Mod% Low # Renter Households 0.0

Owner Households 205 0.00 # of Households 205 0.00

Projected Accomplishments Total



of Singlefamily Units 270

of Multifamily Units

of Housing Units 270

of Targeted Section 3 Labor Hours

of Section 3 Labor Hours

of Total Labor Hours

of Elevated Structures

of Substantially Rehabilitated Units

ELI Households (0-30% AMI)

Activity funds eligible for DREF (Ike Only)

#Units with other green

#Units deconstructed

#Sites re-used

#Units exceeding Energy Star

#Units with bus/rail access

#Low flow showerheads

#Low flow toilets

#Units with solar panels

#Dishwashers replaced

#Clothes washers replaced

#Refrigerators replaced

#Light fixtures (outdoors) replaced

#Light Fixtures (indoors) replaced

#Replaced hot water heaters

#Replaced thermostats

#Efficient AC added/replaced

#High efficiency heating plants

#Additional Attic/Roof Insulation

#Energy Star Replacement Windows

of Properties

Proposed budgets for organizations carrying out Activity:

Responsible OrganizationOrganization TypeProposed BudgetHouston, City ofLocal Government\$ 4,673,909.60

Location Description:

Activities to take place throughout in the City of Houston. Zip Codes 77001 - 77009, 77011 - 77051, 77053 - 77096, 77098, 77099, 77339, 77345, 77373, 77377, 77489 and 77530.

Activity Description:

The City of Houston will offer a reimbursement option to households will have completed partial or full repairs on their homes before applying to the Program. These activities will meet the urgent need national objective.



Environmental Assessment: UNDERWAY

Environmental Reviews: None

Activity Attributes: None

Activity Supporting Documents: None



Grantee Activity Number: HouMFRP_DA_LMI_21-134-000-C788

Activity Title: HOU Multifamily Rental

Activity Type:

Affordable Rental Housing

Project Number:

0003

Projected Start Date:

01/04/2019

Project Draw Block by HUD:

Not Blocked

Activity Draw Block by HUD:

Not Blocked

Block Drawdown By Grantee:

Not Blocked

National Objective:

Low/Mod: Benefit to low- and moderate-income persons/families

Activity Status:

Under Way

Project Title:

City of Houston

Projected End Date:

02/28/2028

Project Draw Block Date by HUD:

08/18/2026 by Steven Edwards

Activity Draw Block Date by HUD:

Total Budget:

Grant Number Total Budget Most Impacted and Distressed Budget

B-17-DM-48-0001 \$ 345,124,743.94 \$ 345,124,743.94 B-18-DP-48-0001 \$ 28,436,887.83 \$ 28,436,887.83

Total: \$ 373,561,631.77 \$ 373,561,631.77

Other Funds: \$ 0.00

Total: \$ 373,561,631.77

Benefit Report Type:

Direct (Households)

Ancillary Activities

None

 Projected Beneficiaries
 Total
 Low
 Mod
 Low/Mod%

 # Renter Households
 3572
 3072
 86.00

 # of Households
 3572
 3072
 86.00

Projected AccomplishmentsTotal# of Multifamily Units3572# of Housing Units3572



of Targeted Section 3 Labor Hours

of Section 3 Labor Hours

of Total Labor Hours

Activity funds eligible for DREF (Ike Only)

of Properties

Proposed budgets for organizations carrying out Activity:

Responsible Organization

Organization Type

Proposed Budget

Houston, City of

Local Government

\$ 373,561,631.77

Location Description:

Activities to take place throughout in the City of Houston. Bellfort Park - 4135 West Bellfort, Houston, 77025, Edison Lofts - 7215 W Fuque St, Missouri City, 77489, 900 Winston - 900 Winston, Houston, 77009, South Rice - 5612 South Rice Ave, Houston, 77081, Briarwest Apartments - 12976 Westheimer Rd, Houston, 77077, McKee City Living - 650 McKee St, Houston, 77002, St Elizabeth Place - 4514 Lyons Ave, Houston, 77020, Gala at MacGregor - 102 Carson Ct, Houston, 77004, NHH Avenue J - 5220 Ave J, Houston, 77011, The Gale Winds - 5005 Irvington Blvd, Houston, 77009, Scott Street Lofts - 1320 Scott St, Houston, 77003, West Little York Apartments - 7925 West Little York Rd, Houston, 77040, Avenue on 34th - 2136 W 34th, Houston, 77018, Regency Lofts - 3232 Dixie Rd, Houston, 77021, Canal Lofts - 5601 Canal St, Houston, 77011, NHH Savoy - 6301 Savoy Dr, Houston, 77036, Heritage Senior Residences - 1120 Moy St, Houston, 77007, Dian Street Villas - 1433 Dian St, Houston, 77008, Ella Grand - 2077 South Gessner Rd, Houston, 77063, 2100 Memorial - 2100 Memorial, Houston, 77007, Richmond Senior - 5615 Richmond Ave, Houston, 77057, Summit at Renaissance Park - 12121 Greenspoint Dr, Houston, 77060, Caroline Lofts - 2403 Caroline St, Houston, 77004, Lockwood South - 733 N Drennan St, Houston, 77003, Connect South - 6440 Hillcroft Ave, Houston, 77074, Temenos Place - 1703 Gray St, Houston, 77003, 3300 Caroline Street - 3300 Caroline St, Houston, 77004, The Citadel on Elgin - 3353 Elgin St, Houston, 77004, W Leo Daniels - 8826 Harrell St, Houston, 77093, Hay Center Campus - 3131 Gulf Fwy, Houston, 77003, and Old Spanish Trail Lofts - 5520 Old Spanish Trl, Houston, 77023.

Activity Description:

The City of Houston will offer a Multifamily Rental Housing Program to LMI households. The Program will include new construction, acquisition, and/or rehabilitation of multifamily rental housing, and strategic land Acquisition for multifamily developments. The Program will address the affordable housing shortage and meet the needs of disaster-impacted rental households, including those in public housing. These activities will meet low to the moderate-income national objective. There are a total of 31 complex projects in this activity.

The following complexes are rehabilitaton projects; Bellfort Park, St. Elizabeth Place, The Gale Winds, and W Leo Daniels. The following complexes are new construction projects; Edison Lofts, 900 Winston, South Rice, Briarwest Apartments, McKee City Living, Gala at MacGregor, NHH Avenue J, Scott Street Lofts, West Little York Apartments, Avenue on 34th, Regency Lofts, Canal Lofts, NHH Savoy, Heritage Senior Residences, Dian Street Villas, Ella Grand, 2100 Memorial, Richmond Senior, Summit at Renaissance Park, Caroline Lofts, Lockwood South, Connect South, Temenos Place, 3300 Caroline Street, The Citadel on Elgin, Hay Center Campus, and Old Spanish Trail Lofts.

Environmental Assessment:	UNDERWAY
Environmental Reviews:	None
Activity Attributes Subject to Section 3 Requirements:	No
Activity Supporting Documents:	None



Environmental Reviews: None

Grantee Activity Number: HouPS DA LMI 21-134-000-C788

Activity Title: HOU Public Services

Activity Type: Activity Status:

Public services Under Way

Project Number: Project Title: 0003 City of Houston

Projected Start Date: Projected End Date:

01/18/2019 02/28/2028

Project Draw Block by HUD: Project Draw Block Date by HUD:

Not Blocked 08/18/2026 by Steven Edwards

Activity Draw Block by HUD: Activity Draw Block Date by HUD:

Block Drawdown By Grantee:

Not Blocked

National Objective:

Low/Mod: Benefit to low- and moderate-income persons/families

Total Budget:

Not Blocked

Grant Number Total Budget Most Impacted and Distressed Budget

B-17-DM-48-0001 \$ 20,612,002.50 \$ 20,612,002.50

B-18-DP-48-0001 \$ 0.00 \$ 0.00

<u>Total:</u> **\$ 20,612,002.50 \$ 20,612,002.50**

Other Funds: \$ 0.00

Total: \$ 20,612,002.50

Benefit Report Type:

Direct (Person)



Ancillary Activities

None

Projected Beneficiaries	Total	Low	Mod	Low/Mod%
# of Persons	5600		5600	100.00
# of Cases closed				0.0
# of Cases opened				0.0

Proposed budgets for organizations carrying out Activity:

Responsible OrganizationOrganization TypeProposed BudgetHouston, City ofLocal Government\$ 20,612,002.50

Location Description:

Activities to take place throughout in the City of Houston. Zip Codes 77001 - 77009, 77011 - 77051, 77053 - 77096, 77098, 77099, 77339, 77345, 77373, 77377, 77489 and 77530.

Activity Description:

The City of Houston will provide public services which will provide a comprehensive approach to recovery for city residents. These services will support city residents in finding housing, remedying housing issues, and/or becoming more resilient in future disasters, thus creating a stronger, more prepared community. Services will be made accessible to individuals with wide-ranging barriers through varying outreach strategies, partnerships with organizations serving people with disabilities, and accommodations, as needed. Public services may include housing counseling, legal assistance, transportation services, fair housing services, health/mental health services, employment training, workforce development, and other services to address the needs of those impacted by Hurricane Harvey. These activities will meet low to the moderate-income national objective.

Environmental Assessment	EXEMP1			
Environmental Reviews:	None			
Activity Attributes:	None			
Activity Supporting Documents:		None		



Grantee Activity Number: HouSFDP_DA_LMI_21-134-000-C788

Activity Title: HOU Single Family Development

Activity Type:

Construction of new housing

Project Number:

0003

Projected Start Date:

01/04/2019

Project Draw Block by HUD:

Not Blocked

Activity Draw Block by HUD:

Not Blocked

Block Drawdown By Grantee:

Not Blocked

National Objective:

Low/Mod: Benefit to low- and moderate-income persons/families

Activity Status:

Under Way

Project Title:

City of Houston

Projected End Date:

02/28/2028

Project Draw Block Date by HUD:

08/18/2026 by Steven Edwards

Activity Draw Block Date by HUD:

Total Budget:

Grant Number Total Budget Most Impacted and Distressed Budget

B-17-DM-48-0001 \$ 33,080,986.55 \$ 33,080,986.55

B-18-DP-48-0001 \$ 0.00 \$ 0.00

Total: \$33,080,986.55 \$33,080,986.55

Other Funds: \$ 0.00

Total: \$ 33,080,986.55

Benefit Report Type:

Direct (Households)

Ancillary Activities

None

 Projected Beneficiaries
 Total
 Low
 Mod
 Low/Mod%

 # Owner Households
 226
 226
 100.00

 # of Households
 226
 226
 100.00

Projected AccomplishmentsTotal# of Singlefamily Units226# of Housing Units226



of Targeted Section 3 Labor Hours
of Section 3 Labor Hours
of Total Labor Hours
of Elevated Structures
ELI Households (0-30% AMI)
Activity funds eligible for DREF (Ike Only)
#Units with other green
#Sites re-used
#Units exceeding Energy Star
#Units with bus/rail access
#Low flow showerheads

None

Responsible OrganizationOrganization TypeProposed BudgetHouston, City ofLocal Government\$ 33,080,986.55

Location Description:

#Low flow toilets

#Units with solar panels

Activities to take place throughout in the City of Houston. Zip Codes 77001 - 77009, 77011 - 77051, 77053 - 77096, 77098, 77099, 77339, 77345, 77373, 77377, 77489 and 77530.

Activity Description:

The City of Houston will offer a Single Family Development Program to LMI homebuyers. This Program will work in conjunction with other recovery programs to provide housing options for those directly impacted by Hurricane Harvey and those indirectly impacted due to the resulting shortage of available housing. These activities will meet low to the moderate-income national objective.

Environmental Assessment: UNDERWAY

Activity Attributes

Environmental Reviews:

Subject to Section 3 Requirements: No

Activity Supporting Documents: None



Grantee Activity Number: HouSRP_DA_LMI_21-134-000-C788

Activity Title: HOU Small Rental

Activity Type:

Affordable Rental Housing

Project Number:

0003

Projected Start Date:

01/04/2019

Project Draw Block by HUD:

Not Blocked

Activity Draw Block by HUD:

Not Blocked

Block Drawdown By Grantee:

Not Blocked

National Objective:

Low/Mod: Benefit to low- and moderate-income persons/families

Activity Status:

Under Way

Project Title:

City of Houston

Projected End Date:

02/28/2028

Project Draw Block Date by HUD:

08/18/2026 by Steven Edwards

Activity Draw Block Date by HUD:

Total Budget:

Grant Number Total Budget Most Impacted and Distressed Budget

B-17-DM-48-0001 \$ 12,995,849.57 \$ 12,995,849.57

B-18-DP-48-0001 \$ 0.00 \$ 0.00

<u>Total:</u> **\$ 12,995,849.57 \$ 12,995,849.57**

Other Funds: \$ 0.00

Total: \$ 12,995,849.57

Benefit Report Type:

Direct (Households)

Ancillary Activities

None

Projected Beneficiaries	Total	Low	Mod	Low/Mod%
# Renter Households	31		31	100.00
# of Households	31		31	100.00

Projected AccomplishmentsTotal# of Multifamily Units31# of Housing Units31



of Targeted Section 3 Labor Hours
of Section 3 Labor Hours
of Total Labor Hours
Activity funds eligible for DREF (Ike Only)
of Properties

Proposed budgets for organizations carrying out Activity:

Responsible Organization Organization Proposed Budget

Houston, City of Local Government \$ 12,995,849.57

Location Description:

Activities to take place throughout in the City of Houston. The Berry Center - 3903 Aledo, 3907 Aledo, 4002 Elmwood, Houston, 77051, The Orchard at Hull - 6514 Calhoun St, Houston, 77021, Fulton and James - 2004 Fulton St, 2008 Fulton St, Houston, 77009, Old Spanish Trail Apartments - 3500 Old Spanish Trl, Houston, 77021, and Tabor Street Homes - 1404 Tabor St, Houston, 77009.

Activity Description:

The City of Houston will provide a Small Rental Program to rebuild the affordable rental housing stock by rehabilitating small rental properties (defined in this program as individual buildings with no more than 7 residential units) and create new housing stock through infill development of new small rental properties. The Program will provide financial assistance through forgivable loans to property owners and developers who serve an LMI market. These activities will meet low to the moderate-income national objective. There are a total of five small rental projects in this activity. All complexes are new construction projects; The Berry Center, The Orchard at Hull, Fulton and James, Old Spanish Trail Apartments, and Tabor Street Homes.

Environmental Assessment: UNDERWAY

Environmental Reviews: None

Activity Attributes

Subject to Section 3 Requirements: No

Activity Supporting Documents: None

Project #/ 0004 / Harris County



Grantee Activity Number: HCARP_DA_LMI_19-147-002-B490

HC Affordable Rental Program Activity Title:

Activity Type:

Affordable Rental Housing

Project Number:

0004

Projected Start Date:

02/09/2019

Project Draw Block by HUD:

Not Blocked

Activity Draw Block by HUD:

Not Blocked

Block Drawdown By Grantee:

Not Blocked

National Objective:

Low/Mod: Benefit to low- and moderate-income persons/families

Activity Status:

Under Way

Project Title:

Harris County

Projected End Date:

02/28/2026

Project Draw Block Date by HUD:

08/18/2026 by Steven Edwards

Activity Draw Block Date by HUD:

Total Budget:

Grant Number Total Budget Most Impacted and Distressed Budget

B-17-DM-48-0001 \$ 152,595,541.93 \$ 152,595,541.93 B-18-DP-48-0001 \$ 97,189,112.54 \$ 97,189,112.54

\$ 249,784,654.47 Total:

Other Funds: \$ 0.00

Total: \$ 249,784,654.47

\$ 249,784,654.47

Benefit Report Type:

Direct (Households)

Ancillary Activities

None

Projected Beneficiaries Total Mod Low/Mod% Low # Renter Households 2317 658 1387 88.26 # of Households 2317 658 1387 88.26

Projected Accomplishments Total # of Multifamily Units 2466 # of Housing Units 2466



of Targeted Section 3 Labor Hours

of Section 3 Labor Hours

of Total Labor Hours

Activity funds eligible for DREF (Ike Only)

of Properties

Proposed budgets for organizations carrying out Activity:

Responsible OrganizationOrganization TypeProposed BudgetHarris, CountyLocal Government\$ 249,784,654.47

Location Description:

Activities shall take place in Harris County. The Arbor at Wayforest - 17744 Wayforest Dr, Houston, 77060, Seaside Lodge at Chesapeake Bay - 2802 Larrabee St, Seabrook, 77586, Kingsland Park - 23420 Kingsland Blvd, Katy, 77450, Granada Terrace Apartments - 1301 Avenue A, South Houston, 77587, The Hollows - 2212 Dell Dale St, Houston, 77049, Enclave at Lake Pointe - 12410 N Lake Houston Pkwy, Houston, 77044, Northwood Apartments - 12620 Eastex Fwy, Houston, 77039, Light Rail Lofts - 4600 Main St, Houston, 77002, Bluestem Apartments (North Lake Houston) - 12103 S Sam Houston Pkwy N, Houston, 77044, Sunrise Lofts - 3103 McKinney, Houston, 77003, The Residences at Arbor Oaks - 13101 Jones Rd, Houston, 77070, First Met Senior Apartments - 8870 W Samuel Houston Pkwy, Houston, 77040, The HAY Center Campus - 3131 Gulf Fwy, Houston, 77003, Temenos IV - 1703 Gray St, Houston, 77003, and 3300 Caroline Street - 3300 Caroline St, Houston, 77004.

Activity Description:

Harris County will offer an affordable rental program that will provide affordable housing units for low to moderate income households. The affordable rental program is designed to provide funds for rehabilitation, reconstruction, and new construction of affordable multi-family Housing projects in areas impacted by Hurricane Harvey. These activities will meet low to moderate income national objective. There are a total of 16 complex projects in this activity. The following complexes are rehabilitation projects: Granada Terrace Apartments and Light Rail Lofts. The following complexes are new construction projects: The Arbor at Wayforest, Seaside Lodge at Chesapeake Bay, Kingsland Park, The Hollows, Enclave at Lake Pointe, Northwood Apartments, Bluestem Apartments (North Lake Houston), Sunrise Lofts, The Residences at Arbor Oaks, First Met Senior Apartments, The HAY Center Campus, Temenos IV, 3300 Caroline Street, and Pinnacle Apartments.

Environmental Assessment:	UNDERWAY		
Environmental Reviews:	None		
Activity Attributes:	lone		
Activity Supporting Documents:	N	one	



Grantee Activity Number: HCARP_DA_LMI_19-147-002-B490_PS

Activity Title: HC Affordable Rental Program

Activity Type:

Public services

Project Number:

0004

Projected Start Date:

02/08/2019

Project Draw Block by HUD:

Not Blocked

Activity Draw Block by HUD:

Not Blocked

Block Drawdown By Grantee:

Not Blocked

National Objective:

Low/Mod: Benefit to low- and moderate-income persons/families

Activity Status:

Under Way

Project Title:

Harris County

Projected End Date:

02/28/2026

Project Draw Block Date by HUD:

08/18/2026 by Steven Edwards

Activity Draw Block Date by HUD:

Total Budget:

Grant Number Total Budget Most Impacted and Distressed Budget

B-17-DM-48-0001 \$ 4,582,215.26 \$ 4,582,215.26

B-18-DP-48-0001 \$ 0.00 \$ 0.00

Total: \$4,582,215.26 \$4,582,215.26

Other Funds: \$ 0.00

Total: \$ 4,582,215.26

Benefit Report Type:

Direct (Person)

Ancillary Activities

None

Projected BeneficiariesTotalLowModLow/Mod%# of Persons249249100.00# of Cases closed0.0# of Cases opened0.0



Responsible Organization

Organization Type

Proposed Budget

Harris, County

Local Government

\$ 4,582,215.26

Location Description:

Activities shall take place in Harris County. Zip Codes 77001 - 77009, 77011-77096, 77098-77099, 77336, 77338-77339, 77345, 77346, 77357, 77373, 77375, 77377, 77379, 77383, 77388, 77389, 77396, 77401, 77411, 77413, 77429, 77433, 77447, 77449, 77450, 77477, 77479, 77484, 77489, 77491, 77493, 77494, 77502 - 77508, 77520 - 77521, 77523, 77530, 77532, 77536, 77546, 77547, 77562, 77571, 77572, 77581, 77586, 77587 and 77598.

Activity Description:

Harris County will offer case management services for low to moderate income households of the Affordable Rental Program. The affordable rental program is designed to provide funds for case-management services for displaced renter households. These activities will meet low to moderate income national objective.

These activities will meet low to modera	ate income national objective.
Environmental Assessment:	EXEMPT
Environmental Reviews:	None
Activity Attributes:	None
Activity Supporting Documents:	None



Grantee Activity Number: HCBP_DA_LMH_19-147-002-B490_HA

Activity Title: HC Buyout & Acquisition

Activity Type:

Homeownership Assistance to low- and moderate-income

Project Number:

0004

Projected Start Date:

12/07/2020

Project Draw Block by HUD:

Not Blocked

Activity Draw Block by HUD:

Not Blocked

Block Drawdown By Grantee:

Not Blocked

National Objective:

Low/Mod: Benefit to low- and moderate-income persons/families

Activity Status:

Under Way

Project Title:

Harris County

Projected End Date:

02/28/2026

Project Draw Block Date by HUD:

08/18/2026 by Steven Edwards

Activity Draw Block Date by HUD:

Total Budget:

Grant Number Total Budget Most Impacted and Distressed Budget

B-17-DM-48-0001 \$ 23,759.48 \$ 23,759.48

B-18-DP-48-0001 \$ 0.00 \$ 0.00

<u>Total:</u> **\$23,759.48 \$23,759.48**

Other Funds: \$ 0.00

Total: \$ 23,759.48

Benefit Report Type:

Direct (Households)

Ancillary Activities

None

Projected Beneficiaries Total Low Mod Low/Mod%

Owner Households 0.0
of Households 0.0

Projected Accomplishments Total

of Singlefamily Units

of Multifamily Units



Responsible OrganizationOrganization TypeProposed BudgetHarris CountyLocal Government\$ 0.00Harris, CountyLocal Government\$ 0.00

Location Description:

 $\begin{array}{l} \text{Activities shall take place in Harris County. Zip Codes } 77001 - 77009, 77011-77096, 77098-77099, 77336, 77338-77339, 77345, 77346, 77357, 77365, 77373, 77375, 77377, 77379, 77383, 77388, 77389, 77396, 77401, 77411, 77413, 77429, 77433, 77447, 77449, 77450, 77477, 77479, 77484, 77489, 77491, 77493, 77494, 77502 - 77508, 77520 - 77521, 77523, 77530, 77532, 77536, 77546, 77547, 77562, 77571, 77572, 77581, 77586, 77587 and 77598. \end{array}$

Activity Description:

Harris County will provide homeownership assistance activities for homeowners and tenants being relocated under the involuntary residential buyout program who are located in a floodplain or reside in a repetitive flood area. These activities will meet the low to moderate income national objective.

Environmental Assessment:	EXEMPT		
Environmental Reviews:	None		
Activity Attributes:	None		
Activity Supporting Documents:		None	



Grantee Activity Number: HCBP_DA_LMHI_19-147-002-B490_HI

Activity Title: HC Buyout & Acquisition

Activity Type:

Housing incentives to encourage resettlement

Project Number:

0004

Projected Start Date:

12/07/2020

Project Draw Block by HUD:

Not Blocked

Activity Draw Block by HUD:

Not Blocked

Block Drawdown By Grantee:

Not Blocked

National Objective:

Low/Mod: Benefit to low- and moderate-income persons/families

Activity Status:

Under Way

Project Title:

Harris County

Projected End Date:

02/28/2026

Project Draw Block Date by HUD:

08/18/2026 by Steven Edwards

Activity Draw Block Date by HUD:

Total Budget:

Grant Number Total Budget Most Impacted and Distressed Budget

B-17-DM-48-0001 \$ 3,059,139.65 \$ 3,059,139.65 B-18-DP-48-0001 \$ 2,710,763.48 \$ 2,710,763.48

Total: \$ 5,769,903.13 \$ 5,769,903.13

Other Funds: \$ 0.00

Total: \$ 5,769,903.13

Benefit Report Type:

Direct (Households)

Ancillary Activities

None

Projected Beneficiaries	Total	Low	Mod	Low/Mod%
# Renter Households	1		1	100.00
# Owner Households	129		129	100.00
# of Households	130		130	100.00

Projected Accomplishments

of Singlefamily Units

130



of Housing Units 130

Proposed budgets for organizations carrying out Activity:

Responsible OrganizationOrganization TypeProposed BudgetHarris CountyLocal Government\$ 0.00Harris, CountyLocal Government\$ 0.00

Location Description:

 $\begin{array}{l} \text{Activities shall take place in Harris County. Zip Codes } 77001 - 77009, 77011-77096, 77098-77099, 77336, 77338-77339, 77345, 77346, 77357, 77365, 77375, 77377, 77379, 77383, 77388, 77389, 77396, 77401, 77411, 77413, 77429, 77433, 77447, 77449, 77450, 77477, 77479, 77484, 77489, 77491, 77493, 77494, 77502 - 77508, 77520 - 77521, 77523, 77530, 77532, 77536, 77546, 77547, 77562, 77571, 77572, 77581, 77586, 77587 and 77598. \end{array}$

Activity Description:

Activity Supporting Documents:

Harris County will provide housing incentive activities for beneficiaries of the involuntary residential buyout program who are located in a floodplain or reside in a repetitive flood area. These activities will meet the low to moderate income national objective.

objective.	
Environmental Assessment	EXEMPT
Environmental Reviews:	None
Activity Attributes:	None

None

Grantee Activity Number: HCBP_DA_LMI_19-147-002-B490_ACQ

Activity Title: HC Buyout & Acquisition

Activity Type:

Acquisition - buyout of residential properties

Project Number:

0004

Projected Start Date:

02/09/2019

Project Draw Block by HUD:

Not Blocked

Activity Draw Block by HUD:

Not Blocked

Block Drawdown By Grantee:

Not Blocked

National Objective:

Low/Mod: Benefit to low- and moderate-income persons/families

Activity Status:

Under Way

Project Title:

Harris County

Projected End Date:

02/28/2026

Project Draw Block Date by HUD:

08/18/2026 by Steven Edwards

Activity Draw Block Date by HUD:

08/18/2026 by Steven Edwards

Total Budget:

Grant Number Total Budget Most Impacted and Distressed Budget

B-17-DM-48-0001 \$ 81,820,462.84 \$ 81,820,462.84 B-18-DP-48-0001 \$ 6,985,476.00 \$ 6,985,476.00

Total: \$88,805,938.84 \$88,805,938.84

Other Funds: \$ 0.00

Total: \$88,805,938.84

Benefit Report Type:

Area Benefit (Census)

Ancillary Activities

None

Projected Beneficiaries Total Low Mod Low/Mod%

of Persons 7855 5975 76.07

Projected Accomplishments
of Singlefamily Units

573

of Multifamily Units

of Housing Units 573



LMI%:	76.07

Responsible Organization Organization Type Proposed Budget

Harris, County Local Government \$88,805,938.84

Location Description:

 $\begin{array}{l} \text{Activities shall take place in Harris County. Zip Codes } 77001 - 77009, 77011-77096, 77098-77099, 77336, 77338-77339, 77345, 77346, 77357, 77365, 77373, 77375, 77377, 77379, 77383, 77388, 77389, 77396, 77401, 77411, 77413, 77429, 77433, 77447, 77449, 77450, 77477, 77479, 77484, 77489, 77491, 77493, 77494, 77502 - 77508, 77520 - 77521, 77523, 77530, 77532, 77536, 77546, 77547, 77562, 77571, 77572, 77581, 77586, 77587 and 77598. \end{array}$

Activity Description:

Harris County will offer buyout assistance for residential properties including 5 MHU parks. Assistance will be provided to residential property owners who are located in a floodplain or reside in a repetitive flood area. The County estimates it will acquire approximately 573 housing units under this activity. This will be considered an area benefit as the County has designated target areas to buyout repetitively flooded properties and to use these areas as green/open space for flood control structures and water retention areas. These activities will meet low to moderate income national objective.

Environmental Assessment:	UNDERWAY
----------------------------------	----------

Environmental Reviews: None

Activity Attributes: None

Activity Supporting Documents: None



Grantee Activity Number: HCBP_DA_LMI_19-147-002-B490_RA

Activity Title: HC Buyout & Acquisition

Activity Type:

Relocation payments and assistance

Project Number:

0004

Projected Start Date:

12/07/2020

Project Draw Block by HUD:

Not Blocked

Activity Draw Block by HUD:

Not Blocked

Block Drawdown By Grantee:

Not Blocked

National Objective:

Low/Mod: Benefit to low- and moderate-income persons/families

Activity Status:

Under Way

Project Title:

Harris County

Projected End Date:

02/28/2026

Project Draw Block Date by HUD:

08/18/2026 by Steven Edwards

Activity Draw Block Date by HUD:

Total Budget:

Grant Number Total Budget Most Impacted and Distressed Budget

B-17-DM-48-0001 \$ 40,879,844.24 \$ 40,879,844.24 B-18-DP-48-0001 \$ 57,576,839.55 \$ 57,576,839.55

Total: \$ 98,456,683.79 \$ 98,456,683.79

Other Funds: \$ 0.00

Total: \$ 98,456,683.79

Benefit Report Type:

Direct (Households)

Ancillary Activities

None

Projected Beneficiaries Total Low Mod Lo	.ow/Mod%
# Renter Households 1 1 10	00.00
# Owner Households 649 649 10	00.00
# of Households 650 650 10	00.00



Responsible OrganizationOrganization TypeProposed BudgetHarris CountyLocal Government\$ 0.00Harris, CountyLocal Government\$ 0.00

Location Description:

Activities shall take place in Harris County. Zip Codes 77001 - 77009, 77011-77096, 77098-77099, 77336, 77338-77339, 77345, 77346, 77357, 77373, 77375, 77377, 77379, 77383, 77388, 77389, 77396, 77401, 77411, 77413, 77429, 77433, 77447, 77449, 77450, 77477, 77479, 77484, 77489, 77491, 77493, 77494, 77502 - 77508, 77520 - 77521, 77523, 77530, 77532, 77536, 77546, 77547, 77562, 77571, 77572, 77581, 77586, 77587 and 77598.

Activity Description:

Harris County will provide relocation assistance activities for homeowners and tenants being relocated under the involuntary residential buyout program who are located in a floodplain or reside in a repetitive flood area. These activities will meet the low to moderate income national objective.

Environmental Assessment	: EXEMPT		
Environmental Reviews:	None		
Activity Attributes:	None		
Activity Supporting Documents:		None	



Grantee Activity Number: HCBP DA UN 19-147-002-B490 HI

Activity Title: HC Buyout & Acquisition

Activity Type:

Housing incentives to encourage resettlement

Project Number:

0004

Projected Start Date:

12/08/2020

Project Draw Block by HUD:

Not Blocked

Activity Draw Block by HUD:

Not Blocked

Block Drawdown By Grantee:

Not Blocked

National Objective:

Urgent Need: A community development need having a particular urgency because existing conditions pose a serious and immediate

threat to the health and welfare of the community

Activity Status:

Under Way

Project Title:

Harris County

Projected End Date:

02/28/2026

Project Draw Block Date by HUD:

08/18/2026 by Steven Edwards

Activity Draw Block Date by HUD:

Total Budget:

Grant Number Most Impacted and Distressed Budget Total Budget

B-17-DM-48-0001 \$ 5,922.34

B-18-DP-48-0001 \$ 685,308.00

Total: \$ 691,230.34

Other Funds: \$ 0.00

Total: \$ 691,230.34

\$ 5,922.34

\$ 685,308.00

\$ 691,230.34

Benefit Report Type:

Direct (Households)

Ancillary Activities

None

Projected Beneficiaries	Total	Low	Mod	Low/Mod%
# Renter Households	1			0.00
# Owner Households	22			0.00
# of Households	23			0.00

Projected Accomplishments Total



# of Singlefamily Units	23
# of Multifamily Units	

of Housing Units 23

Proposed budgets for organizations carrying out Activity:

Responsible Organization Organization Proposed Budget

Harris County Local Government \$ 0.00

Harris, County Local Government \$691,230.34

Location Description:

Activities shall take place in Harris County. Zip Codes 77001 - 77009, 77011-77096, 77098-77099, 77336, 77338-77339, 77345, 77346, 77357, 77373, 77375, 77377, 77379, 77383, 77388, 77389, 77396, 77401, 77411, 77413, 77429, 77433, 77447, 77449, 77450, 77477, 77479, 77484, 77489, 77491, 77493, 77494, 77502 - 77508, 77520 - 77521, 77523, 77530, 77532, 77536, 77546, 77547, 77562, 77571, 77572, 77581, 77586, 77587 and 77598.

Activity Description:

Harris County will provide housing incentive activities for beneficiaries of the involuntary residential buyout program who are located in a floodplain or reside in a repetitive flood area. These activities will meet the urgent need national objective.

Environmental Assessment: UNDERWAY

Environmental Reviews: None

Activity Attributes: None

Activity Supporting Documents: None



Grantee Activity Number: HCComBP_DA_LMI_19-147-002-B490_ACQ

Activity Title: HC Commercial Buyout

Activity Type:

Acquisition - general

Project Number:

0004

Projected Start Date:

02/10/2019

Project Draw Block by HUD:

Not Blocked

Activity Draw Block by HUD:

Not Blocked

Block Drawdown By Grantee:

Not Blocked

National Objective:

Low/Mod: Benefit to low- and moderate-income persons/families

Activity Status:

Under Way

Project Title:

Harris County

Projected End Date:

02/28/2026

Project Draw Block Date by HUD:

08/18/2026 by Steven Edwards

Activity Draw Block Date by HUD:

08/18/2026 by Steven Edwards

Total Budget:

Grant Number Total Budget Most Impacted and Distressed Budget

B-17-DM-48-0001 \$ 15,613,845.90 \$ 15,613,845.90

B-18-DP-48-0001 \$ 0.00 \$ 0.00

<u>Total:</u> **\$ 15,613,845.90 \$ 15,613,845.90**

Other Funds: \$ 0.00

Total: \$ 15,613,845.90

Benefit Report Type:

Area Benefit (Census)

Ancillary Activities

None

Projected Beneficiaries Total Low Mod Low/Mod%

of Persons 7855 5975 76.07

Projected Accomplishments

of Singlefamily Units

20

of Multifamily Units

of Housing Units 20

LMI%: 76.07

Proposed budgets for organizations carrying out Activity:

Responsible Organization Organization Type Proposed Budget

Harris, County Local Government \$15,613,845.90

Location Description:

Activities shall take place in Harris County. Zip Codes 77001 - 77009, 77011-77096, 77098-77099, 77336, 77338-77339, 77345, 77346, 77357, 77373, 77375, 77377, 77379, 77383, 77388, 77389, 77396, 77401, 77411, 77413, 77429, 77433, 77447, 77449, 77450, 77477, 77479, 77484, 77489, 77491, 77493, 77494, 77502 - 77508, 77520 - 77521, 77523, 77530, 77532, 77536, 77546, 77547, 77562, 77571, 77572, 77581, 77586, 77587 and 77598.

Activity Description:

Harris County will offer buyout assistance for commercial properties. Assistance will be provided to individuals with commercial property located in a floodplain or in a repetitive flood area. This will be considered an area benefit as the County has designated target areas to buyout repetitively flooded properties and to use these areas as green/open space for flood control structures and water retention areas. These activities will meet low to moderate income national objective.

Environmental Assessment: \(\tag{\chi}	UNDERWAY
---	----------

Environmental Reviews: None

Activity Attributes: None

Activity Supporting Documents: None



Grantee Activity Number: HCComBP_DA_LMI_19-147-002-B490_RA

Activity Title: HC Commercial Buyout

Activity Type:

Relocation payments and assistance

Project Number:

0004

Projected Start Date:

12/07/2020

Project Draw Block by HUD:

Not Blocked

Activity Draw Block by HUD:

Not Blocked

Block Drawdown By Grantee:

Not Blocked

National Objective:

Low/Mod: Benefit to low- and moderate-income persons/families

Activity Status:

Under Way

Project Title:

Harris County

Projected End Date:

02/28/2026

Project Draw Block Date by HUD:

08/18/2026 by Steven Edwards

Activity Draw Block Date by HUD:

Total Budget:

Grant Number Total Budget Most Impacted and Distressed Budget

B-17-DM-48-0001 \$ 2,681,060.10 \$ 2,681,060.10

B-18-DP-48-0001 \$ 0.00 \$ 0.00

Total: \$ 2,681,060.10 \$ 2,681,060.10

Other Funds: \$ 0.00

Total: \$ 2,681,060.10

Benefit Report Type:

Direct (Households)

Ancillary Activities

None

Projected Beneficiaries	Total	Low	Mod	Low/Mod%
# Renter Households				0.0
# Owner Households	20		20	100.00
# of Households	20		20	100.00

Projected Accomplishments Total

Activity funds eligible for DREF (Ike Only)



# of Non-business Organizations benefitting	1
# of Rusinesses	1

Responsible Organization Type Proposed Budget

Harris, County Local Government \$ 2,681,060.10

Location Description:

Activities shall take place in Harris County. Zip Codes 77001 - 77009, 77011-77096, 77098-77099, 77336, 77338-77339, 77345, 77346, 77357, 77373, 77375, 77377, 77379, 77383, 77388, 77389, 77396, 77401, 77411, 77413, 77429, 77433, 77447, 77449, 77450, 77477, 77479, 77484, 77489, 77491, 77493, 77494, 77502 - 77508, 77520 - 77521, 77523, 77530, 77532, 77536, 77546, 77547, 77562, 77571, 77572, 77581, 77586, 77587 and 77598.

Activity Description:

Harris County will provide relocation assistance activities for commercial property owners and tenants being relocated under the involuntary residential buyout program who are located in a floodplain or reside in a repetitive flood area. These activities will meet the low to moderate income national objective.

Environmental Assessment: EXEMPT

Environmental Reviews: None

Activity Attributes: None

Activity Supporting Documents: None



Grantee Activity Number: HCCompApp_DA_LMI_19-147-002-B490_F&D

Activity Title: Flood and Drainage Facilities

Activity Type:

Rehabilitation/reconstruction of a public improvement

Project Number:

0004

Projected Start Date:

08/07/2019

Project Draw Block by HUD:

Not Blocked

Activity Draw Block by HUD:

Not Blocked

Block Drawdown By Grantee:

Not Blocked

National Objective:

Low/Mod: Benefit to low- and moderate-income persons/families

Activity Status:

Under Way

Project Title:

Harris County

Projected End Date:

02/28/2026

Project Draw Block Date by HUD:

08/18/2026 by Steven Edwards

Activity Draw Block Date by HUD:

08/18/2026 by Steven Edwards

Total Budget:

Grant Number Total Budget Most Impacted and Distressed Budget

B-17-DM-48-0001 \$ 38,361,043.25 \$ 38,361,043.25

B-18-DP-48-0001 \$ 0.00 \$ 0.00

Total: \$38,361,043.25 \$38,361,043.25

Other Funds: \$ 0.00

Total: \$ 38,361,043.25

Benefit Report Type:

Area Benefit (Survey)

Ancillary Activities

None

Projected Beneficiaries Total Low Mod Low/Mod%

of Persons 29060 3245 17462 71.26

Projected Accomplishments Total

of Elevated Structures

of Linear feet of Public Improvement 9604



Responsible Organization

Organization Type

Proposed Budget

Harris, County Local Government \$ 38,361,043.25

Location Description:

Activities to take place in Harris County at Harris County Flood Control District – Lauder Stormwater Detention Basin, Little York and Hopper Detention Basins and Channel - Drainage Improvements, Harris County Engineering - Street and Drainage Improvements, Harris County Flood Control District (HCFCD) – Smith Road Channel Diversion – Drainage Improvements, and Harris County Flood Control District (HCFCD) – Mercer Arboretum Detention Basin.

Activity Description:

Harris County Flood Control District (HCFCD) – Lauder Stormwater Detention Basin Drainage Improvements - Harris County shall make improvements to the P138-01-01 tributary by constructing a new in-line stormwater detention basin for the Greens Bayou watershed, excavating material, and completing associated site work and appurtenances.

Harris County Flood Control District (HCFCD) – Little York & Hopper Detention Basins and Channel – Drainage Improvements - Harris County will construct 2 new stormwater detention basins, to include excavation of material and reshaping of land; install a culvert; and complete associated site work and appurtenances.

Harris County Engineering - Street and Drainage Improvements - Harris County shall reconstruct pavement. The project will include the acquisition of land, installation of culverts, installation of high-density polyethylene pipe, installation of outfall structures with armoring, and completion of all associated site work and appurtenances.

Harris County Flood Control District (HCFCD) – Smith Road Channel Diversion – Drainage Improvements - Harris County shall construct concrete pipe and complete all associated site work and appurtenances.

Harris County Flood Control District (HCFCD) – Mercer Arboretum Detention Basin - Harris County shall acquire several tracts of undeveloped property, construct a stormwater detention basin, and complete all associated site work and appurtenances. These activities will meet low to moderate income national objective.

Environmental Assessment: UNDERWAY

Environmental Reviews: None

Activity Attributes: None

Activity Supporting Documents:

Document HP_LMISD_HC Flood District_Lauder.pdf

Document HP_LMISD_Little York and Hopper.pdf



Environmental Reviews: None

Document HP_SUR_HCED Carol Dr.pdf

Document HP_SUR_HCFCD Mercer Arboretum.pdf

Document HP_SUR_HCFCD Smith Rd.pdf



Grantee Activity Number: HCCompApp_DA_LMI_19-147-002-B490_PF

Activity Title: Public Facilities

Activity Type:

Rehabilitation/reconstruction of public facilities

Project Number:

0004

Projected Start Date:

08/07/2019

Project Draw Block by HUD:

Not Blocked

Activity Draw Block by HUD:

Not Blocked

Block Drawdown By Grantee:

Not Blocked

National Objective:

Low/Mod: Benefit to low- and moderate-income persons/families

Activity Status:

Under Way

Project Title:

Harris County

Projected End Date:

02/28/2026

Project Draw Block Date by HUD:

08/18/2026 by Steven Edwards

Activity Draw Block Date by HUD:

Total Budget:

Grant Number Total Budget Most Impacted and Distressed Budget

B-17-DM-48-0001 \$ 20,131,038.32 \$ 20,131,038.32

B-18-DP-48-0001 \$ 0.00 \$ 0.00

<u>Total:</u> **\$20,131,038.32 \$20,131,038.32**

Other Funds: \$ 0.00

Total: \$ 20,131,038.32

Benefit Report Type:

Area Benefit (Census)

Ancillary Activities

None

Projected Beneficiaries Total Low Mod Low/Mod%

of Persons 129055 45390 32175 60.10

Projected Accomplishments Total

of Targeted Section 3 Labor Hours

of Section 3 Labor Hours

of Total Labor Hours



of Elevated Structures

of Non-business Organizations benefitting

of public facilities 8

	LMI%:	60.1	
ı	LMI%:	60.1	

Proposed budgets for organizations carrying out Activity:

Responsible Organization

Organization Type

Proposed Budget

Harris, County

Local Government

\$ 20,131,038.32

Location Description:

Activities to take place in Harris County at Precinct2gether, Inc - Channelview Wellness Pod Complex - 16003 Lorenzo Street. HCPH/Precinct 2 - East Harris County Healthcare and Social Services Hub - 15430 East Freeway. Asian American Health Coalition of Greater Houston Area - HOPE Health and Wellness Center - 13800 Bellaire Boulevard. Covenant House Texas - Emergency Shelter - 1111 Lovett Boulevard. Harris County Public Health - Sheldon Health and Services Hub - 8530 C.E. King Parkway.

Activity Description:

Environmental Assessment: UNDERWAY

Harris County shall provide neighborhood facility improvemets, as outlined for the following projects.

Precinct2gether, Inc - Channelview Wellness Pod Complex - construct 4 prefabricated, self-contained permanent medical units. Construction will include new utility connections, foundations, canopies, decking with ramps/stairs, signage, fencing, installation of an emergency generator, fencing and associated site work and appurtenances.

Harris County Public Health (HCPH)/Precinct 2 - East Harris County Healthcare and Social Services Hub - acquire property and construct a healthcare and service facility. The project will include demolition, construction of parking spaces, a pad for mobile clinic access, installation of an emergency generator, and associated site work and appurtenances.

Asian American Health Coalition of Greater Houston Area - HOPE Health and Wellness Center - acquire property and construct a health and wellness center. The project will include construction of an expanded detention pond, site drainage, and all associated site work and appurtenances.

Covenant House Texas - Emergency Shelter - demolish the Covenant House Texas shelter facility and construct a new emergency shelter facility, including all associated site work and appurtenances. These activities will meet low to the moderate-income national objective.

Harris County Public Health Sheldon Health and Services Hub - renovate an interior area in the Reserve Officers' Training Corps building on the campus of the C.E. King Middle School to provide health services.

Environmental Reviews:	None		
Activity Attributes:	None		
Activity Supporting Documents	:	None	



Grantee Activity Number: HCCompApp_DA_LMI_19-147-002-B490_PS

Activity Title: Public Services

Activity Type:

Public services

Project Number:

0004

Projected Start Date:

08/07/2019

Project Draw Block by HUD:

Not Blocked

Activity Draw Block by HUD:

Not Blocked

Block Drawdown By Grantee:

Not Blocked

National Objective:

Low/Mod: Benefit to low- and moderate-income persons/families

Activity Status:

Under Way

Project Title:

Harris County

Projected End Date:

02/28/2026

Project Draw Block Date by HUD:

08/18/2026 by Steven Edwards

Activity Draw Block Date by HUD:

Total Budget:

Grant Number Total Budget Most Impacted and Distressed Budget

B-17-DM-48-0001 \$ 4,097,432.98 \$ 4,097,432.98

B-18-DP-48-0001 \$ 0.00 \$ 0.00

Total: \$4,097,432.98 \$4,097,432.98

Other Funds: \$ 0.00

Total: \$ 4,097,432.98

Benefit Report Type:

Area Benefit (Census)

Ancillary Activities

None

 Projected Beneficiaries
 Total
 Low
 Mod
 Low/Mod%

 # of Persons
 159170
 56085
 37185
 58.60

LMI%: 58.6



Responsible Organization

Organization Type

Proposed Budget

Harris, County

Local Government

\$ 4,097,432.98

Location Description:

Harris County Transit Services - Disaster Recovery Transportation Services- Bus Transportation services offered to the Crosby, Barrett Station, Sheldon, Channelview, Cloverleaf, Parkway and Pine Trails areas of Harris County.

Activity Description:

Harris County shall provide 5 scheduled, fixed routes using 1 bus each to provide bus service to the Crosby, Barrett Station, Sheldon, Channelview, Cloverleaf, Parkway and Pine Trails areas of Harris County. Each route will have stops designed to be serviced at least once per hour or with less headway when possible. Routes will offer transfer connections between proposed routes and the Houston METRO system and with other existing Harris county Transit Services routes. The project will include the purchase of bus service for approximately 51,150 operating hours, approximately 13,090 ADA paratransit trips, bus stop signs and pole installations, and system management. These activities will meet low to moderate income national objective.

	· ·		·
Environmental Assessment:	EXEMPT		
Environmental Reviews:	None		
Activity Attributes:	lone		
Activity Supporting Documents:		None	



Grantee Activity Number: HCCompApp_DA_LMI_19-147-002-B490_SF

Activity Title: Sewer Facilities

Activity Type:

Construction/reconstruction of water/sewer lines or systems

Project Number:

0004

Projected Start Date:

08/07/2019

Project Draw Block by HUD:

Not Blocked

Activity Draw Block by HUD:

Not Blocked

Block Drawdown By Grantee:

Not Blocked

National Objective:

Low/Mod: Benefit to low- and moderate-income persons/families

Activity Status:

Under Way

Project Title:

Harris County

Projected End Date:

02/28/2026

Project Draw Block Date by HUD:

08/18/2026 by Steven Edwards

Activity Draw Block Date by HUD:

Total Budget:

Grant Number Total Budget Most Impacted and Distressed Budget

B-17-DM-48-0001 \$ 2,765,059.57 \$ 2,765,059.57

B-18-DP-48-0001 \$ 0.00 \$ 0.00

<u>Total:</u> **\$ 2,765,059.57 \$ 2,765,059.57**

Other Funds: \$ 0.00

Total: \$ 2,765,059.57

Benefit Report Type:

Area Benefit (Census)

Ancillary Activities

None

Projected Beneficiaries Total Low Mod Low/Mod%

of Persons 12820 5695 2965 67.55

Projected Accomplishments

of Linear feet of Public Improvement

28700

LMI%: 67.55



Responsible Organization

Organization Type

Proposed Budget

Harris, County

Local Government

\$ 2,765,059.57

Location Description:

Activities to take place in Harris County at Sunbelt FWSD ¿ Fairgreen and Sunbelt FWSD ¿ High Meadows.

Activity Description:

Harris County shall replace approximately 17,600 LF of existing sanitary sewer lines with high-density polyethylene pipes throughout the Fairgreen subdivision. Additionally, shall replace approximately 11,100 LF of existing sanitary sewer lines with high-density polyethylene pipes throughout the High Meadows subdivision. Project shall include replacement of service leads and associated appurtenances. These activities will meet low to moderate income national objective.

Environmental Assessment: UNDERWAY

Environmental Reviews: None

Activity Attributes: None

Activity Supporting Documents: None



Grantee Activity Number: HCCompApp_DA_UN_19-147-002-B490_F&D

Activity Title: Flood and Drainage

Activity Type:

Rehabilitation/reconstruction of a public improvement

Project Number:

0004

Projected Start Date:

08/07/2019

Project Draw Block by HUD:

Not Blocked

Activity Draw Block by HUD:

Not Blocked

Block Drawdown By Grantee:

Not Blocked

National Objective:

Urgent Need: A community development need having a particular urgency because existing conditions pose a serious and immediate

threat to the health and welfare of the community

Activity Status:

Under Way

Project Title:

Harris County

Projected End Date:

02/28/2026

Project Draw Block Date by HUD:

08/18/2026 by Steven Edwards

Activity Draw Block Date by HUD:

Total Budget:

Grant Number Total Budget Most Impacted and Distressed Budget

B-17-DM-48-0001 \$ 7,354,597.88 \$ 7,354,597.88

B-18-DP-48-0001 \$ 0.00 \$ 0.00

<u>Total:</u> **\$7,354,597.88 \$7,354,597.88**

Other Funds: \$ 0.00

Total: \$ 7,354,597.88

Benefit Report Type:

Area Benefit (Census)

Ancillary Activities

None

Projected Beneficiaries Total Low Mod Low/Mod%

of Persons 8740 465 365 9.50

Projected Accomplishments Total

of Targeted Section 3 Labor Hours

of Section 3 Labor Hours



of Total Labor Hours

of Elevated Structures

Activity funds eligible for DREF (Ike Only)

of cable feet of public utility

of Linear miles of Public Improvement

of Linear feet of Public Improvement

L BALO/ -	I
I MI%:	1 0 5
LIVII /0:	3.3

8315

Proposed budgets for organizations carrying out Activity:

Responsible OrganizationOrganization TypeProposed BudgetHarris, CountyLocal Government\$ 7,354,597.88

Location Description:

Activities to take place in Harris County at City of Southside Place – Drainage Improvements and City of West University Place – University Boulevard Drainage Improvements.

Activity Description:

Harris County shall improve drainage by installing reinforced concrete pipe and pavement and completing associated appurtenances in the north drainage area. The project will also include installing reinforced concrete pipe and pavement and completing associated appurtenances in the south drainage area. And increase drainage system conveyance and capacity by installing concrete box culverts and completing all associated site work and appurtenances. These activities will meet the urgent need national objective.

Environmental Assessment: UNDERWAY

Environmental Reviews: None

Activity Attributes: None

Activity Supporting Documents: None



Grantee Activity Number: HCHAP_DA_LMI_19-147-002-B490

Activity Title: HC HAP

Activity Type:

Rehabilitation/reconstruction of residential structures

Project Number:

0004

Projected Start Date:

02/09/2019

Project Draw Block by HUD:

Not Blocked

Activity Draw Block by HUD:

Not Blocked

Block Drawdown By Grantee:

Not Blocked

National Objective:

Low/Mod: Benefit to low- and moderate-income persons/families

Activity Status:

Under Way

Project Title:

Harris County

Projected End Date:

02/28/2026

Project Draw Block Date by HUD:

08/18/2026 by Steven Edwards

Activity Draw Block Date by HUD:

Total Budget:

Grant Number Total Budget Most Impacted and Distressed Budget

B-17-DM-48-0001 \$ 39,981,149.89 \$ 39,981,149.89

B-18-DP-48-0001 \$ 0.00 \$ 0.00

Total: \$39,981,149.89 \$39,981,149.89

Other Funds: \$ 0.00

Total: \$ 39,981,149.89

Benefit Report Type:

Direct (Households)

Ancillary Activities

None

 Projected Beneficiaries
 Total
 Low
 Mod
 Low/Mod%

 # Owner Households
 101
 88
 13
 100.00

 # of Households
 101
 88
 13
 100.00

Projected Accomplishments

of Singlefamily Units

101

of Housing Units

101



of Targeted Section 3 Labor Hours

of Section 3 Labor Hours

of Total Labor Hours

of Elevated Structures

30

of Substantially Rehabilitated Units

ELI Households (0-30% AMI)

Activity funds eligible for DREF (Ike Only)

#Units with other green

#Units deconstructed

#Sites re-used

#Units exceeding Energy Star

#Units with bus/rail access

#Low flow showerheads

#Low flow toilets

#Units with solar panels

#Dishwashers replaced

#Clothes washers replaced

#Refrigerators replaced

#Light fixtures (outdoors) replaced

#Light Fixtures (indoors) replaced

#Replaced hot water heaters

#Replaced thermostats

#Efficient AC added/replaced

#High efficiency heating plants

#Additional Attic/Roof Insulation

#Energy Star Replacement Windows

of Properties

Proposed budgets for organizations carrying out Activity:

Responsible Organization

Organization Type

Proposed Budget

Harris, County

Local Government

\$ 39,981,149.89

Location Description:

Activities shall take place in Harris County. Zip Codes 77001 - 77009, 77011-77096, 77098-77099, 77336, 77338-77339, 77345, 77346, 77357, 77365, 77373, 77375, 77377, 77379, 77383, 77388, 77389, 77396, 77401, 77411, 77413, 77429, 77433, 77447, 77449, 77450, 77477, 77479, 77484, 77489, 77491, 77493, 77494, 77502 - 77508, 77520 - 77521, 77523, 77530, 77532, 77536, 77546, 77547, 77562, 77571, 77572, 77581, 77586, 77587 and 77598.

Activity Description:

Harris County will provide homeowner rehabilitation and reconstruction assistance activities. Assistance will be provided to homeowners located in Harris County and outside the city limits of Houston. These activities will meet low to moderate income national objective.



Environmental Assessment: UNDERWAY

Environmental Reviews: None

Activity Attributes: None

Activity Supporting Documents: None



Grantee Activity Number: HCHAP_DA_LMI_19-147-002-B490_PS

Activity Title: HC HAP

Activity Type:

Public services

Project Number:

0004

Projected Start Date:

02/08/2019

Project Draw Block by HUD:

Not Blocked

Activity Draw Block by HUD:

Not Blocked

Block Drawdown By Grantee:

Not Blocked

National Objective:

Low/Mod: Benefit to low- and moderate-income persons/families

Activity Status:

Under Way

Project Title:

Harris County

Projected End Date:

02/28/2026

Project Draw Block Date by HUD:

08/18/2026 by Steven Edwards

Activity Draw Block Date by HUD:

Total Budget:

Grant Number Total Budget Most Impacted and Distressed Budget

B-17-DM-48-0001 \$ 1,408,212.87 \$ 1,408,212.87

B-18-DP-48-0001 \$ 0.00 \$ 0.00

Total: \$ 1,408,212.87 \$ 1,408,212.87

Other Funds: \$ 0.00

Total: \$ 1,408,212.87

Benefit Report Type:

Direct (Person)

Ancillary Activities

None

Projected Beneficiaries	Total	Low	Mod	Low/Mod%
# of Persons	115	113	2	100.00
# of Cases closed				0.0
# of Cases opened				0.0



Responsible Organization

Organization Type

Proposed Budget

Harris, County

Local Government

\$ 1,408,212.87

Location Description:

Activities shall take place in Harris County. Zip Codes 77001 - 77009, 77011-77096, 77098-77099, 77336, 77338-77339, 77345, 77346, 77357, 77373, 77375, 77377, 77379, 77383, 77388, 77389, 77396, 77401, 77411, 77413, 77429, 77433, 77447, 77449, 77450, 77477, 77479, 77484, 77489, 77491, 77493, 77494, 77502 - 77508, 77520 - 77521, 77523, 77530, 77532, 77536, 77546, 77547, 77562, 77571, 77572, 77581, 77586, 77587 and 77598.

Activity Description:

Harris County will provide homeowner case management services. Assistance will be provided to homeowners located in Harris County and outside the city limits of Houston who benefitted from the HAP program. These activities will meet low to moderate income national objective.

moome national objective.			
Environmental Assessment	: EXEMPT		
Environmental Reviews:	None		
Activity Attributes:	None		
Activity Supporting Documents:		None	



Grantee Activity Number: HCHAP_DA_UN_19-147-002-B490

Activity Title: HC HAP

Activity Type:

Rehabilitation/reconstruction of residential structures

Project Number:

0004

Projected Start Date:

02/09/2019

Project Draw Block by HUD:

Not Blocked

Activity Draw Block by HUD:

Not Blocked

Block Drawdown By Grantee:

Not Blocked

National Objective:

Urgent Need: A community development need having a particular urgency because existing conditions pose a serious and immediate threat to the health and welfare of the community

Activity Status:

Under Way

Project Title:

Harris County

Projected End Date:

02/28/2026

Project Draw Block Date by HUD:

08/18/2026 by Steven Edwards

Activity Draw Block Date by HUD:

Total Budget:

Grant Number Total Budget Most Impacted and Distressed Budget

B-17-DM-48-0001 \$ 8,896,101.80 \$ 8,896,101.80

B-18-DP-48-0001 \$ 0.00 \$ 0.00

Total: \$8,896,101.80 \$8,896,101.80

Other Funds: \$ 0.00

Total: \$ 8,896,101.80

Benefit Report Type:

Direct (Households)

Ancillary Activities

None

Projected Beneficiaries	Total	Low	Mod	Low/Mod%
# Renter Households				0.0
# Owner Households	24			0.00
# of Households	24			0.00

Projected Accomplishments Total



of Singlefamily Units 24 # of Multifamily Units # of Housing Units 24 # of Targeted Section 3 Labor Hours # of Section 3 Labor Hours # of Total Labor Hours # of Elevated Structures 6 # of Substantially Rehabilitated Units # ELI Households (0-30% AMI) Activity funds eligible for DREF (Ike Only) #Units with other green **#Units deconstructed** #Sites re-used **#Units exceeding Energy Star** #Units with bus/rail access #Low flow showerheads #Low flow toilets **#Units with solar panels** #Dishwashers replaced #Clothes washers replaced #Refrigerators replaced #Light fixtures (outdoors) replaced #Light Fixtures (indoors) replaced #Replaced hot water heaters #Replaced thermostats

Proposed budgets for organizations carrying out Activity:

Responsible Organization

Organization Type

Harris, County

Local Government \$8,896,101.80

Location Description:

#Efficient AC added/replaced
#High efficiency heating plants
#Additional Attic/Roof Insulation
#Energy Star Replacement Windows

of Properties

 $\begin{array}{l} \text{Activities shall take place in Harris County. Zip Codes } 77001 - 77009, 77011-77096, 77098-77099, 77336, 77338-77339, 77345, 77346, 77357, 77365, 77375, 77377, 77379, 77383, 77388, 77389, 77396, 77401, 77411, 77413, 77429, 77433, 77447, 77449, 77450, 77477, 77479, 77484, 77489, 77491, 77493, 77494, 77502 - 77508, 77520 - 77521, 77523, 77530, 77532, 77536, 77546, 77547, 77562, 77571, 77572, 77581, 77586, 77587 and 77598. \end{array}$

Activity Description:



Harris County will provide homeowner rehabilitation and reconstruction assistance activities. Assistance will be provided to homeowners located in Harris County and outside the city limits of Houston. These activities will meet the urgent need national objective.

Environmental Assessment: UNDERWAY

Environmental Reviews: None

Activity Attributes: None

Activity Supporting Documents: None



Grantee Activity Number: HCHAP_DA_UN_19-147-002-B490_PS

Activity Title: HC HAP

Activity Type:

Public services

Project Number:

0004

Projected Start Date:

02/08/2019

Project Draw Block by HUD:

Not Blocked

Activity Draw Block by HUD:

Not Blocked

Block Drawdown By Grantee:

Not Blocked

National Objective:

Urgent Need: A community development need having a particular urgency because existing conditions pose a serious and immediate threat to the health and welfare of the community

Activity Status:

Under Way

Project Title:

Harris County

Projected End Date:

02/28/2026

Project Draw Block Date by HUD:

08/18/2026 by Steven Edwards

Activity Draw Block Date by HUD:

Total Budget:

Grant Number Total Budget Most Impacted and Distressed Budget

B-17-DM-48-0001 \$ 608,212.87 \$ 608,212.87

B-18-DP-48-0001 \$ 0.00 \$ 0.00

Total: \$ 608,212.87 \$ 608,212.87

Other Funds: \$ 0.00

Total: \$ 608,212.87

Benefit Report Type:

Direct (Person)

Ancillary Activities

None

Projected Beneficiaries	Total	Low	Mod	Low/Mod%
# of Persons	20			0.00
# of Cases closed				0.0
# of Cases opened				0.0



Responsible Organization

Organization Type

Proposed Budget

Harris, County Local Government \$608,212.87

Location Description:

Activities shall take place in Harris County. Zip Codes 77001 - 77009, 77011-77096, 77098-77099, 77336, 77338-77339, 77345, 77346, 77357, 77373, 77375, 77377, 77379, 77383, 77388, 77389, 77396, 77401, 77411, 77413, 77429, 77433, 77447, 77449, 77450, 77477, 77479, 77484, 77489, 77491, 77493, 77494, 77502 - 77508, 77520 - 77521, 77523, 77530, 77532, 77536, 77546, 77547, 77562, 77571, 77572, 77581, 77586, 77587 and 77598.

Activity Description:

Harris County will provide homeowner case management activities. Assistance will be provided to homeowners located in Harris County and outside the city limits of Houston who benefitted from the HAP program. These activities will meet the urgent need national objective.

need national objective.	s of Houston who benefitted from the HAP program. I nese activities will meet the urgent
Environmental Assessment	EXEMPT
Environmental Reviews:	None
Activity Attributes:	None
Activity Supporting Documents:	None



Grantee Activity Number: HCHRP DA LMI 19-147-002-B490

Activity Title: HC Reimbursement

Activity Type:

Rehabilitation/reconstruction of residential structures

Project Number:

0004

Projected Start Date:

02/10/2019

Project Draw Block by HUD:

Not Blocked

Activity Draw Block by HUD:

Not Blocked

Block Drawdown By Grantee:

Not Blocked

National Objective:

Low/Mod: Benefit to low- and moderate-income persons/families

Activity Status:

Under Way

Project Title:

Harris County

Projected End Date:

02/28/2026

Project Draw Block Date by HUD:

08/18/2026 by Steven Edwards

Activity Draw Block Date by HUD:

Total Budget:

Grant Number Total Budget Most Impacted and Distressed Budget

B-17-DM-48-0001 \$ 23,384,952.36 \$ 23,384,952.36

B-18-DP-48-0001 \$ 0.00 \$ 0.00

\$ 23,384,952.36 Total: \$ 23,384,952.36

Other Funds: \$ 0.00

\$ 23,384,952.36 Total:

Benefit Report Type:

Direct (Households)

Ancillary Activities

None

Projected Beneficiaries Total Mod Low/Mod% Low # Owner Households 464 298 166 100.00 100.00 # of Households 298 166 464

Projected Accomplishments Total # of Singlefamily Units 464 # of Housing Units

464



of Targeted Section 3 Labor Hours

of Section 3 Labor Hours

of Total Labor Hours

of Elevated Structures

of Substantially Rehabilitated Units

ELI Households (0-30% AMI)

Activity funds eligible for DREF (Ike Only)

#Units with other green

#Units deconstructed

#Sites re-used

#Units exceeding Energy Star

#Units with bus/rail access

#Low flow showerheads

#Low flow toilets

#Units with solar panels

#Dishwashers replaced

#Clothes washers replaced

#Refrigerators replaced

#Light fixtures (outdoors) replaced

#Light Fixtures (indoors) replaced

#Replaced hot water heaters

#Replaced thermostats

#Efficient AC added/replaced

#High efficiency heating plants

#Additional Attic/Roof Insulation

#Energy Star Replacement Windows

of Properties

Proposed budgets for organizations carrying out Activity:

Responsible Organization

Organization Type

Proposed Budget

Harris, County

Local Government

\$ 23,384,952.36

Location Description:

Activities shall take place in Harris County. Zip Codes 77001 - 77009, 77011-77096, 77098-77099, 77336, 77338-77339, 77345, 77346, 77357, 77375, 77377, 77379, 77383, 77388, 77389, 77396, 77401, 77411, 77413, 77429, 77433, 77447, 77449, 77450, 77477, 77479, 77484, 77489, 77491, 77493, 77494, 77502 - 77508, 77520 - 77521, 77523, 77530, 77532, 77536, 77546, 77547, 77562, 77571, 77572, 77581, 77586, 77587 and 77598.

Activity Description:

Harris County will offer a reimbursement program to assist low to moderate income households. Assistance will be provided to homeowners located in Harris County and outside the city limits of Houston. These activities will meet low to moderate income national objective.



Environmental Assessment: EXEMPT

Environmental Reviews: None

Activity Attributes: None

Activity Supporting Documents: None



Grantee Activity Number: HCHRP_DA_UN_19-147-002-B490

Activity Title: HC Reimbursement

Activity Type:

Rehabilitation/reconstruction of residential structures

Project Number:

0004

Projected Start Date:

02/10/2019

Project Draw Block by HUD:

Not Blocked

Activity Draw Block by HUD:

Not Blocked

Block Drawdown By Grantee:

Not Blocked

National Objective:

Urgent Need: A community development need having a particular urgency because existing conditions pose a serious and immediate

threat to the health and welfare of the community

Activity Status:

Under Way

Project Title:

Harris County

Projected End Date:

02/28/2026

Project Draw Block Date by HUD:

08/18/2026 by Steven Edwards

Activity Draw Block Date by HUD:

Total Budget:

Grant Number Total Budget Most Impacted and Distressed Budget

B-17-DM-48-0001 \$ 25,665,725.59 \$ 25,665,725.59

B-18-DP-48-0001 \$ 0.00 \$ 0.00

<u>Total:</u> **\$25,665,725.59 \$25,665,725.59**

Other Funds: \$ 0.00

Total: \$ 25,665,725.59

Benefit Report Type:

Direct (Households)

Ancillary Activities

None

Projected BeneficiariesTotalLowModLow/Mod%# Renter Households0.0# Owner Households4810.00

of Households 481 0.00

Projected Accomplishments Total



of Singlefamily Units 481

of Multifamily Units

of Housing Units 481

of Targeted Section 3 Labor Hours

of Section 3 Labor Hours

of Total Labor Hours

of Elevated Structures

of Substantially Rehabilitated Units

ELI Households (0-30% AMI)

Activity funds eligible for DREF (Ike Only)

#Units with other green

#Units deconstructed

#Sites re-used

#Units exceeding Energy Star

#Units with bus/rail access

#Low flow showerheads

#Low flow toilets

#Units with solar panels

#Dishwashers replaced

#Clothes washers replaced

#Refrigerators replaced

#Light fixtures (outdoors) replaced

#Light Fixtures (indoors) replaced

#Replaced hot water heaters

#Replaced thermostats

#Efficient AC added/replaced

#High efficiency heating plants

#Additional Attic/Roof Insulation

#Energy Star Replacement Windows

of Properties

Proposed budgets for organizations carrying out Activity:

Responsible Organization

Organization Type

Harris, County

Local Government \$ 25,665,725.59

Location Description:

Activities shall take place in Harris County. Zip Codes 77001 - 77009, 77011-77096, 77098-77099, 77336, 77338-77339, 77345, 77346, 77357, 77365, 77373, 77375, 77379, 77383, 77388, 77389, 77396, 77401, 77411, 77413, 77429, 77433, 77447, 77449, 77450, 77477, 77479, 77484, 77489, 77491, 77493, 77494, 77502 - 77508, 77520 - 77521, 77523, 77530, 77532, 77536, 77546, 77547, 77562, 77571, 77572, 77581, 77586, 77587 and 77598.

Activity Description:



Harris County will offer a reimbursement program to assist urgent need households. Assistance will be provided to homeowners located in Harris County and outside the city limits of Houston. These activities will meet the urgent need national objective.

Environmental Assessment: EXEMPT

Environmental Reviews: None

Activity Attributes: None

Activity Supporting Documents: None



Grantee Activity Number: HCMOD_DA_LMI_19-147-002-B490_F&D

Activity Title: Flood and Drainage Facilities

Activity Type:

Rehabilitation/reconstruction of a public improvement

Project Number:

0004

Projected Start Date:

08/07/2019

Project Draw Block by HUD:

Not Blocked

Activity Draw Block by HUD:

Not Blocked

Block Drawdown By Grantee:

Not Blocked

National Objective:

Low/Mod: Benefit to low- and moderate-income persons/families

Activity Status:

Under Way

Project Title:

Harris County

Projected End Date:

02/28/2026

Project Draw Block Date by HUD:

08/18/2026 by Steven Edwards

Activity Draw Block Date by HUD:

08/18/2026 by Steven Edwards

Total Budget:

Grant Number Total Budget Most Impacted and Distressed Budget

B-17-DM-48-0001 \$ 59,505,570.63 \$ 59,505,570.63 B-18-DP-48-0001 \$ 25,000,000.00 \$ 25,000,000.00

Total: \$84,505,570.63 \$84,505,570.63

Other Funds: \$ 0.00

Total: \$84,505,570.63

Benefit Report Type:

Area Benefit (Survey)

Ancillary Activities

None

Projected Beneficiaries Total Low Mod Low/Mod%

of Persons 59131 16080 20760 62.30

Projected Accomplishments Total

of Elevated Structures

of Linear feet of Public Improvement 114846



Responsible Organization Organization Proposed Budget

Harris County Local Government \$ 0.00

Harris, County Local Government \$67,553,764.90

Location Description:

Activities to take place in Harris County.

Beaumont Place - located southeast of the intersection of Beltway 8 and Beaumont Highway. The project area is generally bound on the north by Elderberry Lane, south by Flagstaff Lane, west by Hartman Road, and east by Rimwood Road. Kingslake Forest - located west of the intersection of Lockwood Road and N Lake Houston Parkway. The project area is generally bound on the north by Drummond Park Drive, south by N Lake Houston Parkway, east by Currin Forest Drive, and west by Haraldson Forest Drive.

High Meadows (West of JFK) - a single-family residential subdivision located west of the intersection of Lauder Road and John F. Kennedy Blvd. The project area is generally bound on the north by Lauder Road, south by Aldine Mail Route Road, east by John F. Kennedy Blvd, and west by Aldine ISD undeveloped parcels. Holderrieth Drainage is generally bound on the east by Huffsmith-Kohrville Rd and west by Hwy 249.

City of Deer Park Bayou Bend regional detention facility and drainage - generally bound on the north by Pickerton Drive, south by Temperance Lane, east by Center Street, and west by Drainage Ditch B114-00-00.

City of La Porte Northside Neighborhood drainage - generally bound on the east by North 7th Street and west by North 11th Street.

Zube Park drainage - located at 17701 Becker Road, Hockley, Texas and the project area is generally bound on the north by Bauer-Hockley Road, south by US-290, east by Becker Road, and west by Roberts Road.

City of Pasadena - Armand Bayou Upper reaches drainage area is located along Red Bluff Road and generally bound on the north by Center Street and south by Big Island Slough (Channel B-106).

City of South Houston Drainage Project Site #1 - generally bound to the north by Kolb Road, south by Avenue G, east by Dumont Street, and west by 13th Street. Project Site #2 is generally bound to the north by College Avenue, south by Genoa Street, east by State Street, and west by Austin Street. Project Site #3 is generally bound to the west by Main Street and east by Capiff Ditch

City of Katy Drainage Improvements - bound on the north by Morton Road, on the south by Garden Villa Drive, on the east by Fortuna Drive, and on the west by Patna Drive.

Barrett Station Drainage Improvements - located in the San Jacinto River watershed.

Western Homes Drainage Improvements - located in the Greens Bayou watershed.

Cypress Place Subdivision Drainage Improvements Phase II - located in the Cypress Place Subdivision along Cypress Place Drive, Cypress Court, and Cypress Way.

Harris County Flood Control District (HCFCD) Mercer Arboretum Detention Basin - located at a site west of the Mercer Botanic Gardens in the Cypress Creek watershed. The site is east of West Hardy Street Road, north of Cypress Creek Parkway, west of Hollyberry Drive, and south of K100-00-00 Cypress Creek.

Activity Description:

Harris County at Precinct 1- Beaumont Place Drainage Improvements shall increase drainage system conveyance and capacity by regrading approximately twenty-nine thousand six hundred thirty-five linear feet (29,635 LF) of existing ditch; installing concrete and rip-rap in existing drainage ditch; upsizing existing driveway culverts and street crossings; installing concrete box stormwater storage; and completing associated appurtenances

Precinct 1 - Kingslake Forest Drainage Improvements shall increase drainage system conveyance and capacity by upsizing approximately four thousand eight hundred twenty linear feet (4,820 LF) of existing storm sewer, constructing a detention pond adjacent to the existing Harris County Flood Control District P127-00-00 channel, constructing outfalls, and completing associated appurtenances and any necessary pavement repairs

Precinct 2- High Meadows Drainage Improvements shall excavate and install new ditches, install approximately five thousand six hundred ten linear feet (5,610 LF) of enclosed storm sewer system with reinforced concrete pipes and inlets, construct outfalls, reconstruct or repair associated roads, and complete associated appurtenances.

Precinct 4 - Holderrieth Drainage Improvements improve drainage system conveyance and capacity by installing approximately 7,920 LF of storm sewer, inlets, manholes, associated street improvements, including removing and replacing the existing asphalt road with approximately 42,240 SY of concrete street, curb and gutter, median, sidewalk improvements, traffic signals, and bridge expansion, and complete associated site work and appurtenances.

City of Deer Park - Bayou Bend Regional Detention Facility and Drainage Improvements construct a new 35 AF detention pond and associated site work, rehabilitate and install approximately 3,600 LF of storm sewer with concrete pipes, grade ditches, install storm sewer inlets, culverts, and complete associated appurtenances.



City of La Porte - Northside Neighborhood Drainage Improvements shall increase drainage system conveyance and capacity by upsizing approximately two thousand six hundred fifty linear feet (2,650 LF) of storm sewer system with reinforced concrete box; constructing four off-site detention ponds; installing junction boxes with associated waterline improvements, including fire hydrant replacement and the installation of approximately four hundred linear feet (400 LF) of waterline; and completing associated appurtenances.

Zube Park Drainage Improvements increase the storage volume of the Zube Park Stormwater Detention Basin by excavating and disposing of material and completing associated site work and appurtenances.

City of Pasadena - Drainage Improvements for Armand Bayou Upper Reaches reduce flooding in the target area north of Fairmont Parkway by constructing an approximately 18,000 LF overflow flood channel. Construction shall consist of excavating and regrading material, disposing of excavated material, installing manholes and 1,800 LF of storm sewer by tunneling, and completing associated site work and appurtenances.

City of South Houston - Drainage Improvements shall increase drainage system conveyance and capacity by improving approximately fourteen thousand two hundred six linear feet (14,206 LF) of street and roadside ditches, storm sewer, storm sewer inlets and manholes and shall complete associated appurtenances.

City of Katy – Drainage Improvements shall improve sheet flow conveyance of floodwaters from Morton Road and the surrounding drainage area by installing approximately three thousand four hundred linear feet (3,400 LF) of six-inch concrete pavement, approximately four thousand four hundred linear feet (4,400 LF) of six-inch concrete curb, approximately seven hundred fifty linear feet (750 LF) of six-inch concrete driveways, approximately two thousand nine hundred linear feet (2,900 LF) of four-foot sidewalks, and approximately four thousand linear feet (4,000 LF) of main storm sewer lines and completing associated appurtenances.

Barrett Station - Drainage Improvement shall increase drainage system conveyance and capacity by cleaning and regrading approximately twelve thousand eight hundred linear feet (12,800 LF) of existing roadside and non-roadside ditches, upsizing driveway culverts, and completing associated appurtenances.

Western Homes - Drainage Improvements shall improve drainage systems by installing eight thousand four hundred eighty-five linear feet (8,485 LF) of new storm sewer under all roadway ditches, restore ditch and pipe culverts, and restore or reconstruct associated roads as needed.

Cypress Place Subdivision - Drainage Improvements Phase II - shall improve drainage systems by installing approximately six thousand seven hundred twenty linear feet (6,720 LF) of underground storm sewer, increasing the size of driveway culverts, and regrading ditches. Construction will include the installation of manholes, junction boxes, inlets, and completion of associated appurtenances.

Harris County Flood Control District (HCFCD) Mercer Arboretum Detention Basin - shall acquire several tracts of undeveloped property, construct a stormwater detention basin, and complete all associated site work and appurtenances. These activities will meet low to moderate income national objective.

Environmenta	I Assessment	:: UNDERWAY
--------------	--------------	-------------

Environmental Reviews: None

Activity Attributes: None

Activity Supporting Documents:

Document HP_LMISD_Deer Park Bayou Bend.pdf



Environmental Reviews: None

Document HP_LMISD_Katy.pdf

Document HP_LMISD_La Porte Northside Neighborhood.pdf

Document HP_LMISD_Pasadena Armand Bayou.pdf

Document HP_LMISD_Precinct 1 Kingslake Forest.pdf

Document HP_LMISD_Precinct 2 Beaumont Place.pdf

Document HP_LMISD_Precinct 2 High Meadows.pdf

Document HP_LMISD_Precinct 3 Holderrieth.pdf

Document HP_LMISD_South Houston.pdf

Document HP_LMISD_Zube Park.pdf

Document HP_SUR_Barrett Station.pdf

Document HP_SUR_Cypress Place.pdf

Document HP_SUR_HCFCD Mercer Arboretum.pdf

Document HP_SUR_Western Homes.pdf



Grantee Activity Number: HCMOD_DA_LMI_19-147-002-B490_PF

Activity Title: Public Facilities

Activity Type:

Rehabilitation/reconstruction of public facilities

Project Number:

0004

Projected Start Date:

08/07/2019

Project Draw Block by HUD:

Not Blocked

Activity Draw Block by HUD:

Not Blocked

Block Drawdown By Grantee:

Not Blocked

National Objective:

Low/Mod: Benefit to low- and moderate-income persons/families

Activity Status:

Under Way

Project Title:

Harris County

Projected End Date:

02/28/2026

Project Draw Block Date by HUD:

08/18/2026 by Steven Edwards

Activity Draw Block Date by HUD:

Total Budget:

Grant Number Total Budget Most Impacted and Distressed Budget

B-17-DM-48-0001 \$ 4,812,234.04 \$ 4,812,234.04

B-18-DP-48-0001 \$ 0.00 \$ 0.00

Total: \$4,812,234.04 \$4,812,234.04

Other Funds: \$ 0.00

Total: \$ 4,812,234.04

Benefit Report Type:

Area Benefit (Survey)

Ancillary Activities

None

Projected Beneficiaries Total Low Mod Low/Mod%

of Persons 15255 6070 3775 64.54

Projected Accomplishments Total

of Elevated Structures

of public facilities 1



Responsible Organization

Organization Type

Proposed Budget

Harris, County

Local Government

\$ 4,812,234.04

Location Description:

Construction shall take place in Harris County at City of Humble Fire Station South Houston Ave. from north of Cedar Pond Dr. to south of Carpenter Rd. This activity shall provide a benefit to the persons of the City of Humble.

Activity Description:

Harris County shall construct a new 15,000 sq. ft. fire station on the south side of the City of Humble and shall complete all associated site work and appurtenances. These activities will meet low to moderate income national objective.

Environmental Assessment: UNDERWAY

Environmental Reviews: None

Activity Attributes: None

Activity Supporting Documents:

Document HumbleB490_LMISD.pdf



Grantee Activity Number: HCMOD_DA_LMI_19-147-002-B490_SF

Activity Title: Sewer Facilities

Activity Type:

Construction/reconstruction of water/sewer lines or systems

Project Number:

0004

Projected Start Date:

08/07/2019

Project Draw Block by HUD:

Not Blocked

Activity Draw Block by HUD:

Not Blocked

Block Drawdown By Grantee:

Not Blocked

National Objective:

Low/Mod: Benefit to low- and moderate-income persons/families

Activity Status:

Under Way

Project Title:

Harris County

Projected End Date:

02/28/2026

Project Draw Block Date by HUD:

08/18/2026 by Steven Edwards

Activity Draw Block Date by HUD:

08/18/2026 by Steven Edwards

Total Budget:

Grant Number Total Budget Most Impacted and Distressed Budget

B-17-DM-48-0001 \$ 19,743,526.60 \$ 19,743,526.60

B-18-DP-48-0001 \$ 0.00 \$ 0.00

Total: \$ 19,743,526.60 \$ 19,743,526.60

Other Funds: \$ 0.00

Total: \$ 19,743,526.60

Benefit Report Type:

Area Benefit (Census)

Ancillary Activities

None

Projected Beneficiaries Total Low Mod Low/Mod%

of Persons 35540 20865 58.71

Projected Accomplishments

of Linear feet of Public Improvement

170122

of public facilities 5

LMI%: 58.71



Responsible Organization

Organization Type

Proposed Budget

Harris, County

Local Government

\$ 19,743,526.60

Location Description:

Activities to take place in Harris County at City of Galena Park Sanitary Sewer Manor Lift Station, High School Lift Station, 3rd and Crown Lift Station and City of Galena Park Sewer Improvements. City of Jacinto City Wastewater Treatment Plant and City of Baytown - East Wastewater Treatment Plant.

Activity Description:

Harris County will provide sewer Infrastructure improvements to City of Galena Park Sanitary Sewer address inflow and infiltration issues within Galena Park by rehabilitating 3 lift stations to include the wet well structures, mechanical pumps, pipes and valves, and electrical motor control centers, and completing associated site work and appurtenances as well as sewer improvements to include replacing approximately 75,000 LF of sanitary sewer line, installing manholes and cleanouts, and completing related street repair and associated appurtenances.

City of Jacinto City Wastewater Treatment Plant (WWTP) increase the processing capacity of the Jacinto City WWTP by rehabilitating the headworks and complete associated appurtenances.

City of Baytown - East Waste Water Treatment Plant repair and rehabilitate the Baytown East District Wastewater Treatment

Plant (EDWWTP) by elevating and replacing the Plant Operations building, replacing the existing return-activated sludge (RAS) pumps and motors for clarifier No. 1 and clarifier No. 2, replacing the existing waste-activated sludge (WAS) pumps and motors for clarifier No. 1 and clarifier No. 2, and completing associated site work and appurtenances. These activities will meet low to moderate income national objective.				
Environmental Assessment	: UNDERWAY			
Environmental Reviews:	None			
Activity Attributes:	None			
Activity Supporting Documents:	None			



Grantee Activity Number: HCMOD_DA_UN_19-147-002-B490_F&D

Activity Title: Flood and Drainage

Activity Type:

Rehabilitation/reconstruction of a public improvement

Project Number:

0004

Projected Start Date:

08/07/2019

Project Draw Block by HUD:

Not Blocked

Activity Draw Block by HUD:

Not Blocked

Block Drawdown By Grantee:

Not Blocked

National Objective:

Urgent Need: A community development need having a particular urgency because existing conditions pose a serious and immediate

threat to the health and welfare of the community

Activity Status:

Under Way

Project Title:

Harris County

Projected End Date:

02/28/2026

Project Draw Block Date by HUD:

08/18/2026 by Steven Edwards

Activity Draw Block Date by HUD:

Total Budget:

Grant Number Total Budget Most Impacted and Distressed Budget

B-17-DM-48-0001 \$ 15,307,324.48 \$ 15,307,324.48

B-18-DP-48-0001 \$ 0.00 \$ 0.00

<u>Total:</u> **\$15,307,324.48 \$15,307,324.48**

Other Funds: \$ 0.00

Total: \$ 15,307,324.48

Benefit Report Type:

Area Benefit (Survey)

Ancillary Activities

None

Projected Beneficiaries Total Low Mod Low/Mod%

of Persons 21068 2450 11.63

Projected Accomplishments Total

of Elevated Structures

of Linear feet of Public Improvement 10085



Responsible Organization

Organization Type

Proposed Budget

Harris, County Local Government \$15,307,324.48

Location Description:

Activities to take place in Harris County. City of Friendswood Forest Bend Detention Pond - 4300 Laura Leigh Drive, and is generally bound by Ravine Drive to the north, FM 528 to the south, Townes Road to the east, and Clear Creek to the west. City of Bellaire Drainage Improvements - Mimosa Street, Chelsea Street, Cedar Street, and Larch Lane. Bernadine Drainage Improvements -project area is generally bound on the north by Craigwood Lane, south by Mile Drive, west by Tall Forest Drive, and east by East Morgan Drive. The project is in the White Oak Bayou watershed. These activities will provide a benefit to the persons residing in the City of Bellaire, in Census Tract 350801 Block Groups 2 and 3, and those surveyed in the City of Bernadine.

Activity Description:

Harris County at City of Friendswood Forest Bend Detention Pond will construct a new stormwater detention pond with associated site work, conduct excavation and installation of concrete pad and pipes and landscaping lighting, and complete associated appurtenances at the site of the Forest Bend Homeowners Association Park. City of Bellaire Drainage Improvements improve stormwater collection and drainage by replacing approximately 4,310 LF of pavement, upgrading the associated storm sewer system, and completing associated appurtenances. The streets will be designed to have a lower grade to hold more water and manage water flow. Bernadine Drainage Improvements increase drainage system conveyance and capacity by regrading approximately 14,239 LF of existing ditch; installing approximately 5,775 LF of storm sewer under existing roadside ditches, with 24 Type A inlets; and completing associated appurtenances. These activities will meet the urgent need national objective.

Environmental Assessment: UNDERWAY

Environmental Reviews: None

Activity Attributes: None

Activity Supporting Documents:

Document BernadineB490_Survey.pdf

Document HP_LMISD_B490_Bellaire.pdf

Document HP_LMISD_B490_FriendswoodForestBend.pdf



Grantee Activity Number: HCMOD_DA_UN_19-147-002-B490_PF

Activity Title: Public Facilities

Activity Type:

Rehabilitation/reconstruction of public facilities

Project Number:

0004

Projected Start Date:

08/07/2019

Project Draw Block by HUD:

Not Blocked

Activity Draw Block by HUD:

Not Blocked

Block Drawdown By Grantee:

Not Blocked

National Objective:

Urgent Need: A community development need having a particular urgency because existing conditions pose a serious and immediate

threat to the health and welfare of the community

Activity Status:

Under Way

Project Title:

Harris County

Projected End Date:

02/28/2026

Project Draw Block Date by HUD:

08/18/2026 by Steven Edwards

Activity Draw Block Date by HUD:

08/18/2026 by Steven Edwards

Total Budget:

Grant Number Total Budget Most Impacted and Distressed Budget

B-17-DM-48-0001 \$ 7,146,937.25 \$ 7,146,937.25

B-18-DP-48-0001 \$ 0.00 \$ 0.00

<u>Total:</u> **\$7,146,937.25 \$7,146,937.25**

Other Funds: \$ 0.00

Total: \$ 7,146,937.25

Benefit Report Type:

Area Benefit (Census)

Ancillary Activities

None

Projected Beneficiaries Total Low Mod Low/Mod%

of Persons 160175 58020 36.22

Projected Accomplishments Total

of Elevated Structures

of public facilities 2



36.22

Responsible Organization Organization Type Proposed Budget

Harris, County Local Government \$7,146,937.25

Location Description:

Construction shall take place in Harris County at Precinct 3 - Clay Road Community Center at 18650 Clay Road. City of Friendswood ¿ Blackhawk Property Acquisition and Rehabilitation at 15355 Blackhawk Boulevard.

Activity Description:

Harris County shall replace the Bear Creek Community Center and relocate to a lower risk area by constructing a new approximately 24,500 sq. ft. community center to include completing all associated site work and appurtenances. And in the City of Friendswood acquire and renovate the proposed property to include approximately 7,875 sq. ft. of shelter space. Renovations will include the installation of demising walls, installation of separate entry and exit points, and completion of all associated site work and appurtenances. These activities will meet the urgent need national objective.

Environmental Assessment: UNDERWAY

Environmental Reviews: None

Activity Attributes: None

Activity Supporting Documents: None



Grantee Activity Number: HCPS_DA_LMA_19-147-002-B490

Activity Title: Public Services Area Benefit

Activity Type:

Public services

Project Number:

0004

Projected Start Date:

08/06/2019

Project Draw Block by HUD:

Not Blocked

Activity Draw Block by HUD:

Not Blocked

Block Drawdown By Grantee:

Not Blocked

National Objective:

Low/Mod: Benefit to low- and moderate-income persons/families

Activity Status:

Under Way

Project Title:

Harris County

Projected End Date:

02/28/2026

Project Draw Block Date by HUD:

08/18/2026 by Steven Edwards

Activity Draw Block Date by HUD:

08/18/2026 by Steven Edwards

Total Budget:

Grant Number Total Budget Most Impacted and Distressed Budget

B-17-DM-48-0001 \$ 1,208,322.66 \$ 1,208,322.66

B-18-DP-48-0001 \$ 0.00 \$ 0.00

Total: \$ 1,208,322.66 \$ 1,208,322.66

Other Funds: \$ 0.00

Total: \$ 1,208,322.66

Benefit Report Type:

Area Benefit (Census)

Ancillary Activities

None

Projected BeneficiariesTotalLowModLow/Mod%# of Persons19737011377557.65

LMI%: 57.65



Responsible Organization

Organization Type

Proposed Budget

Harris, County

Local Government

\$ 1,208,322.66

Location Description:

This activity will take place in Harris County throughtout the following Census Tracts; 231000, 231100, 231200, 231300, 232301, 232302, 232401, 232402, 232403, 232500, 232701, 232702, 232800, 232900, 233001, 233002, 233003, 233101, 233102, 233103, 233200, 233300, 251901, 251902, 252200, 252301, 252302, 252400, 252500, 252600, 252700, 252800, 252900, 253000, 253100, 253200, and 253300.

Activity Description:

Harris County will provide public services under the Public Services Program, in addition public services rendered under other programs, to persons affected by Hurricane Harvey to support residents in finding housing, remedying housing issues, or becoming more resilient against future disasters. These activities will meet low to moderate income area national objective.

ŭ ŭ			•
Environmental Assessment:	EXEMPT		
Environmental Reviews:	None		
Activity Attributes:	None		
Activity Supporting Documents:		None	



Grantee Activity Number: HCPS_DA_LMI_19-147-002-B490

Activity Title: Public Services

Activity Type:

Public services

Project Number:

0004

Projected Start Date:

08/06/2019

Project Draw Block by HUD:

Not Blocked

Activity Draw Block by HUD:

Not Blocked

Block Drawdown By Grantee:

Not Blocked

National Objective:

Low/Mod: Benefit to low- and moderate-income persons/families

Activity Status:

Under Way

Project Title:

Harris County

Projected End Date:

02/28/2026

Project Draw Block Date by HUD:

08/18/2026 by Steven Edwards

Activity Draw Block Date by HUD:

Total Budget:

Grant Number Total Budget Most Impacted and Distressed Budget

B-17-DM-48-0001 \$ 2,150,905.23 \$ 2,150,905.23

B-18-DP-48-0001 \$ 0.00 \$ 0.00

Total: \$2,150,905.23 \$2,150,905.23

Other Funds: \$ 0.00

Total: \$ 2,150,905.23

Benefit Report Type:

Direct (Person)

Ancillary Activities

None

Projected Beneficiaries	Total	Low	Mod	Low/Mod%
# of Persons	57		57	100.00
# of Cases closed				0.0
# of Cases opened				0.0



Responsible Organization

Organization Type

Proposed Budget

Harris, County Local Government \$ 2,150,905.23

Location Description:

Activities shall take place in Harris County. Zip Codes 77001 - 77009, 77011-77096, 77098-77099, 77336, 77338-77339, 77345, 77346, 77357, 77365, 77373, 77375, 77377, 77379, 77383, 77388, 77389, 77396, 77401, 77411, 77413, 77429, 77433, 77447, 77417,77449, 77450, 77477, 77479, 77484, 77489, 77491, 77493, 77494, 77502 - 77508, 77520 - 77521, 77523, 77530, 77532, 77549, 77490, 7749177536, 77546, 77547, 77562, 77571, 77572, 77581, 77586, 77587 and 77598.

Activity Description:

Harris County will provide public services under the Public Services Program, in addition public services rendered under other

	icane Harvey to support residents in finding housing, remedying housing issues, or disasters. These activities will meet low to moderate income national objective.
Environmental Assessment	: EXEMPT
Environmental Reviews:	None
Activity Attributes:	None
Activity Supporting Documents:	None



Grantee Activity Number: HCSFNC_DA_LMI_19-147-002-B490

Activity Title: HC Single Family New Construction

Activity Type:

Construction of new housing

Project Number:

0004

Projected Start Date:

02/10/2019

Project Draw Block by HUD:

Not Blocked

Activity Draw Block by HUD:

Not Blocked

Block Drawdown By Grantee:

Not Blocked

National Objective:

Low/Mod: Benefit to low- and moderate-income persons/families

Activity Status:

Under Way

Project Title:

Harris County

Projected End Date:

02/28/2026

Project Draw Block Date by HUD:

08/18/2026 by Steven Edwards

Activity Draw Block Date by HUD:

Total Budget:

Grant Number Total Budget Most Impacted and Distressed Budget

B-17-DM-48-0001 \$ 51,845,261.66 \$ 51,845,261.66

B-18-DP-48-0001 \$ 0.00 \$ 0.00

Total: \$ 51,845,261.66 \$ 51,845,261.66

Other Funds: \$ 0.00

Total: \$ 51,845,261.66

Benefit Report Type:

Direct (Households)

Ancillary Activities

None

 Projected Beneficiaries
 Total
 Low
 Mod
 Low/Mod%

 # Owner Households
 130
 39
 91
 100.00

 # of Households
 130
 39
 91
 100.00

Projected Accomplishments

of Singlefamily Units

130

of Housing Units

130



of Targeted Section 3 Labor Hours
of Section 3 Labor Hours
of Total Labor Hours

ELI Households (0-30% AMI)

Activity funds eligible for DREF (Ike Only)

#Units with other green

of Elevated Structures

#Sites re-used

#Units exceeding Energy Star

#Units with bus/rail access

#Low flow showerheads

#Low flow toilets

#Units with solar panels

Proposed budgets for organizations carrying out Activity:

Responsible Organization

Organization Type

Harris, County

Local Government

\$ 51,845,261.66

Location Description:

Activities shall take place in Harris County. Zip Codes 77001 - 77009, 77011-77096, 77098-77099, 77336, 77338-77339, 77345, 77346, 77357, 77373, 77375, 77377, 77379, 77383, 77388, 77389, 77396, 77401, 77411, 77413, 77429, 77433, 77447, 77449, 77450, 77477, 77479, 77484, 77489, 77491, 77493, 77494, 77502 - 77508, 77520 - 77521, 77523, 77530, 77532, 77536, 77546, 77547, 77562, 77571, 77572, 77581, 77586, 77587 and 77598.

Activity Description:

Harris County will provide a single family new construction program. The program will replace affordable single-family housing stock by developing new housing in areas of reduced risk of flooding. These activities will meet low to moderate income national objective.

Environmental Assessment: UNDERWAY

Environmental Reviews: None

Activity Attributes: None

Activity Supporting Documents: None

Project # / 0005 / Homeowner Assistance Program



Grantee Activity Number: HAP[AACOG]_SMID_LMI

Activity Title: HAP - AACOG

Activity Type:

Rehabilitation/reconstruction of residential structures

Project Number:

0005

Projected Start Date:

09/13/2018

Project Draw Block by HUD:

Not Blocked

Activity Draw Block by HUD:

Not Blocked

Block Drawdown By Grantee:

Not Blocked

National Objective:

Low/Mod: Benefit to low- and moderate-income persons/families

Activity Status:

Under Way

Project Title:

Homeowner Assistance Program

Projected End Date:

07/31/2026

Project Draw Block Date by HUD:

08/18/2026 by Steven Edwards

Activity Draw Block Date by HUD:

Total Budget:

Grant Number Total Budget Most Impacted and Distressed Budget

B-17-DM-48-0001 \$ 2,789,310.71 \$ 0.00 B-18-DP-48-0001 \$ 0.00 \$ 0.00

\$ 2,789,310.71 Total: \$ 0.00

Other Funds: \$ 0.00

\$ 2,789,310.71 Total:

Benefit Report Type:

Direct (Households)

Ancillary Activities

None

Projected Beneficiaries Total Mod Low/Mod% Low # Owner Households 100.00 3 100.00 # of Households 6

147

Projected Accomplishments Total # of Singlefamily Units # of Housing Units

9



of Substantially Rehabilitated Units

Proposed budgets for organizations carrying out Activity:

Responsible Organization Organization Type Proposed Budget

Texas General Land Office State Agency \$ 2,789,310.71

Location Description:

Activities may take place throughout the Alamo Area Council of Governments (AACOG) eligible state designated most impacted and distressed counties. Approved projects are currently located in ZIP code(s) 78118, 78119, and 78151.

Activity Description:

Provider may perform housing implementation services, at the discretion of the GLO, to assist the GLO in the operation of Housing Assistance Program for eligible counties in the Alamo Area Council of Government. Households under at or below eighty percent of the area median income will be eligible for assistance. These activities will meet the low to moderate income national objective.

Environmental Assessment: UNDERWAY

Environmental Reviews: None

Activity Attributes: None



Grantee Activity Number: HAP[AACOG]_SMID_UN

Activity Title: HAP - AACOG

Activity Type:

Rehabilitation/reconstruction of residential structures

Project Number:

0005

Projected Start Date:

09/13/2018

Project Draw Block by HUD:

Not Blocked

Activity Draw Block by HUD:

Not Blocked

Block Drawdown By Grantee:

Not Blocked

National Objective:

Urgent Need: A community development need having a particular urgency because existing conditions pose a serious and immediate

threat to the health and welfare of the community

Activity Status:

Under Way

Project Title:

Homeowner Assistance Program

Projected End Date:

07/31/2026

Project Draw Block Date by HUD:

08/18/2026 by Steven Edwards

Activity Draw Block Date by HUD:

Total Budget:

Grant Number Total Budget Most Impacted and Distressed Budget

B-17-DM-48-0001 \$ 687,224.01 \$ 0.00
B-18-DP-48-0001 \$ 0.00 \$ 0.00

Total: \$ 687,224.01 \$ 0.00

Other Funds: \$ 0.00

Total: \$ 687,224.01

Benefit Report Type:

Direct (Households)

Ancillary Activities

None

Projected Beneficiaries	Total	Low	Mod	Low/Mod%
# Renter Households				0.0
# Owner Households	4			0.00
# of Households	4			0.00

Projected Accomplishments Total



# of Singlefamily Units	4
# of Housing Units	4
# of Elevated Structures	1
# of Substantially Rehabilitated Units	

Proposed budgets for organizations carrying out Activity:

Responsible Organization Organization Type Proposed Budget

Texas General Land Office State Agency \$ 687,224.01

Location Description:

Activities may take place throughout the Alamo Area Council of Governments (AACOG) eligible state designated most impacted and distressed counties. Approved projects are currently located in ZIP code(s) 78118, and 78119.

Activity Description:

Provider may perform housing implementation services, at the discretion of the GLO, to assist the GLO in the operation of Housing Assistance Program for eligible counties in the Alamo Area Council of Government. Households above eighty percent of the area median income will be eligible for assistance. These activities will meet the urgent need national objective.

Environmental Reviews: None

Environmental Assessment: UNDERWAY

Activity Attributes: None



Grantee Activity Number: HAP[BVCOG]_SMID_LMI

Activity Title: HAP - BVCOG

Activity Type:

Rehabilitation/reconstruction of residential structures

Project Number:

0005

Projected Start Date:

09/13/2018

Project Draw Block by HUD:

Not Blocked

Activity Draw Block by HUD:

Not Blocked

Block Drawdown By Grantee:

Not Blocked

National Objective:

Low/Mod: Benefit to low- and moderate-income persons/families

Activity Status:

Under Way

Project Title:

Homeowner Assistance Program

Projected End Date:

07/31/2026

Project Draw Block Date by HUD:

08/18/2026 by Steven Edwards

Activity Draw Block Date by HUD:

Total Budget:

Grant Number Total Budget Most Impacted and Distressed Budget

B-17-DM-48-0001 \$ 1,252,236.23 \$ 0.00 B-18-DP-48-0001 \$ 0.00 \$ 0.00

Total: \$1,252,236.23 \$0.00

Other Funds: \$ 0.00

Total: \$ 1,252,236.23

Benefit Report Type:

Direct (Households)

Ancillary Activities

None

 Projected Beneficiaries
 Total
 Low
 Mod
 Low/Mod%

 # Owner Households
 6
 4
 2
 100.00

 # of Households
 6
 4
 2
 100.00

Projected Accomplishments

of Singlefamily Units

6

of Housing Units



6

of Substantially Rehabilitated Units

Proposed budgets for organizations carrying out Activity:

Responsible Organization Organization Type Proposed Budget

Texas General Land Office State Agency \$ 1,252,236.23

Location Description:

Activities may take place throughout the Brazos Valley Council of Governments (BVCOG) eligible state designated most impacted and distressed counties. Approved projects are currently located in ZIP code(s) 77363, 77833, 77868, 77872, and 77879.

Activity Description:

Provider may perform housing implementation services, at the discretion of the GLO, to assist the GLO in the operation of Housing Assistance Program for eligible counties in the Brazos Valley Council of Government. Households under at or below eighty percent of the area median income will be eligible for assistance. These activities will meet the low to moderate income national objective.

Environmental Assessment: UNDERWAY

Environmental Reviews: None

Activity Attributes: None



Grantee Activity Number: HAP[BVCOG]_SMID_UN

Activity Title: HAP - BVCOG

Activity Type:

Rehabilitation/reconstruction of residential structures

Project Number:

0005

Projected Start Date:

09/13/2018

Project Draw Block by HUD:

Not Blocked

Activity Draw Block by HUD:

Not Blocked

Block Drawdown By Grantee:

Not Blocked

National Objective:

Urgent Need: A community development need having a particular urgency because existing conditions pose a serious and immediate threat to the health and welfare of the community

Activity Status:

Under Way

Project Title:

Homeowner Assistance Program

Projected End Date:

07/31/2026

Project Draw Block Date by HUD:

08/18/2026 by Steven Edwards

Activity Draw Block Date by HUD:

Total Budget:

Grant Number Total Budget Most Impacted and Distressed Budget

B-17-DM-48-0001 \$ 272,583.24 \$ 0.00 B-18-DP-48-0001 \$ 0.00 \$ 0.00 Total: \$ 272,583.24 \$ 0.00

Other Funds: \$ 0.00

Total: \$ 272,583.24

Benefit Report Type:

Direct (Households)

Ancillary Activities

None

Projected BeneficiariesTotalLowModLow/Mod%# Renter Households0.0# Owner Households210.00# of Households210.00

Projected Accomplishments Total



21 # of Singlefamily Units # of Multifamily Units # of Housing Units 21 # of Targeted Section 3 Labor Hours # of Section 3 Labor Hours # of Total Labor Hours # of Elevated Structures 5 # of Substantially Rehabilitated Units # ELI Households (0-30% AMI) Activity funds eligible for DREF (Ike Only) #Units with other green **#Units deconstructed** #Sites re-used **#Units exceeding Energy Star** #Units with bus/rail access #Low flow showerheads #Low flow toilets **#Units with solar panels** #Dishwashers replaced #Clothes washers replaced #Refrigerators replaced #Light fixtures (outdoors) replaced #Light Fixtures (indoors) replaced #Replaced hot water heaters #Replaced thermostats #Efficient AC added/replaced #High efficiency heating plants #Additional Attic/Roof Insulation **#Energy Star Replacement Windows**

Proposed budgets for organizations carrying out Activity:

Responsible OrganizationOrganization TypeProposed BudgetTexas General Land OfficeState Agency\$ 272,583.24

Location Description:

of Properties

Activities may take place throughout the Brazos Valley Council of Governments (BVCOG) eligible state designated most impacted and distressed counties. Approved projects are currently located in ZIP code(s) 77873.

Activity Description:

Provider may perform housing implementation services, at the discretion of the GLO, to assist the GLO in the operation of Housing Assistance Program for eligible counties in the Brazos Valley Council of Government.



Households above eighty percent of the area median income will be eligible for assistance. These activities will meet the urgent need national objective.

Environmental Assessment: UNDERWAY

Environmental Reviews: None

Activity Attributes: None



Grantee Activity Number: HAP[CAPCOG]_HMID_LMI

Activity Title: HAP - CAPCOG

Activity Type:

Rehabilitation/reconstruction of residential structures

Project Number:

0005

Projected Start Date:

09/12/2018

Project Draw Block by HUD:

Not Blocked

Activity Draw Block by HUD:

Not Blocked

Block Drawdown By Grantee:

Not Blocked

National Objective:

Low/Mod: Benefit to low- and moderate-income persons/families

Activity Status:

Under Way

Project Title:

Homeowner Assistance Program

Projected End Date:

07/31/2026

Project Draw Block Date by HUD:

08/18/2026 by Steven Edwards

Activity Draw Block Date by HUD:

Total Budget:

Grant Number Total Budget Most Impacted and Distressed Budget

B-17-DM-48-0001 \$ 941,523.77 \$ 941,523.77

B-18-DP-48-0001 \$ 0.00 \$ 0.00

<u>Total:</u> **\$ 941,523.77 \$ 941,523.77**

Other Funds: \$ 0.00

Total: \$ 941,523.77

Benefit Report Type:

Direct (Households)

Ancillary Activities

None

 Projected Beneficiaries
 Total
 Low
 Mod
 Low/Mod%

 # Owner Households
 15
 10
 5
 100.00

 # of Households
 15
 10
 5
 100.00

156

Projected AccomplishmentsTotal# of Singlefamily Units15# of Housing Units15





of Substantially Rehabilitated Units

Proposed budgets for organizations carrying out Activity:

Responsible Organization Organization Type Proposed Budget

Texas General Land Office State Agency \$ 941,523.77

Location Description:

Activities may take place throughout the Capitol Area Council of Governments (CAPCOG) eligible HUD designated most impacted and distressed counties. Approved projects are currently located in ZIP code(s) 78941, and 78965.

Activity Description:

Provider may perform housing implementation services, at the discretion of the GLO, to assist the GLO in the operation of Housing Assistance Program for eligible counties in the Capitol Area Council of Government. Households under at or below eighty percent of the area median income will be eligible for assistance. These activities will meet the low to moderate income national objective.

Environmental Assessment: UNDERWAY

Environmental Reviews: None

Activity Attributes: None



Grantee Activity Number: HAP[CAPCOG]_SMID_LMI

Activity Title: HAP - CAPCOG

Activity Type:

Rehabilitation/reconstruction of residential structures

Project Number:

0005

Projected Start Date:

09/12/2018

Project Draw Block by HUD:

Not Blocked

Activity Draw Block by HUD:

Not Blocked

Block Drawdown By Grantee:

Not Blocked

National Objective:

Low/Mod: Benefit to low- and moderate-income persons/families

Activity Status:

Under Way

Project Title:

Homeowner Assistance Program

Projected End Date:

07/31/2026

Project Draw Block Date by HUD:

08/18/2026 by Steven Edwards

Activity Draw Block Date by HUD:

Total Budget:

Grant Number Total Budget Most Impacted and Distressed Budget

B-17-DM-48-0001 \$ 2,581,023.60 \$ 0.00 B-18-DP-48-0001 \$ 0.00 \$ 0.00

<u>Total:</u> **\$ 2,581,023.60 \$ 0.00**

Other Funds: \$ 0.00

Total: \$ 2,581,023.60

Benefit Report Type:

Direct (Households)

Ancillary Activities

None

 Projected Beneficiaries
 Total
 Low
 Mod
 Low/Mod%

 # Owner Households
 7
 5
 2
 100.00

 # of Households
 7
 5
 2
 100.00

Projected Accomplishments
of Singlefamily Units
7

of Housing Units



7

of Substantially Rehabilitated Units

Proposed budgets for organizations carrying out Activity:

Responsible Organization Organization Type Proposed Budget

2

Texas General Land Office State Agency \$ 2,581,023.60

Location Description:

Activities may take place throughout the Capitol Area Council of Governments (CAPCOG) eligible state designated most impacted and distressed counties. Approved projects are currently located in ZIP code(s) 77853, 78602, 78616, 78648, 78662, 78946, and 78957.

Activity Description:

Provider may perform housing implementation services, at the discretion of the GLO, to assist the GLO in the operation of Housing Assistance Program for eligible counties in the Capitol Area Council of Government. Households under at or below eighty percent of the area median income will be eligible for assistance. These activities will meet the low to moderate income national objective.

Environmental Assessment: UNDERWAY

Environmental Reviews: None

Activity Attributes: None



Grantee Activity Number: HAP[CAPCOG]_SMID_UN

Activity Title: HAP - CAPCOG

Activity Type:

Rehabilitation/reconstruction of residential structures

Project Number:

0005

Projected Start Date:

09/13/2018

Project Draw Block by HUD:

Not Blocked

Activity Draw Block by HUD:

Not Blocked

Block Drawdown By Grantee:

Not Blocked

National Objective:

Urgent Need: A community development need having a particular urgency because existing conditions pose a serious and immediate

threat to the health and welfare of the community

Activity Status:

Under Way

Project Title:

Homeowner Assistance Program

Projected End Date:

07/31/2026

Project Draw Block Date by HUD:

08/18/2026 by Steven Edwards

Activity Draw Block Date by HUD:

Total Budget:

Grant Number Total Budget Most Impacted and Distressed Budget

B-17-DM-48-0001 \$ 661,926.20 \$ 0.00 B-18-DP-48-0001 \$ 0.00 \$ 0.00 Total: \$ 661,926.20 \$ 0.00

Other Funds: \$ 0.00

Total: \$ 661,926.20

Benefit Report Type:

Direct (Households)

Ancillary Activities

None

Projected Beneficiaries Total Mod Low/Mod% Low # Owner Households 3 0.00 # of Households 0.00

Projected Accomplishments Total # of Singlefamily Units 3



# of Housing Units	3
# of Elevated Structures	1

of Substantially Rehabilitated Units

Proposed budgets for organizations carrying out Activity:

Responsible OrganizationOrganization TypeProposed BudgetTexas General Land OfficeState Agency\$ 661,926.20

Location Description:

Activities may take place throughout the Capitol Area Council of Governments (CAPCOG) eligible state designated most impacted and distressed counties. Approved projects are currently located in ZIP code(s) 77853, and 78602.

Activity Description:

Environmental Reviews:

Provider may perform housing implementation services, at the discretion of the GLO, to assist the GLO in the operation of Housing Assistance Program for eligible counties in the Capitol Area Council of Government. Households above eighty percent of the area median income will be eligible for assistance. These activities will meet the urgent need national objective.

Environmental Assessment: UNDERWAY

Activity Attributes: None

Activity Supporting Documents: None

None



Grantee Activity Number: HAP[CBCOG]_HMID_LMI

Activity Title: HAP - CBCOG

Activity Type:

Rehabilitation/reconstruction of residential structures

Project Number:

0005

Projected Start Date:

09/12/2018

Project Draw Block by HUD:

Not Blocked

Activity Draw Block by HUD:

Not Blocked

Block Drawdown By Grantee:

Not Blocked

National Objective:

Low/Mod: Benefit to low- and moderate-income persons/families

Activity Status:

Under Way

Project Title:

Homeowner Assistance Program

Projected End Date:

07/31/2026

Project Draw Block Date by HUD:

08/18/2026 by Steven Edwards

Activity Draw Block Date by HUD:

Total Budget:

Grant Number Total Budget Most Impacted and Distressed Budget

B-17-DM-48-0001 \$ 248,256,367.57 \$ 248,256,367.57

B-18-DP-48-0001 \$ 0.00 \$ 0.00

<u>Total:</u> **\$ 248,256,367.57 \$ 248,256,367.57**

Other Funds: \$ 0.00

Total: \$ 248,256,367.57

Benefit Report Type:

Direct (Households)

Ancillary Activities

None

 Projected Beneficiaries
 Total
 Low
 Mod
 Low/Mod%

 # Owner Households
 751
 496
 255
 100.00

 # of Households
 751
 496
 255
 100.00

Projected Accomplishments

of Singlefamily Units

of Housing Units

Total

751



of Substantially Rehabilitated Units

Proposed budgets for organizations carrying out Activity:

Responsible Organization Organization Type Proposed Budget

Texas General Land Office State Agency \$ 248,256,367.57

Location Description:

Activities may take place throughout the Coastal Bend Council of Governments (CBCOG) eligible HUD designated most impacted and distressed counties. Approved projects are currently located in ZIP code(s) 77950, 77990, 78326, 78336, 78337, 78339, 78340, 78343, 78351, 78352, 78358, 78359, 78362, 78368, 78370, 78372, 78373, 78374, 78377, 78380, 78382, 78387, 78390, 78393, 78401, 78402, 78404, 78405, 78407, 78408, 78409, 78410, 78411, 78412, 78413, 78414, 78415, 78416, 78417, and 78418.

Activity Description:

Provider may perform housing implementation services, at the discretion of the GLO, to assist the GLO in the operation of Housing Assistance Program for eligible counties in the Coastal Bend Council of Government. Households under at or below eighty percent of the area median income will be eligible for assistance. These activities will meet the low to moderate income national objective.

national objective.	J		
Environmental Assessment:	UNDERWAY		

Environmental Reviews: None

Activity Attributes: None



Grantee Activity Number: HAP[CBCOG]_HMID_UN

Activity Title: HAP - CBCOG

Activity Type:

Rehabilitation/reconstruction of residential structures

Project Number:

0005

Projected Start Date:

09/12/2018

Project Draw Block by HUD:

Not Blocked

Activity Draw Block by HUD:

Not Blocked

Block Drawdown By Grantee:

Not Blocked

National Objective:

Urgent Need: A community development need having a particular urgency because existing conditions pose a serious and immediate threat to the health and welfare of the community

Activity Status:

Under Way

Project Title:

Homeowner Assistance Program

Projected End Date:

07/31/2026

Project Draw Block Date by HUD:

08/18/2026 by Steven Edwards

Activity Draw Block Date by HUD:

Total Budget:

Grant Number Total Budget Most Impacted and Distressed Budget

B-17-DM-48-0001 \$ 78,115,309.02 \$ 78,115,309.02

B-18-DP-48-0001 \$ 0.00 \$ 0.00

<u>Total:</u> **\$78,115,309.02 \$78,115,309.02**

Other Funds: \$ 0.00

Total: \$ 78,115,309.02

Benefit Report Type:

Direct (Households)

Ancillary Activities

None

Projected Beneficiaries Total Low Mod Low/Mod%

Owner Households 322 0.00 # of Households 322 0.00

Projected Accomplishments Total

of Singlefamily Units 322



# of Housing Units	322
# of Elevated Structures	81

of Substantially Rehabilitated Units

Proposed budgets for organizations carrying out Activity:

Responsible OrganizationOrganization TypeProposed BudgetTexas General Land OfficeState Agency\$ 78,115,309.02

Location Description:

Activities may take place throughout the Coastal Bend Council of Governments (CBCOG) eligible HUD designated most impacted and distressed counties. Approved projects are currently located in ZIP code(s) 77990, 78336, 78339, 78340, 78343, 78358, 78359, 78362, 78368, 78370, 78374, 78377, 78380, 78382, 78387, 78390, 78393, 78404, 78405, 78408, 78409, 78410, 78411, 78412, 78413, 78414, 78415, 78416, and 78418.

Activity Description:

Provider may perform housing implementation services, at the discretion of the GLO, to assist the GLO in the operation of Housing Assistance Program for eligible counties in the Coastal Bend Council of Government. Households above eighty percent of the area median income will be eligible for assistance. These activities will meet the urgent need national objective.

of the area median income will be eligible	e for assistance. These activities will meet the digent need national objective.
Environmental Assessment:	UNDERWAY
Environmental Reviews:	None

Activity Attributes: None



Grantee Activity Number: HAP[CBCOG]_SMID_LMI

Activity Title: HAP - CBCOG

Activity Type:

Rehabilitation/reconstruction of residential structures

Project Number:

0005

Projected Start Date:

09/12/2018

Project Draw Block by HUD:

Not Blocked

Activity Draw Block by HUD:

Not Blocked

Block Drawdown By Grantee:

Not Blocked

National Objective:

Low/Mod: Benefit to low- and moderate-income persons/families

Activity Status:

Under Way

Project Title:

Homeowner Assistance Program

Projected End Date:

07/31/2026

Project Draw Block Date by HUD:

08/18/2026 by Steven Edwards

Activity Draw Block Date by HUD:

Total Budget:

Grant Number Total Budget Most Impacted and Distressed Budget

B-17-DM-48-0001 \$ 14,062,051.46 \$ 0.00 B-18-DP-48-0001 \$ 0.00 \$ 0.00

<u>Total:</u> **\$ 14,062,051.46 \$ 0.00**

Other Funds: \$ 0.00

Total: \$ 14,062,051.46

Benefit Report Type:

Direct (Households)

Ancillary Activities

None

 Projected Beneficiaries
 Total
 Low
 Mod
 Low/Mod%

 # Owner Households
 48
 32
 16
 100.00

 # of Households
 48
 32
 16
 100.00

Projected AccomplishmentsTotal# of Singlefamily Units48# of Housing Units48



of Substantially Rehabilitated Units

Proposed budgets for organizations carrying out Activity:

Responsible Organization Organization Type Proposed Budget

Texas General Land Office State Agency \$14,062,051.46

Location Description:

Activities may take place throughout the Coastal Bend Council of Governments (CBCOG) eligible state designated most impacted and distressed counties. Approved projects are currently located in ZIP code(s) 78102, 78146, 78162, 78332, 78363, 78372, 78375, 78387, 78389, 78391, and 78417.

Activity Description:

Provider may perform housing implementation services, at the discretion of the GLO, to assist the GLO in the operation of Housing Assistance Program for eligible counties in the Coastal Bend Council of Government. Households under at or below eighty percent of the area median income will be eligible for assistance. These activities will meet the low to moderate income national objective.

Environmental Assessment: UNDERWAY

Environmental Reviews: None

Activity Attributes: None



Grantee Activity Number: HAP[CBCOG]_SMID_UN

Activity Title: HAP - CBCOG

Activity Type:

Rehabilitation/reconstruction of residential structures

Project Number:

0005

Projected Start Date:

09/12/2018

Project Draw Block by HUD:

Not Blocked

Activity Draw Block by HUD:

Not Blocked

Block Drawdown By Grantee:

Not Blocked

National Objective:

Urgent Need: A community development need having a particular urgency because existing conditions pose a serious and immediate threat to the health and welfare of the community

Activity Status:

Under Way

Project Title:

Homeowner Assistance Program

Projected End Date:

07/31/2026

Project Draw Block Date by HUD:

08/18/2026 by Steven Edwards

Activity Draw Block Date by HUD:

Total Budget:

Grant Number Total Budget Most Impacted and Distressed Budget

B-17-DM-48-0001 \$ 2,927,267.84 \$ 0.00 B-18-DP-48-0001 \$ 0.00 \$ 0.00

<u>Total:</u> **\$ 2,927,267.84 \$ 0.00**

Other Funds: \$ 0.00

Total: \$ 2,927,267.84

Benefit Report Type:

Direct (Households)

Ancillary Activities

None

Projected Beneficiaries

Total Low Mod Low/Mod%

Owner Households

21

0.00

of Households 21 0.00

Projected Accomplishments Total

of Singlefamily Units 21



# of Housing Units	21
# of Elevated Structures	5

of Substantially Rehabilitated Units

Proposed budgets for organizations carrying out Activity:

Responsible OrganizationOrganization TypeProposed BudgetTexas General Land OfficeState Agency\$ 2,927,267.84

Location Description:

Activities may take place throughout the Coastal Bend Council of Governments (CBCOG) eligible state designated most impacted and distressed counties. Approved projects are currently located in ZIP code(s) 78102, 78332, and 78342.

Activity Description:

Activity Attributes:

Provider may perform housing implementation services, at the discretion of the GLO, to assist the GLO in the operation of Housing Assistance Program for eligible counties in the Coastal Bend Council of Government. Households above eighty percent of the area median income will be eligible for assistance. These activities will meet the urgent need national objective.

	- · · · · · · · · · · · · · · · · · · ·
Environmental Assessment:	UNDERWAY
Environmental Reviews:	None

None

Grantee Activity Number: HAP[DETCOG]_HMID_LMI

Activity Title: HAP - DETCOG

Activity Type:

Rehabilitation/reconstruction of residential structures

Project Number:

0005

Projected Start Date:

09/18/2018

Project Draw Block by HUD:

Not Blocked

Activity Draw Block by HUD:

Not Blocked

Block Drawdown By Grantee:

Not Blocked

National Objective:

Low/Mod: Benefit to low- and moderate-income persons/families

Activity Status:

Under Way

Project Title:

Homeowner Assistance Program

Projected End Date:

07/31/2026

Project Draw Block Date by HUD:

08/18/2026 by Steven Edwards

Activity Draw Block Date by HUD:

Total Budget:

Grant Number Total Budget Most Impacted and Distressed Budget

B-17-DM-48-0001 \$ 124,271,394.06 \$ 124,271,394.06

B-18-DP-48-0001 \$ 0.00 \$ 0.00

<u>Total:</u> **\$ 124,271,394.06 \$ 124,271,394.06**

Other Funds: \$ 0.00

Total: \$ 124,271,394.06

Benefit Report Type:

Direct (Households)

Ancillary Activities

None

 Projected Beneficiaries
 Total
 Low
 Mod
 Low/Mod%

 # Owner Households
 449
 296
 153
 100.00

 # of Households
 449
 296
 153
 100.00

Projected Accomplishments

of Singlefamily Units

449

of Housing Units

449



of Substantially Rehabilitated Units

Proposed budgets for organizations carrying out Activity:

Responsible Organization Organization Type Proposed Budget

Texas General Land Office State Agency \$ 124,271,394.06

Location Description:

Activities may take place throughout the Deep East Texas Council of Governments (DETCOG) eligible HUD designated most impacted and distressed counties. Approved projects are currently located in ZIP code(s) 75928, 75931, 75932, 75933, 75951, 75956, 75966, 75977, 75979, 77328, 77331, 77335, 77351, 77358, 77364, 77371, 77378, 77612, 77615, 77632, and 77662.

Activity Description:

Provider may perform housing implementation services, at the discretion of the GLO, to assist the GLO in the operation of Housing Assistance Program for eligible counties in the Deep East Texas Council of Government. Households under at or below eighty percent of the area median income will be eligible for assistance. These activities will meet the low to moderate income national objective.

Environmental Assessment:	UNDERWAY
----------------------------------	----------

Environmental Reviews: None

Activity Attributes: None



Grantee Activity Number: HAP[DETCOG]_HMID_UN

Activity Title: HAP - DETCOG

Activity Type:

Rehabilitation/reconstruction of residential structures

Project Number:

0005

Projected Start Date:

09/18/2018

Project Draw Block by HUD:

Not Blocked

Activity Draw Block by HUD:

Not Blocked

Block Drawdown By Grantee:

Not Blocked

National Objective:

Urgent Need: A community development need having a particular urgency because existing conditions pose a serious and immediate threat to the health and welfare of the community

Activity Status:

Under Way

Project Title:

Homeowner Assistance Program

Projected End Date:

07/31/2026

Project Draw Block Date by HUD:

08/18/2026 by Steven Edwards

Activity Draw Block Date by HUD:

Total Budget:

Grant Number Total Budget Most Impacted and Distressed Budget

B-17-DM-48-0001 \$ 19,478,936.17 \$ 19,478,936.17

B-18-DP-48-0001 \$ 0.00 \$ 0.00

<u>Total:</u> **\$ 19,478,936.17 \$ 19,478,936.17**

Other Funds: \$ 0.00

Total: \$ 19,478,936.17

Benefit Report Type:

Direct (Households)

Ancillary Activities

None

Projected Beneficiaries Total Low Mod Low/Mod%

 # Owner Households
 193
 0.00

 # of Households
 193
 0.00

Projected Accomplishments Total

of Singlefamily Units 193



of Housing Units 193 # of Elevated Structures 48

of Substantially Rehabilitated Units

Proposed budgets for organizations carrying out Activity:

Responsible OrganizationOrganization TypeProposed BudgetTexas General Land OfficeState Agency\$ 19,478,936.17

exas General Land Office State Agency \$ 19,478,936.17

Location Description:

Activities may take place throughout the Deep East Texas Council of Governments (DETCOG) eligible HUD designated most impacted and distressed counties. Approved projects are currently located in ZIP code(s) 75928, 75931, 75933, 75951, 75956, 75966, 75977, 75979, 77328, 77331, 77335, 77351, 77371, and 77612.

Activity Description:

Provider may perform housing implementation services, at the discretion of the GLO, to assist the GLO in the operation of Housing Assistance Program for eligible counties in the Deep East Texas Council of Government. Households above eighty percent of the area median income will be eligible for assistance. These activities will meet the urgent need national objective.

Environmental Reviews: None

Environmental Assessment: UNDERWAY

Activity Attributes: None



Grantee Activity Number: HAP[DETCOG]_SMID_LMI

Activity Title: HAP - DETCOG

Activity Type:

Rehabilitation/reconstruction of residential structures

Project Number:

0005

Projected Start Date:

09/17/2018

Project Draw Block by HUD:

Not Blocked

Activity Draw Block by HUD:

Not Blocked

Block Drawdown By Grantee:

Not Blocked

National Objective:

Low/Mod: Benefit to low- and moderate-income persons/families

Activity Status:

Under Way

Project Title:

Homeowner Assistance Program

Projected End Date:

07/31/2026

Project Draw Block Date by HUD:

08/18/2026 by Steven Edwards

Activity Draw Block Date by HUD:

Total Budget:

Grant Number Total Budget Most Impacted and Distressed Budget

B-17-DM-48-0001 \$ 15,625,272.00 \$ 0.00 B-18-DP-48-0001 \$ 0.00 \$ 0.00

<u>Total:</u> **\$ 15,625,272.00 \$ 0.00**

Other Funds: \$ 0.00

Total: \$ 15,625,272.00

Benefit Report Type:

Direct (Households)

Ancillary Activities

None

 Projected Beneficiaries
 Total
 Low
 Mod
 Low/Mod%

 # Owner Households
 38
 25
 13
 100.00

 # of Households
 38
 25
 13
 100.00

Projected Accomplishments

of Singlefamily Units

38

of Housing Units

38



of Substantially Rehabilitated Units

Proposed budgets for organizations carrying out Activity:

Responsible Organization Organization Type Proposed Budget

Texas General Land Office State Agency \$15,625,272.00

Location Description:

Activities may take place throughout the Deep East Texas Council of Governments (DETCOG) eligible state designated most impacted and distressed counties. Approved projects are currently located in ZIP code(s) 75930, 75931, 75934, 75936, 75938, 75939, 75942, 75948, 75960, 75968, 75972, 75979, 77351, 77360, 77531, 77616, 77624, 77660, and 77664.

Activity Description:

Provider may perform housing implementation services, at the discretion of the GLO, to assist the GLO in the operation of Housing Assistance Program for eligible counties in the Deep East Texas Council of Government. Households under at or below eighty percent of the area median income will be eligible for assistance. These activities will meet the low to moderate income national objective.

Environmental Assessment:	UNDERWAY

Environmental Reviews: None

Activity Attributes: None



Grantee Activity Number: HAP[DETCOG]_SMID_UN

Activity Title: HAP - DETCOG

Activity Type:

Rehabilitation/reconstruction of residential structures

Project Number:

0005

Projected Start Date:

09/17/2018

Project Draw Block by HUD:

Not Blocked

Activity Draw Block by HUD:

Not Blocked

Block Drawdown By Grantee:

Not Blocked

National Objective:

Urgent Need: A community development need having a particular urgency because existing conditions pose a serious and immediate

threat to the health and welfare of the community

Activity Status:

Under Way

Project Title:

Homeowner Assistance Program

Projected End Date:

07/31/2026

Project Draw Block Date by HUD:

08/18/2026 by Steven Edwards

Activity Draw Block Date by HUD:

Total Budget:

Grant Number Total Budget Most Impacted and Distressed Budget

B-17-DM-48-0001 \$ 1,180,838.20 \$ 0.00 B-18-DP-48-0001 \$ 0.00 \$ 0.00

<u>Total:</u> **\$ 1,180,838.20 \$ 0.00**

Other Funds: \$ 0.00

Total: \$ 1,180,838.20

Benefit Report Type:

Direct (Households)

Ancillary Activities

None

Projected Beneficiaries

Total Low Mod Low/Mod%

Owner Households

16

0.00

of Households 16 0.00

Projected Accomplishments Total

of Singlefamily Units 16



# of Housing Units	16
# of Floyated Structures	1

of Substantially Rehabilitated Units

Proposed budgets for organizations carrying out Activity:

Responsible Organization Organization Type Proposed Budget

Texas General Land Office State Agency \$ 1,180,838.20

Location Description:

Activities may take place throughout the Deep East Texas Council of Governments (DETCOG) eligible state designated most impacted and distressed counties. Approved projects are currently located in ZIP code(s) 75948, 75968, 77624, and 77664.

Activity Description:

Provider may perform housing implementation services, at the discretion of the GLO, to assist the GLO in the operation of Housing Assistance Program for eligible counties in the Deep East Texas Council of Government. Households above eighty percent of the area median income will be eligible for assistance. These activities will meet the urgent need national objective.

Environmental Assessment: UNDERWAY

Environmental Reviews: None

Activity Attributes: None



Grantee Activity Number: HAP[GCRPC]_HMID_LMI

Activity Title: HAP - GCRPC

Activity Type:

Rehabilitation/reconstruction of residential structures

Project Number:

0005

Projected Start Date:

09/12/2018

Project Draw Block by HUD:

Not Blocked

Activity Draw Block by HUD:

Not Blocked

Block Drawdown By Grantee:

Not Blocked

National Objective:

Low/Mod: Benefit to low- and moderate-income persons/families

Activity Status:

Under Way

Project Title:

Homeowner Assistance Program

Projected End Date:

07/31/2026

Project Draw Block Date by HUD:

08/18/2026 by Steven Edwards

Activity Draw Block Date by HUD:

Total Budget:

Grant Number Total Budget Most Impacted and Distressed Budget

B-17-DM-48-0001 \$ 58,586,160.82 \$ 58,586,160.82

B-18-DP-48-0001 \$ 0.00 \$ 0.00

Total: \$58,586,160.82 \$58,586,160.82

Other Funds: \$ 0.00

Total: \$ 58,586,160.82

Benefit Report Type:

Direct (Households)

Ancillary Activities

None

 Projected Beneficiaries
 Total
 Low
 Mod
 Low/Mod%

 # Owner Households
 167
 110
 57
 100.00

 # of Households
 167
 110
 57
 100.00

Projected AccomplishmentsTotal# of Singlefamily Units167# of Housing Units167



of Substantially Rehabilitated Units

Proposed budgets for organizations carrying out Activity:

Responsible Organization Organization Type Proposed Budget

Texas General Land Office State Agency \$58,586,160.82

Location Description:

Activities may take place throughout the Golden Crescent Regional Planning Commission (GCRPC) eligible HUD designated most impacted and distressed counties. Approved projects are currently located in ZIP code(s) 77901, 77904, 77905, 77951, 77968, 77977, 77979, and 77988.

Activity Description:

Provider may perform housing implementation services, at the discretion of the GLO, to assist the GLO in the operation of Housing Assistance Program for eligible counties in the Golden Crescent Regional Planning Commission. Households under at or below eighty percent of the area median income will be eligible for assistance. These activities will meet the low to moderate income national objective.

Environmental Assessment: UNDERWAY

Environmental Reviews: None

Activity Attributes: None



Grantee Activity Number: HAP[GCRPC]_HMID_UN

Activity Title: HAP - GCRPC

Activity Type:

Rehabilitation/reconstruction of residential structures

Project Number:

0005

Projected Start Date:

09/12/2018

Project Draw Block by HUD:

Not Blocked

Activity Draw Block by HUD:

Not Blocked

Block Drawdown By Grantee:

Not Blocked

National Objective:

Urgent Need: A community development need having a particular urgency because existing conditions pose a serious and immediate

threat to the health and welfare of the community

Activity Status:

Under Way

Project Title:

Homeowner Assistance Program

Projected End Date:

07/31/2026

Project Draw Block Date by HUD:

08/18/2026 by Steven Edwards

Activity Draw Block Date by HUD:

Total Budget:

Grant Number Total Budget Most Impacted and Distressed Budget

B-17-DM-48-0001 \$ 19,448,419.09 \$ 19,448,419.09

B-18-DP-48-0001 \$ 0.00 \$ 0.00

<u>Total:</u> **\$ 19,448,419.09 \$ 19,448,419.09**

Other Funds: \$ 0.00

Total: \$ 19,448,419.09

Benefit Report Type:

Direct (Households)

Ancillary Activities

None

Projected Beneficiaries Total Low Mod Low/Mod%

Owner Households 72 0.00 # of Households 72 0.00

Projected Accomplishments Total

of Singlefamily Units 72



# of Housing Units	72
# of Elevated Structures	18

of Substantially Rehabilitated Units

Proposed budgets for organizations carrying out Activity:

Responsible OrganizationOrganization TypeProposed BudgetTexas General Land OfficeState Agency\$ 19,448,419.09

Location Description:

Activities may take place throughout the Golden Crescent Regional Planning Commission (GCRPC) eligible HUD designated most impacted and distressed counties. Approved projects are currently located in ZIP code(s) 77901, 77904, 77905, 77951, 77977, and 77979.

Activity Description:

Provider may perform housing implementation services, at the discretion of the GLO, to assist the GLO in the operation of Housing Assistance Program for eligible counties in the Golden Crescent Regional Planning Commission. Households above eighty percent of the area median income will be eligible for assistance. These activities will meet the urgent need national objective.

Environmental Assessment	: UNDERWAY		
Environmental Reviews:	None		
Activity Attributes:	None		
Activity Supporting Documents:		None	



Grantee Activity Number: HAP[GCRPC]_SMID_LMI

Activity Title: HAP - GCRPC

Activity Type:

Rehabilitation/reconstruction of residential structures

Project Number:

0005

Projected Start Date:

09/12/2018

Project Draw Block by HUD:

Not Blocked

Activity Draw Block by HUD:

Not Blocked

Block Drawdown By Grantee:

Not Blocked

National Objective:

Low/Mod: Benefit to low- and moderate-income persons/families

Activity Status:

Under Way

Project Title:

Homeowner Assistance Program

Projected End Date:

07/31/2026

Project Draw Block Date by HUD:

08/18/2026 by Steven Edwards

Activity Draw Block Date by HUD:

Total Budget:

Grant Number Total Budget Most Impacted and Distressed Budget

B-17-DM-48-0001 \$ 14,070,117.52 \$ 0.00 B-18-DP-48-0001 \$ 0.00 \$ 0.00

<u>Total:</u> **\$ 14,070,117.52 \$ 0.00**

Other Funds: \$ 0.00

Total: \$ 14,070,117.52

Benefit Report Type:

Direct (Households)

Ancillary Activities

None

 Projected Beneficiaries
 Total
 Low
 Mod
 Low/Mod%

 # Owner Households
 42
 28
 14
 100.00

 # of Households
 42
 28
 14
 100.00

Projected Accomplishments

of Singlefamily Units

42

of Housing Units

42



of Elevated Structures 10

of Substantially Rehabilitated Units

Proposed budgets for organizations carrying out Activity:

Responsible Organization Organization Type Proposed Budget

Texas General Land Office State Agency \$14,070,117.52

Location Description:

Activities may take place throughout the Golden Crescent Regional Planning Commission (GCRPC) eligible state designated most impacted and distressed counties. Approved projects are currently located in ZIP code(s) 77954, 77957, 77962, 77963, 77964, 77969, 77971, 77978, 77982, 77983, 77984, 77991, 77995, 78141, and 78164.

Activity Description:

Provider may perform housing implementation services, at the discretion of the GLO, to assist the GLO in the operation of Housing Assistance Program for eligible counties in the Golden Crescent Regional Planning Commission. Households under at or below eighty percent of the area median income will be eligible for assistance. These activities will meet the low to moderate income national objective.

Environmenta	l Assessment:	UNDERWAY

Environmental Reviews: None

Activity Attributes: None

Activity Supporting Documents: None



Grantee Activity Number: HAP[GCRPC]_SMID_UN

Activity Title: HAP - GCRPC

Activity Type:

Rehabilitation/reconstruction of residential structures

Project Number:

0005

Projected Start Date:

09/12/2018

Project Draw Block by HUD:

Not Blocked

Activity Draw Block by HUD:

Not Blocked

Block Drawdown By Grantee:

Not Blocked

National Objective:

Urgent Need: A community development need having a particular urgency because existing conditions pose a serious and immediate

threat to the health and welfare of the community

Activity Status:

Under Way

Project Title:

Homeowner Assistance Program

Projected End Date:

07/31/2026

Project Draw Block Date by HUD:

08/18/2026 by Steven Edwards

Activity Draw Block Date by HUD:

Total Budget:

Total:

Grant Number Total Budget Most Impacted and Distressed Budget

\$ 0.00

B-17-DM-48-0001 \$ 3,300,397.94 \$ 0.00 B-18-DP-48-0001 \$ 0.00 \$ 0.00

\$ 3,300,397.94

Other Funds: \$ 0.00

Total: \$ 3,300,397.94

Benefit Report Type:

Direct (Households)

Ancillary Activities

None

Projected Beneficiaries Total Mod Low/Mod% Low # Renter Households 0.0 # Owner Households 47 0.00 # of Households 47 0.00

Projected Accomplishments Total



47 # of Singlefamily Units # of Multifamily Units # of Housing Units 47 # of Targeted Section 3 Labor Hours # of Section 3 Labor Hours # of Total Labor Hours # of Elevated Structures 12 # of Substantially Rehabilitated Units # ELI Households (0-30% AMI) Activity funds eligible for DREF (Ike Only) #Units with other green **#Units deconstructed** #Sites re-used **#Units exceeding Energy Star** #Units with bus/rail access #Low flow showerheads #Low flow toilets **#Units with solar panels** #Dishwashers replaced #Clothes washers replaced #Refrigerators replaced #Light fixtures (outdoors) replaced #Light Fixtures (indoors) replaced #Replaced hot water heaters #Replaced thermostats

Proposed budgets for organizations carrying out Activity:

Responsible OrganizationOrganization TypeProposed BudgetTexas General Land OfficeState Agency\$ 3,300,397.94

Location Description:

#Efficient AC added/replaced
#High efficiency heating plants
#Additional Attic/Roof Insulation
#Energy Star Replacement Windows

of Properties

Activities may take place throughout the Golden Crescent Regional Planning Commission (GCRPC) eligible state designated most impacted and distressed counties. Approved projects are currently located in ZIP code(s) 77954, 77957, 77971, 77983, 77984, and 77991.

Activity Description:

Provider may perform housing implementation services, at the discretion of the GLO, to assist the GLO in the operation of Housing Assistance Program for eligible counties in the Golden Crescent Regional Planning



Commission. Households above eighty percent of the area median income will be eligible for assistance. These activities will meet the urgent need national objective.

Environmental Assessment: UNDERWAY

Environmental Reviews: None

Activity Attributes: None

Activity Supporting Documents: None



Grantee Activity Number: HAP[HGAC]_HMID_LMI

Activity Title: HAP - HGAC

Activity Type:

Rehabilitation/reconstruction of residential structures

Project Number:

0005

Projected Start Date:

09/16/2018

Project Draw Block by HUD:

Not Blocked

Activity Draw Block by HUD:

Not Blocked

Block Drawdown By Grantee:

Not Blocked

National Objective:

Low/Mod: Benefit to low- and moderate-income persons/families

Activity Status:

Under Way

Project Title:

Homeowner Assistance Program

Projected End Date:

07/31/2026

Project Draw Block Date by HUD:

08/18/2026 by Steven Edwards

Activity Draw Block Date by HUD:

Total Budget:

Grant Number Total Budget Most Impacted and Distressed Budget

B-17-DM-48-0001 \$ 355,343,437.14 \$ 355,343,437.14

B-18-DP-48-0001 \$ 0.00 \$ 0.00

<u>Total:</u> **\$ 355,343,437.14 \$ 355,343,437.14**

Other Funds: \$ 0.00

Total: \$ 355,343,437.14

Benefit Report Type:

Direct (Households)

Ancillary Activities

None

 Projected Beneficiaries
 Total
 Low
 Mod
 Low/Mod%

 # Owner Households
 1698
 1121
 577
 100.00

 # of Households
 1698
 1121
 577
 100.00

Projected Accomplishments Total

of Singlefamily Units 1698
of Housing Units 1698



of Elevated Structures 424

of Substantially Rehabilitated Units

Proposed budgets for organizations carrying out Activity:

Responsible Organization Organization Type Proposed Budget

Texas General Land Office State Agency \$355,343,437.14

Location Description:

Activities may take place throughout the Houston-Galveston Area Council (HGAC) eligible HUD designated most impacted and distressed counties. Approved projects are currently located in ZIP code(s) 77327, 77083, 77301, 77302, 77303, 77304, 77306, 77316, 77318, 77320, 77327, 77328, 77339, 77354, 77355, 77356, 77357, 77362, 77365, 77372, 77378, 77380, 77385, 77386, 77407, 77414, 77417, 77420, 77422, 77423, 77430, 77434, 77435, 77437, 77441, 77443, 77444, 77448, 77450, 77453, 77459, 77461, 77469, 77471, 77477, 77479, 77480, 77482, 77485, 77486, 77488, 77489, 77494, 77498, 77510, 77511, 77514, 77515, 77517, 77518, 77521, 77523, 77530, 77531, 77533, 77534, 77535, 77538, 77539, 77541, 77545, 77546, 77550, 77551, 77554, 77560, 77563, 77564, 77565, 77568, 77573, 77575, 77577, 77578, 77581, 77582, 77583, 77584, 77590, 77591, 77597, 77650, 77661, 77665, and 78934.

Activity Description:

Provider may perform housing implementation services, at the discretion of the GLO, to assist the GLO in the operation of Housing Assistance Program for eligible counties in the Houston-Galveston Area Council. Households under at or below eighty percent of the area median income will be eligible for assistance. These activities will meet the low to moderate income national objective.

objective.	20 Single-101 described to 111000 described with 111000 to 110 to 111000 described income haddened
Environmental Assessment	UNDERWAY
Environmental Reviews:	None
Activity Attributes:	None
Activity Supporting Documents:	None



Grantee Activity Number: HAP[HGAC]_HMID_UN

Activity Title: HAP - HGAC

Activity Type:

Rehabilitation/reconstruction of residential structures

Project Number:

0005

Projected Start Date:

09/16/2018

Project Draw Block by HUD:

Not Blocked

Activity Draw Block by HUD:

Not Blocked

Block Drawdown By Grantee:

Not Blocked

National Objective:

Urgent Need: A community development need having a particular urgency because existing conditions pose a serious and immediate threat to the health and welfare of the community

Activity Status:

Under Way

Project Title:

Homeowner Assistance Program

Projected End Date:

07/31/2026

Project Draw Block Date by HUD:

08/18/2026 by Steven Edwards

Activity Draw Block Date by HUD:

Total Budget:

Grant Number Total Budget Most Impacted and Distressed Budget

B-17-DM-48-0001 \$ 68,132,166.89 \$ 68,132,166.89

B-18-DP-48-0001 \$ 0.00 \$ 0.00

Total: \$68,132,166.89 \$68,132,166.89

Other Funds: \$ 0.00

Total: \$ 68,132,166.89

Benefit Report Type:

Direct (Households)

Ancillary Activities

None

Projected Beneficiaries Total Low Mod Low/Mod%

189

Owner Households 728 0.00 # of Households 728 0.00

Projected Accomplishments Total

of Singlefamily Units 728



of Housing Units 728 182 # of Elevated Structures

of Substantially Rehabilitated Units

Proposed budgets for organizations carrying out Activity:

Responsible Organization Organization Type Proposed Budget Texas General Land Office State Agency \$ 68,132,166.89

Location Description:

Activities may take place throughout the Houston-Galveston Area Council (HGAC) eligible HUD designated most impacted and distressed counties. Approved projects are currently located in ZIP code(s) 77083, 77303, 77318, 77327, 77354, 77357, 77365, 77372, 77381, 77385, 77386, 77407, 77414, 77420, 77422, 77423, 77437, 77448, 77450, 77459, 77471, 77477, 77479, 77482, 77486, 77488, 77489, 77510, 77511, 77514, 77515, 77517, 77518, 77523, 77531, 77533, 77535, 77538, 77539, 77541, 77545, 77546, 77550, 77551, 77563, 77564, 77565, 77566, 77568, 77573, 77575, 77577, 77583, 77584, 77590, 77591, 77597, 77665, and 78934.

Activity Description:

Provider may perform housing implementation services, at the discretion of the GLO, to assist the GLO in the operation of Housing Assistance Program for eligible counties in the Houston-Galveston Area Council. Households above eighty percent of the area median income will be eligible for assistance. These activities will meet the urgent need national objective.

Environmental Assessment	UNDERWAY		
Environmental Reviews:	None		
Activity Attributes:	None		
Activity Supporting Documents:		None	



Grantee Activity Number: HAP[HGAC]_SMID_LMI

Activity Title: HAP - HGAC

Activity Type:

Rehabilitation/reconstruction of residential structures

Project Number:

0005

Projected Start Date:

09/16/2018

Project Draw Block by HUD:

Not Blocked

Activity Draw Block by HUD:

Not Blocked

Block Drawdown By Grantee:

Not Blocked

National Objective:

Low/Mod: Benefit to low- and moderate-income persons/families

Activity Status:

Under Way

Project Title:

Homeowner Assistance Program

Projected End Date:

07/31/2026

Project Draw Block Date by HUD:

08/18/2026 by Steven Edwards

Activity Draw Block Date by HUD:

Total Budget:

Grant Number Total Budget Most Impacted and Distressed Budget

B-17-DM-48-0001 \$ 27,511,875.54 \$ 0.00 B-18-DP-48-0001 \$ 0.00 \$ 0.00

<u>Total:</u> **\$ 27,511,875.54 \$ 0.00**

Other Funds: \$ 0.00

Total: \$ 27,511,875.54

Benefit Report Type:

Direct (Households)

Ancillary Activities

None

 Projected Beneficiaries
 Total
 Low
 Mod
 Low/Mod%

 # Owner Households
 143
 94
 49
 100.00

 # of Households
 143
 94
 49
 100.00

Projected Accomplishments

of Singlefamily Units

of Housing Units

143



of Elevated Structures 36

of Substantially Rehabilitated Units

Proposed budgets for organizations carrying out Activity:

Responsible Organization Organization Type Proposed Budget

Texas General Land Office State Agency \$ 27,511,875.54

Location Description:

Activities may take place throughout the Houston-Galveston Area Council (HGAC) eligible state designated most impacted and distressed counties. Approved projects are currently located in ZIP code(s) 77340, 77358, 77412, 77418, 77419, 77434, 77442, 77445, 77446, 77447, 77456, 77466, 77468, 77474, 77475, 77484, 77485, 78935, 78943, and 78962.

Activity Description:

Provider may perform housing implementation services, at the discretion of the GLO, to assist the GLO in the operation of Housing Assistance Program for eligible counties in the Houston-Galveston Area Council. Households under at or below eighty percent of the area median income will be eligible for assistance. These activities will meet the low to moderate income national objective.

Environmental Assessment:	UNDERWAY
----------------------------------	----------

Environmental Reviews: None

Activity Attributes: None

Activity Supporting Documents: None



Grantee Activity Number: HAP[HGAC]_SMID_UN

Activity Title: HAP - HGAC

Activity Type:

Rehabilitation/reconstruction of residential structures

Project Number:

0005

Projected Start Date:

09/16/2018

Project Draw Block by HUD:

Not Blocked

Activity Draw Block by HUD:

Not Blocked

Block Drawdown By Grantee:

Not Blocked

National Objective:

Urgent Need: A community development need having a particular urgency because existing conditions pose a serious and immediate threat to the health and welfare of the community

Activity Status:

Under Way

Project Title:

Homeowner Assistance Program

Projected End Date:

07/31/2026

Project Draw Block Date by HUD:

08/18/2026 by Steven Edwards

Activity Draw Block Date by HUD:

Total Budget:

Grant Number Total Budget Most Impacted and Distressed Budget

B-17-DM-48-0001 \$ 7,299,366.04 \$ 0.00 B-18-DP-48-0001 \$ 0.00 \$ 0.00

<u>Total:</u> **\$7,299,366.04 \$0.00**

Other Funds: \$ 0.00

Total: \$ 7,299,366.04

Benefit Report Type:

Direct (Households)

Ancillary Activities

None

Projected BeneficiariesTotalLowModLow/Mod%# Owner Households610.00

of Households 61 0.00

Projected Accomplishments Total

of Singlefamily Units 61



# of Housing Units	61
# of Elevated Structures	15

of Substantially Rehabilitated Units

Proposed budgets for organizations carrying out Activity:

Responsible OrganizationOrganization TypeProposed BudgetTexas General Land OfficeState Agency\$ 7,299,366.04

Location Description:

Activities may take place throughout the Houston-Galveston Area Council (HGAC) eligible state designated most impacted and distressed counties. Approved projects are currently located in ZIP code(s) 75862, 77358, 77412, 77434, 77456, 77465, 77468, 77474, 77480, and 78933.

Activity Description:

Provider may perform housing implementation services, at the discretion of the GLO, to assist the GLO in the operation of Housing Assistance Program for eligible counties in the Houston-Galveston Area Council. Households above eighty percent of the area median income will be eligible for assistance. These activities will meet the urgent need national objective.

Environmental Assessment	: UNDERWAY		
Environmental Reviews:	None		
Activity Attributes:	None		
Activity Supporting Documents:		None	



Grantee Activity Number: HAP[SETRPC]_HMID_LMI

Activity Title: HAP - SETRPC

Activity Type:

Rehabilitation/reconstruction of residential structures

Project Number:

0005

Projected Start Date:

09/16/2018

Project Draw Block by HUD:

Not Blocked

Activity Draw Block by HUD:

Not Blocked

Block Drawdown By Grantee:

Not Blocked

National Objective:

Low/Mod: Benefit to low- and moderate-income persons/families

Activity Status:

Under Way

Project Title:

Homeowner Assistance Program

Projected End Date:

07/31/2026

Project Draw Block Date by HUD:

08/18/2026 by Steven Edwards

Activity Draw Block Date by HUD:

Total Budget:

Grant Number Total Budget Most Impacted and Distressed Budget

B-17-DM-48-0001 \$ 206,920,998.14 \$ 206,920,998.14

B-18-DP-48-0001 \$ 0.00 \$ 0.00

<u>Total:</u> \$ 206,920,998.14 \$ 206,920,998.14

Other Funds: \$ 0.00

Total: \$ 206,920,998.14

Benefit Report Type:

Direct (Households)

Ancillary Activities

None

 Projected Beneficiaries
 Total
 Low
 Mod
 Low/Mod%

 # Owner Households
 686
 453
 233
 100.00

 # of Households
 686
 453
 233
 100.00

Projected Accomplishments Total

of Singlefamily Units 686 # of Housing Units 686



of Elevated Structures 172

of Substantially Rehabilitated Units

Proposed budgets for organizations carrying out Activity:

Responsible Organization Organization Type Proposed Budget

Texas General Land Office State Agency \$ 206,920,998.14

Location Description:

Activities may take place throughout the South East Texas Regional Planning Commission (SETRPC) eligible HUD designated most impacted and distressed counties. Approved projects are currently located in ZIP code(s) 77530, 77611, 77619, 77622, 77625, 77626, 77627, 77629, 77630, 77632, 77639, 77640, 77641, 77642, 77643, 77651, 77656, 77657, 77659, 77662, 77665, 77701, 77702, 77703, 77705, 77706, 77707, 77708, and 77713.

Activity Description:

Provider may perform housing implementation services, at the discretion of the GLO, to assist the GLO in the operation of Housing Assistance Program for eligible counties in the South East Texas Regional Planning Commission. Households under at or below eighty percent of the area median income will be eligible for assistance. These activities will meet the low to moderate income national objective.

Environmental Assessment: UNDERWAY

Environmental Reviews: None

Activity Attributes: None

Activity Supporting Documents: None



Grantee Activity Number: HAP[SETRPC]_HMID_UN

Activity Title: HAP - SETRPC

Activity Type:

Rehabilitation/reconstruction of residential structures

Project Number:

0005

Projected Start Date:

09/16/2018

Project Draw Block by HUD:

Not Blocked

Activity Draw Block by HUD:

Not Blocked

Block Drawdown By Grantee:

Not Blocked

National Objective:

Urgent Need: A community development need having a particular urgency because existing conditions pose a serious and immediate threat to the health and welfare of the community

Activity Status:

Under Way

Project Title:

Homeowner Assistance Program

Projected End Date:

07/31/2026

Project Draw Block Date by HUD:

08/18/2026 by Steven Edwards

Activity Draw Block Date by HUD:

Total Budget:

Grant Number Total Budget Most Impacted and Distressed Budget

B-17-DM-48-0001 \$ 61,457,532.18 \$ 61,457,532.18

B-18-DP-48-0001 \$ 0.00 \$ 0.00

<u>Total:</u> **\$61,457,532.18 \$61,457,532.18**

Other Funds: \$ 0.00

Total: \$ 61,457,532.18

Benefit Report Type:

Direct (Households)

Ancillary Activities

None

Projected Beneficiaries

Total Low Mod Low/Mod%

Owner Households

294

0.00

of Households 294 0.00

Projected Accomplishments Total

of Singlefamily Units 294



of Housing Units 294
of Elevated Structures 74

of Substantially Rehabilitated Units

Proposed budgets for organizations carrying out Activity:

Responsible Organization Organization Type Proposed Budget

Texas General Land Office State Agency \$ 61,457,532.18

Location Description:

Activities may take place throughout the South East Texas Regional Planning Commission (SETRPC) eligible HUD designated most impacted and distressed counties. Approved projects are currently located in ZIP code(s) 77540, 77613, 77619, 77622, 77625, 77627, 77630, 77632, 77640, 77642, 77647, 77651, 77657, 77662, 77701, 77703, 77705, 77707, 77708, and 77713.

Activity Description:

Provider may perform housing implementation services, at the discretion of the GLO, to assist the GLO in the operation of Housing Assistance Program for eligible counties in the South East Texas Regional Planning Commission. Households above eighty percent of the area median income will be eligible for assistance. These activities will meet the urgent need national objective.

Environmental Assessment: UNDERWAY

Environmental Reviews: None

Activity Attributes: None

Activity Supporting Documents: None

Project #/

0006 / Local Infrastructure Program



Grantee Activity Number: INF_HMID_LMHI_20-065-092-

C257 FortBendCounty

Activity Title: Acquisition - Housing Incentives

Activity Type:

Housing incentives to encourage resettlement

Project Number:

0006

Projected Start Date:

03/11/2020

Project Draw Block by HUD:

Not Blocked

Activity Draw Block by HUD:

Not Blocked

Block Drawdown By Grantee:

Not Blocked

National Objective:

Low/Mod: Benefit to low- and moderate-income persons/families

Activity Status:

Under Way

Project Title:

Local Infrastructure Program

Projected End Date:

02/28/2026

Project Draw Block Date by HUD:

08/18/2026 by Steven Edwards

Activity Draw Block Date by HUD:

Total Budget:

Grant Number Total Budget Most Impacted and Distressed Budget

B-17-DM-48-0001 \$ 93,916.00 \$ 93,916.00

B-18-DP-48-0001 \$ 0.00 \$ 0.00

<u>Total:</u> **\$ 93,916.00 \$ 93,916.00**

Other Funds: \$ 0.00

Total: \$ 93,916.00

Benefit Report Type:

Direct (Households)

Ancillary Activities

Responsible Organization	Grant Number	Activity Type	Project #	RLF	Activity #	Activity Title	PIA Name	Primary
Texas General Land Office	P-17-TX-48- HIM1	Housing incentives to encourage resettlement	0006					Y

Projected Beneficiaries Total Low Mod Low/Mod%



Renter Households 0.0 # Owner Households 19 19 100.00 # of Households 19 19 100.00 **Projected Accomplishments Total** # of Singlefamily Units 19 # of Multifamily Units # of Housing Units 19

Proposed budgets for organizations carrying out Activity:

Responsible OrganizationOrganization TypeProposed BudgetFort Bend CountyLocal Government\$ 93,916.00

Location Description:

Activities shall take place in Fort Bend County. Zip Codes 77053, 77083, 77099, 77406, 77407, 77417, 77423, 77435, 77441, 77444, 77450, 77451, 77459, 77461, 77464, 77469, 77471, 77476, 77477, 77478, 77479, 77481, 77485, 77487, 77489, 77494, 77498, 77545, 77583 and 77584.

Activity Description:

Fort Bend County will provide an acquisition program for non-residential properties affected by Hurricane Harvey. Assistance will be provided to non-residential property owners who are located in a floodway or reside in a repetitive flood area and who agree to relocate to outside the floodway or a location of reduced flood risk. These activities will meet low to moderate income national objective.

Environmental Assessmen	: EXEMPT		
Environmental Reviews:	None		
Activity Attributes:	None		
Activity Supporting Documents	:	None	



Grantee Activity Number: INF_HMID_LMI_20-065-001-B947_Galveston

Activity Title: Street Improvements

Activity Type:

Construction/reconstruction of streets

Project Number:

0006

Projected Start Date:

11/18/2019

Project Draw Block by HUD:

Not Blocked

Activity Draw Block by HUD:

Not Blocked

Block Drawdown By Grantee:

Not Blocked

National Objective:

Low/Mod: Benefit to low- and moderate-income persons/families

Activity Status:

Completed

Project Title:

Local Infrastructure Program

Projected End Date:

02/29/2024

Project Draw Block Date by HUD:

08/18/2026 by Steven Edwards

Activity Draw Block Date by HUD:

Total Budget:

Grant Number Total Budget Most Impacted and Distressed Budget

B-17-DM-48-0001 \$ 297,815.37 \$ 297,815.37

B-18-DP-48-0001 \$ 0.00 \$ 0.00

Total: **\$ 297,815.37 \$ 297,815.37**

Other Funds: \$ 0.00

Total: \$ 297,815.37

Benefit Report Type:

Area Benefit (Survey)

Ancillary Activities

Responsible Organization	Grant Number	Activity Type	Project #	RLF	Activity #	Activity Title	PIA Name	Primary
City of Plum Grove	P-17-TX-48- HIM1	Construction/rec onstruction of streets	0006		INF_HMID_LMI_20- 065-117- C378_PlumGrove	Street Improvements		
Liverpool, city of	P-17-TX-48- HIM1	Construction/rec onstruction of streets	0006		INF_HMID_LMI_20- 065-043- C129_Liverpool	Street Improvements		
Woodsboro, City of	P-17-TX-48- HIM1	Construction/rec onstruction of streets	0006		INF_HMID_LMI_20- 065-070- C196_Woodsboro	Street Improvements		
Refugio, Town of	P-17-TX-48- HIM1	Construction/rec onstruction	0006		INF_HMID_LMI_20- 065-057-	Street Improvements		



Responsible Organization	Grant Number	Activity Type	Project #	RLF	Activity #	Activity Title	PIA Name	Primary
Refugio, Town of	P-17-TX-48- HIM1	of streets	0006		C169_Refugio_SI	Street Improvements		
East Bernard City Hall	P-17-TX-48- HIM1	Construction/rec onstruction of streets	0006		INF_HMID_LMI_20- 065-022- C079_EastBernard	Street Improvements		
Nome	P-17-TX-48- HIM1	Construction/rec onstruction of streets	0006		INF_HMID_LMI_20- 065-027- C092_Nome	Street Improvements		
TAFT, CITY OF	P-17-TX-48- HIM1	Construction/rec onstruction of streets	0006		INF_HMID_LMI_20- 065-097-C269_Taft	Street Improvements		
Aransas, County Of	P-17-TX-48- HIM1	Construction/rec onstruction of streets	0006		INF_HMID_LMI_20- 065-098- C270_AransasCoun ty_SI	Street Improvements		
Hardin, County of	P-17-TX-48- HIM1	Construction/rec onstruction of streets	0006		INF_HMID_LMI_20- 065-145- C857_HardinCounty _SI	Street Improvements		
Patton Village, City of	P-17-TX-48- HIM1	Construction/rec onstruction of streets	0006		INF_HMID_LMI_20- 065-082- C235_PattonVillage	Street Improvements		
Liberty, County of	P-17-TX-48- HIM1	Construction/rec onstruction of streets	0006		INF_HMID_LMI_20- 065-095- C264_LibertyCounty	Street Improvements		
CITY OF BROOKSIDE VILLAGE	P-17-TX-48- HIM1	Construction/rec onstruction of streets	0006		INF_HMID_LMI_20- 065-037- C118 Brookside	Street Improvements		
Santa Fe	P-17-TX-48- HIM1	Construction/rec onstruction of streets	0006		INF_HMID_LMI_20- 065-026- C093_SantaFe_SI	Street Improvements		
Port Lavaca	P-17-TX-48- HIM1	Construction/rec onstruction of streets	0006		INF_HMID_LMI_20- 065-071- C198_PortLavaca_ SI	Street Improvements		
Vidor	P-17-TX-48- HIM1	Construction/rec onstruction of streets	0006		INF_HMID_LMI_20- 065-120- C407_Vidor_SI	Street Improvements		
Silsbee	P-17-TX-48- HIM1	Construction/rec onstruction of streets	0006		INF_HMID_LMI_20- 065-102- C275_Silsbee_SI	Street Improvements		
Refugio County	P-17-TX-48- HIM1	Construction/rec onstruction of streets	0006		INF_HMID_LMI_20- 065-110- C306_RefugioCount y_SI	Street Improvements		
San Jacinto County	P-17-TX-48- HIM1	Construction/rec onstruction of streets	0006		INF_HMID_LMI_20- 065-093- C261_SanJacintoC ounty	Street Improvements		
Nueces County	P-17-TX-48- HIM1	Construction/rec onstruction of streets	0006		INF_HMID_LMI_20- 065-091- C254_NuecesCount y_SI	Street Improvements		
Tyler County	P-17-TX-48- HIM1	Construction/rec onstruction of streets	0006		INF_HMID_LMI_20- 065-087- C248_TylerCounty_ SI	Street Improvements		
Newton County	P-17-TX-48- HIM1	Construction/rec onstruction of streets	0006		INF_HMID_LMI_20- 065-101- C274_NewtonCount v	Street Improvements		
Fulton	P-17-TX-48- HIM1	Construction/rec onstruction of streets	0006		INF_HMID_LMI_20- 065-054- C164_Fulton_SI	Street Improvements		
Victoria County	P-17-TX-48- HIM1	Construction/rec onstruction of streets	0006		INF_HMID_LMI_20- 065-094- C262_VictoriaCount y_SI	Street Improvements		



Responsible Organization	Grant Number	Activity Type	Project #	RLF	Activity #	Activity Title	PIA Name	Primary
Polk County	P-17-TX-48- HIM1	Construction/rec onstruction of streets	0006		INF_HMID_LMI_20- 065-018- C064_PolkCounty	Street Improvements		
CITY OF WEST ORANGE	P-17-TX-48- HIM1	Construction/rec onstruction of streets	0006		INF_HMID_LMI_20- 065-119- C390_WestOrange_ SI	Street Improvements		
Pinehurst	P-17-TX-48- HIM1	Construction/rec onstruction of streets	0006		INF_HMID_LMI_20- 065-034- C113_Pinehurst_SI	Street Improvements		
Jasper County	P-17-TX-48- HIM1	Construction/rec onstruction of streets	0006		INF_HMID_LMI_20- 065-013- C049_JasperCounty	Street Improvements		
Matagorda County	P-17-TX-48- HIM1	Construction/rec onstruction of streets	0006		INF_HMID_LMI_20- 065-123- C430_MatagordaCo unty_SI	Street Improvements		
China	P-17-TX-48- HIM1	Construction/rec onstruction of streets	0006		INF_HMID_LMI_20- 065-049- C156 China	Street Improvements		
Kountze	P-17-TX-48- HIM1	Construction/rec onstruction of streets	0006		INF_HMID_LMI_20- 065-152- C921_Kountze_SI	Street Improvements		
Bayside	P-17-TX-48- HIM1	Construction/rec onstruction of streets	0006		INF_HMID_LMI_20- 065-068- C194_Bayside	Street Improvements		
Waller County	P-17-TX-48- HIM1	Construction/rec onstruction of streets	0006		INF_HMID_LMI_20- 065-062- C180_WallerCounty	Street Improvements		
Groves	P-17-TX-48- HIM1	Construction/rec onstruction of streets	0006		INF_HMID_LMI_20- 065-039- C120_Groves_SI	Street Improvements		
Texas General Land Office	P-17-TX-48- HIM1	Construction/rec onstruction of streets	0006		INF_HMID_LMI_Gr anteeSupport[H5b]_ SI	Infrastructure Grantee Support for Subrecipient HMID LMI Street Improvement Activities		Y

 Projected Beneficiaries
 Total
 Low
 Mod
 Low/Mod%

 # of Persons
 47630
 17625
 8925
 55.74

Projected Accomplishments

of Linear feet of Public Improvement

4635

Proposed budgets for organizations carrying out Activity:

Responsible OrganizationOrganization TypeProposed BudgetCity of GalvestonLocal Government\$ 297,815.37

Location Description:

Construction shall take place in the City of Galveston at 60th Street, Avenue P 1/2 (Heards), 59th Street, Avenue Q 1/2 and Avenue Q. This project constitutes a city-wide benefit to the persons of City of Galveston.

Activity Description:

The City of Galveston shall repair and reconstruct the driving surface, sub-grade, and road base by milling,



applying asphalt, and striping of several streets with incidental repairs to roadside ditches located city-wide. These activities will meet low to moderate income national objective.

Environmental Assessment: UNDERWAY

Environmental Reviews: None

Activity Attributes: None

Activity Supporting Documents:

Document HP_LMISD_B947_Galveston.pdf



Grantee Activity Number: INF_HMID_LMI_20-065-003-B965_Liberty

Activity Title: Sewer Facilities

Activity Type:

Construction/reconstruction of water/sewer lines or systems

Project Number:

0006

Projected Start Date:

11/22/2019

Project Draw Block by HUD:

Not Blocked

Activity Draw Block by HUD:

Not Blocked

Block Drawdown By Grantee:

Not Blocked

National Objective:

Low/Mod: Benefit to low- and moderate-income persons/families

Activity Status:

Under Way

Project Title:

Local Infrastructure Program

Projected End Date:

02/29/2024

Project Draw Block Date by HUD:

08/18/2026 by Steven Edwards

Activity Draw Block Date by HUD:

Total Budget:

Grant Number Total Budget Most Impacted and Distressed Budget

B-17-DM-48-0001 \$ 420,912.00 \$ 420,912.00

B-18-DP-48-0001 \$ 0.00 \$ 0.00

<u>Total:</u> **\$420,912.00 \$420,912.00**

Other Funds: \$ 0.00

Total: \$ 420,912.00

Benefit Report Type:

Area Benefit (Census)

Ancillary Activities

None

Projected Beneficiaries Total Low Mod Low/Mod%

of Persons 1915 390 805 62.40

Projected AccomplishmentsTotal# of Linear feet of Public Improvement1810

of public facilities 7

LMI%: 62.4



Proposed budgets for organizations carrying out Activity:

Liberty Unknown \$420,912.00

Location Description:

Construction shall take place in the City of Liberty at Site 1 Open Area South of Beaumont Street, Site 2 North Side of MLK Drive (East to West), Site 3 MLK Drive (North to South), Site 4 South Side of MLK Drive, Site 5 Parking Lot of the Tomoe Engineering USA, Inc. and Manhole Cover Replacements (Multiple Locations).

Activity Description:

The City of Liberty shall remove and replace existing sanitary sewer line with new PVC sewer line, replace existing manholes with new pre-cast manholes, and complete associated appurtenances. These activities will meet low to moderate income national objective.

Environmental Assessment:	UNDERWAY		
Environmental Reviews:	None		
Activity Attributes:	None		
Activity Supporting Documents:	1	None	



Grantee Activity Number: INF_HMID_LMI_20-065-004-B995_Sinton

Activity Title: Sewer Facilities

Activity Type:

Construction/reconstruction of water/sewer lines or systems

Project Number:

0006

Projected Start Date:

10/29/2019

Project Draw Block by HUD:

Not Blocked

Activity Draw Block by HUD:

Not Blocked

Block Drawdown By Grantee:

Not Blocked

National Objective:

Low/Mod: Benefit to low- and moderate-income persons/families

Activity Status:

Under Way

Project Title:

Local Infrastructure Program

Projected End Date:

06/30/2025

Project Draw Block Date by HUD:

08/18/2026 by Steven Edwards

Activity Draw Block Date by HUD:

Total Budget:

Grant Number Total Budget Most Impacted and Distressed Budget

B-17-DM-48-0001 \$ 475,853.00 \$ 475,853.00

B-18-DP-48-0001 \$ 0.00 \$ 0.00

<u>Total:</u> **\$ 475,853.00 \$ 475,853.00**

Other Funds: \$ 0.00

Total: \$ 475,853.00

Benefit Report Type:

Area Benefit (Census)

Ancillary Activities

None

Projected Beneficiaries Total Low Mod Low/Mod%

of Persons 2145 1467 68.39

Projected Accomplishments

of Linear feet of Public Improvement

of public facilities

13

LMI%: 68.45



Proposed budgets for organizations carrying out Activity:

Responsible Organization

Organization Type

Proposed Budget

City of Sinton

Local Government

\$ 475,853.00

Location Description:

Construction shall take place in the City of Sinton at Inter. E. Lewis & N. Sunshine to inter. E. Welder & N. Russ, Inter. E. Welder & N. Russ to inter. E. Welder & WWTP Service Road, Inter. E. Welder & WWTP Service Road, then north 925' on WWTP Service Road, From WWTP, south on WWTP Service Road 1,145', Manhole Cover Replacements (multiple locations), and New Manholes.

Activity Description:

The City of Sinton shall rehabilitate approximately four hundred seventy-six (476) linear feet of twelve inch (12") sewer line and two thousand two hundred seventy-two (2,272) linear feet of eighteen inch (18") sewer line, rehabilitate manholes, install new manholes, bore with casing and complete associated appurtenances. These activities will meet low to moderate income national objective.

manholes, bore with casing and comp objective.	lete associated appurtena	ances. These activities will meet lo	w to moderate income national
Environmental Assessment	: UNDERWAY		
Environmental Reviews:	None		
Activity Attributes:	None		
Activity Supporting Documents:	ı	None	



Grantee Activity Number: INF_HMID_LMI_20-065-006-

C004 GalvestonCounty

Activity Title: Flood and Drainage Facilities

Activity Type:

Rehabilitation/reconstruction of a public improvement

Project Number:

0006

Projected Start Date:

12/16/2019

Project Draw Block by HUD:

Not Blocked

Activity Draw Block by HUD:

Not Blocked

Block Drawdown By Grantee:

Not Blocked

National Objective:

Low/Mod: Benefit to low- and moderate-income persons/families

Activity Status:

Completed

Project Title:

Local Infrastructure Program

Projected End Date:

06/30/2024

Project Draw Block Date by HUD:

08/18/2026 by Steven Edwards

Activity Draw Block Date by HUD:

Total Budget:

Grant Number Total Budget Most Impacted and Distressed Budget

B-17-DM-48-0001 \$ 3,293,091.27 \$ 3,293,091.27

B-18-DP-48-0001 \$ 0.00 \$ 0.00

<u>Total:</u> **\$ 3,293,091.27 \$ 3,293,091.27**

Other Funds: \$ 0.00

Total: \$ 3,293,091.27

Benefit Report Type:

Area Benefit (Census)

Ancillary Activities

None

 Projected Beneficiaries
 Total
 Low
 Mod
 Low/Mod%

 # of Persons
 3075
 1815
 250
 67.15

Projected Accomplishments Total

of Elevated Structures

of Linear feet of Public Improvement 2625



67.15

Proposed budgets for organizations carrying out Activity:

Galveston County Local Government \$ 3,293,091.27

Location Description:

Construction shall take place in Galveston County at Jackson Avenue.

Activity Description:

Galveston County shall excavate existing road and drainage system, install reinforced concrete pipe and reinforced concrete boxes with junction box and inlets and outfall structure, repair waterline and sanitary sewer conflicts, replace asphalt surface, base, and geomembrane asphalt, regrade existing ditch, establish turf, restore surface, and complete associated appurtenances. These activities will meet low to moderate income national objective.

Environmental Assessment: UNDERWAY

Environmental Reviews: None

Activity Attributes: None

Activity Supporting Documents: None



Grantee Activity Number: INF_HMID_LMI_20-065-007-

C010 ChambersCounty

Activity Title: Sewer Facilities

Activity Type:

Construction/reconstruction of water/sewer lines or systems

Project Number:

0006

Projected Start Date:

12/16/2019

Project Draw Block by HUD:

Not Blocked

Activity Draw Block by HUD:

Not Blocked

Block Drawdown By Grantee:

Not Blocked

National Objective:

Low/Mod: Benefit to low- and moderate-income persons/families

Activity Status:

Under Way

Project Title:

Local Infrastructure Program

Projected End Date:

04/30/2025

Project Draw Block Date by HUD:

08/18/2026 by Steven Edwards

Activity Draw Block Date by HUD:

Total Budget:

Grant Number Total Budget Most Impacted and Distressed Budget

B-17-DM-48-0001 \$ 2,703,753.00 \$ 2,703,753.00

B-18-DP-48-0001 \$ 0.00 \$ 0.00

<u>Total:</u> **\$ 2,703,753.00 \$ 2,703,753.00**

Other Funds: \$ 0.00

Total: \$ 2,703,753.00

Benefit Report Type:

Area Benefit (Census)

Ancillary Activities

None

Projected BeneficiariesTotalLowModLow/Mod%# of Persons66019018056.06

Projected Accomplishments Total

of public facilities 1

LMI%: 56.06



Proposed budgets for organizations carrying out Activity:

Responsible Organization Organization

Organization Type

Proposed Budget

Chambers County

Unknown

\$ 2,703,753.00

Location Description:

Construction shall take place in Chambers County at the Hankamer Wastewater Treatment Plant.

Activity Description:

Chambers County shall install a modular .03 MGD design consisting of four aeration basins, four digestor basins, two clarifiers, one chlorine contact basin, one elevated headworks facility, and one outfall facility and complete all associated appurtenances. These activities will meet low to moderate income national objective.

Environmental Assessment: UNDERWAY

Environmental Reviews: None

Activity Attributes: None

Activity Supporting Documents: None



Grantee Activity Number: INF_HMID_LMI_20-065-008-C011_lowaColony

Activity Title: Flood and Drainage Facilities

Activity Type:

Rehabilitation/reconstruction of a public improvement

Project Number:

0006

Projected Start Date:

11/04/2019

Project Draw Block by HUD:

Not Blocked

Activity Draw Block by HUD:

Not Blocked

Block Drawdown By Grantee:

Not Blocked

National Objective:

Low/Mod: Benefit to low- and moderate-income persons/families

Activity Status:

Under Way

Project Title:

Local Infrastructure Program

Projected End Date:

07/31/2024

Project Draw Block Date by HUD:

08/18/2026 by Steven Edwards

Activity Draw Block Date by HUD:

Total Budget:

Grant Number Total Budget Most Impacted and Distressed Budget

B-17-DM-48-0001 \$ 133,645.00 \$ 133,645.00

B-18-DP-48-0001 \$ 0.00 \$ 0.00

<u>Total:</u> **\$ 133,645.00 \$ 133,645.00**

Other Funds: \$ 0.00

Total: \$ 133,645.00

Benefit Report Type:

Area Benefit (Survey)

Ancillary Activities

None

Projected Beneficiaries Total Low Mod Low/Mod%

of Persons 194 127 65.46

Projected Accomplishments Total

of Elevated Structures

of Linear feet of Public Improvement 220



Proposed budgets for organizations carrying out Activity:

Responsible Organization

Organization Type

Proposed Budget

City of Iowa Colony

Local Government

\$ 133,645.00

Location Description:

Construction shall take place at the City of Iowa Colony at Ames Boulevard Crossing of Hayes Creek

Activity Description:

The City of Iowa Colony shall replace storm sewer culverts, regrade roadside ditches, install outfall ditches with associated pavement repair, and complete associated appurtenances. These activities will meet low to moderate income national objective.

Environmental Assessment: UNDERWAY

Environmental Reviews: None

Activity Attributes: None

Activity Supporting Documents:

Document HP_SUR_C011_lowaCounty.pdf



Grantee Activity Number: INF_HMID_LMI_20-065-009-

C022 Cleveland F&D

Activity Title: Flood and Drainage Facilities

Activity Type:

Rehabilitation/reconstruction of a public improvement

Project Number:

0006

Projected Start Date:

11/06/2019

Project Draw Block by HUD:

Not Blocked

Activity Draw Block by HUD:

Not Blocked

Block Drawdown By Grantee:

Not Blocked

National Objective:

Low/Mod: Benefit to low- and moderate-income persons/families

Activity Status:

Under Way

Project Title:

Local Infrastructure Program

Projected End Date:

02/29/2024

Project Draw Block Date by HUD:

08/18/2026 by Steven Edwards

Activity Draw Block Date by HUD:

Total Budget:

Grant Number Total Budget Most Impacted and Distressed Budget

B-17-DM-48-0001 \$ 139,086.00 \$ 139,086.00

B-18-DP-48-0001 \$ 0.00 \$ 0.00

<u>Total:</u> **\$ 139,086.00 \$ 139,086.00**

Other Funds: \$ 0.00

Total: \$ 139,086.00

Benefit Report Type:

Area Benefit (Survey)

Ancillary Activities

None

Projected Beneficiaries Total Low Mod Low/Mod%

of Persons 7130 3195 1875 71.11

Projected Accomplishments Total

of Elevated Structures

of Linear feet of Public Improvement 55



Proposed budgets for organizations carrying out Activity:

Responsible Organization

Organization Type

Proposed Budget

Cleveland

Unknown

\$ 139,086.00

Location Description:

Construction shall take place in the City of Cleveland at East Houston Street. This project constitutes a city-wide benefit to the persons of City of Cleveland.

Activity Description:

The City of Cleveland shall replace undersized culverts, reset the elevation, and complete associated appurtenances. These activities will meet low to moderate income national objective.

Environmental Assessment: UNDERWAY

Environmental Reviews: None

Activity Attributes: None

Activity Supporting Documents:

Document HP_LMISD_C022_Cleveland.pdf



Grantee Activity Number: INF_HMID_LMI_20-065-009-

C022 Cleveland SF

Activity Title: Sewer Facilities

Activity Type:

Construction/reconstruction of water/sewer lines or systems

Project Number:

0006

Projected Start Date:

11/06/2019

Project Draw Block by HUD:

Not Blocked

Activity Draw Block by HUD:

Not Blocked

Block Drawdown By Grantee:

Not Blocked

National Objective:

Low/Mod: Benefit to low- and moderate-income persons/families

Activity Status:

Under Way

Project Title:

Local Infrastructure Program

Projected End Date:

02/29/2024

Project Draw Block Date by HUD:

08/18/2026 by Steven Edwards

Activity Draw Block Date by HUD:

Total Budget:

Grant Number Total Budget Most Impacted and Distressed Budget

B-17-DM-48-0001 \$ 184,075.00 \$ 184,075.00

B-18-DP-48-0001 \$ 0.00 \$ 0.00

<u>Total:</u> **\$ 184,075.00 \$ 184,075.00**

Other Funds: \$ 0.00

Total: \$ 184,075.00

Benefit Report Type:

Area Benefit (Survey)

Ancillary Activities

None

Projected Beneficiaries Total Low Mod Low/Mod%

of Persons 7130 3195 1875 71.11

Projected Accomplishments Total

of public facilities



Responsible Organization

Organization Type

Proposed Budget

Cleveland Unknown \$184,075.00

Location Description:

Construction shall take place in the City of Cleveland at Water Plant #3. This project constitutes a city-wide benefit to the persons of City of Cleveland.

Activity Description:

The City of Cleveland shall install a new backup generator at a higher elevation and complete all associated appurtenances. These activities will meet low to moderate income national objective.

Environmental Assessment: UNDERWAY

Environmental Reviews: None

Activity Attributes: None

Activity Supporting Documents:

Document HP_LMISD_C022_Cleveland.pdf



Grantee Activity Number: INF_HMID_LMI_20-065-010-C027_Conroe

Activity Title: Sewer Facilities

Activity Type:

Construction/reconstruction of water/sewer lines or systems

Project Number:

0006

Projected Start Date:

12/09/2019

Project Draw Block by HUD:

Not Blocked

Activity Draw Block by HUD:

Not Blocked

Block Drawdown By Grantee:

Not Blocked

National Objective:

Low/Mod: Benefit to low- and moderate-income persons/families

Activity Status:

Completed

Project Title:

Local Infrastructure Program

Projected End Date:

02/29/2024

Project Draw Block Date by HUD:

08/18/2026 by Steven Edwards

Activity Draw Block Date by HUD:

Total Budget:

Grant Number Total Budget Most Impacted and Distressed Budget

B-17-DM-48-0001 \$ 321,986.11 \$ 321,986.11

B-18-DP-48-0001 \$ 0.00 \$ 0.00

<u>Total:</u> **\$ 321,986.11 \$ 321,986.11**

Other Funds: \$ 0.00

Total: \$ 321,986.11

Benefit Report Type:

Area Benefit (Census)

Ancillary Activities

None

Projected Beneficiaries Total Low Mod Low/Mod%

of Persons 1925 1205 195 72.73

Projected Accomplishments

of Linear feet of Public Improvement

of public facilities

21

LMI%: 72.73



Responsible Organization Type Proposed Budget

Conroe Unknown \$ 321,986.11

Location Description:

Construction shall take place in the City of Conroe at Cable Street, McCall Avenue, Lewis Street, Alley between Lewis St. and Austin St., Dallas St., Waco and Manhole Rehabilitation.

Activity Description:

The City of Conroe shall reconstruct the sanitary sewer lines, rehabilitate manholes, provide 21 service reconnections, and complete all associated appurtenances. These activities will meet low to moderate income national objective.

Environmental Assessment: COMPLETED

Environmental Reviews: None

Activity Attributes: None

Activity Supporting Documents: None



Grantee Activity Number: INF_HMID_LMI_20-065-013-

C049_JasperCounty

Activity Title: Street Improvements

Activity Type:

Construction/reconstruction of streets

Project Number:

0006

Projected Start Date:

11/05/2019

Project Draw Block by HUD:

Not Blocked

Activity Draw Block by HUD:

Not Blocked

Block Drawdown By Grantee:

Not Blocked

National Objective:

Low/Mod: Benefit to low- and moderate-income persons/families

Activity Status:

Under Way

Project Title:

Local Infrastructure Program

Projected End Date:

02/29/2024

Project Draw Block Date by HUD:

08/18/2026 by Steven Edwards

Activity Draw Block Date by HUD:

Total Budget:

Grant Number Total Budget Most Impacted and Distressed Budget

B-17-DM-48-0001 \$ 868,495.90 \$ 868,495.90

B-18-DP-48-0001 \$ 0.00 \$ 0.00

<u>Total:</u> \$868,495.90 \$868,495.90

Other Funds: \$ 0.00

Total: \$ 868,495.90

Benefit Report Type:

Area Benefit (Survey)

Ancillary Activities

Responsible Organization	Grant Number	Activity Type	Project #	RLF	Activity #	Activity Title	PIA Name	Primary
City of Plum Grove	P-17-TX-48- HIM1	Construction/rec onstruction of streets	0006		INF_HMID_LMI_20- 065-117- C378_PlumGrove	Street Improvements		
Liverpool, city of	P-17-TX-48- HIM1	Construction/rec onstruction of streets	0006		INF_HMID_LMI_20- 065-043- C129_Liverpool	Street Improvements		
Woodsboro, City of	P-17-TX-48- HIM1	Construction/rec onstruction of streets	0006		INF_HMID_LMI_20- 065-070- C196_Woodsboro	Street Improvements		
Refugio, Town of	P-17-TX-48-	Construction/r	0006		INF_HMID_LMI_20	Street		



Responsible Organization	Grant Number	Activity Type	Project #	RLF	Activity #	Activity Title	PIA Name	Primary
Refugio, Town of	HIM1	econstruction of streets	0006		-065-057- C169_Refugio_SI	Improvements		
East Bernard City Hall	P-17-TX-48- HIM1	Construction/rec onstruction of streets	0006		INF_HMID_LMI_20- 065-022- C079_EastBernard	Street Improvements		
Nome	P-17-TX-48- HIM1	Construction/rec onstruction of streets	0006		INF_HMID_LMI_20- 065-027- C092_Nome	Street Improvements		
TAFT, CITY OF	P-17-TX-48- HIM1	Construction/rec onstruction of streets	0006		INF_HMID_LMI_20- 065-097-C269_Taft	Street Improvements		
Aransas, County Of	P-17-TX-48- HIM1	Construction/rec onstruction of streets	0006		INF_HMID_LMI_20- 065-098- C270_AransasCoun ty_SI	Street Improvements		
Hardin, County of	P-17-TX-48- HIM1	Construction/rec onstruction of streets	0006		INF_HMID_LMI_20- 065-145- C857_HardinCounty _SI	Street Improvements		
Patton Village, City of	P-17-TX-48- HIM1	Construction/rec onstruction of streets	0006		INF_HMID_LMI_20- 065-082- C235_PattonVillage	Street Improvements		
City of Galveston	P-17-TX-48- HIM1	Construction/rec onstruction of streets	0006		INF_HMID_LMI_20- 065-001- B947_Galveston	Street Improvements		
Liberty, County of	P-17-TX-48- HIM1	Construction/rec onstruction of streets	0006		INF_HMID_LMI_20- 065-095- C264_LibertyCounty	Street Improvements		
CITY OF BROOKSIDE VILLAGE	P-17-TX-48- HIM1	Construction/rec onstruction of streets	0006		INF_HMID_LMI_20- 065-037- C118_Brookside	Street Improvements		
Santa Fe	P-17-TX-48- HIM1	Construction/rec onstruction of streets	0006		INF_HMID_LMI_20- 065-026- C093_SantaFe_SI	Street Improvements		
Port Lavaca	P-17-TX-48- HIM1	Construction/rec onstruction of streets	0006		INF_HMID_LMI_20- 065-071- C198_PortLavaca_ SI	Street Improvements		
Vidor	P-17-TX-48- HIM1	Construction/rec onstruction of streets	0006		INF_HMID_LMI_20- 065-120- C407_Vidor_SI	Street Improvements		
Silsbee	P-17-TX-48- HIM1	Construction/rec onstruction of streets	0006		INF_HMID_LMI_20- 065-102- C275_Silsbee_SI	Street Improvements		
Refugio County	P-17-TX-48- HIM1	Construction/rec onstruction of streets	0006		INF_HMID_LMI_20- 065-110- C306_RefugioCount y_SI	Street Improvements		
San Jacinto County	P-17-TX-48- HIM1	Construction/rec onstruction of streets	0006		INF_HMID_LMI_20- 065-093- C261_SanJacintoC ounty	Street Improvements		
Nueces County	P-17-TX-48- HIM1	Construction/rec onstruction of streets	0006		INF_HMID_LMI_20- 065-091- C254_NuecesCount v SI	Street Improvements		
Tyler County	P-17-TX-48- HIM1	Construction/rec onstruction of streets	0006		y_SI INF_HMID_LMI_20- 065-087- C248_TylerCounty_ SI	Street Improvements		
Newton County	P-17-TX-48- HIM1	Construction/rec onstruction of streets	0006		INF_HMID_LMI_20- 065-101- C274_NewtonCount y	Street Improvements		
Fulton	P-17-TX-48- HIM1	Construction/rec onstruction of streets	0006		INF_HMID_LMI_20- 065-054- C164_Fulton_SI	Street Improvements		
Victoria County	P-17-TX-48- HIM1	Construction/rec onstruction	0006		INF_HMID_LMI_20- 065-094-	Street Improvements		



Responsible Organization	Grant Number	Activity Type	Project #	RLF	Activity #	Activity Title	PIA Name	Primary
Victoria County	P-17-TX-48- HIM1	of streets	0006		C262_VictoriaCount y_SI	Street Improvements		
Polk County	P-17-TX-48- HIM1	Construction/rec onstruction of streets	0006		INF_HMID_LMI_20- 065-018- C064_PolkCounty	Street Improvements		
CITY OF WEST ORANGE	P-17-TX-48- HIM1	Construction/rec onstruction of streets	0006		INF_HMID_LMI_20- 065-119- C390_WestOrange_ SI	Street Improvements		
Pinehurst	P-17-TX-48- HIM1	Construction/rec onstruction of streets	0006		INF_HMID_LMI_20- 065-034- C113_Pinehurst_SI	Street Improvements		
Matagorda County	P-17-TX-48- HIM1	Construction/rec onstruction of streets	0006		INF_HMID_LMI_20- 065-123- C430_MatagordaCo unty_SI	Street Improvements		
China	P-17-TX-48- HIM1	Construction/rec onstruction of streets	0006		INF_HMID_LMI_20- 065-049- C156_China	Street Improvements		
Kountze	P-17-TX-48- HIM1	Construction/rec onstruction of streets	0006		INF_HMID_LMI_20- 065-152- C921_Kountze_SI	Street Improvements		
Bayside	P-17-TX-48- HIM1	Construction/rec onstruction of streets	0006		INF_HMID_LMI_20- 065-068- C194_Bayside	Street Improvements		
Waller County	P-17-TX-48- HIM1	Construction/rec onstruction of streets	0006		INF_HMID_LMI_20- 065-062- C180_WallerCounty	Street Improvements		
Groves	P-17-TX-48- HIM1	Construction/rec onstruction of streets	0006		INF_HMID_LMI_20- 065-039- C120_Groves_SI	Street Improvements		
Texas General Land Office	P-17-TX-48- HIM1	Construction/rec onstruction of streets	0006			Infrastructure Grantee Support for Subrecipient HMID LMI Street Improvement Activities		Y
Projected Peneficies					Total	Law	Mod	I avv/Mad

Projected BeneficiariesTotalLowModLow/Mod%# of Persons27415656.93

Projected Accomplishments

of Linear feet of Public Improvement

2100

Proposed budgets for organizations carrying out Activity:

Responsible OrganizationOrganization TypeProposed BudgetJasper CountyLocal Government\$ 868,495.90

Location Description:

Construction shall take place in Jasper County at CR 425 Bridge, CR 443 Bridge and CR 715 Road.

Activity Description:

Jasper County shall repair and reconstruct the driving surface, sub-grade, and road base by milling, applying asphalt, and striping; replace a culvert for one street; replace three bridges to include repairs to roadside ditches; and complete all associated appurtenances. These activities will meet low to moderate income national objective.



Environmental Assessment: UNDERWAY

Environmental Reviews: None

Activity Attributes: None

Activity Supporting Documents:

Document HP_SUR_C049_JasperCountyLMI.pdf



Grantee Activity Number: INF_HMID_LMI_20-065-014-C053_Shepherd

Activity Title: Sewer Facilities

Activity Type:

Construction/reconstruction of water/sewer lines or systems

Project Number:

0006

Projected Start Date:

11/18/2019

Project Draw Block by HUD:

Not Blocked

Activity Draw Block by HUD:

Not Blocked

Block Drawdown By Grantee:

Not Blocked

National Objective:

Low/Mod: Benefit to low- and moderate-income persons/families

Activity Status:

Under Way

Project Title:

Local Infrastructure Program

Projected End Date:

02/29/2024

Project Draw Block Date by HUD:

08/18/2026 by Steven Edwards

Activity Draw Block Date by HUD:

Total Budget:

Grant Number Total Budget Most Impacted and Distressed Budget

B-17-DM-48-0001 \$ 110,893.00 \$ 110,893.00

B-18-DP-48-0001 \$ 0.00 \$ 0.00

<u>Total:</u> **\$ 110,893.00 \$ 110,893.00**

Other Funds: \$ 0.00

Total: \$ 110,893.00

Benefit Report Type:

Area Benefit (Survey)

Ancillary Activities

None

Projected Beneficiaries Total Low Mod Low/Mod%

Total

of Persons 2805 1305 530 65.42

Projected Accomplishments

of public facilities 1



Responsible Organization

Organization Type

Proposed Budget

Shepherd

Unknown \$ 110,893.00

Location Description:

Construction shall take place in the City of Shepherd at City Wastewater Treatment Plant. This project constitutes a city-wide benefit to the persons of City of Shepherd.

Activity Description:

The City of Shepherd shall remove sediment from the main treatment plant unit at the wastewater treatment plant and complete associated appurtenances. These activities will meet low to moderate income national objective.

Environmental Assessment: UNDERWAY

Environmental Reviews: None

Activity Attributes: None

Activity Supporting Documents:

Document HP_LMISD_C053_ShepherdLMI.pdf



Grantee Activity Number: INF_HMID_LMI_20-065-017-C058_Anahuac

Activity Title: Sewer Facilities

Activity Type:

Construction/reconstruction of water/sewer lines or systems

Project Number:

0006

Projected Start Date:

11/14/2019

Project Draw Block by HUD:

Not Blocked

Activity Draw Block by HUD:

Not Blocked

Block Drawdown By Grantee:

Not Blocked

National Objective:

Low/Mod: Benefit to low- and moderate-income persons/families

Activity Status:

Completed

Project Title:

Local Infrastructure Program

Projected End Date:

09/30/2023

Project Draw Block Date by HUD:

08/18/2026 by Steven Edwards

Activity Draw Block Date by HUD:

Total Budget:

Grant Number Total Budget Most Impacted and Distressed Budget

B-17-DM-48-0001 \$ 190,008.00 \$ 190,008.00

B-18-DP-48-0001 \$ 0.00 \$ 0.00

<u>Total:</u> **\$ 190,008.00 \$ 190,008.00**

Other Funds: \$ 0.00

Total: \$ 190,008.00

Benefit Report Type:

Area Benefit (Survey)

Ancillary Activities

None

Projected Beneficiaries Total Low Mod Low/Mod%

6

of Persons 394 138 86 56.85

Projected Accomplishments

of Linear feet of Public Improvement

1647

of public facilities



None

Responsible OrganizationOrganization TypeProposed BudgetAnahuacUnknown\$ 190,008.00

Location Description:

Construction shall take place in the City of Anahuac at Sullivan Street, North Texas Avenue and Manhole Replacements.

Activity Description:

Environmental Reviews:

The City of Anahuac shall rehabilitate sanitary sewer line with joint-less high-density polyethylene lines, replace or construct manholes, and complete all associated appurtenances. These activities will meet low to moderate income national objective.

Environmental Assessment: COMPLETED

Activity Attributes: None

Activity Supporting Documents: None



Grantee Activity Number: INF_HMID_LMI_20-065-018-C064_PolkCounty

Activity Title: Street Improvements

Activity Type:

Construction/reconstruction of streets

Project Number:

0006

Projected Start Date:

11/07/2019

Project Draw Block by HUD:

Not Blocked

Activity Draw Block by HUD:

Not Blocked

Block Drawdown By Grantee:

Not Blocked

National Objective:

Low/Mod: Benefit to low- and moderate-income persons/families

Activity Status:

Under Way

Project Title:

Local Infrastructure Program

Projected End Date:

05/31/2024

Project Draw Block Date by HUD:

08/18/2026 by Steven Edwards

Activity Draw Block Date by HUD:

Total Budget:

Grant Number Total Budget Most Impacted and Distressed Budget

B-17-DM-48-0001 \$ 995,816.00 \$ 995,816.00

B-18-DP-48-0001 \$ 0.00 \$ 0.00

<u>Total:</u> **\$ 995,816.00 \$ 995,816.00**

Other Funds: \$ 0.00

Total: \$ 995,816.00

Benefit Report Type:

Area Benefit (Survey)

Ancillary Activities

Responsible Organization	Grant Number	Activity Type	Project #	RLF	Activity #	Activity Title	PIA Name	Primary
City of Plum Grove	P-17-TX-48- HIM1	Construction/rec onstruction of streets	0006		INF_HMID_LMI_20- 065-117- C378_PlumGrove	Street Improvements		
Liverpool, city of	P-17-TX-48- HIM1	Construction/rec onstruction of streets	0006		INF_HMID_LMI_20- 065-043- C129_Liverpool	Street Improvements		
Woodsboro, City of	P-17-TX-48- HIM1	Construction/rec onstruction of streets	0006		INF_HMID_LMI_20- 065-070- C196_Woodsboro	Street Improvements		
Refugio, Town of	P-17-TX-48- HIM1	Construction/rec onstruction	0006		INF_HMID_LMI_20- 065-057-	Street Improvements		



Responsible Organization	Grant Number	Activity Type	Project #	RLF	Activity #	Activity Title	PIA Name	Primary
Refugio, Town of	P-17-TX-48- HIM1	of streets	0006		C169_Refugio_SI	Street Improvements		
East Bernard City Hall	P-17-TX-48- HIM1	Construction/rec onstruction of streets	0006		INF_HMID_LMI_20- 065-022- C079_EastBernard	Street Improvements		
Nome	P-17-TX-48- HIM1	Construction/rec onstruction of streets	0006		INF_HMID_LMI_20- 065-027- C092_Nome	Street Improvements		
TAFT, CITY OF	P-17-TX-48- HIM1	Construction/rec onstruction of streets	0006		INF_HMID_LMI_20- 065-097-C269_Taft	Street Improvements		
Aransas, County Of	P-17-TX-48- HIM1	Construction/rec onstruction of streets	0006		INF_HMID_LMI_20- 065-098- C270_AransasCoun ty_SI	Street Improvements		
Hardin, County of	P-17-TX-48- HIM1	Construction/rec onstruction of streets	0006		INF_HMID_LMI_20- 065-145- C857_HardinCounty SI	Street Improvements		
Patton Village, City of	P-17-TX-48- HIM1	Construction/rec onstruction of streets	0006		INF_HMID_LMI_20- 065-082- C235_PattonVillage	Street Improvements		
City of Galveston	P-17-TX-48- HIM1	Construction/rec onstruction of streets	0006		INF_HMID_LMI_20- 065-001- B947_Galveston	Street Improvements		
Liberty, County of	P-17-TX-48- HIM1	Construction/rec onstruction of streets	0006		INF_HMID_LMI_20- 065-095- C264_LibertyCounty	Street Improvements		
CITY OF BROOKSIDE VILLAGE	P-17-TX-48- HIM1	Construction/rec onstruction of streets	0006		INF_HMID_LMI_20- 065-037- C118_Brookside	Street Improvements		
Santa Fe	P-17-TX-48- HIM1	Construction/rec onstruction of streets	0006		INF_HMID_LMI_20- 065-026- C093_SantaFe_SI	Street Improvements		
Port Lavaca	P-17-TX-48- HIM1	Construction/rec onstruction of streets	0006		INF_HMID_LMI_20- 065-071- C198_PortLavaca_ SI	Street Improvements		
Vidor	P-17-TX-48- HIM1	Construction/rec onstruction of streets	0006		INF_HMID_LMI_20- 065-120- C407_Vidor_SI	Street Improvements		
Silsbee	P-17-TX-48- HIM1	Construction/rec onstruction of streets	0006		INF_HMID_LMI_20- 065-102- C275_Silsbee_SI	Street Improvements		
Refugio County	P-17-TX-48- HIM1	Construction/rec onstruction of streets	0006		INF_HMID_LMI_20- 065-110- C306_RefugioCount y_SI	Street Improvements		
San Jacinto County	P-17-TX-48- HIM1	Construction/rec onstruction of streets	0006		INF_HMID_LMI_20- 065-093- C261_SanJacintoC ounty	Street Improvements		
Nueces County	P-17-TX-48- HIM1	Construction/rec onstruction of streets	0006		INF_HMID_LMI_20- 065-091- C254_NuecesCount y_SI	Street Improvements		
Tyler County	P-17-TX-48- HIM1	Construction/rec onstruction of streets	0006		INF_HMID_LMI_20- 065-087- C248_TylerCounty_ SI	Street Improvements		
Newton County	P-17-TX-48- HIM1	Construction/rec onstruction of streets	0006		INF_HMID_LMI_20- 065-101- C274_NewtonCount y	Street Improvements		
Fulton	P-17-TX-48- HIM1	Construction/rec onstruction of streets	0006		y INF_HMID_LMI_20- 065-054- C164_Fulton_SI	Street Improvements		
Victoria County	P-17-TX-48- HIM1	Construction/rec onstruction	0006		INF_HMID_LMI_20- 065-094-	Street Improvements		



Responsible Organization	Grant Number	Activity Type	Project #	RLF	Activity #	Activity Title	PIA Name	Primary
Victoria County	P-17-TX-48- HIM1	of streets	0006		C262_VictoriaCount y_SI	Street Improvements		
CITY OF WEST ORANGE	P-17-TX-48- HIM1	Construction/rec onstruction of streets	0006		INF_HMID_LMI_20- 065-119- C390_WestOrange_ SI	Street Improvements		
Pinehurst	P-17-TX-48- HIM1	Construction/rec onstruction of streets	0006		INF_HMID_LMI_20- 065-034- C113_Pinehurst_SI	Street Improvements		
Jasper County	P-17-TX-48- HIM1	Construction/rec onstruction of streets	0006		INF_HMID_LMI_20- 065-013- C049_JasperCounty	Street Improvements		
Matagorda County	P-17-TX-48- HIM1	Construction/rec onstruction of streets	0006		INF_HMID_LMI_20- 065-123- C430_MatagordaCo unty SI	Street Improvements		
China	P-17-TX-48- HIM1	Construction/rec onstruction of streets	0006		INF_HMID_LMI_20- 065-049- C156_China	Street Improvements		
Kountze	P-17-TX-48- HIM1	Construction/rec onstruction of streets	0006		INF_HMID_LMI_20- 065-152- C921_Kountze_SI	Street Improvements		
Bayside	P-17-TX-48- HIM1	Construction/rec onstruction of streets	0006		INF_HMID_LMI_20- 065-068- C194_Bayside	Street Improvements		
Waller County	P-17-TX-48- HIM1	Construction/rec onstruction of streets	0006		INF_HMID_LMI_20- 065-062- C180_WallerCounty	Street Improvements		
Groves	P-17-TX-48- HIM1	Construction/rec onstruction of streets	0006		INF_HMID_LMI_20- 065-039- C120_Groves_SI	Street Improvements		
Texas General Land Office	P-17-TX-48- HIM1	Construction/rec onstruction of streets	0006			Infrastructure Grantee Support for Subrecipient HMID LMI Street Improvement Activities		Y

Projected BeneficiariesTotalLowModLow/Mod%# of Persons685377.94

Projected Accomplishments

of Linear feet of Public Improvement

3790

Proposed budgets for organizations carrying out Activity:

Responsible OrganizationOrganization TypeProposed BudgetPolk CountyUnknown\$ 995,816.00

Location Description:

Construction shall take place in Polk County at River Road and Taylor Lake Road.

Activity Description:

Polk County shall repair and reconstruct the driving surface, sub-grade, and road base by milling, applying asphalt, and striping of several streets with incidental repairs to roadside ditches located city-wide and complete all associated appurtenances. These activities will meet low to moderate income national objective.



Environmental Assessment: UNDERWAY

Environmental Reviews: None

Activity Attributes: None

Activity Supporting Documents:

Document HP_SUR_C064_PolkCounty.pdf



Grantee Activity Number: INF_HMID_LMI_20-065-022-C079_EastBernard

Activity Title: Street Improvements

Activity Type:

Construction/reconstruction of streets

Project Number:

0006

Projected Start Date:

11/14/2019

Project Draw Block by HUD:

Not Blocked

Activity Draw Block by HUD:

Not Blocked

Block Drawdown By Grantee:

Not Blocked

National Objective:

Low/Mod: Benefit to low- and moderate-income persons/families

Activity Status:

Under Way

Project Title:

Local Infrastructure Program

Projected End Date:

02/29/2024

Project Draw Block Date by HUD:

08/18/2026 by Steven Edwards

Activity Draw Block Date by HUD:

Total Budget:

Grant Number Total Budget Most Impacted and Distressed Budget

B-17-DM-48-0001 \$ 158,358.00 \$ 158,358.00

B-18-DP-48-0001 \$ 0.00 \$ 0.00

<u>Total:</u> **\$ 158,358.00 \$ 158,358.00**

Other Funds: \$ 0.00

Total: \$ 158,358.00

Benefit Report Type:

Area Benefit (Survey)

Ancillary Activities

Responsible Organization	Grant Number	Activity Type	Project #	RLF	Activity #	Activity Title	PIA Name	Primary
City of Plum Grove	P-17-TX-48- HIM1	Construction/rec onstruction of streets	0006		INF_HMID_LMI_20- 065-117- C378_PlumGrove	Street Improvements		
Liverpool, city of	P-17-TX-48- HIM1	Construction/rec onstruction of streets	0006		INF_HMID_LMI_20- 065-043- C129_Liverpool	Street Improvements		
Woodsboro, City of	P-17-TX-48- HIM1	Construction/rec onstruction of streets	0006		INF_HMID_LMI_20- 065-070- C196_Woodsboro	Street Improvements		
Refugio, Town of	P-17-TX-48- HIM1	Construction/rec onstruction	0006		INF_HMID_LMI_20- 065-057-	Street Improvements		



Responsible Organization	Grant Number	Activity Type	Project #	RLF	Activity #	Activity Title	PIA Name	Primary
Refugio, Town of	P-17-TX-48- HIM1	of streets	0006		C169_Refugio_SI	Street Improvements		
Nome	P-17-TX-48- HIM1	Construction/rec onstruction of streets	0006		INF_HMID_LMI_20- 065-027- C092_Nome	Street Improvements		
TAFT, CITY OF	P-17-TX-48- HIM1	Construction/rec onstruction of streets	0006		INF_HMID_LMI_20- 065-097-C269_Taft	Street Improvements		
Aransas, County Of	P-17-TX-48- HIM1	Construction/rec onstruction of streets	0006		INF_HMID_LMI_20- 065-098- C270_AransasCoun ty_SI	Street Improvements		
Hardin, County of	P-17-TX-48- HIM1	Construction/rec onstruction of streets	0006		INF_HMID_LMI_20- 065-145- C857_HardinCounty _SI	Street Improvements		
Patton Village, City of	P-17-TX-48- HIM1	Construction/rec onstruction of streets	0006		INF_HMID_LMI_20- 065-082- C235_PattonVillage	Street Improvements		
City of Galveston	P-17-TX-48- HIM1	Construction/rec onstruction of streets	0006		INF_HMID_LMI_20- 065-001- B947_Galveston	Street Improvements		
Liberty, County of	P-17-TX-48- HIM1	Construction/rec onstruction of streets	0006		INF_HMID_LMI_20- 065-095- C264_LibertyCounty	Street Improvements		
CITY OF BROOKSIDE VILLAGE	P-17-TX-48- HIM1	Construction/rec onstruction of streets	0006		INF_HMID_LMI_20- 065-037- C118 Brookside	Street Improvements		
Santa Fe	P-17-TX-48- HIM1	Construction/rec onstruction of streets	0006		INF_HMID_LMI_20- 065-026- C093_SantaFe_SI	Street Improvements		
Port Lavaca	P-17-TX-48- HIM1	Construction/rec onstruction of streets	0006		INF_HMID_LMI_20- 065-071- C198_PortLavaca_ SI	Street Improvements		
Vidor	P-17-TX-48- HIM1	Construction/rec onstruction of streets	0006		INF_HMID_LMI_20- 065-120- C407 Vidor SI	Street Improvements		
Silsbee	P-17-TX-48- HIM1	Construction/rec onstruction of streets	0006		INF_HMID_LMI_20- 065-102- C275_Silsbee_SI	Street Improvements		
Refugio County	P-17-TX-48- HIM1	Construction/rec onstruction of streets	0006		INF_HMID_LMI_20- 065-110- C306_RefugioCount y_SI	Street Improvements		
San Jacinto County	P-17-TX-48- HIM1	Construction/rec onstruction of streets	0006		INF_HMID_LMI_20- 065-093- C261_SanJacintoC ounty	Street Improvements		
Nueces County	P-17-TX-48- HIM1	Construction/rec onstruction of streets	0006		INF_HMID_LMI_20- 065-091- C254_NuecesCount y_SI	Street Improvements		
Tyler County	P-17-TX-48- HIM1	Construction/rec onstruction of streets	0006		INF_HMID_LMI_20- 065-087- C248_TylerCounty_ SI	Street Improvements		
Newton County	P-17-TX-48- HIM1	Construction/rec onstruction of streets	0006		INF_HMID_LMI_20- 065-101- C274_NewtonCount v	Street Improvements		
Fulton	P-17-TX-48- HIM1	Construction/rec onstruction of streets	0006		INF_HMID_LMI_20- 065-054- C164_Fulton_SI	Street Improvements		
Victoria County	P-17-TX-48- HIM1	Construction/rec onstruction of streets	0006		INF_HMID_LMI_20- 065-094- C262_VictoriaCount y_SI	Street Improvements		
Polk County	P-17-TX-48- HIM1	Construction/rec onstruction	0006		INF_HMID_LMI_20- 065-018-	Street Improvements		



Responsible Organization	Grant Number	Activity Type	Project #	RLF	Activity #	Activity Title	PIA Name	Primary
Polk County	P-17-TX-48- HIM1	of streets	0006		C064_PolkCounty	Street Improvements		
CITY OF WEST ORANGE	P-17-TX-48- HIM1	Construction/rec onstruction of streets	0006		INF_HMID_LMI_20- 065-119- C390_WestOrange_ SI	Street Improvements		
Pinehurst	P-17-TX-48- HIM1	Construction/rec onstruction of streets	0006		INF_HMID_LMI_20- 065-034- C113_Pinehurst_SI	Street Improvements		
Jasper County	P-17-TX-48- HIM1	Construction/rec onstruction of streets	0006		INF_HMID_LMI_20- 065-013- C049_JasperCounty	Street Improvements		
Matagorda County	P-17-TX-48- HIM1	Construction/rec onstruction of streets	0006		INF_HMID_LMI_20- 065-123- C430_MatagordaCo unty_SI	Street Improvements		
China	P-17-TX-48- HIM1	Construction/rec onstruction of streets	0006		INF_HMID_LMI_20- 065-049- C156 China	Street Improvements		
Kountze	P-17-TX-48- HIM1	Construction/rec onstruction of streets	0006		INF_HMID_LMI_20- 065-152- C921_Kountze_SI	Street Improvements		
Bayside	P-17-TX-48- HIM1	Construction/rec onstruction of streets	0006		INF_HMID_LMI_20- 065-068- C194_Bayside	Improvements		
Waller County	P-17-TX-48- HIM1	Construction/rec onstruction of streets	0006		INF_HMID_LMI_20- 065-062- C180_WallerCounty	Street		
Groves	P-17-TX-48- HIM1	Construction/rec onstruction of streets	0006		INF_HMID_LMI_20- 065-039- C120_Groves_SI	Street Improvements		
Texas General Land Office	P-17-TX-48- HIM1	Construction/rec onstruction of streets	0006		INF_HMID_LMI_Gr anteeSupport[H5b]_ SI	Infrastructure Grantee Support for Subrecipient HMID LMI Street Improvement Activities		Y
Projected Beneficia	ries				Total	Low	Mod	Low/Mod

Projected BeneficiariesTotalLowModLow/Mod%# of Persons1931068.42

Projected Accomplishments
of Linear feet of Public Improvement

Total

1000

Proposed budgets for organizations carrying out Activity:

Responsible OrganizationOrganization TypeProposed BudgetEast Bernard City HallLocal Government\$ 158,358.00

Location Description:

Construction shall take place in the City of East Bernard at Vacek Street and North Urbanec St.

Activity Description:

The City of East Bernard shall repair and reconstruct the driving surface, sub-grade, and road base by scarifying and cement treating the existing street base, installing a lime sub-grade and an asphalt surface, and cleaning and performing incidental repairs to roadside ditches. These activities will meet low to moderate income



national objective.

Environmental Assessment: UNDERWAY

Environmental Reviews: None

Activity Attributes: None

Activity Supporting Documents:

Document HP_SUR_C079_EastBernard.pdf



Grantee Activity Number: INF_HMID_LMI_20-065-024-C083_Angleton

Activity Title: Sewer Facilities

Activity Type:

Construction/reconstruction of water/sewer lines or systems

Project Number:

0006

Projected Start Date:

11/20/2019

Project Draw Block by HUD:

Not Blocked

Activity Draw Block by HUD:

Not Blocked

Block Drawdown By Grantee:

Not Blocked

National Objective:

Low/Mod: Benefit to low- and moderate-income persons/families

Activity Status:

Under Way

Project Title:

Local Infrastructure Program

Projected End Date:

02/29/2024

Project Draw Block Date by HUD:

08/18/2026 by Steven Edwards

Activity Draw Block Date by HUD:

Total Budget:

Grant Number Total Budget Most Impacted and Distressed Budget

B-17-DM-48-0001 \$ 155,334.00 \$ 155,334.00

B-18-DP-48-0001 \$ 0.00 \$ 0.00

<u>Total:</u> **\$ 155,334.00 \$ 155,334.00**

Other Funds: \$ 0.00

Total: \$ 155,334.00

Benefit Report Type:

of Linear feet of Public Improvement

Area Benefit (Survey)

Ancillary Activities

None

Projected BeneficiariesTotalLowModLow/Mod%# of Persons208647767.79

2800

Projected Accomplishments Total

of public facilities 2



Responsible Organization

Organization Type

Proposed Budget

Angleton Local Government

\$ 155,334.00

Location Description:

Construction shall take place in the City of Angleton at North Columbia Street, North Parrish Street, West Magnolia Street and Manholes.

Activity Description:

The City of Angleton shall remove and install new sewer lines, manholes, and sewer service reconnects and complete associated appurtenances. These activities will meet low to moderate income national objective.

Environmental Assessment: UNDERWAY

Environmental Reviews: None

Activity Attributes: None

Activity Supporting Documents:

Document HP_SUR_C083_Angleton.pdf



Grantee Activity Number: INF_HMID_LMI_20-065-025-C086_Mathis

Activity Title: Sewer Facilities

Activity Type:

Construction/reconstruction of water/sewer lines or systems

Project Number:

0006

Projected Start Date:

11/19/2019

Project Draw Block by HUD:

Not Blocked

Activity Draw Block by HUD:

Not Blocked

Block Drawdown By Grantee:

Not Blocked

National Objective:

Low/Mod: Benefit to low- and moderate-income persons/families

Activity Status:

Under Way

Project Title:

Local Infrastructure Program

Projected End Date:

02/29/2024

Project Draw Block Date by HUD:

08/18/2026 by Steven Edwards

Activity Draw Block Date by HUD:

Total Budget:

Grant Number Total Budget Most Impacted and Distressed Budget

B-17-DM-48-0001 \$ 100,895.00 \$ 100,895.00

B-18-DP-48-0001 \$ 0.00 \$ 0.00

<u>Total:</u> **\$ 100,895.00 \$ 100,895.00**

Other Funds: \$ 0.00

Total: \$ 100,895.00

Benefit Report Type:

Area Benefit (Survey)

Ancillary Activities

None

Projected Beneficiaries Total Low Mod Low/Mod%

of Persons 854 651 76.23

Projected Accomplishments Total

of public facilities 2



Responsible Organization

Organization Type

Proposed Budget

\$ 100,895.00

Mathis, City of Local Government

Location Description:

Installation shall take place in the City of Mathis at Campbell Lift Station and Lee Lift Station.

Activity Description:

The City of Mathis shall install 2 emergency generators and complete associated appurtenances. These activities will meet low to moderate income national objective.

Environmental Assessment: UNDERWAY

Environmental Reviews: None

Activity Attributes: None

Activity Supporting Documents:

Document HP_SUR_C086_Mathis.pdf



Grantee Activity Number: INF HMID LMI 20-065-026-

C093 SantaFe F&D

Activity Title: Flood and Drainage Facilities

Activity Type:

Rehabilitation/reconstruction of a public improvement

Project Number:

0006

Projected Start Date:

11/11/2019

Project Draw Block by HUD:

Not Blocked

Activity Draw Block by HUD:

Not Blocked

Block Drawdown By Grantee:

Not Blocked

National Objective:

Low/Mod: Benefit to low- and moderate-income persons/families

Activity Status:

Completed

Project Title:

Local Infrastructure Program

Projected End Date:

03/31/2024

Project Draw Block Date by HUD:

08/18/2026 by Steven Edwards

Activity Draw Block Date by HUD:

Total Budget:

Grant Number Most Impacted and Distressed Budget Total Budget

B-17-DM-48-0001 \$ 139,637.00 \$ 139,637.00

B-18-DP-48-0001 \$ 0.00 \$ 0.00

Total: \$ 139,637.00 \$ 139,637.00

Other Funds: \$ 0.00

Total: \$ 139,637.00

Benefit Report Type:

Area Benefit (Survey)

Ancillary Activities

None

Projected Beneficiaries Total Mod Low Low/Mod% # of Persons 329 60 116 53.50

Projected Accomplishments Total

of Targeted Section 3 Labor Hours

of Section 3 Labor Hours



of Total Labor Hours

of Elevated Structures

Activity funds eligible for DREF (Ike Only)

of cable feet of public utility

of Linear miles of Public Improvement

of Linear feet of Public Improvement

65

Proposed budgets for organizations carrying out Activity:

Responsible Organization Organization Type Proposed Budget

Santa Fe Unknown \$ 139,637.00

Location Description:

Construction shall take place in the City of Santa Fe at 21st Street Site 1 and 25th Street Site 2.

Activity Description:

The City of Santa Fe shall replace storm sewer culverts, regrade roadside ditches, install outfall ditches with associated pavement repair, and complete associated appurtenances. These activities will meet low to moderate income national objective.

Environmental Assessment: COMPLETED

Environmental Reviews: None

Activity Attributes: None

Activity Supporting Documents:

Document HP_SUR_C093_SantaFe.pdf



Grantee Activity Number: INF_HMID_LMI_20-065-026-C093_SantaFe_SI

Activity Title: Street Improvements

Activity Type:

Construction/reconstruction of streets

Project Number:

0006

Projected Start Date:

11/11/2019

Project Draw Block by HUD:

Not Blocked

Activity Draw Block by HUD:

Not Blocked

Block Drawdown By Grantee:

Not Blocked

National Objective:

Low/Mod: Benefit to low- and moderate-income persons/families

Activity Status:

Completed

Project Title:

Local Infrastructure Program

Projected End Date:

03/31/2024

Project Draw Block Date by HUD:

08/18/2026 by Steven Edwards

Activity Draw Block Date by HUD:

Total Budget:

Grant Number Total Budget Most Impacted and Distressed Budget

B-17-DM-48-0001 \$ 1,250,989.00 \$ 1,250,989.00

B-18-DP-48-0001 \$ 0.00 \$ 0.00

Total: \$ 1,250,989.00 \$ 1,250,989.00

Other Funds: \$ 0.00

Total: \$ 1,250,989.00

Benefit Report Type:

Area Benefit (Survey)

Ancillary Activities

Responsible Organization	Grant Number	Activity Type	Project #	RLF	Activity #	Activity Title	PIA Name	Primary
City of Plum Grove	P-17-TX-48- HIM1	Construction/rec onstruction of streets	0006		INF_HMID_LMI_20- 065-117- C378_PlumGrove	Street Improvements		
Liverpool, city of	P-17-TX-48- HIM1	Construction/rec onstruction of streets	0006		INF_HMID_LMI_20- 065-043- C129_Liverpool	Street Improvements		
Woodsboro, City of	P-17-TX-48- HIM1	Construction/rec onstruction of streets	0006		INF_HMID_LMI_20- 065-070- C196_Woodsboro	Street Improvements		
Refugio, Town of	P-17-TX-48- HIM1	Construction/rec onstruction	0006		INF_HMID_LMI_20- 065-057-	Street Improvements		



Responsible Organization	Grant Number	Activity Type	Project #	RLF	Activity #	Activity Title	PIA Name	Primary
Refugio, Town of	P-17-TX-48- HIM1	of streets	0006		C169_Refugio_SI	Street Improvements		
East Bernard City Hall	P-17-TX-48- HIM1	Construction/rec onstruction of streets	0006		INF_HMID_LMI_20- 065-022- C079_EastBernard	Street Improvements		
Nome	P-17-TX-48- HIM1	Construction/rec onstruction of streets	0006		INF_HMID_LMI_20- 065-027- C092_Nome	Street Improvements		
TAFT, CITY OF	P-17-TX-48- HIM1	Construction/rec onstruction of streets	0006		INF_HMID_LMI_20- 065-097-C269_Taft	Street Improvements		
Aransas, County Of	P-17-TX-48- HIM1	Construction/rec onstruction of streets	0006		INF_HMID_LMI_20- 065-098- C270_AransasCoun ty_SI	Street Improvements		
Hardin, County of	P-17-TX-48- HIM1	Construction/rec onstruction of streets	0006		INF_HMID_LMI_20- 065-145- C857_HardinCounty _SI	Street Improvements		
Patton Village, City of	P-17-TX-48- HIM1	Construction/rec onstruction of streets	0006		INF_HMID_LMI_20- 065-082- C235_PattonVillage	Street Improvements		
City of Galveston	P-17-TX-48- HIM1	Construction/rec onstruction of streets	0006		INF_HMID_LMI_20- 065-001- B947_Galveston	Street Improvements		
Liberty, County of	P-17-TX-48- HIM1	Construction/rec onstruction of streets	0006		INF_HMID_LMI_20- 065-095- C264_LibertyCounty	Street Improvements		
CITY OF BROOKSIDE VILLAGE	P-17-TX-48- HIM1	Construction/rec onstruction of streets	0006		INF_HMID_LMI_20- 065-037- C118_Brookside	Street Improvements		
Port Lavaca	P-17-TX-48- HIM1	Construction/rec onstruction of streets	0006		INF_HMID_LMI_20- 065-071- C198_PortLavaca_ SI	Street Improvements		
Vidor	P-17-TX-48- HIM1	Construction/rec onstruction of streets	0006		INF_HMID_LMI_20- 065-120- C407_Vidor_SI	Street Improvements		
Silsbee	P-17-TX-48- HIM1	Construction/rec onstruction of streets	0006		INF_HMID_LMI_20- 065-102- C275_Silsbee_SI	Street Improvements		
Refugio County	P-17-TX-48- HIM1	Construction/rec onstruction of streets	0006		INF_HMID_LMI_20- 065-110- C306_RefugioCount y_SI	Street Improvements		
San Jacinto County	P-17-TX-48- HIM1	Construction/rec onstruction of streets	0006		INF_HMID_LMI_20- 065-093- C261_SanJacintoC ounty	Street Improvements		
Nueces County	P-17-TX-48- HIM1	Construction/rec onstruction of streets	0006		INF_HMID_LMI_20- 065-091- C254_NuecesCount y_SI	Street Improvements		
Tyler County	P-17-TX-48- HIM1	Construction/rec onstruction of streets	0006		INF_HMID_LMI_20- 065-087- C248_TylerCounty_ SI	Street Improvements		
Newton County	P-17-TX-48- HIM1	Construction/rec onstruction of streets	0006		INF_HMID_LMI_20- 065-101- C274_NewtonCount v	Street Improvements		
Fulton	P-17-TX-48- HIM1	Construction/rec onstruction of streets	0006		INF_HMID_LMI_20- 065-054- C164_Fulton_SI	Street Improvements		
Victoria County	P-17-TX-48- HIM1	Construction/rec onstruction of streets	0006		INF_HMID_LMI_20- 065-094- C262_VictoriaCount y_SI	Street Improvements		



Responsible Organization	Grant Number	Activity Type	Project #	RLF	Activity #	Activity Title	PIA Name	Primary
Polk County	P-17-TX-48- HIM1	Construction/rec onstruction of streets	0006		INF_HMID_LMI_20- 065-018- C064_PolkCounty	Street Improvements		
CITY OF WEST ORANGE	P-17-TX-48- HIM1	Construction/rec onstruction of streets	0006		INF_HMID_LMI_20- 065-119- C390_WestOrange_ SI	Street Improvements		
Pinehurst	P-17-TX-48- HIM1	Construction/rec onstruction of streets	0006		INF_HMID_LMI_20- 065-034- C113_Pinehurst_SI	Street Improvements		
Jasper County	P-17-TX-48- HIM1	Construction/rec onstruction of streets	0006		INF_HMID_LMI_20- 065-013- C049_JasperCounty	Street Improvements		
Matagorda County	P-17-TX-48- HIM1	Construction/rec onstruction of streets	0006		INF_HMID_LMI_20- 065-123- C430_MatagordaCo unty_SI	Street Improvements		
China	P-17-TX-48- HIM1	Construction/rec onstruction of streets	0006		INF_HMID_LMI_20- 065-049- C156 China	Street Improvements		
Kountze	P-17-TX-48- HIM1	Construction/rec onstruction of streets	0006		INF_HMID_LMI_20- 065-152- C921_Kountze_SI	Street Improvements		
Bayside	P-17-TX-48- HIM1	Construction/rec onstruction of streets	0006		INF_HMID_LMI_20- 065-068- C194_Bayside	Street Improvements		
Waller County	P-17-TX-48- HIM1	Construction/rec onstruction of streets	0006		INF_HMID_LMI_20- 065-062- C180_WallerCounty	Street Improvements		
Groves	P-17-TX-48- HIM1	Construction/rec onstruction of streets	0006		INF_HMID_LMI_20- 065-039- C120_Groves_SI	Street Improvements		
Texas General Land Office	P-17-TX-48- HIM1	Construction/rec onstruction of streets	0006			Infrastructure Grantee Support for Subrecipient HMID LMI Street Improvement Activities		Y

Projected BeneficiariesTotalLowModLow/Mod%# of Persons3296011653.50

Total

9181

Projected Accomplishments

of Targeted Section 3 Labor Hours

of Section 3 Labor Hours

of Total Labor Hours

Activity funds eligible for DREF (Ike Only)

of Linear miles of Public Improvement

of Linear feet of Public Improvement

Proposed budgets for organizations carrying out Activity:

Santa Fe Unknown \$1,250,989.00



Location Description:

Construction shall take place in the City of Santa Fe at 21st Street Site 1, 22nd Street Site 2, 23rd Street Site 3, 24th Street Site 4, 25th Street Site 5, Avenue I Site 6, and Avenue G-1/2 Site 6.

Activity Description:

The City of Santa Fe shall repair and reconstruct the driving surface, sub-grade, and road base by applying asphalt, and striping of several streets with incidental repairs to roadside ditches located on the east side of the city and complete all associated appurtenances. These activities will meet low to moderate income national objective.

Environmental Assessment: COMPLETED

Environmental Reviews: None

Activity Attributes: None

Activity Supporting Documents:

Document HP_SUR_C093_SantaFe.pdf



Grantee Activity Number: INF_HMID_LMI_20-065-027-C092_Nome

Activity Title: Street Improvements

Activity Type:

Construction/reconstruction of streets

Project Number:

0006

Projected Start Date:

11/14/2019

Project Draw Block by HUD:

Not Blocked

Activity Draw Block by HUD:

Not Blocked

Block Drawdown By Grantee:

Not Blocked

National Objective:

Low/Mod: Benefit to low- and moderate-income persons/families

Activity Status:

Under Way

Project Title:

Local Infrastructure Program

Projected End Date:

02/29/2024

Project Draw Block Date by HUD:

08/18/2026 by Steven Edwards

Activity Draw Block Date by HUD:

Total Budget:

Grant Number Total Budget Most Impacted and Distressed Budget

B-17-DM-48-0001 \$ 429,350.49 \$ 429,350.49

B-18-DP-48-0001 \$ 0.00 \$ 0.00

<u>Total:</u> **\$ 429,350.49 \$ 429,350.49**

Other Funds: \$ 0.00

Total: \$ 429,350.49

Benefit Report Type:

Area Benefit (Survey)

Ancillary Activities

Responsible Organization	Grant Number	Activity Type	Project #	RLF	Activity #	Activity Title	PIA Name	Primary
City of Plum Grove	P-17-TX-48- HIM1	Construction/rec onstruction of streets	0006		INF_HMID_LMI_20- 065-117- C378_PlumGrove	Street Improvements		
Liverpool, city of	P-17-TX-48- HIM1	Construction/rec onstruction of streets	0006		INF_HMID_LMI_20- 065-043- C129_Liverpool	Street Improvements		
Woodsboro, City of	P-17-TX-48- HIM1	Construction/rec onstruction of streets	0006		INF_HMID_LMI_20- 065-070- C196_Woodsboro	Street Improvements		
Refugio, Town of	P-17-TX-48- HIM1	Construction/rec onstruction	0006		INF_HMID_LMI_20- 065-057-	Street Improvements		



Responsible Organization	Grant Number	Activity Type	Project #	RLF	Activity #	Activity Title	PIA Name	Primary
Refugio, Town of	P-17-TX-48- HIM1	of streets	0006		C169_Refugio_SI	Street Improvements		
East Bernard City Hall	P-17-TX-48- HIM1	Construction/rec onstruction of streets	0006		INF_HMID_LMI_20- 065-022- C079_EastBernard	Street Improvements		
TAFT, CITY OF	P-17-TX-48- HIM1	Construction/rec onstruction of streets	0006		INF_HMID_LMI_20- 065-097-C269_Taft	Street Improvements		
Aransas, County Of	P-17-TX-48- HIM1	Construction/rec onstruction of streets	0006		INF_HMID_LMI_20- 065-098- C270_AransasCoun ty_SI	Street Improvements		
Hardin, County of	P-17-TX-48- HIM1	Construction/rec onstruction of streets	0006		INF_HMID_LMI_20- 065-145- C857_HardinCounty _SI	Street Improvements		
Patton Village, City of	P-17-TX-48- HIM1	Construction/rec onstruction of streets	0006		INF_HMID_LMI_20- 065-082- C235_PattonVillage	Street Improvements		
City of Galveston	P-17-TX-48- HIM1	Construction/rec onstruction of streets	0006		INF_HMID_LMI_20- 065-001- B947_Galveston	Street Improvements		
Liberty, County of	P-17-TX-48- HIM1	Construction/rec onstruction of streets	0006		INF_HMID_LMI_20- 065-095- C264_LibertyCounty	Street Improvements		
CITY OF BROOKSIDE VILLAGE	P-17-TX-48- HIM1	Construction/rec onstruction of streets	0006		INF_HMID_LMI_20- 065-037- C118 Brookside	Street Improvements		
Santa Fe	P-17-TX-48- HIM1	Construction/rec onstruction of streets	0006		INF_HMID_LMI_20- 065-026- C093_SantaFe_SI	Street Improvements		
Port Lavaca	P-17-TX-48- HIM1	Construction/rec onstruction of streets	0006		INF_HMID_LMI_20- 065-071- C198_PortLavaca_ SI	Street Improvements		
Vidor	P-17-TX-48- HIM1	Construction/rec onstruction of streets	0006		INF_HMID_LMI_20- 065-120- C407_Vidor_SI	Street Improvements		
Silsbee	P-17-TX-48- HIM1	Construction/rec onstruction of streets	0006		INF_HMID_LMI_20- 065-102- C275_Silsbee_SI	Street Improvements		
Refugio County	P-17-TX-48- HIM1	Construction/rec onstruction of streets	0006		INF_HMID_LMI_20- 065-110- C306_RefugioCount y_SI	Street Improvements		
San Jacinto County	P-17-TX-48- HIM1	Construction/rec onstruction of streets	0006		INF_HMID_LMI_20- 065-093- C261_SanJacintoC ounty	Street Improvements		
Nueces County	P-17-TX-48- HIM1	Construction/rec onstruction of streets	0006		INF_HMID_LMI_20- 065-091- C254_NuecesCount y_SI	Street Improvements		
Tyler County	P-17-TX-48- HIM1	Construction/rec onstruction of streets	0006		INF_HMID_LMI_20- 065-087- C248_TylerCounty_ SI	Street Improvements		
Newton County	P-17-TX-48- HIM1	Construction/rec onstruction of streets	0006		INF_HMID_LMI_20- 065-101- C274_NewtonCount	Street Improvements		
Fulton	P-17-TX-48- HIM1	Construction/rec onstruction of streets	0006		INF_HMID_LMI_20- 065-054- C164_Fulton_SI	Street Improvements		
Victoria County	P-17-TX-48- HIM1	Construction/rec onstruction of streets	0006		INF_HMID_LMI_20- 065-094- C262_VictoriaCount y_SI	Street Improvements		



Responsible Organization	Grant Number	Activity Type	Project #	RLF	Activity #	Activity Title	PIA Name	Primary
Polk County	P-17-TX-48- HIM1	Construction/rec onstruction of streets	0006		INF_HMID_LMI_20- 065-018- C064_PolkCounty	Street Improvements		
CITY OF WEST ORANGE	P-17-TX-48- HIM1	Construction/rec onstruction of streets	0006		INF_HMID_LMI_20- 065-119- C390_WestOrange_ SI	Street Improvements		
Pinehurst	P-17-TX-48- HIM1	Construction/rec onstruction of streets	0006		INF_HMID_LMI_20- 065-034- C113_Pinehurst_SI	Street Improvements		
Jasper County	P-17-TX-48- HIM1	Construction/rec onstruction of streets	0006		INF_HMID_LMI_20- 065-013- C049_JasperCounty	Street Improvements		
Matagorda County	P-17-TX-48- HIM1	Construction/rec onstruction of streets	0006		INF_HMID_LMI_20- 065-123- C430_MatagordaCo unty SI	Street Improvements		
China	P-17-TX-48- HIM1	Construction/rec onstruction of streets	0006		INF_HMID_LMI_20- 065-049- C156 China	Street Improvements		
Kountze	P-17-TX-48- HIM1	Construction/rec onstruction of streets	0006		INF_HMID_LMI_20- 065-152- C921_Kountze_SI	Street Improvements		
Bayside	P-17-TX-48- HIM1	Construction/rec onstruction of streets	0006		INF_HMID_LMI_20- 065-068- C194_Bayside	Street Improvements		
Waller County	P-17-TX-48- HIM1	Construction/rec onstruction of streets	0006		INF_HMID_LMI_20- 065-062- C180_WallerCounty	Street Improvements		
Groves	P-17-TX-48- HIM1	Construction/rec onstruction of streets	0006		INF_HMID_LMI_20- 065-039- C120_Groves_SI	Street Improvements		
Texas General Land Office	P-17-TX-48- HIM1	Construction/rec onstruction of streets	0006		INE HMID I MI Gr	Infrastructure Grantee Support for Subrecipient HMID LMI Street Improvement Activities		Y

Projected BeneficiariesTotalLowModLow/Mod%# of Persons634571.43

Projected Accomplishments
of Linear feet of Public Improvement

6620

Proposed budgets for organizations carrying out Activity:

Responsible OrganizationOrganization TypeProposed BudgetNomeLocal Government\$ 429,350.49

Location Description:

Construction shall take place in the City of Nome at 3rd Street, Alabama Street, 4th Street and Carolina Street.

Activity Description:

The City of Nome shall repair and reconstruct the driving surface, sub-grade, and road base by milling, applying 2¿ Hot Mix Asphalt Concrete, striping of several streets with incidental repairs, and completing associated



appurtenances. These activities will meet low to moderate income national objective.

Environmental Assessment: UNDERWAY

Environmental Reviews: None

Activity Attributes: None

Activity Supporting Documents:

Document HP_SUR_C092_NomeLMI.pdf



Grantee Activity Number: INF_HMID_LMI_20-065-028-

C091 FayetteCounty

Activity Title: Water Facilities

Activity Type:

Construction/reconstruction of water/sewer lines or systems

Project Number:

0006

Projected Start Date:

12/11/2019

Project Draw Block by HUD:

Not Blocked

Activity Draw Block by HUD:

Not Blocked

Block Drawdown By Grantee:

Not Blocked

National Objective:

Low/Mod: Benefit to low- and moderate-income persons/families

Activity Status:

Completed

Project Title:

Local Infrastructure Program

Projected End Date:

09/30/2023

Project Draw Block Date by HUD:

08/18/2026 by Steven Edwards

Activity Draw Block Date by HUD:

Total Budget:

Grant Number Total Budget Most Impacted and Distressed Budget

B-17-DM-48-0001 \$ 932,421.13 \$ 932,421.13

B-18-DP-48-0001 \$ 0.00 \$ 0.00

<u>Total:</u> **\$ 932,421.13 \$ 932,421.13**

Other Funds: \$ 0.00

Total: \$ 932,421.13

Benefit Report Type:

Area Benefit (Census)

Ancillary Activities

None

Projected BeneficiariesTotalLowModLow/Mod%# of Persons8855905072.32

9

Projected AccomplishmentsTotal# of Linear feet of Public Improvement4575

of public facilities



LMI%:	72.32

Responsible Organization Organization Type Proposed Budget

Fayette, County of Local Government \$ 932,421.13

Location Description:

Construction will take place in Fayette County at W. Northline Street and W. Northline St Fire Hydrants, N. Main Street and N. Main St Fire Hydrants, and W. Colorado and W. Colorado Fire Hydrants.

Activity Description:

Fayette County shall install water distribution lines, bore and case, gate valves, hydrants, utility relocation and reconnections and complete associated appurtenances. These activities will meet low to moderate income national objective.

Environmental Assessment: COMPLETED

Environmental Reviews: None

Activity Attributes: None

Activity Supporting Documents: None



Grantee Activity Number: INF_HMID_LMI_20-065-029-C096_Dickinson

Activity Title: Flood and Drainage Facilities

Activity Type:

Rehabilitation/reconstruction of a public improvement

Project Number:

0006

Projected Start Date:

11/19/2019

Project Draw Block by HUD:

Not Blocked

Activity Draw Block by HUD:

Not Blocked

Block Drawdown By Grantee:

Not Blocked

National Objective:

Low/Mod: Benefit to low- and moderate-income persons/families

Activity Status:

Under Way

Project Title:

Local Infrastructure Program

Projected End Date:

08/31/2024

Project Draw Block Date by HUD:

08/18/2026 by Steven Edwards

Activity Draw Block Date by HUD:

Total Budget:

Grant Number Total Budget Most Impacted and Distressed Budget

B-17-DM-48-0001 \$ 7,606,409.00 \$ 7,606,409.00

B-18-DP-48-0001 \$ 0.00 \$ 0.00

Total: \$ 7,606,409.00 \$ 7,606,409.00

Other Funds: \$ 0.00

Total: \$ 7,606,409.00

Benefit Report Type:

Area Benefit (Census)

Ancillary Activities

None

Projected Beneficiaries Total Low Mod Low/Mod%

of Persons 11550 3810 2240 52.38

Projected Accomplishments Total

of Elevated Structures

of Linear feet of Public Improvement 20900

LMI%: 52.38



Responsible Organization

Organization Type

Proposed Budget

Dickinson

Unknown

\$7,606,409.00

Location Description:

Construction shall take place in the City of Dickinson at the Tributary to Gum Bayou Widening and Nicholstone Drainage Improvements

Activity Description:

The City of Dickinson shall increase conveyance and storage capacity, excavate a new channel crosssection, replace storm sewer culverts, and complete associated appurtenances for Tributary to Gum Bayou. Subrecipient shall provide improved surface transportation and roadside drainage by clearing roadside ditches, installing culverts with associated pavement repair, and completing associated appurtenances. These activities will meet low to moderate income national objective.

and completing associated appuntendi	ices. These activities wil	iii meet low to moderate income national objective.
Environmental Assessment	: UNDERWAY	
Environmental Reviews:	None	
Activity Attributes:	None	
Activity Supporting Documents:		None



Grantee Activity Number: INF_HMID_LMI_20-065-030-C097_Columbus

Activity Title: Flood and Drainage Facilities

Activity Type:

Rehabilitation/reconstruction of a public improvement

Project Number:

0006

Projected Start Date:

11/20/2019

Project Draw Block by HUD:

Not Blocked

Activity Draw Block by HUD:

Not Blocked

Block Drawdown By Grantee:

Not Blocked

National Objective:

Low/Mod: Benefit to low- and moderate-income persons/families

Activity Status:

Completed

Project Title:

Local Infrastructure Program

Projected End Date:

08/31/2023

Project Draw Block Date by HUD:

08/18/2026 by Steven Edwards

Activity Draw Block Date by HUD:

08/18/2026 by Steven Edwards

Total Budget:

Grant Number Total Budget Most Impacted and Distressed Budget

B-17-DM-48-0001 \$ 311,238.00 \$ 311,238.00

B-18-DP-48-0001 \$ 0.00 \$ 0.00

<u>Total:</u> **\$ 311,238.00 \$ 311,238.00**

Other Funds: \$ 0.00

Total: \$ 311,238.00

Benefit Report Type:

Area Benefit (Survey)

Ancillary Activities

None

Projected Beneficiaries Total Low Mod Low/Mod%

of Persons 105 57 32 84.76

Projected Accomplishments Total

of Elevated Structures

of Linear feet of Public Improvement 1940



Responsible Organization

Organization Type

Proposed Budget

Columbus, City of

Local Government

\$ 311,238.00

Location Description:

Construction shall take place in the City of Columbus at Rampart Street, Dewees Street, Preston Street, and Back Street Outfall.

Activity Description:

The City of Columbus shall install a new storm sewer that will tie into an existing storm sewer. And shall construct multiple inlets, install a junction box, replace storm sewer outfall line, and complete associated appurtenances. These activities will meet low to moderate income national objective.

Environmental Assessment: COMPLETED

Environmental Reviews: None

Activity Attributes: None

Activity Supporting Documents:

Document HP_SUR_C097_Columbus.pdf



Grantee Activity Number: INF_HMID_LMI_20-065-031-C101_Jasper

Activity Title: Flood and Drainage Facilities

Activity Type:

Rehabilitation/reconstruction of a public improvement

Project Number:

0006

Projected Start Date:

11/26/2019

Project Draw Block by HUD:

Not Blocked

Activity Draw Block by HUD:

Not Blocked

Block Drawdown By Grantee:

Not Blocked

National Objective:

Low/Mod: Benefit to low- and moderate-income persons/families

Activity Status:

Completed

Project Title:

Local Infrastructure Program

Projected End Date:

09/30/2023

Project Draw Block Date by HUD:

08/18/2026 by Steven Edwards

Activity Draw Block Date by HUD:

08/18/2026 by Steven Edwards

Total Budget:

Grant Number Total Budget Most Impacted and Distressed Budget

B-17-DM-48-0001 \$ 175,194.00 \$ 175,194.00

B-18-DP-48-0001 \$ 0.00 \$ 0.00

<u>Total:</u> **\$ 175,194.00 \$ 175,194.00**

Other Funds: \$ 0.00

Total: \$ 175,194.00

Benefit Report Type:

Area Benefit (Survey)

Ancillary Activities

None

Projected Beneficiaries Total Low Mod Low/Mod%

of Persons 7440 2810 1495 57.86

Projected Accomplishments Total

of Elevated Structures

of Linear feet of Public Improvement 1200



Responsible Organization

Organization Type

Proposed Budget

Jasper

Unknown

\$ 175,194.00

Location Description:

Construction shall take place in the City of Jasper at Sandy Creek.

Activity Description:

The City of Jasper shall replace storm sewer culverts, regrade roadside ditches, install outfall ditches with associated pavement repair, and complete associated appurtenances. These activities will provide a city-wide benefit to the persons of the City of Japer and therefore meet low to moderate income national objective.

Environmental Assessment: COMPLETED

Environmental Reviews: None

Activity Attributes: None

Activity Supporting Documents:

Document HP_LMISD_C101_Jasper.pdf



Grantee Activity Number: INF_HMID_LMI_20-065-034-

C113 Pinehurst SF

Activity Title: Sewer Facilities

Activity Type:

Construction/reconstruction of water/sewer lines or systems

Project Number:

0006

Projected Start Date:

01/27/2020

Project Draw Block by HUD:

Not Blocked

Activity Draw Block by HUD:

Not Blocked

Block Drawdown By Grantee:

Not Blocked

National Objective:

Low/Mod: Benefit to low- and moderate-income persons/families

Activity Status:

Under Way

Project Title:

Local Infrastructure Program

Projected End Date:

04/30/2024

Project Draw Block Date by HUD:

08/18/2026 by Steven Edwards

Activity Draw Block Date by HUD:

Total Budget:

Grant Number Total Budget Most Impacted and Distressed Budget

B-17-DM-48-0001 \$ 3,934,542.45 \$ 3,934,542.45

B-18-DP-48-0001 \$ 0.00 \$ 0.00

<u>Total:</u> \$ 3,934,542.45 \$ 3,934,542.45

Other Funds: \$ 0.00

Total: \$ 3,934,542.45

Benefit Report Type:

Area Benefit (Survey)

Ancillary Activities

None

Projected Beneficiaries Total Low Mod Low/Mod%

of Persons 2453 1927 78.56

Projected AccomplishmentsTotal# of Linear feet of Public Improvement20294# of public facilities71



Responsible Organization

Organization Type

Proposed Budget

Pinehurst

Local Government

\$ 3,934,542.45

Location Description:

Construction shall take place in the City of Pinehurst at City Wastewater Treatment Plant, Site #1 West Park Avenue, Site #2 Pin Oak Drive, Site #3 Pin Oak Circle, Site #4 30th Street, Site #5 Lancelot Street, Site #6 Camelot Street, Site #7 Old Castle Lane, Site #8 King Arthur Court, Site #9 East Martin Street, Site #10 South of Bayou Bend Drive, Site #11 Bayou Bend Drive, Site #12 South of Somerset Street, Site #13 Somerset Street, Site #14 Enchanted Oaks Street, Site #15 Dal Sasso Drive, Site #16 MacArthur Drive, Site #17 East Harding Circle, Site #18 Elma Ave., Site #19 Between Elma Ave. and East Harding Circle, Site #20 33rd Street, Site #21 Redbird Street, Site #22 Camelot Street, Site #23 Camelot Street, Site #24 King Arthur Court, Site #25 East Martin Street and Project Wide Manhole Rehabilitation - 3461 Nightingale Street.

Activity Description:

The City of Pinehurst shall replace blowers and valves and relocate the electrical controls at the wastewater treatment plant, remove and replace existing manholes, install new manholes, replace sewer collection lines, and complete associated appurtenances. These activities will meet low to moderate income national objective.

Environmental Assessment: UNDERWAY

Environmental Reviews: None

Activity Attributes: None

Activity Supporting Documents:

Document Pinehurst Survey Summary.pdf



Grantee Activity Number: INF_HMID_LMI_20-065-034-C113_Pinehurst_SI

Activity Title: Street Improvements

Activity Type:

Construction/reconstruction of streets

Project Number:

0006

Projected Start Date:

01/27/2020

Project Draw Block by HUD:

Not Blocked

Activity Draw Block by HUD:

Not Blocked

Block Drawdown By Grantee:

Not Blocked

National Objective:

Low/Mod: Benefit to low- and moderate-income persons/families

Activity Status:

Under Way

Project Title:

Local Infrastructure Program

Projected End Date:

04/30/2024

Project Draw Block Date by HUD:

08/18/2026 by Steven Edwards

Activity Draw Block Date by HUD:

Total Budget:

Grant Number Total Budget Most Impacted and Distressed Budget

B-17-DM-48-0001 \$ 2,958,753.91 \$ 2,958,753.91

B-18-DP-48-0001 \$ 0.00 \$ 0.00

<u>Total:</u> **\$2,958,753.91 \$2,958,753.91**

Other Funds: \$ 0.00

Total: \$ 2,958,753.91

Benefit Report Type:

Area Benefit (Survey)

Ancillary Activities

Responsible Organization	Grant Number	Activity Type	Project #	RLF	Activity #	Activity Title	PIA Name	Primary
City of Plum Grove	P-17-TX-48- HIM1	Construction/rec onstruction of streets	0006		INF_HMID_LMI_20- 065-117- C378_PlumGrove	Street Improvements		
Liverpool, city of	P-17-TX-48- HIM1	Construction/rec onstruction of streets	0006		INF_HMID_LMI_20- 065-043- C129_Liverpool	Street Improvements		
Woodsboro, City of	P-17-TX-48- HIM1	Construction/rec onstruction of streets	0006		INF_HMID_LMI_20- 065-070- C196_Woodsboro	Street Improvements		
Refugio, Town of	P-17-TX-48- HIM1	Construction/rec onstruction	0006		INF_HMID_LMI_20- 065-057-	Street Improvements		



Responsible Organization	Grant Number	Activity Type	Project #	RLF	Activity #	Activity Title	PIA Name	Primary
Refugio, Town of	P-17-TX-48- HIM1	of streets	0006		C169_Refugio_SI	Street Improvements		
East Bernard City Hall	P-17-TX-48- HIM1	Construction/rec onstruction of streets	0006		INF_HMID_LMI_20- 065-022- C079_EastBernard	Street Improvements		
Nome	P-17-TX-48- HIM1	Construction/rec onstruction of streets	0006		INF_HMID_LMI_20- 065-027- C092_Nome	Street Improvements		
TAFT, CITY OF	P-17-TX-48- HIM1	Construction/rec onstruction of streets	0006		INF_HMID_LMI_20- 065-097-C269_Taft	Street Improvements		
Aransas, County Of	P-17-TX-48- HIM1	Construction/rec onstruction of streets	0006		INF_HMID_LMI_20- 065-098- C270_AransasCoun ty_SI	Street Improvements		
Hardin, County of	P-17-TX-48- HIM1	Construction/rec onstruction of streets	0006		INF_HMID_LMI_20- 065-145- C857_HardinCounty SI	Street Improvements		
Patton Village, City of	P-17-TX-48- HIM1	Construction/rec onstruction of streets	0006		INF_HMID_LMI_20- 065-082- C235_PattonVillage	Street Improvements		
City of Galveston	P-17-TX-48- HIM1	Construction/rec onstruction of streets	0006		INF_HMID_LMI_20- 065-001- B947_Galveston	Street Improvements		
Liberty, County of	P-17-TX-48- HIM1	Construction/rec onstruction of streets	0006		INF_HMID_LMI_20- 065-095- C264_LibertyCounty	Street Improvements		
CITY OF BROOKSIDE VILLAGE	P-17-TX-48- HIM1	Construction/rec onstruction of streets	0006		INF_HMID_LMI_20- 065-037- C118_Brookside	Street Improvements		
Santa Fe	P-17-TX-48- HIM1	Construction/rec onstruction of streets	0006		INF_HMID_LMI_20- 065-026- C093_SantaFe_SI	Street Improvements		
Port Lavaca	P-17-TX-48- HIM1	Construction/rec onstruction of streets	0006		INF_HMID_LMI_20- 065-071- C198_PortLavaca_ SI	Street Improvements		
Vidor	P-17-TX-48- HIM1	Construction/rec onstruction of streets	0006		INF_HMID_LMI_20- 065-120- C407_Vidor_SI	Street Improvements		
Silsbee	P-17-TX-48- HIM1	Construction/rec onstruction of streets	0006		INF_HMID_LMI_20- 065-102- C275_Silsbee_SI	Street Improvements		
Refugio County	P-17-TX-48- HIM1	Construction/rec onstruction of streets	0006		INF_HMID_LMI_20- 065-110- C306_RefugioCount y_SI	Street Improvements		
San Jacinto County	P-17-TX-48- HIM1	Construction/rec onstruction of streets	0006		INF_HMID_LMI_20- 065-093- C261_SanJacintoC ounty	Street Improvements		
Nueces County	P-17-TX-48- HIM1	Construction/rec onstruction of streets	0006		INF_HMID_LMI_20- 065-091- C254_NuecesCount y_SI	Street Improvements		
Tyler County	P-17-TX-48- HIM1	Construction/rec onstruction of streets	0006		INF_HMID_LMI_20- 065-087- C248_TylerCounty_ SI	Street Improvements		
Newton County	P-17-TX-48- HIM1	Construction/rec onstruction of streets	0006		INF_HMID_LMI_20- 065-101- C274_NewtonCount y	Street Improvements		
Fulton	P-17-TX-48- HIM1	Construction/rec onstruction of streets	0006		y INF_HMID_LMI_20- 065-054- C164_Fulton_SI	Street Improvements		
Victoria County	P-17-TX-48- HIM1	Construction/rec onstruction	0006		INF_HMID_LMI_20- 065-094-	Street Improvements		



Responsible Organization	Grant Number	Activity Type	Project #	RLF	Activity #	Activity Title	PIA Name	Primary
Victoria County	P-17-TX-48- HIM1	of streets	0006		C262_VictoriaCount	Street Improvements		
Polk County	P-17-TX-48- HIM1	Construction/rec onstruction of streets	0006		y_SI INF_HMID_LMI_20- 065-018- C064_PolkCounty	Street Improvements		
CITY OF WEST ORANGE	P-17-TX-48- HIM1	Construction/rec onstruction of streets	0006		INF_HMID_LMI_20- 065-119- C390_WestOrange_ SI	Street Improvements		
Jasper County	P-17-TX-48- HIM1	Construction/rec onstruction of streets	0006		INF_HMID_LMI_20- 065-013- C049_JasperCounty	Street Improvements		
Matagorda County	P-17-TX-48- HIM1	Construction/rec onstruction of streets	0006		INF_HMID_LMI_20- 065-123- C430_MatagordaCo unty_SI	Street Improvements		
China	P-17-TX-48- HIM1	Construction/rec onstruction of streets	0006		INF_HMID_LMI_20- 065-049- C156_China	Street Improvements		
Kountze	P-17-TX-48- HIM1	Construction/rec onstruction of streets	0006		INF_HMID_LMI_20- 065-152- C921_Kountze_SI	Street Improvements		
Bayside	P-17-TX-48- HIM1	Construction/rec onstruction of streets	0006		INF_HMID_LMI_20- 065-068- C194_Bayside	Street Improvements		
Waller County	P-17-TX-48- HIM1	Construction/rec onstruction of streets	0006		INF_HMID_LMI_20- 065-062- C180_WallerCounty	Street Improvements		
Groves	P-17-TX-48- HIM1	Construction/rec onstruction of streets	0006		INF_HMID_LMI_20- 065-039- C120_Groves_SI	Street Improvements		
Texas General Land Office	P-17-TX-48- HIM1	Construction/rec onstruction of streets	0006		INE HMID IMI CE	Infrastructure Grantee Support for Subrecipient HMID LMI Street Improvement Activities		Y

Projected BeneficiariesTotalLowModLow/Mod%# of Persons2453192778.56

Projected Accomplishments

Total

of Linear feet of Public Improvement 42091

Proposed budgets for organizations carrying out Activity:

Responsible OrganizationOrganization TypeProposed BudgetPinehurstLocal Government\$ 2,958,753.91

Location Description:

Construction shall take place in the City of Pinehurst at Site #1 Redbird Street, Site #2 Whippoorwill Street, Site #3 41st Street, Site #4 Peacock Street, Site #5 34th Street, Site #6 Pheasant Street, Site #7 34th Street, Site #8 33rd Street, Site #9 Somerset Street, Site #10 Shadow Wood Lane, Site #11 34th Street, Site #12 Enchanted Oaks Street, Site #13 Unnamed Street, Site #14 Concord Street, Site #15 Lexington Street, Site #16 Cardinal Street, Site #17 40th Street, Site #18 Sparrow Street, Site #19 Starling Street, Site #20 Swallow Street, Site #21 Redbird Street, Site #22 35th Street, Site #23 Warbler Street, Site #24 Raven Street, Site #25 Harding Circle, Site #26 33rd Street, Site #27 Elma Avenue, Site #28 Worley Lane, Site #29 Pheasant Street,



Site #30 30th Street, Site #31 30th Street, Site #32 29th Street, Site #33 Bayou Bend Drive, Site #34 W. Park Avenue and Site #35 Lark Street.

Activity Description:

The City of Pinehurst shall repair and reconstruct the driving surface, sub-grade, and road; strip several streets with incidental repairs to roadside ditches located city-wide; and complete associated appurtenances. These activities will meet low to moderate income national objective.

Environmental Assessment: UNDERWAY

Environmental Reviews: None

Activity Attributes: None

Activity Supporting Documents:

Document HP_SUR_C133_PinehurstLMI_SI.pdf



Grantee Activity Number: INF_HMID_LMI_20-065-037-C118_Brookside

Activity Title: Street Improvements

Activity Type:

Construction/reconstruction of streets

Project Number:

0006

Projected Start Date:

11/25/2019

Project Draw Block by HUD:

Not Blocked

Activity Draw Block by HUD:

Not Blocked

Block Drawdown By Grantee:

Not Blocked

National Objective:

Low/Mod: Benefit to low- and moderate-income persons/families

Activity Status:

Under Way

Project Title:

Local Infrastructure Program

Projected End Date:

05/31/2025

Project Draw Block Date by HUD:

08/18/2026 by Steven Edwards

Activity Draw Block Date by HUD:

Total Budget:

Grant Number Total Budget Most Impacted and Distressed Budget

B-17-DM-48-0001 \$ 1,000,629.00 \$ 1,000,629.00

B-18-DP-48-0001 \$ 0.00 \$ 0.00

<u>Total:</u> **\$ 1,000,629.00 \$ 1,000,629.00**

Other Funds: \$ 0.00

Total: \$ 1,000,629.00

Benefit Report Type:

Area Benefit (Survey)

Ancillary Activities

Responsible Organization	Grant Number	Activity Type	Project #	RLF	Activity #	Activity Title	PIA Name	Primary
City of Plum Grove	P-17-TX-48- HIM1	Construction/rec onstruction of streets	0006		INF_HMID_LMI_20- 065-117- C378_PlumGrove	Street Improvements		
Liverpool, city of	P-17-TX-48- HIM1	Construction/rec onstruction of streets	0006		INF_HMID_LMI_20- 065-043- C129_Liverpool	Street Improvements		
Woodsboro, City of	P-17-TX-48- HIM1	Construction/rec onstruction of streets	0006		INF_HMID_LMI_20- 065-070- C196_Woodsboro	Street Improvements		
Refugio, Town of	P-17-TX-48- HIM1	Construction/rec onstruction	0006		INF_HMID_LMI_20- 065-057-	Street Improvements		



Responsible Organization	Grant Number	Activity Type	Project #	RLF	Activity #	Activity Title	PIA Name	Primary
Refugio, Town of	P-17-TX-48- HIM1	of streets	0006		C169_Refugio_SI	Street Improvements		
East Bernard City Hall	P-17-TX-48- HIM1	Construction/rec onstruction of streets	0006		INF_HMID_LMI_20- 065-022- C079_EastBernard	Street Improvements		
Nome	P-17-TX-48- HIM1	Construction/rec onstruction of streets	0006		INF_HMID_LMI_20- 065-027- C092_Nome	Street Improvements		
TAFT, CITY OF	P-17-TX-48- HIM1	Construction/rec onstruction of streets	0006		INF_HMID_LMI_20- 065-097-C269_Taft	Street Improvements		
Aransas, County Of	P-17-TX-48- HIM1	Construction/rec onstruction of streets	0006		INF_HMID_LMI_20- 065-098- C270_AransasCoun ty_SI	Street Improvements		
Hardin, County of	P-17-TX-48- HIM1	Construction/rec onstruction of streets	0006		INF_HMID_LMI_20- 065-145- C857_HardinCounty _SI	Street Improvements		
Patton Village, City of	P-17-TX-48- HIM1	Construction/rec onstruction of streets	0006		INF_HMID_LMI_20- 065-082- C235_PattonVillage	Street Improvements		
City of Galveston	P-17-TX-48- HIM1	Construction/rec onstruction of streets	0006		INF_HMID_LMI_20- 065-001- B947_Galveston	Street Improvements		
Liberty, County of	P-17-TX-48- HIM1	Construction/rec onstruction of streets	0006		INF_HMID_LMI_20- 065-095- C264_LibertyCounty	Street Improvements		
Santa Fe	P-17-TX-48- HIM1	Construction/rec onstruction of streets	0006		INF_HMID_LMI_20- 065-026- C093_SantaFe_SI	Street Improvements		
Port Lavaca	P-17-TX-48- HIM1	Construction/rec onstruction of streets	0006		INF_HMID_LMI_20- 065-071- C198_PortLavaca_ SI	Street Improvements		
Vidor	P-17-TX-48- HIM1	Construction/rec onstruction of streets	0006		INF_HMID_LMI_20- 065-120- C407_Vidor_SI	Street Improvements		
Silsbee	P-17-TX-48- HIM1	Construction/rec onstruction of streets	0006		INF_HMID_LMI_20- 065-102- C275_Silsbee_SI	Street Improvements		
Refugio County	P-17-TX-48- HIM1	Construction/rec onstruction of streets	0006		INF_HMID_LMI_20- 065-110- C306_RefugioCount y_SI	Street Improvements		
San Jacinto County	P-17-TX-48- HIM1	Construction/rec onstruction of streets	0006		INF_HMID_LMI_20- 065-093- C261_SanJacintoC ounty	Street Improvements		
Nueces County	P-17-TX-48- HIM1	Construction/rec onstruction of streets	0006		INF_HMID_LMI_20- 065-091- C254_NuecesCount y_SI	Street Improvements		
Tyler County	P-17-TX-48- HIM1	Construction/rec onstruction of streets	0006		INF_HMID_LMI_20- 065-087- C248_TylerCounty_ SI	Street Improvements		
Newton County	P-17-TX-48- HIM1	Construction/rec onstruction of streets	0006		INF_HMID_LMI_20- 065-101- C274_NewtonCount	Street Improvements		
Fulton	P-17-TX-48- HIM1	Construction/rec onstruction of streets	0006		INF_HMID_LMI_20- 065-054- C164_Fulton_SI	Street Improvements		
Victoria County	P-17-TX-48- HIM1	Construction/rec onstruction of streets	0006		INF_HMID_LMI_20- 065-094- C262_VictoriaCount y_SI	Street Improvements		



Responsible Organization	Grant Number	Activity Type	Project #	RLF	Activity #	Activity Title	PIA Name	Primary
Polk County	P-17-TX-48- HIM1	Construction/rec onstruction of streets	0006		INF_HMID_LMI_20- 065-018- C064_PolkCounty	Street Improvements		
CITY OF WEST ORANGE	P-17-TX-48- HIM1	Construction/rec onstruction of streets	0006		INF_HMID_LMI_20- 065-119- C390_WestOrange_ SI	Street Improvements		
Pinehurst	P-17-TX-48- HIM1	Construction/rec onstruction of streets	0006		INF_HMID_LMI_20- 065-034- C113_Pinehurst_SI	Street Improvements		
Jasper County	P-17-TX-48- HIM1	Construction/rec onstruction of streets	0006		INF_HMID_LMI_20- 065-013- C049_JasperCounty	Street Improvements		
Matagorda County	P-17-TX-48- HIM1	Construction/rec onstruction of streets	0006		INF_HMID_LMI_20- 065-123- C430_MatagordaCo unty_SI	Street Improvements		
China	P-17-TX-48- HIM1	Construction/rec onstruction of streets	0006		INF_HMID_LMI_20- 065-049- C156_China	Street Improvements		
Kountze	P-17-TX-48- HIM1	Construction/rec onstruction of streets	0006		INF_HMID_LMI_20- 065-152- C921_Kountze_SI	Street Improvements		
Bayside	P-17-TX-48- HIM1	Construction/rec onstruction of streets	0006		INF_HMID_LMI_20- 065-068- C194_Bayside	Street Improvements		
Waller County	P-17-TX-48- HIM1	Construction/rec onstruction of streets	0006		INF_HMID_LMI_20- 065-062- C180_WallerCounty	Street Improvements		
Groves	P-17-TX-48- HIM1	Construction/rec onstruction of streets	0006		INF_HMID_LMI_20- 065-039- C120_Groves_SI	Street Improvements		
Texas General Land Office	P-17-TX-48- HIM1	Construction/rec onstruction of streets	0006		INF_HMID_LMI_Gr anteeSupport[H5b]_ SI	Infrastructure Grantee Support for Subrecipient HMID LMI Street Improvement Activities		Y
Drainated Danafield		1		1	Total	_	Mad	

Projected BeneficiariesTotalLowModLow/Mod%# of Persons2651293461.51

Projected Accomplishments

of Linear feet of Public Improvement

8960

Proposed budgets for organizations carrying out Activity:

Responsible OrganizationOrganization TypeProposed BudgetCITY OF BROOKSIDE VILLAGELocal Government\$ 1,000,629.00

Location Description:

Construction shall take place in the City of Brookside at Woody Drive, Isla Street, Lila Street, and Ella Street.

Activity Description:

The City of Brookside shall repair and reconstruct the driving surface, sub-grade, and road base by milling, applying asphalt, and striping of several streets with incidental repairs to roadside ditches located city-wide and



complete all associated appurtenances. These activities will meet low to moderate income national objective.

Environmental Assessment: UNDERWAY

Environmental Reviews: None

Activity Attributes: None

Activity Supporting Documents:

Document HP_SUR_C118_BrooksideVillage.pdf



Grantee Activity Number: INF_HMID_LMI_20-065-038-

C119 Brookshire F&D

Activity Title: Flood and Drainage Facilities

Activity Type:

Rehabilitation/reconstruction of a public improvement

Project Number:

0006

Projected Start Date:

12/02/2019

Project Draw Block by HUD:

Not Blocked

Activity Draw Block by HUD:

Not Blocked

Block Drawdown By Grantee:

Not Blocked

National Objective:

Low/Mod: Benefit to low- and moderate-income persons/families

Activity Status:

Under Way

Project Title:

Local Infrastructure Program

Projected End Date:

04/30/2026

Project Draw Block Date by HUD:

08/18/2026 by Steven Edwards

Activity Draw Block Date by HUD:

Total Budget:

Grant Number Total Budget Most Impacted and Distressed Budget

B-17-DM-48-0001 \$ 186,007.45 \$ 186,007.45

B-18-DP-48-0001 \$ 0.00 \$ 0.00

<u>Total:</u> **\$ 186,007.45 \$ 186,007.45**

Other Funds: \$ 0.00

Total: \$ 186,007.45

Benefit Report Type:

Area Benefit (Survey)

Ancillary Activities

None

 Projected Beneficiaries
 Total
 Low
 Mod
 Low/Mod%

 # of Persons
 4785
 2475
 1115
 75.03

Projected Accomplishments Total

of Elevated Structures

of Linear feet of Public Improvement 744



Responsible Organization

Organization Type

Proposed Budget

Brookshire, City of Local Government

\$ 186,007.45

Location Description:

Construction shall take place in the City of Brookshire at Fifth Street, South Street Wingwall, South Street, and Fourth Street. This project constitutes a city-wide benefit to the persons of City of Brookshire.

Activity Description:

The City of Brookshire shall repair culvert inlet boxes; install wingwall, cement stabilization, and reinforced concrete pipe with associated pavement repair; and complete associated appurtenances. These activities will meet low to moderate income national objective.

Environmental Assessment: COMPLETED

Environmental Reviews: None

Activity Attributes: None

Activity Supporting Documents:

Document HP_LMISD_C119_Brookshire.pdf



Grantee Activity Number: INF_HMID_LMI_20-065-038-

C119_Brookshire_SI

Activity Title: Street Improvements

Activity Type:

Construction/reconstruction of streets

Project Number:

0006

Projected Start Date:

12/02/2019

Project Draw Block by HUD:

Not Blocked

Activity Draw Block by HUD:

Not Blocked

Block Drawdown By Grantee:

Not Blocked

National Objective:

Low/Mod: Benefit to low- and moderate-income persons/families

Activity Status:

Under Way

Project Title:

Local Infrastructure Program

Projected End Date:

04/30/2026

Project Draw Block Date by HUD:

08/18/2026 by Steven Edwards

Activity Draw Block Date by HUD:

Total Budget:

Grant Number Total Budget Most Impacted and Distressed Budget

B-17-DM-48-0001 \$ 65,774.55 \$ 65,774.55

B-18-DP-48-0001 \$ 0.00 \$ 0.00

<u>Total:</u> \$ 65,774.55 \$ 65,774.55

Other Funds: \$ 0.00

Total: \$ 65,774.55

Benefit Report Type:

Area Benefit (Survey)

Ancillary Activities

Responsible Organization	Grant Number	Activity Type	Project #	RLF	Activity #	Activity Title	PIA Name	Primary
Todd Mission, City of	P-17-TX-48- HIM1	Construction/rec onstruction of streets	0006		INF_SMID_LMI_20- 065-059- C171_ToddMission _SI	Street		
Goliad, County of	P-17-TX-48- HIM1	Construction/rec onstruction of streets	0006		INF_SMID_LMI_20- 065-099- C271_GoliadCounty _SI	Street		
Goliad, City Of	P-17-TX-48- HIM1	Construction/rec onstruction	0006		INF_SMID_LMI_20- 065-012-	Street Improvements		



Responsible Organization	Grant Number	Activity Type	Project #	RLF	Activity #	Activity Title	PIA Name	Primary
Goliad, City Of	P-17-TX-48- HIM1	of streets	0006		C039_Goliad	Street Improvements		
Austin County	P-17-TX-48- HIM1	Construction/rec onstruction of streets	0006		INF_SMID_LMI_20- 065-065- C184_AustinCounty	Street Improvements		
Yorktown, City of	P-17-TX-48- HIM1	Construction/rec onstruction of streets	0006		INF_SMID_LMI_20- 065-074- C201_Yorktown	Street Improvements		
YOAKUM, CITY OF	P-17-TX-48- HIM1	Construction/rec onstruction of streets	0006		INF_SMID_LMI_20- 065-085- C246_Yoakum_SI	Street Improvements		
Cuero, City of	P-17-TX-48- HIM1	Construction/rec onstruction of streets	0006		INF_SMID_LMI_20- 065-063- C181_Cuero_SI	Street Improvements		
Jackson, County of	P-17-TX-48- HIM1	Construction/rec onstruction of streets	0006		INF_SMID_LMI_20- 065-096- C267_JacksonCoun ty	Street Improvements		
Point Comfort City Hall	P-17-TX-48- HIM1	Construction/rec onstruction of streets	0006		INF_SMID_LMI_20- 065-076- C218_PointComfort SI	Street Improvements		
Smiley, City of	P-17-TX-48- HIM1	Construction/rec onstruction of streets	0006		INF_SMID_LMI_20- 065-044- C130_Smiley	Street Improvements		
Walker County	P-17-TX-48- HIM1	Construction/rec onstruction of streets	0006		INF_SMID_LMI_20- 065-104- C279_WalkerCount y	Street Improvements		
Palacios	P-17-TX-48- HIM1	Construction/rec onstruction of streets	0006		INF_SMID_LMI_20- 065-108- C295_Palacios	Street Improvements		
Texas General Land Office	P-17-TX-48- HIM1	Construction/rec onstruction of streets	0006		INF_SMID_LMI_Gra nteeSupport[H5b]_S I	Infrastructure Grantee Support for Subrecipient SMID LMI Street Improvement Activities		Y

 Projected Beneficiaries
 Total
 Low
 Mod
 Low/Mod%

 # of Persons
 4785
 2475
 1115
 75.03

Projected Accomplishments

Total

of Linear feet of Public Improvement

510

Proposed budgets for organizations carrying out Activity:

Responsible Organization

Organization Type

Proposed Budget

Brookshire, City of Local Government

\$ 65,774.55

Location Description:

Construction shall take place in the City of Brookshire at First Street and Intersection - Stallknecht Road and Depot Street. This project constitutes a city-wide benefit to the persons of City of Brookshire.

Activity Description:

The City of Brookshire shall repair and reconstruct the driving surface, sub-grade, and road base by milling, applying asphalt, and striping of several streets with incidental repairs to roadside ditches located city-wide and complete all associated appurtenances. These activities will meet low to moderate income national objective.



Environmental Assessment: COMPLETED

Environmental Reviews: None

Activity Attributes: None

Activity Supporting Documents:

Document HP_LMISD_C119_Brookshire.pdf



Grantee Activity Number: INF_HMID_LMI_20-065-039-C120_Groves_SI

Activity Title: Street Improvements

Activity Type:

Construction/reconstruction of streets

Project Number:

0006

Projected Start Date:

12/27/2019

Project Draw Block by HUD:

Not Blocked

Activity Draw Block by HUD:

Not Blocked

Block Drawdown By Grantee:

Not Blocked

National Objective:

Low/Mod: Benefit to low- and moderate-income persons/families

Activity Status:

Under Way

Project Title:

Local Infrastructure Program

Projected End Date:

01/31/2025

Project Draw Block Date by HUD:

08/18/2026 by Steven Edwards

Activity Draw Block Date by HUD:

Total Budget:

Grant Number Total Budget Most Impacted and Distressed Budget

B-17-DM-48-0001 \$ 822,860.80 \$ 822,860.80

B-18-DP-48-0001 \$ 0.00 \$ 0.00

<u>Total:</u> **\$822,860.80 \$822,860.80**

Other Funds: \$ 0.00

Total: \$ 822,860.80

Benefit Report Type:

Area Benefit (Survey)

Ancillary Activities

Responsible Organization	Grant Number	Activity Type	Project #	RLF	Activity #	Activity Title	PIA Name	Primary
City of Plum Grove	P-17-TX-48- HIM1	Construction/rec onstruction of streets	0006		INF_HMID_LMI_20- 065-117- C378_PlumGrove	Street Improvements		
Liverpool, city of	P-17-TX-48- HIM1	Construction/rec onstruction of streets	0006		INF_HMID_LMI_20- 065-043- C129_Liverpool	Street Improvements		
Woodsboro, City of	P-17-TX-48- HIM1	Construction/rec onstruction of streets	0006		INF_HMID_LMI_20- 065-070- C196_Woodsboro	Street Improvements		
Refugio, Town of	P-17-TX-48- HIM1	Construction/rec onstruction	0006		INF_HMID_LMI_20- 065-057-	Street Improvements		



Responsible Organization	Grant Number	Activity Type	Project #	RLF	Activity #	Activity Title	PIA Name	Primary
Refugio, Town of	P-17-TX-48- HIM1	of streets	0006		C169_Refugio_SI	Street Improvements		
East Bernard City Hall	P-17-TX-48- HIM1	Construction/rec onstruction of streets	0006		INF_HMID_LMI_20- 065-022- C079_EastBernard	Street Improvements		
Nome	P-17-TX-48- HIM1	Construction/rec onstruction of streets	0006		INF_HMID_LMI_20- 065-027- C092_Nome	Street Improvements		
TAFT, CITY OF	P-17-TX-48- HIM1	Construction/rec onstruction of streets	0006		INF_HMID_LMI_20- 065-097-C269_Taft	Street Improvements		
Aransas, County Of	P-17-TX-48- HIM1	Construction/rec onstruction of streets	0006		INF_HMID_LMI_20- 065-098- C270_AransasCoun ty_SI	Street Improvements		
Hardin, County of	P-17-TX-48- HIM1	Construction/rec onstruction of streets	0006		INF_HMID_LMI_20- 065-145- C857_HardinCounty _SI	Street Improvements		
Patton Village, City of	P-17-TX-48- HIM1	Construction/rec onstruction of streets	0006		INF_HMID_LMI_20- 065-082- C235_PattonVillage	Street Improvements		
City of Galveston	P-17-TX-48- HIM1	Construction/rec onstruction of streets	0006		INF_HMID_LMI_20- 065-001- B947_Galveston	Street Improvements		
Liberty, County of	P-17-TX-48- HIM1	Construction/rec onstruction of streets	0006		INF_HMID_LMI_20- 065-095- C264_LibertyCounty	Street Improvements		
CITY OF BROOKSIDE VILLAGE	P-17-TX-48- HIM1	Construction/rec onstruction of streets	0006		INF_HMID_LMI_20- 065-037- C118_Brookside	Street Improvements		
Santa Fe	P-17-TX-48- HIM1	Construction/rec onstruction of streets	0006		INF_HMID_LMI_20- 065-026- C093_SantaFe_SI	Street Improvements		
Port Lavaca	P-17-TX-48- HIM1	Construction/rec onstruction of streets	0006		INF_HMID_LMI_20- 065-071- C198_PortLavaca_ SI	Street Improvements		
Vidor	P-17-TX-48- HIM1	Construction/rec onstruction of streets	0006		INF_HMID_LMI_20- 065-120- C407_Vidor_SI	Street Improvements		
Silsbee	P-17-TX-48- HIM1	Construction/rec onstruction of streets	0006		INF_HMID_LMI_20- 065-102- C275_Silsbee_SI	Street Improvements		
Refugio County	P-17-TX-48- HIM1	Construction/rec onstruction of streets	0006		INF_HMID_LMI_20- 065-110- C306_RefugioCount y_SI	Street Improvements		
San Jacinto County	P-17-TX-48- HIM1	Construction/rec onstruction of streets	0006		INF_HMID_LMI_20- 065-093- C261_SanJacintoC ounty	Street Improvements		
Nueces County	P-17-TX-48- HIM1	Construction/rec onstruction of streets	0006		INF_HMID_LMI_20- 065-091- C254_NuecesCount y SI	Street Improvements		
Tyler County	P-17-TX-48- HIM1	Construction/rec onstruction of streets	0006		y_SI INF_HMID_LMI_20- 065-087- C248_TylerCounty_ SI	Street Improvements		
Newton County	P-17-TX-48- HIM1	Construction/rec onstruction of streets	0006		INF_HMID_LMI_20- 065-101- C274_NewtonCount y	Street Improvements		
Fulton	P-17-TX-48- HIM1	Construction/rec onstruction of streets	0006		INF_HMID_LMI_20- 065-054- C164_Fulton_SI	Street Improvements		
Victoria County	P-17-TX-48- HIM1	Construction/rec onstruction	0006		INF_HMID_LMI_20- 065-094-	Street Improvements		



Responsible Organization	Grant Number	Activity Type	Project #	RLF	Activity #	Activity Title	PIA Name	Primary
Victoria County	P-17-TX-48- HIM1	of streets	0006		C262_VictoriaCount y_SI	Street Improvements		
Polk County	P-17-TX-48- HIM1	Construction/rec onstruction of streets	0006		INF_HMID_LMI_20- 065-018- C064_PolkCounty	Street Improvements		
CITY OF WEST ORANGE	P-17-TX-48- HIM1	Construction/rec onstruction of streets	0006		INF_HMID_LMI_20- 065-119- C390_WestOrange_ SI	Street Improvements		
Pinehurst	P-17-TX-48- HIM1	Construction/rec onstruction of streets	0006		INF_HMID_LMI_20- 065-034- C113_Pinehurst_SI	Street Improvements		
Jasper County	P-17-TX-48- HIM1	Construction/rec onstruction of streets	0006		INF_HMID_LMI_20- 065-013- C049_JasperCounty	Street Improvements		
Matagorda County	P-17-TX-48- HIM1	Construction/rec onstruction of streets	0006		INF_HMID_LMI_20- 065-123- C430_MatagordaCo unty_SI	Street Improvements		
China	P-17-TX-48- HIM1	Construction/rec onstruction of streets	0006		INF_HMID_LMI_20- 065-049- C156_China	Street Improvements		
Kountze	P-17-TX-48- HIM1	Construction/rec onstruction of streets	0006		INF_HMID_LMI_20- 065-152- C921_Kountze_SI	Street Improvements		
Bayside	P-17-TX-48- HIM1	Construction/rec onstruction of streets	0006		INF_HMID_LMI_20- 065-068- C194_Bayside	Street Improvements		
Waller County	P-17-TX-48- HIM1	Construction/rec onstruction of streets	0006		INF_HMID_LMI_20- 065-062- C180_WallerCounty	Street Improvements		
Texas General Land Office	P-17-TX-48- HIM1	Construction/rec onstruction of streets	0006		INF_HMID_LMI_Gr anteeSupport[H5b]_ SI	Infrastructure Grantee Support for Subrecipient HMID LMI Street Improvement Activities		Y

Projected BeneficiariesTotalLowModLow/Mod%# of Persons34519255.65

Projected Accomplishments

of Linear feet of Public Improvement

6613

Proposed budgets for organizations carrying out Activity:

Responsible OrganizationOrganization TypeProposed BudgetGrovesUnknown\$ 822,860.80

Location Description:

Construction shall take place in the City of Groves at Pearl Street, Dave Street, East Drive, Curt Drive and Orange Acres.

Activity Description:

The City of Groves shall rework existing base, add additional flexible base, install two-course surface treatment, adjust water valve boxes and manhole tops, and complete all associated appurtenances. These activities will



meet low to moderate income national objective.

Environmental Assessment: UNDERWAY

Environmental Reviews: None

Activity Attributes: None

Activity Supporting Documents:

Document HP_SUR_C273_GrimesCountyLMI.pdf



Grantee Activity Number: INF_HMID_LMI_20-065-040-C121_Woodloch

Activity Title: Sewer Facilities

Activity Type:

Construction/reconstruction of water/sewer lines or systems

Project Number:

0006

Projected Start Date:

11/27/2019

Project Draw Block by HUD:

Not Blocked

Activity Draw Block by HUD:

Not Blocked

Block Drawdown By Grantee:

Not Blocked

National Objective:

Low/Mod: Benefit to low- and moderate-income persons/families

Activity Status:

Under Way

Project Title:

Local Infrastructure Program

Projected End Date:

03/30/2025

Project Draw Block Date by HUD:

08/18/2026 by Steven Edwards

Activity Draw Block Date by HUD:

Total Budget:

Grant Number Total Budget Most Impacted and Distressed Budget

B-17-DM-48-0001 \$ 251,083.00 \$ 251,083.00

B-18-DP-48-0001 \$ 0.00 \$ 0.00

<u>Total:</u> **\$ 251,083.00 \$ 251,083.00**

Other Funds: \$ 0.00

Total: \$ 251,083.00

Benefit Report Type:

Area Benefit (Survey)

Ancillary Activities

None

Projected Beneficiaries Total Low Mod Low/Mod%

of Persons 689 187 222 59.36

Projected Accomplishments Total

of public facilities 2



Responsible Organization

Organization Type

Proposed Budget

Woodloch Local Government

\$ 251,083.00

Location Description:

Construction shall take place in the Town of Woodloch at City Wastewater Treatment Plant and Lift Station. Service area includes persons in the City of Woodloch and the surrounding area outside the City limits.

Activity Description:

The Town of Woodloch shall raise the top of the wet well and controls for the treatment plant, install a new bar screen at the headworks, install a new standby generator, rehabilitate and repair on-site lift station, and complete associated appurtenances. These activities will meet low to moderate income national objective.

Environmental Assessment: UNDERWAY

Environmental Reviews: None

Activity Attributes: None

Activity Supporting Documents:

Document HP_SURLMISD_C121_Woodloch.pdf



Grantee Activity Number: INF_HMID_LMI_20-065-042-

C128 Hitchcock F&D

Activity Title: Flood and Drainage Facilities

Activity Type:

Rehabilitation/reconstruction of a public improvement

Project Number:

0006

Projected Start Date:

12/08/2019

Project Draw Block by HUD:

Not Blocked

Activity Draw Block by HUD:

Not Blocked

Block Drawdown By Grantee:

Not Blocked

National Objective:

Low/Mod: Benefit to low- and moderate-income persons/families

Activity Status:

Completed

Project Title:

Local Infrastructure Program

Projected End Date:

02/28/2024

Project Draw Block Date by HUD:

08/18/2026 by Steven Edwards

Activity Draw Block Date by HUD:

Total Budget:

Grant Number Total Budget Most Impacted and Distressed Budget

B-17-DM-48-0001 \$ 458,761.51 \$ 458,761.51

B-18-DP-48-0001 \$ 0.00 \$ 0.00

<u>Total:</u> **\$ 458,761.51 \$ 458,761.51**

Other Funds: \$ 0.00

Total: \$ 458,761.51

Benefit Report Type:

Area Benefit (Survey)

Ancillary Activities

None

Projected BeneficiariesTotalLowModLow/Mod%# of Persons73252575141554.47

Projected Accomplishments Total

of Elevated Structures

of Linear feet of Public Improvement 4763



Responsible Organization

Organization Type

Unknown

Proposed Budget

Hitchcock

\$ 458,761.51

Location Description:

Construction shall take place in the City of Hitchcock at 2nd Street/redfish Drive Drainage Area and Hacker and Caldwell Outfall. This project constitutes a city-wide benefit to the persons of City of Hitchcock.

Activity Description:

The City of Hitchcock shall replace storm sewer culverts, regrade roadside ditches, install outfall ditches with associated pavement repair, and complete associated appurtenances. These activities will meet low to moderate income national objective.

Environmental Assessment: COMPLETED

Environmental Reviews: None

Activity Attributes: None

Activity Supporting Documents:

Document HP_LMISD_C128_HitchcockLMI_FD.pdf



Grantee Activity Number: INF_HMID_LMI_20-065-042-

C128_Hitchcock_SF

Activity Title: Sewer Facilities

Activity Type:

Construction/reconstruction of water/sewer lines or systems

Project Number:

0006

Projected Start Date:

12/08/2019

Project Draw Block by HUD:

Not Blocked

Activity Draw Block by HUD:

Not Blocked

Block Drawdown By Grantee:

Not Blocked

National Objective:

Low/Mod: Benefit to low- and moderate-income persons/families

Activity Status:

Completed

Project Title:

Local Infrastructure Program

Projected End Date:

02/28/2024

Project Draw Block Date by HUD:

08/18/2026 by Steven Edwards

Activity Draw Block Date by HUD:

Total Budget:

Grant Number Total Budget Most Impacted and Distressed Budget

B-17-DM-48-0001 \$ 1,005,871.30 \$ 1,005,871.30

B-18-DP-48-0001 \$ 0.00 \$ 0.00

<u>Total:</u> **\$ 1,005,871.30 \$ 1,005,871.30**

Other Funds: \$ 0.00

Total: \$ 1,005,871.30

Benefit Report Type:

Area Benefit (Survey)

Ancillary Activities

None

Projected Beneficiaries Total Low Mod Low/Mod%

of Persons 7325 2575 1415 54.47

Projected Accomplishments Total

of Targeted Section 3 Labor Hours

of Section 3 Labor Hours



of Total Labor Hours

Activity funds eligible for DREF (Ike Only)

of Linear miles of Public Improvement

of Linear feet of Public Improvement

of public facilities

11422

Proposed budgets for organizations carrying out Activity:

Responsible OrganizationOrganization TypeProposed BudgetHitchcockUnknown\$ 1,005,871.30

Location Description:

Construction shall take place in the City of Hitchcock at Schiro Road, Second Street, Blimp Base Blvd., Avenue D, Speaker Street, Alley between Speaker and Backstrom, 5th Street, 10' Utility Easement between Sycamore Dr and Cedar Dr, 10' Utility Easement between Cedar Dr and Maple Dr, 10' Utility Easement 265' south of Neville Rd, and 10' Utility Easement 110' south of Oak Dr. This project constitutes a city-wide benefit to the persons of City of Hitchcock.

Activity Description:

The City of Hitchcock shall install sewer lines, rehabilitate existing brick manholes, replace pavement, and complete associated appurtenances. These activities will meet low to moderate income national objective.

Environmental Assessment: COMPLETED

Environmental Reviews: None

Activity Attributes: None

Activity Supporting Documents:

Document HP_LMISD_C128_HitchcockLMI_SF.pdf



Grantee Activity Number: INF_HMID_LMI_20-065-043-C129_Liverpool

Activity Title: Street Improvements

Activity Type:

Construction/reconstruction of streets

Project Number:

0006

Projected Start Date:

12/08/2019

Project Draw Block by HUD:

Not Blocked

Activity Draw Block by HUD:

Not Blocked

Block Drawdown By Grantee:

Not Blocked

National Objective:

Low/Mod: Benefit to low- and moderate-income persons/families

Activity Status:

Under Way

Project Title:

Local Infrastructure Program

Projected End Date:

02/29/2024

Project Draw Block Date by HUD:

08/18/2026 by Steven Edwards

Activity Draw Block Date by HUD:

Total Budget:

Grant Number Total Budget Most Impacted and Distressed Budget

B-17-DM-48-0001 \$ 193,761.00 \$ 193,761.00

B-18-DP-48-0001 \$ 0.00 \$ 0.00

<u>Total:</u> **\$ 193,761.00 \$ 193,761.00**

Other Funds: \$ 0.00

Total: \$ 193,761.00

Benefit Report Type:

Area Benefit (Survey)

Ancillary Activities

Responsible Organization	Grant Number	Activity Type	Project #	RLF	Activity #	Activity Title	PIA Name	Primary
City of Plum Grove	P-17-TX-48- HIM1	Construction/rec onstruction of streets	0006		INF_HMID_LMI_20- 065-117- C378_PlumGrove	Street Improvements		
Woodsboro, City of	P-17-TX-48- HIM1	Construction/rec onstruction of streets	0006		INF_HMID_LMI_20- 065-070- C196_Woodsboro	Street Improvements		
Refugio, Town of	P-17-TX-48- HIM1	Construction/rec onstruction of streets	0006		INF_HMID_LMI_20- 065-057- C169_Refugio_SI	Street Improvements		
East Bernard City Hall	P-17-TX-48- HIM1	Construction/rec onstruction	0006		INF_HMID_LMI_20- 065-022-	Street Improvements		



Responsible Organization	Grant Number	Activity Type	Project #	RLF	Activity #	Activity Title	PIA Name	Primary
East Bernard City Hall	P-17-TX-48- HIM1	of streets	0006		C079_EastBernard	Street Improvements		
Nome	P-17-TX-48- HIM1	Construction/rec onstruction of streets	0006		INF_HMID_LMI_20- 065-027- C092_Nome	Street Improvements		
TAFT, CITY OF	P-17-TX-48- HIM1	Construction/rec onstruction of streets	0006		INF_HMID_LMI_20- 065-097-C269_Taft	Street Improvements		
Aransas, County Of	P-17-TX-48- HIM1	Construction/rec onstruction of streets	0006		INF_HMID_LMI_20- 065-098- C270_AransasCoun ty_SI	Street Improvements		
Hardin, County of	P-17-TX-48- HIM1	Construction/rec onstruction of streets	0006		INF_HMID_LMI_20- 065-145- C857_HardinCounty _SI	Street Improvements		
Patton Village, City of	P-17-TX-48- HIM1	Construction/rec onstruction of streets	0006		INF_HMID_LMI_20- 065-082- C235_PattonVillage	Street Improvements		
City of Galveston	P-17-TX-48- HIM1	Construction/rec onstruction of streets	0006		INF_HMID_LMI_20- 065-001- B947_Galveston	Street Improvements		
Liberty, County of	P-17-TX-48- HIM1	Construction/rec onstruction of streets	0006		INF_HMID_LMI_20- 065-095- C264_LibertyCounty	Street Improvements		
CITY OF BROOKSIDE VILLAGE	P-17-TX-48- HIM1	Construction/rec onstruction of streets	0006		INF_HMID_LMI_20- 065-037- C118 Brookside	Street Improvements		
Santa Fe	P-17-TX-48- HIM1	Construction/rec onstruction of streets	0006		INF_HMID_LMI_20- 065-026- C093_SantaFe_SI	Street Improvements		
Port Lavaca	P-17-TX-48- HIM1	Construction/rec onstruction of streets	0006		INF_HMID_LMI_20- 065-071- C198_PortLavaca_ SI	Street Improvements		
Vidor	P-17-TX-48- HIM1	Construction/rec onstruction of streets	0006		INF_HMID_LMI_20- 065-120- C407 Vidor SI	Street Improvements		
Silsbee	P-17-TX-48- HIM1	Construction/rec onstruction of streets	0006		INF_HMID_LMI_20- 065-102- C275_Silsbee_SI	Street Improvements		
Refugio County	P-17-TX-48- HIM1	Construction/rec onstruction of streets	0006		INF_HMID_LMI_20- 065-110- C306_RefugioCount y_SI	Street Improvements		
San Jacinto County	P-17-TX-48- HIM1	Construction/rec onstruction of streets	0006		INF_HMID_LMI_20- 065-093- C261_SanJacintoC ounty	Street Improvements		
Nueces County	P-17-TX-48- HIM1	Construction/rec onstruction of streets	0006		INF_HMID_LMI_20- 065-091- C254_NuecesCount y_SI	Street Improvements		
Tyler County	P-17-TX-48- HIM1	Construction/rec onstruction of streets	0006		INF_HMID_LMI_20- 065-087- C248_TylerCounty_ SI	Street Improvements		
Newton County	P-17-TX-48- HIM1	Construction/rec onstruction of streets	0006		INF_HMID_LMI_20- 065-101- C274_NewtonCount v	Street Improvements		
Fulton	P-17-TX-48- HIM1	Construction/rec onstruction of streets	0006		INF_HMID_LMI_20- 065-054- C164_Fulton_SI	Street Improvements		
Victoria County	P-17-TX-48- HIM1	Construction/rec onstruction of streets	0006		INF_HMID_LMI_20- 065-094- C262_VictoriaCount y_SI	Street Improvements		
Polk County	P-17-TX-48- HIM1	Construction/rec onstruction	0006		INF_HMID_LMI_20- 065-018-	Street Improvements		



Responsible Organization	Grant Number	Activity Type	Project #	RLF	Activity #	Activity Title	PIA Name	Primary
Polk County	P-17-TX-48- HIM1	of streets	0006		C064_PolkCounty	Street Improvements		
CITY OF WEST ORANGE	P-17-TX-48- HIM1	Construction/rec onstruction of streets	0006		INF_HMID_LMI_20- 065-119- C390_WestOrange_ SI	Street Improvements		
Pinehurst	P-17-TX-48- HIM1	Construction/rec onstruction of streets	0006		INF_HMID_LMI_20- 065-034- C113_Pinehurst_SI	Street Improvements		
Jasper County	P-17-TX-48- HIM1	Construction/rec onstruction of streets	0006		INF_HMID_LMI_20- 065-013- C049_JasperCounty	Street Improvements		
Matagorda County	P-17-TX-48- HIM1	Construction/rec onstruction of streets	0006		INF_HMID_LMI_20- 065-123- C430_MatagordaCo unty_SI	Street Improvements		
China	P-17-TX-48- HIM1	Construction/rec onstruction of streets	0006		INF_HMID_LMI_20- 065-049- C156 China	Street Improvements		
Kountze	P-17-TX-48- HIM1	Construction/rec onstruction of streets	0006		INF_HMID_LMI_20- 065-152- C921_Kountze_SI	Street Improvements		
Bayside	P-17-TX-48- HIM1	Construction/rec onstruction of streets	0006		INF_HMID_LMI_20- 065-068- C194_Bayside	Street Improvements		
Waller County	P-17-TX-48- HIM1	Construction/rec onstruction of streets	0006		INF_HMID_LMI_20- 065-062- C180_WallerCounty	Street Improvements		
Groves	P-17-TX-48- HIM1	Construction/rec onstruction of streets	0006		INF_HMID_LMI_20- 065-039- C120_Groves_SI	Street Improvements		
Texas General Land Office	P-17-TX-48- HIM1	Construction/rec onstruction of streets	0006			Infrastructure Grantee Support for Subrecipient HMID LMI Street Improvement Activities		Y

Projected BeneficiariesTotalLowModLow/Mod%# of Persons2331369.57

Projected Accomplishments

of Targeted Section 3 Labor Hours

of Section 3 Labor Hours

of Total Labor Hours

Activity funds eligible for DREF (Ike Only)

of Linear miles of Public Improvement

of Linear feet of Public Improvement

Total

1676

Proposed budgets for organizations carrying out Activity:

Responsible OrganizationOrganization TypeProposed BudgetLiverpool, city ofLocal Government\$ 193,761.00



Location Description:

Construction shall take place in the City of Liverpool at Avenue H.

Activity Description:

The City of Liverpool shall reconstruct and pave road, regrade and slope shoulders, and complete associated appurtenances. These activities will meet low to moderate income national objective.

Environmental Assessment: UNDERWAY

Environmental Reviews: None

Activity Attributes: None

Activity Supporting Documents:

Document HP_SUR_C129_LiverpoolLMI_SI.pdf



Grantee Activity Number: INF_HMID_LMI_20-065-045-

C131 HolidayLakes

Activity Title: Flood and Drainage Facilities

Activity Type:

Rehabilitation/reconstruction of a public improvement

Project Number:

0006

Projected Start Date:

12/13/2019

Project Draw Block by HUD:

Not Blocked

Activity Draw Block by HUD:

Not Blocked

Block Drawdown By Grantee:

Not Blocked

National Objective:

Low/Mod: Benefit to low- and moderate-income persons/families

Activity Status:

Under Way

Project Title:

Local Infrastructure Program

Projected End Date:

02/29/2024

Project Draw Block Date by HUD:

08/18/2026 by Steven Edwards

Activity Draw Block Date by HUD:

Total Budget:

Grant Number Total Budget Most Impacted and Distressed Budget

B-17-DM-48-0001 \$ 599,633.00 \$ 599,633.00

B-18-DP-48-0001 \$ 0.00 \$ 0.00

<u>Total:</u> **\$ 599,633.00 \$ 599,633.00**

Other Funds: \$ 0.00

Total: \$ 599,633.00

Benefit Report Type:

Area Benefit (Survey)

Ancillary Activities

None

Projected BeneficiariesTotalLowModLow/Mod%# of Persons95054528086.84

Projected Accomplishments Total

of Targeted Section 3 Labor Hours

of Section 3 Labor Hours

of Total Labor Hours

cubic feet of stormwater storage added

of Elevated Structures

Activity funds eligible for DREF (Ike Only)

of cable feet of public utility

of Linear miles of Public Improvement

of Linear feet of Public Improvement 3825

Proposed budgets for organizations carrying out Activity:

Holiday Lake, Town of Local Government \$599,633.00

Location Description:

Construction shall take place in the Town of Holiday Lakes at Casey Lane, Aniak Drive and Duffy Lane. This project constitutes a city-wide benefit to the persons of City of Holiday Lakes.

Activity Description:

The Town of Holiday Lakes shall install drainage pipes, regrade drainage ditches, restore street pavement, and complete associated appurtenances. These activities will meet low to moderate income national objective.

Environmental Assessment: UNDERWAY

Environmental Reviews: None

Activity Attributes: None

Activity Supporting Documents:

Document HP_LMISD_C131_HolidayLakesLMI.pdf



Grantee Activity Number: INF_HMID_LMI_20-065-046-C138_Rosenberg

Activity Title: Sewer Facilities

Activity Type:

Construction/reconstruction of water/sewer lines or systems

Project Number:

0006

Projected Start Date:

01/23/2020

Project Draw Block by HUD:

Not Blocked

Activity Draw Block by HUD:

Not Blocked

Block Drawdown By Grantee:

Not Blocked

National Objective:

Low/Mod: Benefit to low- and moderate-income persons/families

Activity Status:

Under Way

Project Title:

Local Infrastructure Program

Projected End Date:

02/29/2024

Project Draw Block Date by HUD:

08/18/2026 by Steven Edwards

Activity Draw Block Date by HUD:

Total Budget:

Grant Number Total Budget Most Impacted and Distressed Budget

B-17-DM-48-0001 \$ 299,736.00 \$ 299,736.00

B-18-DP-48-0001 \$ 0.00 \$ 0.00

<u>Total:</u> **\$299,736.00 \$299,736.00**

Other Funds: \$ 0.00

Total: \$ 299,736.00

Benefit Report Type:

Area Benefit (Survey)

Ancillary Activities

None

Projected BeneficiariesTotalLowModLow/Mod%# of Persons50251784.00

Projected Accomplishments

of public facilities

2



Responsible Organization

Organization Type

Proposed Budget

Rosenberg

Local Government

\$ 299,736.00

Location Description:

Construction shall take place in the City of Rosenberg at Lift Station No. 9 - 2311 Ave B and Lift Station No. 10 - 1911 Ave A.

Activity Description:

The City of Rosenberg shall provide improvements to Lift Stations No. 9 and No. 10, which will include the installation of elevated platforms to house new electrical controls and components and the completion of associated appurtenances. These activities will meet low to moderate income national objective.

Environmental Assessment: UNDERWAY

Environmental Reviews: None

Activity Attributes: None

Activity Supporting Documents:

Document HP_SUR_C138_Rosenberg.pdf



Grantee Activity Number: INF_HMID_LMI_20-065-048-C142_BayCity

Activity Title: Flood and Drainage Facilities

Activity Type:

Rehabilitation/reconstruction of a public improvement

Project Number:

0006

Projected Start Date:

02/10/2020

Project Draw Block by HUD:

Not Blocked

Activity Draw Block by HUD:

Not Blocked

Block Drawdown By Grantee:

Not Blocked

National Objective:

Low/Mod: Benefit to low- and moderate-income persons/families

Activity Status:

Under Way

Project Title:

Local Infrastructure Program

Projected End Date:

06/30/2024

Project Draw Block Date by HUD:

08/18/2026 by Steven Edwards

Activity Draw Block Date by HUD:

Total Budget:

Grant Number Total Budget Most Impacted and Distressed Budget

B-17-DM-48-0001 \$ 288,526.00 \$ 288,526.00

B-18-DP-48-0001 \$ 0.00 \$ 0.00

<u>Total:</u> **\$ 288,526.00 \$ 288,526.00**

Other Funds: \$ 0.00

Total: \$ 288,526.00

Benefit Report Type:

Area Benefit (Census)

Ancillary Activities

None

Projected Beneficiaries Total Low Mod Low/Mod%

of Persons 1930 1202 62.28

Projected Accomplishments Total

of Elevated Structures

LMI%: 52.93



Bay City Local Government \$ 288,526.00

Location Description:

Construction shall take place in the City of Bay City at Cottonwood Creek.

None

Activity Description:

Environmental Reviews:

The City of Bay City shall install one (1) Reinforced Galvanized Trash Screen, one (1) Trash Box Foundation Slab, one (1) SCADA Tower, Driveway, sidewalks, fencing and site security, and removal and disposal of existing grate; perform site work in accordance with the SWPPP; and complete associated appurtenances. These activities will meet low to moderate income national objective.

national objective.			
Environmental Assessment:	UNDERWAY		

Activity Attributes: None

Activity Supporting Documents:	None



Grantee Activity Number: INF_HMID_LMI_20-065-049-C156_China

Activity Title: Street Improvements

Activity Type:

Construction/reconstruction of streets

Project Number:

0006

Projected Start Date:

12/20/2019

Project Draw Block by HUD:

Not Blocked

Activity Draw Block by HUD:

Not Blocked

Block Drawdown By Grantee:

Not Blocked

National Objective:

Low/Mod: Benefit to low- and moderate-income persons/families

Activity Status:

Under Way

Project Title:

Local Infrastructure Program

Projected End Date:

02/29/2024

Project Draw Block Date by HUD:

08/18/2026 by Steven Edwards

Activity Draw Block Date by HUD:

Total Budget:

Grant Number Total Budget Most Impacted and Distressed Budget

B-17-DM-48-0001 \$ 202,925.65 \$ 202,925.65

B-18-DP-48-0001 \$ 0.00 \$ 0.00

<u>Total:</u> **\$ 202,925.65 \$ 202,925.65**

Other Funds: \$ 0.00

Total: \$ 202,925.65

Benefit Report Type:

Area Benefit (Census)

Ancillary Activities

Responsible Organization	Grant Number	Activity Type	Project #	RLF	Activity #	Activity Title	PIA Name	Primary
City of Plum Grove	P-17-TX-48- HIM1	Construction/rec onstruction of streets	0006		INF_HMID_LMI_20- 065-117- C378_PlumGrove	Street Improvements		
Liverpool, city of	P-17-TX-48- HIM1	Construction/rec onstruction of streets	0006		INF_HMID_LMI_20- 065-043- C129_Liverpool	Street Improvements		
Woodsboro, City of	P-17-TX-48- HIM1	Construction/rec onstruction of streets	0006		INF_HMID_LMI_20- 065-070- C196_Woodsboro	Street Improvements		
Refugio, Town of	P-17-TX-48- HIM1	Construction/rec onstruction	0006		INF_HMID_LMI_20- 065-057-	Street Improvements		



Responsible Organization	Grant Number	Activity Type	Project #	RLF	Activity #	Activity Title	PIA Name	Primary
Refugio, Town of	P-17-TX-48- HIM1	of streets	0006		C169_Refugio_SI	Street Improvements		
East Bernard City Hall	P-17-TX-48- HIM1	Construction/rec onstruction of streets	0006		INF_HMID_LMI_20- 065-022- C079_EastBernard	Street Improvements		
Nome	P-17-TX-48- HIM1	Construction/rec onstruction of streets	0006		INF_HMID_LMI_20- 065-027- C092_Nome	Street Improvements		
TAFT, CITY OF	P-17-TX-48- HIM1	Construction/rec onstruction of streets	0006		INF_HMID_LMI_20- 065-097-C269_Taft	Street Improvements		
Aransas, County Of	P-17-TX-48- HIM1	Construction/rec onstruction of streets	0006		INF_HMID_LMI_20- 065-098- C270_AransasCoun ty_SI	Street Improvements		
Hardin, County of	P-17-TX-48- HIM1	Construction/rec onstruction of streets	0006		INF_HMID_LMI_20- 065-145- C857_HardinCounty _SI	Street Improvements		
Patton Village, City of	P-17-TX-48- HIM1	Construction/rec onstruction of streets	0006		INF_HMID_LMI_20- 065-082- C235_PattonVillage	Street Improvements		
City of Galveston	P-17-TX-48- HIM1	Construction/rec onstruction of streets	0006		INF_HMID_LMI_20- 065-001- B947_Galveston	Street Improvements		
Liberty, County of	P-17-TX-48- HIM1	Construction/rec onstruction of streets	0006		INF_HMID_LMI_20- 065-095- C264_LibertyCounty	Street Improvements		
CITY OF BROOKSIDE VILLAGE	P-17-TX-48- HIM1	Construction/rec onstruction of streets	0006		INF_HMID_LMI_20- 065-037- C118_Brookside	Street Improvements		
Santa Fe	P-17-TX-48- HIM1	Construction/rec onstruction of streets	0006		INF_HMID_LMI_20- 065-026- C093_SantaFe_SI	Street Improvements		
Port Lavaca	P-17-TX-48- HIM1	Construction/rec onstruction of streets	0006		INF_HMID_LMI_20- 065-071- C198_PortLavaca_ SI	Street Improvements		
Vidor	P-17-TX-48- HIM1	Construction/rec onstruction of streets	0006		INF_HMID_LMI_20- 065-120- C407_Vidor_SI	Street Improvements		
Silsbee	P-17-TX-48- HIM1	Construction/rec onstruction of streets	0006		INF_HMID_LMI_20- 065-102- C275_Silsbee_SI	Street Improvements		
Refugio County	P-17-TX-48- HIM1	Construction/rec onstruction of streets	0006		INF_HMID_LMI_20- 065-110- C306_RefugioCount y_SI	Street Improvements		
San Jacinto County	P-17-TX-48- HIM1	Construction/rec onstruction of streets	0006		INF_HMID_LMI_20- 065-093- C261_SanJacintoC ounty	Street Improvements		
Nueces County	P-17-TX-48- HIM1	Construction/rec onstruction of streets	0006		INF_HMID_LMI_20- 065-091- C254_NuecesCount y SI	Street Improvements		
Tyler County	P-17-TX-48- HIM1	Construction/rec onstruction of streets	0006		y_SI INF_HMID_LMI_20- 065-087- C248_TylerCounty_ SI	Street Improvements		
Newton County	P-17-TX-48- HIM1	Construction/rec onstruction of streets	0006		INF_HMID_LMI_20- 065-101- C274_NewtonCount y	Street Improvements		
Fulton	P-17-TX-48- HIM1	Construction/rec onstruction of streets	0006		INF_HMID_LMI_20- 065-054- C164_Fulton_SI	Street Improvements		
Victoria County	P-17-TX-48- HIM1	Construction/rec onstruction	0006		INF_HMID_LMI_20- 065-094-	Street Improvements		



Responsible Organization	Grant Number	Activity Type	Project #	RLF	Activity #	Activity Title	PIA Name	Primary
Victoria County	P-17-TX-48- HIM1	of streets	0006		C262_VictoriaCount y_SI	Street Improvements		
Polk County	P-17-TX-48- HIM1	Construction/rec onstruction of streets	0006		y_SI INF_HMID_LMI_20- 065-018- C064_PolkCounty	Street Improvements		
CITY OF WEST ORANGE	P-17-TX-48- HIM1	Construction/rec onstruction of streets	0006		INF_HMID_LMI_20- 065-119- C390_WestOrange_ SI	Street Improvements		
Pinehurst	P-17-TX-48- HIM1	Construction/rec onstruction of streets	0006		INF_HMID_LMI_20- 065-034- C113_Pinehurst_SI	Street Improvements		
Jasper County	P-17-TX-48- HIM1	Construction/rec onstruction of streets	0006		INF_HMID_LMI_20- 065-013- C049_JasperCounty	Street Improvements		
Matagorda County	P-17-TX-48- HIM1	Construction/rec onstruction of streets	0006		INF_HMID_LMI_20- 065-123- C430_MatagordaCo unty SI	Street Improvements		
Kountze	P-17-TX-48- HIM1	Construction/rec onstruction of streets	0006		INF_HMID_LMI_20- 065-152- C921_Kountze_SI	Street Improvements		
Bayside	P-17-TX-48- HIM1	Construction/rec onstruction of streets	0006		INF_HMID_LMI_20- 065-068- C194_Bayside	Street Improvements		
Waller County	P-17-TX-48- HIM1	Construction/rec onstruction of streets	0006		INF_HMID_LMI_20- 065-062- C180_WallerCounty	Street Improvements		
Groves	P-17-TX-48- HIM1	Construction/rec onstruction of streets	0006		INF_HMID_LMI_20- 065-039- C120_Groves_SI	Improvements		
Texas General Land Office	P-17-TX-48- HIM1	Construction/rec onstruction of streets	0006		INF_HMID_LMI_Gr anteeSupport[H5b]_ SI	Infrastructure Grantee Support for Subrecipient HMID LMI Street Improvement Activities		Y
rojected Beneficia	l ries				Total	Low	Mod	Low/Mo

of Persons 67 61.19 41

Projected Accomplishments

Total 3213

of Linear feet of Public Improvement

28.75

Proposed budgets for organizations carrying out Activity:

Responsible Organization Organization Type Proposed Budget China Unknown \$ 202,925.65

Location Description:

Construction shall take place in the City of China at Dallas Street - Site #1 and Site #2, Avenue A and Avenue E.

Activity Description:

The City of China shall repair and reconstruct the driving surface, re-work base material, add additional flexible base, adjust water valve boxes and manhole tops, install surface treatment and striping of several streets, and complete all associated appurtenances. These activities will meet low to moderate income national objective.



LMI%:

Environmental Assessment: UNDERWAY

Environmental Reviews: None

Activity Attributes: None

Activity Supporting Documents: None



Grantee Activity Number: INF_HMID_LMI_20-065-050-C158_Freeport

Activity Title: Sewer Facilities

Activity Type:

Construction/reconstruction of water/sewer lines or systems

Project Number:

0006

Projected Start Date:

02/14/2020

Project Draw Block by HUD:

Not Blocked

Activity Draw Block by HUD:

Not Blocked

Block Drawdown By Grantee:

Not Blocked

National Objective:

Low/Mod: Benefit to low- and moderate-income persons/families

Activity Status:

Completed

Project Title:

Local Infrastructure Program

Projected End Date:

02/29/2024

Project Draw Block Date by HUD:

08/18/2026 by Steven Edwards

Activity Draw Block Date by HUD:

Total Budget:

Grant Number Total Budget Most Impacted and Distressed Budget

B-17-DM-48-0001 \$ 175,520.00 \$ 175,520.00

B-18-DP-48-0001 \$ 0.00 \$ 0.00

<u>Total:</u> **\$ 175,520.00 \$ 175,520.00**

Other Funds: \$ 0.00

Total: \$ 175,520.00

Benefit Report Type:

Area Benefit (Survey)

Ancillary Activities

None

Projected Beneficiaries Total Low Mod Low/Mod%

of Persons 12025 5905 2175 67.19

Projected Accomplishments Total

of public facilities 1



Responsible Organization

Organization Type

Proposed Budget

Freeport Local Government \$175,520.00

Location Description:

Construction shall take place in the City of Freeport at City's Main Wastewater Treatment Plant - 931 East Floodgate Road. This project constitutes a city-wide benefit to the persons of City of Freeport.

Activity Description:

The City of Freeport shall remove and demolish the existing Parkson Helisieve screen, install and set a new screen, and complete associated appurtenances. These activities will meet low to moderate income national objective.

Environmental Assessment: UNDERWAY

Environmental Reviews: None

Activity Attributes: None

Activity Supporting Documents:

Document HP_LMISD_C158_Freeport.pdf



Grantee Activity Number: INF_HMID_LMI_20-065-054-C164_Fulton_F&D

Activity Title: Flood and Drainage Facilities

Activity Type:

Rehabilitation/reconstruction of a public improvement

Project Number:

0006

Projected Start Date:

01/27/2020

Project Draw Block by HUD:

Not Blocked

Activity Draw Block by HUD:

Not Blocked

Block Drawdown By Grantee:

Not Blocked

National Objective:

Low/Mod: Benefit to low- and moderate-income persons/families

Activity Status:

Under Way

Project Title:

Local Infrastructure Program

Projected End Date:

10/31/2025

Project Draw Block Date by HUD:

08/18/2026 by Steven Edwards

Activity Draw Block Date by HUD:

Total Budget:

Grant Number Total Budget Most Impacted and Distressed Budget

B-17-DM-48-0001 \$ 3,644,945.70 \$ 3,644,945.70

B-18-DP-48-0001 \$ 0.00 \$ 0.00

Total: \$3,644,945.70 \$3,644,945.70

Other Funds: \$ 0.00

Total: \$ 3,644,945.70

Benefit Report Type:

Area Benefit (Census)

Ancillary Activities

None

Projected Beneficiaries Total Low Mod Low/Mod%

of Persons 1795 540 430 54.04

Projected Accomplishments Total

of Targeted Section 3 Labor Hours

of Section 3 Labor Hours

of Total Labor Hours

300



of Elevated Structures

Activity funds eligible for DREF (Ike Only)

of cable feet of public utility

of Linear miles of Public Improvement

of Linear feet of Public Improvement 37010

LMI%: 54.04

Proposed budgets for organizations carrying out Activity:

Responsible Organization Type Proposed Budget

Fulton Unknown \$ 3,644,945.70

Location Description:

Construction shall take place in the Town of Fulton at Chaparral Street, Mesquite Street, Myrtle Street, Lone Star Road, Prairie Road, Sandra Lane/Sandra Drive, Dehausa Street, Railroad ROW, Cactus Street, Laurel Street, and 9th - 12th Street.

Activity Description:

The Town of Fulton shall replace storm sewer culverts, regrade roadside ditches, install area inlets/outfalls, grade ditches with associated pavement repair, and complete associated appurtenances. These activities will meet low to moderate income national objective.

Environmental Assessment: UNDERWAY

Environmental Reviews: None

Activity Attributes: None

Activity Supporting Documents: None



Grantee Activity Number: INF_HMID_LMI_20-065-054-C164_Fulton_SI

Activity Title: Street Improvements

Activity Type:

Construction/reconstruction of streets

Project Number:

0006

Projected Start Date:

04/13/2022

Project Draw Block by HUD:

Not Blocked

Activity Draw Block by HUD:

Not Blocked

Block Drawdown By Grantee:

Not Blocked

National Objective:

Low/Mod: Benefit to low- and moderate-income persons/families

Activity Status:

Under Way

Project Title:

Local Infrastructure Program

Projected End Date:

10/31/2025

Project Draw Block Date by HUD:

08/18/2026 by Steven Edwards

Activity Draw Block Date by HUD:

Total Budget:

Grant Number Total Budget Most Impacted and Distressed Budget

B-17-DM-48-0001 \$ 1,115,644.30 \$ 1,115,644.30

B-18-DP-48-0001 \$ 0.00 \$ 0.00

Total: \$ 1,115,644.30 \$ 1,115,644.30

Other Funds: \$ 0.00

Total: \$ 1,115,644.30

Benefit Report Type:

Area Benefit (Census)

Ancillary Activities

Responsible Organization	Grant Number	Activity Type	Project #	RLF	Activity #	Activity Title	PIA Name	Primary
City of Plum Grove	P-17-TX-48- HIM1	Construction/rec onstruction of streets	0006		INF_HMID_LMI_20- 065-117- C378_PlumGrove	Street Improvements		
Liverpool, city of	P-17-TX-48- HIM1	Construction/rec onstruction of streets	0006		INF_HMID_LMI_20- 065-043- C129_Liverpool	Street Improvements		
Woodsboro, City of	P-17-TX-48- HIM1	Construction/rec onstruction of streets	0006		INF_HMID_LMI_20- 065-070- C196_Woodsboro	Street Improvements		
Refugio, Town of	P-17-TX-48- HIM1	Construction/rec onstruction	0006		INF_HMID_LMI_20- 065-057-	Street Improvements		



Responsible Organization	Grant Number	Activity Type	Project #	RLF	Activity #	Activity Title	PIA Name	Primary
Refugio, Town of	P-17-TX-48- HIM1	of streets	0006		C169_Refugio_SI	Street Improvements		
East Bernard City Hall	P-17-TX-48- HIM1	Construction/rec onstruction of streets	0006		INF_HMID_LMI_20- 065-022- C079_EastBernard	Street Improvements		
Nome	P-17-TX-48- HIM1	Construction/rec onstruction of streets	0006		INF_HMID_LMI_20- 065-027- C092_Nome	Street Improvements		
TAFT, CITY OF	P-17-TX-48- HIM1	Construction/rec onstruction of streets	0006		INF_HMID_LMI_20- 065-097-C269_Taft	Street Improvements		
Aransas, County Of	P-17-TX-48- HIM1	Construction/rec onstruction of streets	0006		INF_HMID_LMI_20- 065-098- C270_AransasCoun ty_SI	Street Improvements		
Hardin, County of	P-17-TX-48- HIM1	Construction/rec onstruction of streets	0006		INF_HMID_LMI_20- 065-145- C857_HardinCounty _SI	Street Improvements		
Patton Village, City of	P-17-TX-48- HIM1	Construction/rec onstruction of streets	0006		INF_HMID_LMI_20- 065-082- C235_PattonVillage	Street Improvements		
City of Galveston	P-17-TX-48- HIM1	Construction/rec onstruction of streets	0006		INF_HMID_LMI_20- 065-001- B947_Galveston	Street Improvements		
Liberty, County of	P-17-TX-48- HIM1	Construction/rec onstruction of streets	0006		INF_HMID_LMI_20- 065-095- C264_LibertyCounty	Street Improvements		
CITY OF BROOKSIDE VILLAGE	P-17-TX-48- HIM1	Construction/rec onstruction of streets	0006		INF_HMID_LMI_20- 065-037- C118 Brookside	Street Improvements		
Santa Fe	P-17-TX-48- HIM1	Construction/rec onstruction of streets	0006		INF_HMID_LMI_20- 065-026- C093 SantaFe SI	Street Improvements		
Port Lavaca	P-17-TX-48- HIM1	Construction/rec onstruction of streets	0006		INF_HMID_LMI_20- 065-071- C198_PortLavaca_ SI	Street Improvements		
Vidor	P-17-TX-48- HIM1	Construction/rec onstruction of streets	0006		INF_HMID_LMI_20- 065-120- C407_Vidor_SI	Street Improvements		
Silsbee	P-17-TX-48- HIM1	Construction/rec onstruction of streets	0006		INF_HMID_LMI_20- 065-102- C275_Silsbee_SI	Street Improvements		
Refugio County	P-17-TX-48- HIM1	Construction/rec onstruction of streets	0006		INF_HMID_LMI_20- 065-110- C306_RefugioCount y_SI	Street Improvements		
San Jacinto County	P-17-TX-48- HIM1	Construction/rec onstruction of streets	0006		INF_HMID_LMI_20- 065-093- C261_SanJacintoC ounty	Street Improvements		
Nueces County	P-17-TX-48- HIM1	Construction/rec onstruction of streets	0006		INF_HMID_LMI_20- 065-091- C254_NuecesCount y_SI	Street Improvements		
Tyler County	P-17-TX-48- HIM1	Construction/rec onstruction of streets	0006		y_SI INF_HMID_LMI_20- 065-087- C248_TylerCounty_ SI	Street Improvements		
Newton County	P-17-TX-48- HIM1	Construction/rec onstruction of streets	0006		INF_HMID_LMI_20- 065-101- C274_NewtonCount y	Street Improvements		
Victoria County	P-17-TX-48- HIM1	Construction/rec onstruction of streets	0006		INF_HMID_LMI_20- 065-094- C262_VictoriaCount y_SI	Street Improvements		



Responsible Organization	Grant Number	Activity Type	Project #	RLF	Activity #	Activity Title	PIA Name	Primary
Polk County	P-17-TX-48- HIM1	Construction/rec onstruction of streets	0006		INF_HMID_LMI_20- 065-018- C064_PolkCounty	Street Improvements		
CITY OF WEST ORANGE	P-17-TX-48- HIM1	Construction/rec onstruction of streets	0006		INF_HMID_LMI_20- 065-119- C390_WestOrange_ SI	Street Improvements		
Pinehurst	P-17-TX-48- HIM1	Construction/rec onstruction of streets	0006		INF_HMID_LMI_20- 065-034- C113_Pinehurst_SI	Street Improvements		
Jasper County	P-17-TX-48- HIM1	Construction/rec onstruction of streets	0006		INF_HMID_LMI_20- 065-013- C049_JasperCounty	Street Improvements		
Matagorda County	P-17-TX-48- HIM1	Construction/rec onstruction of streets	0006		INF_HMID_LMI_20- 065-123- C430_MatagordaCo unty_SI	Street Improvements		
China	P-17-TX-48- HIM1	Construction/rec onstruction of streets	0006		INF_HMID_LMI_20- 065-049- C156 China	Street Improvements		
Kountze	P-17-TX-48- HIM1	Construction/rec onstruction of streets	0006		INF_HMID_LMI_20- 065-152- C921 Kountze SI	Street Improvements		
Bayside	P-17-TX-48- HIM1	Construction/rec onstruction of streets	0006		INF_HMID_LMI_20- 065-068- C194_Bayside	Street Improvements		
Waller County	P-17-TX-48- HIM1	Construction/rec onstruction of streets	0006		INF_HMID_LMI_20- 065-062- C180_WallerCounty	Street Improvements		
Groves	P-17-TX-48- HIM1	Construction/rec onstruction of streets	0006		INF_HMID_LMI_20- 065-039- C120_Groves_SI	Street Improvements		
Texas General Land Office	P-17-TX-48- HIM1	Construction/rec onstruction of streets	0006		INF_HMID_LMI_Gr anteeSupport[H5b]_ SI	Infrastructure Grantee Support for Subrecipient HMID LMI Street Improvement Activities		Y

 Projected Beneficiaries
 Total
 Low
 Mod
 Low/Mod%

 # of Persons
 1795
 540
 430
 54.04

of Targeted Section 3 Labor Hours 1
of Section 3 Labor Hours 1
of Total Labor Hours 1
of Total Labor Hours 1
Activity funds eligible for DREF (Ike Only)
of Linear miles of Public Improvement 14464

LMI%: 54.04

Proposed budgets for organizations carrying out Activity:

Responsible OrganizationOrganization TypeProposed BudgetFultonUnknown\$ 1,115,644.30



Location Description:

Construction shall take place at the City of Fulton at Chaparral Street, Cactus Street, Laurel Street, Mesquite Street, Myrtle Street, and 9th-12th Street.

Activity Description:

Activity Supporting Documents:

The City of Fulton shall repair and reconstruct the driving surface, sub-grade, and road base by milling and cement treating existing base, applying asphalt, with incidental repairs to roadside ditches located city-wide and complete all associated appurtenances.

Environmental Assessment:	UNDERWAY
Environmental Reviews:	None
Activity Attributes Subject to Section 3 Requirements:	Yes

None



Grantee Activity Number: INF_HMID_LMI_20-065-055-C165_Victoria

Activity Title: Flood and Drainage Facilities

Activity Type:

Rehabilitation/reconstruction of a public improvement

Project Number:

0006

Projected Start Date:

01/21/2020

Project Draw Block by HUD:

Not Blocked

Activity Draw Block by HUD:

Not Blocked

Block Drawdown By Grantee:

Not Blocked

National Objective:

Low/Mod: Benefit to low- and moderate-income persons/families

Activity Status:

Under Way

Project Title:

Local Infrastructure Program

Projected End Date:

10/31/2025

Project Draw Block Date by HUD:

08/18/2026 by Steven Edwards

Activity Draw Block Date by HUD:

Total Budget:

Grant Number Total Budget Most Impacted and Distressed Budget

B-17-DM-48-0001 \$ 6,233,992.55 \$ 6,233,992.55

B-18-DP-48-0001 \$ 0.00 \$ 0.00

Total: \$ 6,233,992.55 \$ 6,233,992.55

Other Funds: \$ 0.00

Total: \$ 6,233,992.55

Benefit Report Type:

Area Benefit (Survey)

Ancillary Activities

None

Projected Beneficiaries Total Low Mod Low/Mod%

of Persons 1071 471 268 69.00

Projected Accomplishments Total

of Elevated Structures



Responsible Organization

Organization Type

Proposed Budget

Victoria, City of (INC) Local Government \$6,233,992.55

Location Description:

Construction shall take place in the City of Victoria at Flood Gate 1 - 4 and Pump Station 1 - 2.

Activity Description:

The City of Victoria shall replace flood gates; construct stormwater pumping stations with generators, pump station force main, storm sewer main, and pump station discharge; and complete associated appurtenances. These activities will meet low to moderate income national objective.

Environmental Assessment: UNDERWAY

Environmental Reviews: None

Activity Attributes: None

Activity Supporting Documents:

Document VictoriaSurvey.pdf



Grantee Activity Number: INF_HMID_LMI_20-065-057-C169_Refugio_F&D

Activity Title: Flood and Drainage Facilities

Activity Type:

Rehabilitation/reconstruction of a public improvement

Project Number:

0006

Projected Start Date:

01/21/2020

Project Draw Block by HUD:

Not Blocked

Activity Draw Block by HUD:

Not Blocked

Block Drawdown By Grantee:

Not Blocked

National Objective:

Low/Mod: Benefit to low- and moderate-income persons/families

Activity Status:

Completed

Project Title:

Local Infrastructure Program

Projected End Date:

09/30/2024

Project Draw Block Date by HUD:

08/18/2026 by Steven Edwards

Activity Draw Block Date by HUD:

Total Budget:

Grant Number Total Budget Most Impacted and Distressed Budget

B-17-DM-48-0001 \$ 1,363,328.00 \$ 1,363,328.00

B-18-DP-48-0001 \$ 0.00 \$ 0.00

Total: \$ 1,363,328.00 \$ 1,363,328.00

Other Funds: \$ 0.00

Total: \$ 1,363,328.00

Benefit Report Type:

Area Benefit (Survey)

Ancillary Activities

None

Projected Beneficiaries Total Low Mod Low/Mod%

of Persons 2447 738 534 51.98

Projected Accomplishments Total

of Targeted Section 3 Labor Hours

of Section 3 Labor Hours

of Total Labor Hours



cubic feet of stormwater storage added

of Elevated Structures

Activity funds eligible for DREF (Ike Only)

of cable feet of public utility

of Linear miles of Public Improvement

of Linear feet of Public Improvement 32725

Proposed budgets for organizations carrying out Activity:

Responsible Organization Organization Type Proposed Budget

Refugio, Town of Local Government \$ 1,363,328.00

Location Description:

Construction shall take place in the Town of Refugio at Bayou Street, Oak Street, Mesquite Street, S. Bayou Street, Power Street, Second Street, Third Street, Swift Street, W. Ward Street, E. Commons Street, W. Vance Street, W. Houston Street, E. West Street/W. West Street.

Activity Description:

The Town of Refugio shall replace storm sewer culverts, regrade roadside ditches, install outfall ditches, replace damaged water and sewer lines, install associated pavement repair, and complete associated appurtenances. These activities will meet low to moderate income national objective.

Environmental Assessment: COMPLETED

Environmental Reviews: None

Activity Attributes: None

Activity Supporting Documents:

Document HP_SUR_C169_Refugio_FD.pdf



Grantee Activity Number: INF_HMID_LMI_20-065-057-C169_Refugio_SF

Activity Title: Sewer Facilities

Activity Type:

Construction/reconstruction of water/sewer lines or systems

Project Number:

0006

Projected Start Date:

01/21/2020

Project Draw Block by HUD:

Not Blocked

Activity Draw Block by HUD:

Not Blocked

Block Drawdown By Grantee:

Not Blocked

National Objective:

Low/Mod: Benefit to low- and moderate-income persons/families

Activity Status:

Completed

Project Title:

Local Infrastructure Program

Projected End Date:

09/30/2024

Project Draw Block Date by HUD:

08/18/2026 by Steven Edwards

Activity Draw Block Date by HUD:

Total Budget:

Grant Number Total Budget Most Impacted and Distressed Budget

B-17-DM-48-0001 \$ 1,678,245.00 \$ 1,678,245.00

B-18-DP-48-0001 \$ 0.00 \$ 0.00

Total: \$ 1,678,245.00 \$ 1,678,245.00

Other Funds: \$ 0.00

Total: \$ 1,678,245.00

Benefit Report Type:

Area Benefit (Survey)

Ancillary Activities

None

Projected Beneficiaries Total Low Mod Low/Mod%

of Persons 2447 738 534 51.98

Projected Accomplishments

of Linear feet of Public Improvement

25225



Responsible Organization

Organization Type

Proposed Budget

Refugio, Town of Local Government \$ 1,678,245.00

Location Description:

Construction shall take place in the Town of Refugio at Oak Street, Mesquite Street, Power Street, Second Street, Third Street, Swift Street, W. Ward Street, E. Commons Street, and W. Vance Street.

Activity Description:

The Town of Refugio shall remove and replace damaged sanitary sewer lines, damaged clean-outs, and damaged manholes and complete associated appurtenances. These activities will meet low to moderate income national objective.

Environmental Assessment: COMPLETED

Environmental Reviews: None

Activity Attributes: None

Activity Supporting Documents:

Document HP_SUR_C169_Refugio_SF.pdf



Grantee Activity Number: INF_HMID_LMI_20-065-057-C169_Refugio_SI

Activity Title: Street Improvements

Activity Type:

Construction/reconstruction of streets

Project Number:

0006

Projected Start Date:

01/21/2020

Project Draw Block by HUD:

Not Blocked

Activity Draw Block by HUD:

Not Blocked

Block Drawdown By Grantee:

Not Blocked

National Objective:

Low/Mod: Benefit to low- and moderate-income persons/families

Activity Status:

Completed

Project Title:

Local Infrastructure Program

Projected End Date:

09/30/2024

Project Draw Block Date by HUD:

08/18/2026 by Steven Edwards

Activity Draw Block Date by HUD:

Total Budget:

Grant Number Total Budget Most Impacted and Distressed Budget

B-17-DM-48-0001 \$ 4,799,698.50 \$ 4,799,698.50

B-18-DP-48-0001 \$ 0.00 \$ 0.00

<u>Total:</u> **\$4,799,698.50 \$4,799,698.50**

Other Funds: \$ 0.00

Total: \$ 4,799,698.50

Benefit Report Type:

Area Benefit (Survey)

Ancillary Activities

Responsible Organization	Grant Number	Activity Type	Project #	RLF	Activity #	Activity Title	PIA Name	Primary
City of Plum Grove	P-17-TX-48- HIM1	Construction/rec onstruction of streets	0006		INF_HMID_LMI_20- 065-117- C378_PlumGrove	Street Improvements		
Liverpool, city of	P-17-TX-48- HIM1	Construction/rec onstruction of streets	0006		INF_HMID_LMI_20- 065-043- C129_Liverpool	Street Improvements		
Woodsboro, City of	P-17-TX-48- HIM1	Construction/rec onstruction of streets	0006		INF_HMID_LMI_20- 065-070- C196_Woodsboro	Street Improvements		
East Bernard City Hall	P-17-TX-48- HIM1	Construction/rec onstruction	0006		INF_HMID_LMI_20- 065-022-	Street Improvements		



Responsible Organization	Grant Number	Activity Type	Project #	RLF	Activity #	Activity Title	PIA Name	Primary
East Bernard City Hall	P-17-TX-48- HIM1	of streets	0006		C079_EastBernard	Street Improvements		
Nome	P-17-TX-48- HIM1	Construction/rec onstruction of streets	0006		INF_HMID_LMI_20- 065-027- C092_Nome	Street Improvements		
TAFT, CITY OF	P-17-TX-48- HIM1	Construction/rec onstruction of streets	0006		INF_HMID_LMI_20- 065-097-C269_Taft	Street Improvements		
Aransas, County Of	P-17-TX-48- HIM1	Construction/rec onstruction of streets	0006		INF_HMID_LMI_20- 065-098- C270_AransasCoun ty_SI	Street Improvements		
Hardin, County of	P-17-TX-48- HIM1	Construction/rec onstruction of streets	0006		INF_HMID_LMI_20- 065-145- C857_HardinCounty _SI	Street Improvements		
Patton Village, City of	P-17-TX-48- HIM1	Construction/rec onstruction of streets	0006		INF_HMID_LMI_20- 065-082- C235_PattonVillage	Street Improvements		
City of Galveston	P-17-TX-48- HIM1	Construction/rec onstruction of streets	0006		INF_HMID_LMI_20- 065-001- B947_Galveston	Street Improvements		
Liberty, County of	P-17-TX-48- HIM1	Construction/rec onstruction of streets	0006		INF_HMID_LMI_20- 065-095- C264_LibertyCounty	Street Improvements		
CITY OF BROOKSIDE VILLAGE	P-17-TX-48- HIM1	Construction/rec onstruction of streets	0006		INF_HMID_LMI_20- 065-037- C118 Brookside	Street Improvements		
Santa Fe	P-17-TX-48- HIM1	Construction/rec onstruction of streets	0006		INF_HMID_LMI_20- 065-026- C093_SantaFe_SI	Street Improvements		
Port Lavaca	P-17-TX-48- HIM1	Construction/rec onstruction of streets	0006		INF_HMID_LMI_20- 065-071- C198_PortLavaca_ SI	Street Improvements		
Vidor	P-17-TX-48- HIM1	Construction/rec onstruction of streets	0006		INF_HMID_LMI_20- 065-120- C407 Vidor SI	Street Improvements		
Silsbee	P-17-TX-48- HIM1	Construction/rec onstruction of streets	0006		INF_HMID_LMI_20- 065-102- C275_Silsbee_SI	Street Improvements		
Refugio County	P-17-TX-48- HIM1	Construction/rec onstruction of streets	0006		INF_HMID_LMI_20- 065-110- C306_RefugioCount y_SI	Street Improvements		
San Jacinto County	P-17-TX-48- HIM1	Construction/rec onstruction of streets	0006		INF_HMID_LMI_20- 065-093- C261_SanJacintoC ounty	Street Improvements		
Nueces County	P-17-TX-48- HIM1	Construction/rec onstruction of streets	0006		INF_HMID_LMI_20- 065-091- C254_NuecesCount y_SI	Street Improvements		
Tyler County	P-17-TX-48- HIM1	Construction/rec onstruction of streets	0006		INF_HMID_LMI_20- 065-087- C248_TylerCounty_ SI	Street Improvements		
Newton County	P-17-TX-48- HIM1	Construction/rec onstruction of streets	0006		INF_HMID_LMI_20- 065-101- C274_NewtonCount y	Street Improvements		
Fulton	P-17-TX-48- HIM1	Construction/rec onstruction of streets	0006		INF_HMID_LMI_20- 065-054- C164_Fulton_SI	Street Improvements		
Victoria County	P-17-TX-48- HIM1	Construction/rec onstruction of streets	0006		INF_HMID_LMI_20- 065-094- C262_VictoriaCount y_SI	Street Improvements		
Polk County	P-17-TX-48- HIM1	Construction/rec onstruction	0006		INF_HMID_LMI_20- 065-018-	Street Improvements		



Responsible Organization	Grant Number	Activity Type	Project #	RLF	Activity #	Activity Title	PIA Name	Primary
Polk County	P-17-TX-48- HIM1	of streets	0006		C064_PolkCounty	Street Improvements		
CITY OF WEST ORANGE	P-17-TX-48- HIM1	Construction/rec onstruction of streets	0006		INF_HMID_LMI_20- 065-119- C390_WestOrange_ SI	Street Improvements		
Pinehurst	P-17-TX-48- HIM1	Construction/rec onstruction of streets	0006		INF_HMID_LMI_20- 065-034- C113_Pinehurst_SI	Street Improvements		
Jasper County	P-17-TX-48- HIM1	Construction/rec onstruction of streets	0006		INF_HMID_LMI_20- 065-013- C049_JasperCounty	Street Improvements		
Matagorda County	P-17-TX-48- HIM1	Construction/rec onstruction of streets	0006		INF_HMID_LMI_20- 065-123- C430_MatagordaCo unty SI	Street Improvements		
China	P-17-TX-48- HIM1	Construction/rec onstruction of streets	0006		INF_HMID_LMI_20- 065-049- C156 China	Street Improvements		
Kountze	P-17-TX-48- HIM1	Construction/rec onstruction of streets	0006		INF_HMID_LMI_20- 065-152- C921_Kountze_SI	Street Improvements		
Bayside	P-17-TX-48- HIM1	Construction/rec onstruction of streets	0006		INF_HMID_LMI_20- 065-068- C194_Bayside	Street Improvements		
Waller County	P-17-TX-48- HIM1	Construction/rec onstruction of streets	0006		INF_HMID_LMI_20- 065-062- C180_WallerCounty	Street Improvements		
Groves	P-17-TX-48- HIM1	Construction/rec onstruction of streets	0006		INF_HMID_LMI_20- 065-039- C120_Groves_SI	Street Improvements		
Texas General Land Office	P-17-TX-48- HIM1	Construction/rec onstruction of streets	0006		INF_HMID_LMI_Gr anteeSupport[H5b]_ SI	Infrastructure Grantee Support for Subrecipient HMID LMI Street Improvement Activities		Y

 Projected Beneficiaries
 Total
 Low
 Mod
 Low/Mod%

 # of Persons
 2447
 738
 534
 51.98

Projected Accomplishments

of Targeted Section 3 Labor Hours

of Section 3 Labor Hours

of Total Labor Hours

Activity funds eligible for DREF (Ike Only)

of Linear miles of Public Improvement

of Linear feet of Public Improvement

32725

Total

Proposed budgets for organizations carrying out Activity:

Responsible Organization Organization Type Proposed Budget

Refugio, Town of Local Government \$4,799,698.50



Location Description:

Construction shall take place in the Town of Refugio at Bayou Street, Oak Street, Mesquite Street, S. Bayou Street, Power Street, Second Street, Third Street, Swift Street, W. Ward Street, E. Commons Street, W. Vance Street, W. Houston Street and E. West Street/W. West Street.

Activity Description:

The Town of Refugio shall repair and reconstruct the driving surface, sub-grade, and road base by milling, applying asphalt, and striping streets with incidental repairs to roadside ditches and shall complete associated appurtenances. These activities will meet low to moderate income national objective.

Environmental Assessment: COMPLETED

Environmental Reviews: None

Activity Attributes: None

Activity Supporting Documents:

Document HP_SUR_C169_Refugio_Sl.pdf



Grantee Activity Number: INF_HMID_LMI_20-065-057-C169_Refugio_WF

Activity Title: Water Facilities

Activity Type:

Construction/reconstruction of water/sewer lines or systems

Project Number:

0006

Projected Start Date:

01/21/2020

Project Draw Block by HUD:

Not Blocked

Activity Draw Block by HUD:

Not Blocked

Block Drawdown By Grantee:

Not Blocked

National Objective:

Low/Mod: Benefit to low- and moderate-income persons/families

Activity Status:

Completed

Project Title:

Local Infrastructure Program

Projected End Date:

09/30/2024

Project Draw Block Date by HUD:

08/18/2026 by Steven Edwards

Activity Draw Block Date by HUD:

Total Budget:

Grant Number Total Budget Most Impacted and Distressed Budget

B-17-DM-48-0001 \$ 577,836.00 \$ 577,836.00

B-18-DP-48-0001 \$ 0.00 \$ 0.00

<u>Total:</u> **\$ 577,836.00 \$ 577,836.00**

Other Funds: \$ 0.00

Total: \$ 577,836.00

Benefit Report Type:

Area Benefit (Survey)

Ancillary Activities

None

Projected Beneficiaries Total Low Mod Low/Mod%

of Persons 2447 738 534 51.98

Projected Accomplishments

of Linear feet of Public Improvement

2800

of public facilities 4



Responsible Organization

Organization Type

Proposed Budget

Refugio, Town of

Local Government

\$577,836.00

Location Description:

Construction shall take place in the Town of Refugio at Power Street, E. Commons Street, W. Vance Street, W. Houston Street, and W. West Street.

Activity Description:

The Town of Refugioshall replace damaged water lines, connections, and fittings as required, repair existing fire hydrants, and complete associated appurtenances. These activities will meet low to moderate income national objective.

Environmental Assessment: COMPLETED

Environmental Reviews: None

Activity Attributes: None

Activity Supporting Documents:

Document HP_SUR_C169_Refugio_WF.pdf



Grantee Activity Number: INF_HMID_LMI_20-065-060-C175_Alvin_PF

Activity Title: Public Facilities

Activity Type:

Rehabilitation/reconstruction of public facilities

Project Number:

0006

Projected Start Date:

01/29/2020

Project Draw Block by HUD:

Not Blocked

Activity Draw Block by HUD:

Not Blocked

Block Drawdown By Grantee:

Not Blocked

National Objective:

Low/Mod: Benefit to low- and moderate-income persons/families

Activity Status:

Under Way

Project Title:

Local Infrastructure Program

Projected End Date:

11/30/2024

Project Draw Block Date by HUD:

08/18/2026 by Steven Edwards

Activity Draw Block Date by HUD:

Total Budget:

Grant Number Total Budget Most Impacted and Distressed Budget

B-17-DM-48-0001 \$ 12,931.24 \$ 12,931.24

B-18-DP-48-0001 \$ 0.00 \$ 0.00

<u>Total:</u> **\$ 12,931.24 \$ 12,931.24**

Other Funds: \$ 0.00

Total: \$ 12,931.24

Benefit Report Type:

Area Benefit (Survey)

Ancillary Activities

Responsible Organization	Grant Number	Activity Type	Project #	RLF	Activity #	Activity Title	PIA Name	Primary
Hardin, County of	P-17-TX-48- HIM1	Rehabilitation/re construction of public facilities	0006		INF_HMID_LMI_20- 065-145- C857_HardinCounty _PF	Public Facilities		
Robstown, City of	P-17-TX-48- HIM1	Rehabilitation/re construction of public facilities	0006		INF_HMID_LMI_20- 065-066- C192_Robstown	Public Facilities		
CALHOUN COUNTY	P-17-TX-48- HIM1	Rehabilitation/re construction of public	0006		INF_HMID_LMI_20- 065-064- C182_CalhounCo	Public Facilities		



Responsible Organization	Grant Number	Activity Type	Project #	RLF	Activity #	Activity Title	PIA Name	Primary
CALHOUN COUNTY	P-17-TX-48- HIM1	facilities	0006		unty_PF	Public Facilities		
Refugio County	P-17-TX-48- HIM1	Rehabilitation/re construction of public facilities	0006		INF_HMID_LMI_20- 065-110- C306_RefugioCount y_PF	Public Facilities		
Nueces County	P-17-TX-48- HIM1	Rehabilitation/re construction of public facilities	0006		INF_HMID_LMI_20- 065-091- C254_NuecesCount y_PF	Public Facilities		
Orange	P-17-TX-48- HIM1	Rehabilitation/re construction of public facilities	0006		INF_HMID_LMI_20- 065-140- C594_Orange_PF	Public Facilities		
CITY OF WEST ORANGE	P-17-TX-48- HIM1	Rehabilitation/re construction of public facilities	0006		INF_HMID_LMI_20- 065-119- C390_WestOrange_ PF	Public Facilities		
Texas General Land Office	P-17-TX-48- HIM1	Rehabilitation/re construction of public facilities	0006		INF_HMID_LMI_Gr anteeSupport[H5b]_ PF	Infrastructure Grantee Support for Subrecipient HMID LMI Public Facilities Activities		Y

Projected BeneficiariesTotalLowModLow/Mod%# of Persons10.00

Total

Projected Accomplishments

of Elevated Structures

Proposed budgets for organizations carrying out Activity:

Responsible OrganizationOrganization TypeProposed BudgetAlvin, City ofLocal Government\$ 12,931.24

Location Description:

Construction was cancelled.

Activity Description:

During the course of the project, rising costs and material shortages restricted the City of Alvin's ability to carry out the project scope outlined by the initial contract. The city has decided that the project is therefore unable to be completed and the remaining funds have been reallocated into the city's sewer facilities project.

Environmental Assessment: UNDERWAY

Environmental Reviews: None

Activity Attributes: None



Environmental Reviews:	None		
Activity Supporting Documents:		None	



Grantee Activity Number: INF_HMID_LMI_20-065-060-C175_Alvin_SF

Activity Title: Sewer Facilities

Activity Type:

Construction/reconstruction of water/sewer lines or systems

Project Number:

0006

Projected Start Date:

01/29/2020

Project Draw Block by HUD:

Not Blocked

Activity Draw Block by HUD:

Not Blocked

Block Drawdown By Grantee:

Not Blocked

National Objective:

Low/Mod: Benefit to low- and moderate-income persons/families

Activity Status:

Under Way

Project Title:

Local Infrastructure Program

Projected End Date:

11/30/2024

Project Draw Block Date by HUD:

08/18/2026 by Steven Edwards

Activity Draw Block Date by HUD:

Total Budget:

Grant Number Total Budget Most Impacted and Distressed Budget

B-17-DM-48-0001 \$ 680,415.43 \$ 680,415.43

B-18-DP-48-0001 \$ 0.00 \$ 0.00

<u>Total:</u> \$ 680,415.43 \$ 680,415.43

Other Funds: \$ 0.00

Total: \$ 680,415.43

Benefit Report Type:

Area Benefit (Survey)

Ancillary Activities

None

Projected Beneficiaries Total Low Mod Low/Mod%

of Persons 25165 9645 5385 59.73

Projected Accomplishments Total

of public facilities 1



Responsible Organization

Organization Type

Proposed Budget

Alvin, City of

Local Government

\$ 680,415.43

Location Description:

Construction shall take place in the City of Alvin at Wastewater Treatment Plant - 4328 County Rd. 160 Alvin, TX. This activity serves a city-wide benefit to the City of Alvin.

Activity Description:

The City of Alvin shall install a generator and concrete foundation and complete associated appurtenances. These activities will meet low to moderate income national objective.

Environmental Assessment: UNDERWAY

Environmental Reviews: None

Activity Attributes: None

Activity Supporting Documents:

Document HP_LMISD_C175_Alvin.pdf



Grantee Activity Number: INF_HMID_LMI_20-065-060-C175_Alvin_WF

Activity Title: Water Facilities

Activity Type:

Construction/reconstruction of water/sewer lines or systems

Project Number:

0006

Projected Start Date:

01/29/2020

Project Draw Block by HUD:

Not Blocked

Activity Draw Block by HUD:

Not Blocked

Block Drawdown By Grantee:

Not Blocked

National Objective:

Low/Mod: Benefit to low- and moderate-income persons/families

Activity Status:

Under Way

Project Title:

Local Infrastructure Program

Projected End Date:

11/30/2024

Project Draw Block Date by HUD:

08/18/2026 by Steven Edwards

Activity Draw Block Date by HUD:

Total Budget:

Grant Number Total Budget Most Impacted and Distressed Budget

B-17-DM-48-0001 \$ 319,380.33 \$ 319,380.33

B-18-DP-48-0001 \$ 0.00 \$ 0.00

<u>Total:</u> **\$ 319,380.33 \$ 319,380.33**

Other Funds: \$ 0.00

Total: \$ 319,380.33

Benefit Report Type:

Area Benefit (Survey)

Ancillary Activities

None

Projected Beneficiaries Total Low Mod Low/Mod%

of Persons 25165 9645 5385 59.73

Projected Accomplishments Total

of Targeted Section 3 Labor Hours

of Section 3 Labor Hours

of Total Labor Hours



Activity funds eligible for DREF (Ike Only)

of Linear miles of Public Improvement

of Linear feet of Public Improvement

of public facilities

1

Proposed budgets for organizations carrying out Activity:

Responsible Organization

Organization Type

Proposed Budget

Alvin, City of

Local Government

\$ 319,380.33

Location Description:

Construction shall take place in the City of Alvin at Water Well #8 - 380 Willis Street, Alvin, TX. This activity serves a city-wide benefit to the City of Alvin.

Activity Description:

The City of Alvin shall install generators and concrete foundations and complete associated appurtenances. These activities will meet low to moderate income national objective.

Environmental Assessment: UNDERWAY

Environmental Reviews: None

Activity Attributes: None

Activity Supporting Documents:

Document HP_LMISD_C175_Alvin.pdf



Grantee Activity Number: INF_HMID_LMI_20-065-061-

C176 WestColumbia

Activity Title: Sewer Facilities

Activity Type:

Construction/reconstruction of water/sewer lines or systems

Project Number:

0006

Projected Start Date:

02/21/2020

Project Draw Block by HUD:

Not Blocked

Activity Draw Block by HUD:

Not Blocked

Block Drawdown By Grantee:

Not Blocked

National Objective:

Low/Mod: Benefit to low- and moderate-income persons/families

Activity Status:

Under Way

Project Title:

Local Infrastructure Program

Projected End Date:

02/29/2024

Project Draw Block Date by HUD:

08/18/2026 by Steven Edwards

Activity Draw Block Date by HUD:

Total Budget:

Grant Number Total Budget Most Impacted and Distressed Budget

B-17-DM-48-0001 \$ 159,795.00 \$ 159,795.00

B-18-DP-48-0001 \$ 0.00 \$ 0.00

<u>Total:</u> **\$ 159,795.00 \$ 159,795.00**

Other Funds: \$ 0.00

Total: \$ 159,795.00

Benefit Report Type:

Area Benefit (Census)

Ancillary Activities

None

Projected BeneficiariesTotalLowModLow/Mod%# of Persons3975245061.64

Projected Accomplishments

of Linear feet of Public Improvement

715

of public facilities



5

LMI%:	47.14
-------	-------

Responsible Organization Organization Type Proposed Budget

West Columbia Unknown \$159,795.00

Location Description:

Construction shall take place in the City of West Columbia at Lee Street - Mattson St. to 11th St and Humble Drive and Manhole Replacement Improvements - Lee Street.

Activity Description:

The City of West Columbia shall replace and install storm sewer pipe and sewer manholes and complete associated appurtenances. These activities will meet low to moderate income national objective.

Environmental Assessment: UNDERWAY

Environmental Reviews: None

Activity Attributes: None

Activity Supporting Documents: None



Grantee Activity Number: INF_HMID_LMI_20-065-062-

C180_WallerCounty

Activity Title: Street Improvements

Activity Type: Activity

Construction/reconstruction of streets

Project Number:

0006

Projected Start Date:

02/04/2020

Project Draw Block by HUD:

Not Blocked

Activity Draw Block by HUD:

Not Blocked

Block Drawdown By Grantee:

Not Blocked

National Objective:

Low/Mod: Benefit to low- and moderate-income persons/families

Activity Status:

Under Way

Project Title:

Local Infrastructure Program

Projected End Date:

04/30/2026

Project Draw Block Date by HUD:

08/18/2026 by Steven Edwards

Activity Draw Block Date by HUD:

Total Budget:

Grant Number Total Budget Most Impacted and Distressed Budget

B-17-DM-48-0001 \$ 4,333,273.00 \$ 2,199,081.80

B-18-DP-48-0001 \$ 0.00 \$ 0.00

<u>Total:</u> **\$4,333,273.00 \$2,199,081.80**

Other Funds: \$ 0.00

Total: \$ 4,333,273.00

Benefit Report Type:

Area Benefit (Survey)

Ancillary Activities

Responsible Organization	Grant Number	Activity Type	Project #	RLF	Activity #	Activity Title	PIA Name	Primary
City of Plum Grove	P-17-TX-48- HIM1	Construction/rec onstruction of streets	0006		INF_HMID_LMI_20- 065-117- C378_PlumGrove	Street Improvements		
Liverpool, city of	P-17-TX-48- HIM1	Construction/rec onstruction of streets	0006		INF_HMID_LMI_20- 065-043- C129_Liverpool	Street Improvements		
Woodsboro, City of	P-17-TX-48- HIM1	Construction/rec onstruction of streets	0006		INF_HMID_LMI_20- 065-070- C196_Woodsboro	Street Improvements		
Refugio, Town of	P-17-TX-48-	Construction/r	0006		INF_HMID_LMI_20	Street		



Responsible Organization	Grant Number	Activity Type	Project #	RLF	Activity #	Activity Title	PIA Name	Primary
Refugio, Town of	HIM1	econstruction of streets	0006		-065-057- C169_Refugio_SI	Improvements		
East Bernard City Hall	P-17-TX-48- HIM1	Construction/rec onstruction of streets	0006		INF_HMID_LMI_20- 065-022- C079_EastBernard	Street Improvements		
Nome	P-17-TX-48- HIM1	Construction/rec onstruction of streets	0006		INF_HMID_LMI_20- 065-027- C092 Nome	Street Improvements		
TAFT, CITY OF	P-17-TX-48- HIM1	Construction/rec onstruction of streets	0006		INF_HMID_LMI_20- 065-097-C269_Taft	Street Improvements		
Aransas, County Of	P-17-TX-48- HIM1	Construction/rec onstruction of streets	0006		INF_HMID_LMI_20- 065-098- C270_AransasCoun ty_SI	Street Improvements		
Hardin, County of	P-17-TX-48- HIM1	Construction/rec onstruction of streets	0006		INF_HMID_LMI_20- 065-145- C857_HardinCounty _SI	Street Improvements		
Patton Village, City of	P-17-TX-48- HIM1	Construction/rec onstruction of streets	0006		INF_HMID_LMI_20- 065-082- C235_PattonVillage	Street Improvements		
City of Galveston	P-17-TX-48- HIM1	Construction/rec onstruction of streets	0006		INF_HMID_LMI_20- 065-001- B947_Galveston	Street Improvements		
Liberty, County of	P-17-TX-48- HIM1	Construction/rec onstruction of streets	0006		INF_HMID_LMI_20- 065-095- C264_LibertyCounty	Street Improvements		
CITY OF BROOKSIDE VILLAGE	P-17-TX-48- HIM1	Construction/rec onstruction of streets	0006		INF_HMID_LMI_20- 065-037- C118_Brookside	Street Improvements		
Santa Fe	P-17-TX-48- HIM1	Construction/rec onstruction of streets	0006		INF_HMID_LMI_20- 065-026- C093_SantaFe_SI	Street Improvements		
Port Lavaca	P-17-TX-48- HIM1	Construction/rec onstruction of streets	0006		INF_HMID_LMI_20- 065-071- C198_PortLavaca_ SI	Street Improvements		
Vidor	P-17-TX-48- HIM1	Construction/rec onstruction of streets	0006		INF_HMID_LMI_20- 065-120- C407_Vidor_SI	Street Improvements		
Silsbee	P-17-TX-48- HIM1	Construction/rec onstruction of streets	0006		INF_HMID_LMI_20- 065-102- C275_Silsbee_SI	Street Improvements		
Refugio County	P-17-TX-48- HIM1	Construction/rec onstruction of streets	0006		INF_HMID_LMI_20- 065-110- C306_RefugioCount y_SI	Street Improvements		
San Jacinto County	P-17-TX-48- HIM1	Construction/rec onstruction of streets	0006		INF_HMID_LMI_20- 065-093- C261_SanJacintoC ounty	Street Improvements		
Nueces County	P-17-TX-48- HIM1	Construction/rec onstruction of streets	0006		INF_HMID_LMI_20- 065-091- C254_NuecesCount y_SI	Street Improvements		
Tyler County	P-17-TX-48- HIM1	Construction/rec onstruction of streets	0006		INF_HMID_LMI_20- 065-087- C248_TylerCounty_ SI	Street Improvements		
Newton County	P-17-TX-48- HIM1	Construction/rec onstruction of streets	0006		INF_HMID_LMI_20- 065-101- C274_NewtonCount y	Street Improvements		
Fulton	P-17-TX-48- HIM1	Construction/rec onstruction of streets	0006		y INF_HMID_LMI_20- 065-054- C164_Fulton_SI	Street Improvements		
Victoria County	P-17-TX-48- HIM1	Construction/rec onstruction	0006		INF_HMID_LMI_20- 065-094-	Street Improvements		



Responsible Organization	Grant Number	Activity Type	Project #	RLF	Activity #	Activity Title	PIA Name	Primary
Victoria County	P-17-TX-48- HIM1	of streets	0006		C262_VictoriaCount y_SI	Street Improvements		
Polk County	P-17-TX-48- HIM1	Construction/rec onstruction of streets	0006		INF_HMID_LMI_20- 065-018- C064_PolkCounty	Street Improvements		
CITY OF WEST ORANGE	P-17-TX-48- HIM1	Construction/rec onstruction of streets	0006		INF_HMID_LMI_20- 065-119- C390_WestOrange_ SI	Street Improvements		
Pinehurst	P-17-TX-48- HIM1	Construction/rec onstruction of streets	0006		INF_HMID_LMI_20- 065-034- C113_Pinehurst_SI	Street Improvements		
Jasper County	P-17-TX-48- HIM1	Construction/rec onstruction of streets	0006		INF_HMID_LMI_20- 065-013- C049_JasperCounty	Street Improvements		
Matagorda County	P-17-TX-48- HIM1	Construction/rec onstruction of streets	0006		INF_HMID_LMI_20- 065-123- C430_MatagordaCo unty_SI	Street Improvements		
China	P-17-TX-48- HIM1	Construction/rec onstruction of streets	0006		INF_HMID_LMI_20- 065-049- C156_China	Street Improvements		
Kountze	P-17-TX-48- HIM1	Construction/rec onstruction of streets	0006		INF_HMID_LMI_20- 065-152- C921_Kountze_SI	Street Improvements		
Bayside	P-17-TX-48- HIM1	Construction/rec onstruction of streets	0006		INF_HMID_LMI_20- 065-068- C194_Bayside	Street Improvements		
Groves	P-17-TX-48- HIM1	Construction/rec onstruction of streets	0006		INF_HMID_LMI_20- 065-039- C120_Groves_SI	Street Improvements		
Texas General Land Office	P-17-TX-48- HIM1	Construction/rec onstruction of streets	0006		INF_HMID_LMI_Gr anteeSupport[H5b]_ SI	Infrastructure Grantee Support for Subrecipient HMID LMI Street Improvement Activities		Y

 Projected Beneficiaries
 Total
 Low
 Mod
 Low/Mod%

 # of Persons
 710
 235
 188
 59.58

Projected Accomplishments

of Targeted Section 3 Labor Hours

of Section 3 Labor Hours

of Total Labor Hours

Activity funds eligible for DREF (Ike Only)

of Linear miles of Public Improvement

of Linear feet of Public Improvement

31175

Total

Proposed budgets for organizations carrying out Activity:

Responsible Organization Type Proposed Budget

Waller County Unknown \$4,333,273.00

Location Description:



Construction shall take place in Waller County at Diemer Road and Laneview Road. The Diemer Rd project is located within the HUD most impacted and distressed area, while the Laneview Rd project is located within the State of Texas most impacted and distressed area.

Activity Description:

Waller County shall repair and reconstruct the driving surface, sub-grade, and road base by milling, applying asphalt, and striping of several streets with incidental repairs to roadside ditches located area-wide and shall complete associated appurtenances. Subrecipient shall also reroute a section of Diemer Road with use of acquisition, excavation, road base, and asphalt and shall complete associated appurtenances. These activities will meet low to moderate income national objective.

Environmental Assessment: UNDERWAY

Environmental Reviews: None

Activity Attributes: None

Activity Supporting Documents:

Document HP_SUR_C180_WallerCountyLMI.pdf



Grantee Activity Number: INF_HMID_LMI_20-065-064-

C182 CalhounCounty F&D

Activity Title: Flood and Drainage Facilities

Activity Type:

Rehabilitation/reconstruction of a public improvement

Project Number:

0006

Projected Start Date:

01/20/2020

Project Draw Block by HUD:

Not Blocked

Activity Draw Block by HUD:

Not Blocked

Block Drawdown By Grantee:

Not Blocked

National Objective:

Low/Mod: Benefit to low- and moderate-income persons/families

Activity Status:

Under Way

Project Title:

Local Infrastructure Program

Projected End Date:

10/30/2026

Project Draw Block Date by HUD:

08/18/2026 by Steven Edwards

Activity Draw Block Date by HUD:

Total Budget:

Grant Number Total Budget Most Impacted and Distressed Budget

B-17-DM-48-0001 \$ 1,345,680.18 \$ 1,345,680.18

B-18-DP-48-0001 \$ 0.00 \$ 0.00

<u>Total:</u> **\$ 1,345,680.18 \$ 1,345,680.18**

Other Funds: \$ 0.00

Total: \$ 1,345,680.18

Benefit Report Type:

Area Benefit (Census)

Ancillary Activities

None

Projected Beneficiaries Total Low Mod Low/Mod%

Total

of Persons 2240 970 295 56.47

Projected Accomplishments

of Elevated Structures

of Linear feet of Public Improvement 56875



LMI%:	56.47
-------	-------

Responsible Organization

Organization Type

Proposed Budget

CALHOUN COUNTY

Local Government

\$ 1,345,680.18

Location Description:

Construction shall take place in Calhoun County at the Alamo Beach Drainage Area 1 - 7.

Activity Description:

Calhoun County shall install storm sewer outfalls, culverts, and end treatments, excavate ditches, and complete associated appurtenances. These activities will meet low to moderate income national objective.

Environmental Assessment: UNDERWAY

Environmental Reviews: None

Activity Attributes: None

Activity Supporting Documents: None



Grantee Activity Number: INF_HMID_LMI_20-065-064-

C182_CalhounCounty_PF

Activity Title: Public Facilities

Activity Type:

Rehabilitation/reconstruction of public facilities

Project Number:

0006

Projected Start Date:

01/20/2020

Project Draw Block by HUD:

Not Blocked

Activity Draw Block by HUD:

Not Blocked

Block Drawdown By Grantee:

Not Blocked

National Objective:

Low/Mod: Benefit to low- and moderate-income persons/families

Activity Status:

Under Way

Project Title:

Local Infrastructure Program

Projected End Date:

10/30/2027

Project Draw Block Date by HUD:

08/18/2026 by Steven Edwards

Activity Draw Block Date by HUD:

08/18/2026 by Steven Edwards

Total Budget:

Grant Number Total Budget Most Impacted and Distressed Budget

B-17-DM-48-0001 \$ 1,994,636.85 \$ 1,994,636.85

B-18-DP-48-0001 \$ 0.00 \$ 0.00

<u>Total:</u> **\$ 1,994,636.85 \$ 1,994,636.85**

Other Funds: \$ 0.00

Total: \$ 1,994,636.85

Benefit Report Type:

Area Benefit (Census)

Ancillary Activities

Responsible Organization	Grant Number	Activity Type	Project #	RLF	Activity #	Activity Title	PIA Name	Primary
Alvin, City of	P-17-TX-48- HIM1	Rehabilitation/re construction of public facilities	0006		INF_HMID_LMI_20- 065-060- C175_Alvin_PF	Public Facilities		
Hardin, County of	P-17-TX-48- HIM1	Rehabilitation/re construction of public facilities	0006		INF_HMID_LMI_20- 065-145- C857_HardinCounty _PF	Public Facilities		
Robstown, City of	P-17-TX-48- HIM1	Rehabilitation/re construction	0006		INF_HMID_LMI_20- 065-066-	Public Facilities		



Responsible Organization	Grant Number	Activity Type	Project #	RLF	Activity #	Activity Title	PIA Name	Primary
Robstown, City of	P-17-TX-48- HIM1	of public facilities	0006		C192_Robstown	Public Facilities		
Refugio County	P-17-TX-48- HIM1	Rehabilitation/re construction of public facilities	0006		INF_HMID_LMI_20- 065-110- C306_RefugioCount y_PF	Public Facilities		
Nueces County	P-17-TX-48- HIM1	Rehabilitation/re construction of public facilities	0006		INF_HMID_LMI_20- 065-091- C254_NuecesCount y_PF	Public Facilities		
Orange	P-17-TX-48- HIM1	Rehabilitation/re construction of public facilities	0006		INF_HMID_LMI_20- 065-140- C594_Orange_PF	Public Facilities		
CITY OF WEST ORANGE	P-17-TX-48- HIM1	Rehabilitation/re construction of public facilities	0006		INF_HMID_LMI_20- 065-119- C390_WestOrange_ PF	Public Facilities		
Texas General Land Office	P-17-TX-48- HIM1	Rehabilitation/re construction of public facilities	0006		INF_HMID_LMI_Gr anteeSupport[H5b]_ PF	Infrastructure Grantee Suppor for Subrecipient HMID LMI Public Facilities Activities		Y
Projected Beneficia	ries	1		•	Total	Low	Mod	Low/Mod%
# of Persons					6895	2085	1445	51.20
Projected Accompli	shments				Total			

of Elevated Structures

of public facilities

LMI%:

Proposed budgets for organizations carrying out Activity:

Responsible Organization Organization Type Proposed Budget Local Government \$ 1,994,636.85

2

CALHOUN COUNTY

Location Description:

Construction shall take place in Calhoun County at the Magnolia Beach Fire Station and Little Chocolate Bay Park.

Activity Description:

Calhoun County shall demolish and dispose of the existing Magnolia Beach Fire Station, construct a new fire station and new ADA-compliant parking lot, install a generator, and complete associated appurtenances; and furnish and install covered picnic areas, new parking facilities, playground equipment, lighted ADA-compliant 6-foot wide walking paths, rebuild a road bridge; remove and replace 2 ADA-compliant fishing piers, and complete associated appurtenances. These activities will meet low to moderate income national objective.

Environmental Assessment: UNDERWAY

Environmental Reviews: None

Activity Attributes: None



51.2

Environmental Reviews:	None		
Activity Supporting Documents:		None	



Grantee Activity Number: INF_HMID_LMI_20-065-066-C192_Robstown

Activity Title: Public Facilities

Activity Type:

Rehabilitation/reconstruction of public facilities

Project Number:

0006

Projected Start Date:

02/14/2020

Project Draw Block by HUD:

Not Blocked

Activity Draw Block by HUD:

Not Blocked

Block Drawdown By Grantee:

Not Blocked

National Objective:

Low/Mod: Benefit to low- and moderate-income persons/families

Activity Status:

Under Way

Project Title:

Local Infrastructure Program

Projected End Date:

10/31/2024

Project Draw Block Date by HUD:

08/18/2026 by Steven Edwards

Activity Draw Block Date by HUD:

Total Budget:

Grant Number Total Budget Most Impacted and Distressed Budget

B-17-DM-48-0001 \$ 100,000.00 \$ 100,000.00

B-18-DP-48-0001 \$ 0.00 \$ 0.00

Total: **\$ 100,000.00 \$ 100,000.00**

Other Funds: \$ 0.00

Total: \$ 100,000.00

Benefit Report Type:

Area Benefit (Survey)

Ancillary Activities

Responsible Organization	Grant Number	Activity Type	Project #	RLF	Activity #	Activity Title	PIA Name	Primary
Alvin, City of	P-17-TX-48- HIM1	Rehabilitation/re construction of public facilities	0006		INF_HMID_LMI_20- 065-060- C175_Alvin_PF	Public Facilities		
Hardin, County of	P-17-TX-48- HIM1	Rehabilitation/re construction of public facilities	0006		INF_HMID_LMI_20- 065-145- C857_HardinCounty _PF	Public Facilities		
CALHOUN COUNTY	P-17-TX-48- HIM1	Rehabilitation/re construction of public	0006		INF_HMID_LMI_20- 065-064- C182_CalhounCo	Public Facilities		



Responsible Organization	Grant Number	Activity Type	Project #	RLF	Activity #	Activity Title	PIA Name	Primary
CALHOUN COUNTY	P-17-TX-48- HIM1	facilities	0006		unty_PF	Public Facilities		
Refugio County	P-17-TX-48- HIM1	Rehabilitation/re construction of public facilities	0006		INF_HMID_LMI_20- 065-110- C306_RefugioCount v PF	Public Facilities		
Nueces County	P-17-TX-48- HIM1	Rehabilitation/re construction of public facilities	0006		INF_HMID_LMI_20- 065-091- C254_NuecesCount y_PF	Public Facilities		
Orange	P-17-TX-48- HIM1	Rehabilitation/re construction of public facilities	0006		INF_HMID_LMI_20- 065-140- C594_Orange_PF	Public Facilities		
CITY OF WEST ORANGE	P-17-TX-48- HIM1	Rehabilitation/re construction of public facilities	0006		INF_HMID_LMI_20- 065-119- C390_WestOrange_ PF	Public Facilities		
Texas General Land Office	P-17-TX-48- HIM1	Rehabilitation/re construction of public facilities	0006		INF_HMID_LMI_Gr anteeSupport[H5b]_ PF	Infrastructure Grantee Support for Subrecipient HMID LMI Public Facilities Activities		Y

 Projected Beneficiaries
 Total
 Low
 Mod
 Low/Mod%

 # of Persons
 11515
 5070
 1575
 57.71

Total

1

Projected Accomplishments

of Elevated Structures

of public facilities

Proposed budgets for organizations carrying out Activity:

Responsible OrganizationOrganization TypeProposed BudgetRobstown, City ofLocal Government\$ 100,000.00

Location Description:

Construction shall take place in the City of Robstown at the Police Department. This project constitutes a city-wide benefit to the persons of City of Robstown.

Activity Description:

The City of Robstown shall install one (1) generator and complete associated appurtenances. These activities will meet low to moderate income national objective.

Environmental Assessment: UNDERWAY

Environmental Reviews: None

Activity Attributes: None

Activity Supporting Documents:



Environmental Reviews: None

Document HP_LMISD_C192_Robstown.pdf



Grantee Activity Number: INF_HMID_LMI_20-065-068-C194_Bayside

Activity Title: Street Improvements

Activity Type:

Construction/reconstruction of streets

Project Number:

0006

Projected Start Date:

01/23/2020

Project Draw Block by HUD:

Not Blocked

Activity Draw Block by HUD:

Not Blocked

Block Drawdown By Grantee:

Not Blocked

National Objective:

Low/Mod: Benefit to low- and moderate-income persons/families

Activity Status:

Completed

Project Title:

Local Infrastructure Program

Projected End Date:

04/30/2024

Project Draw Block Date by HUD:

08/18/2026 by Steven Edwards

Activity Draw Block Date by HUD:

Total Budget:

Grant Number Total Budget Most Impacted and Distressed Budget

B-17-DM-48-0001 \$ 720,124.55 \$ 720,124.55

B-18-DP-48-0001 \$ 0.00 \$ 0.00

<u>Total:</u> **\$ 720,124.55 \$ 720,124.55**

Other Funds: \$ 0.00

Total: \$ 720,124.55

Benefit Report Type:

Area Benefit (Survey)

Ancillary Activities

Responsible Organization	Grant Number	Activity Type	Project #	RLF	Activity #	Activity Title	PIA Name	Primary
City of Plum Grove	P-17-TX-48- HIM1	Construction/rec onstruction of streets	0006		INF_HMID_LMI_20- 065-117- C378_PlumGrove	Street Improvements		
Liverpool, city of	P-17-TX-48- HIM1	Construction/rec onstruction of streets	0006		INF_HMID_LMI_20- 065-043- C129_Liverpool	Street Improvements		
Woodsboro, City of	P-17-TX-48- HIM1	Construction/rec onstruction of streets	0006		INF_HMID_LMI_20- 065-070- C196_Woodsboro	Street Improvements		
Refugio, Town of	P-17-TX-48- HIM1	Construction/rec onstruction	0006		INF_HMID_LMI_20- 065-057-	Street Improvements		



Responsible Organization	Grant Number	Activity Type	Project #	RLF	Activity #	Activity Title	PIA Name	Primary
Refugio, Town of	P-17-TX-48- HIM1	of streets	0006		C169_Refugio_SI	Street Improvements		
East Bernard City Hall	P-17-TX-48- HIM1	Construction/rec onstruction of streets	0006		INF_HMID_LMI_20- 065-022- C079_EastBernard	Street Improvements		
Nome	P-17-TX-48- HIM1	Construction/rec onstruction of streets	0006		INF_HMID_LMI_20- 065-027- C092_Nome	Street Improvements		
TAFT, CITY OF	P-17-TX-48- HIM1	Construction/rec onstruction of streets	0006		INF_HMID_LMI_20- 065-097-C269_Taft	Street Improvements		
Aransas, County Of	P-17-TX-48- HIM1	Construction/rec onstruction of streets	0006		INF_HMID_LMI_20- 065-098- C270_AransasCoun ty_SI	Street Improvements		
Hardin, County of	P-17-TX-48- HIM1	Construction/rec onstruction of streets	0006		INF_HMID_LMI_20- 065-145- C857_HardinCounty SI	Street Improvements		
Patton Village, City of	P-17-TX-48- HIM1	Construction/rec onstruction of streets	0006		INF_HMID_LMI_20- 065-082- C235_PattonVillage	Street Improvements		
City of Galveston	P-17-TX-48- HIM1	Construction/rec onstruction of streets	0006		INF_HMID_LMI_20- 065-001- B947_Galveston	Street Improvements		
Liberty, County of	P-17-TX-48- HIM1	Construction/rec onstruction of streets	0006		INF_HMID_LMI_20- 065-095- C264_LibertyCounty	Street Improvements		
CITY OF BROOKSIDE VILLAGE	P-17-TX-48- HIM1	Construction/rec onstruction of streets	0006		INF_HMID_LMI_20- 065-037- C118_Brookside	Street Improvements		
Santa Fe	P-17-TX-48- HIM1	Construction/rec onstruction of streets	0006		INF_HMID_LMI_20- 065-026- C093_SantaFe_SI	Street Improvements		
Port Lavaca	P-17-TX-48- HIM1	Construction/rec onstruction of streets	0006		INF_HMID_LMI_20- 065-071- C198_PortLavaca_ SI	Street Improvements		
Vidor	P-17-TX-48- HIM1	Construction/rec onstruction of streets	0006		INF_HMID_LMI_20- 065-120- C407_Vidor_SI	Street Improvements		
Silsbee	P-17-TX-48- HIM1	Construction/rec onstruction of streets	0006		INF_HMID_LMI_20- 065-102- C275_Silsbee_SI	Street Improvements		
Refugio County	P-17-TX-48- HIM1	Construction/rec onstruction of streets	0006		INF_HMID_LMI_20- 065-110- C306_RefugioCount y_SI	Street Improvements		
San Jacinto County	P-17-TX-48- HIM1	Construction/rec onstruction of streets	0006		INF_HMID_LMI_20- 065-093- C261_SanJacintoC ounty	Street Improvements		
Nueces County	P-17-TX-48- HIM1	Construction/rec onstruction of streets	0006		INF_HMID_LMI_20- 065-091- C254_NuecesCount y_SI	Street Improvements		
Tyler County	P-17-TX-48- HIM1	Construction/rec onstruction of streets	0006		INF_HMID_LMI_20- 065-087- C248_TylerCounty_ SI	Street Improvements		
Newton County	P-17-TX-48- HIM1	Construction/rec onstruction of streets	0006		INF_HMID_LMI_20- 065-101- C274_NewtonCount y	Street Improvements		
Fulton	P-17-TX-48- HIM1	Construction/rec onstruction of streets	0006		INF_HMIĎ_LMI_20- 065-054- C164_Fulton_SI	Street Improvements		
Victoria County	P-17-TX-48- HIM1	Construction/rec onstruction	0006		INF_HMID_LMI_20- 065-094-	Street Improvements		



Organization	Number		r roject #	IXLI	Activity #		r iA Name	
Victoria County	P-17-TX-48- HIM1	of streets	0006		C262_VictoriaCount	Street Improvements		
Polk County	P-17-TX-48- HIM1	Construction/rec onstruction of streets	0006		y_SI INF_HMID_LMI_20- 065-018- C064_PolkCounty	Street Improvements		
CITY OF WEST ORANGE	P-17-TX-48- HIM1	Construction/rec onstruction of streets	0006		INF_HMID_LMI_20- 065-119- C390_WestOrange_ SI	Street Improvements		
Pinehurst	P-17-TX-48- HIM1	Construction/rec onstruction of streets	0006		INF_HMID_LMI_20- 065-034- C113_Pinehurst_SI	Street Improvements		
Jasper County	P-17-TX-48- HIM1	Construction/rec onstruction of streets	0006		INF_HMID_LMI_20- 065-013- C049_JasperCounty	Street Improvements		
Matagorda County	P-17-TX-48- HIM1	Construction/rec onstruction of streets	0006		INF_HMID_LMI_20- 065-123- C430_MatagordaCo unty_SI	Street Improvements		
China	P-17-TX-48- HIM1	Construction/rec onstruction of streets	0006		INF_HMID_LMI_20- 065-049- C156 China	Street Improvements		
Kountze	P-17-TX-48- HIM1	Construction/rec onstruction of streets	0006		INF_HMID_LMI_20- 065-152- C921_Kountze_SI	Street Improvements		
Waller County	P-17-TX-48- HIM1	Construction/rec onstruction of streets	0006		INF_HMID_LMI_20- 065-062- C180_WallerCounty	Street Improvements		
Groves	P-17-TX-48- HIM1	Construction/rec onstruction of streets	0006		INF_HMID_LMI_20- 065-039- C120_Groves_SI	Street Improvements		
Texas General Land Office	P-17-TX-48- HIM1	Construction/rec onstruction of streets	0006		INF_HMID_LMI_Gr anteeSupport[H5b]_ SI	Infrastructure Grantee Support for Subrecipient HMID LMI Street Improvement Activities		Y
rojected Beneficia	ries	1		1	Total	Low	Mod	Low/Mod

Project # RLF

Activity Title

Activity #

Primary

PIA Name

Projected BeneficiariesTotalLowModLow/Mod# of Persons2651013852.45

Total

10104

Projected Accomplishments
of Linear feet of Public Improvement

Proposed budgets for organizations carrying out Activity:

Activity Type

Grant

Responsible OrganizationOrganization TypeProposed BudgetBaysideUnknown\$ 720,124.55

Location Description:

Responsible

Construction shall take place in the Town of Bayside at Division Street, West First Street, Spoonbill Dr., Third Street, East First Street, First St., Third St., Second St. from Spoonbill Dr. to Mitchel Dr., and Second St. from Mitchell Dr. to Park St.

Activity Description:

The Town of Bayside shall repair and reconstruct the driving surface, sub-grade, and road base by excavating;



applying 4-inch limestone base, geogrid textile subgrade, and two-course asphalt surface; conducting incidental repairs to roadside ditches and culverts located city-wide; and completing all associated appurtenances. These activities will meet low to moderate income national objective.

Environmental Assessment: COMPLETED

Environmental Reviews: None

Activity Attributes: None

Activity Supporting Documents:

Document HP_SUR_C194_Bayside.pdf



Grantee Activity Number: INF_HMID_LMI_20-065-069-C195_Lumberton

Activity Title: Flood and Drainage Facilities

Activity Type:

Rehabilitation/reconstruction of a public improvement

Project Number:

0006

Projected Start Date:

01/21/2020

Project Draw Block by HUD:

Not Blocked

Activity Draw Block by HUD:

Not Blocked

Block Drawdown By Grantee:

Not Blocked

National Objective:

Low/Mod: Benefit to low- and moderate-income persons/families

Activity Status:

Under Way

Project Title:

Local Infrastructure Program

Projected End Date:

02/28/2024

Project Draw Block Date by HUD:

08/18/2026 by Steven Edwards

Activity Draw Block Date by HUD:

Total Budget:

Grant Number Total Budget Most Impacted and Distressed Budget

B-17-DM-48-0001 \$ 1,820,656.54 \$ 1,820,656.54

B-18-DP-48-0001 \$ 0.00 \$ 0.00

<u>Total:</u> **\$ 1,820,656.54 \$ 1,820,656.54**

Other Funds: \$ 0.00

Total: \$ 1,820,656.54

Benefit Report Type:

Area Benefit (Survey)

Ancillary Activities

None

Projected Beneficiaries Total Low Mod Low/Mod%

of Persons 1292 694 53.72

Projected Accomplishments Total

of Elevated Structures

of Linear feet of Public Improvement 11980



Responsible Organization

Organization Type

Proposed Budget

Lumberton Unknown \$1,820,656.54

Location Description:

Construction shall take place in the City of Lumberton at Kent Street, Green Branch, Horn Road, Dan Road and Carolina Street.

Activity Description:

The City of Lumberton shall line the drainage ditch with concrete, reconstruct a detention pond levee, regrade the ditch to the original cross section along 3,800 linear feet of the detention pond, and complete associated appurtenances. These activities will meet low to moderate income national objective.

Environmental Assessment: UNDERWAY

Environmental Reviews: None

Activity Attributes: None

Activity Supporting Documents:

Document HP_SUR_C195_LumbertonLMI.pdf



Grantee Activity Number: INF_HMID_LMI_20-065-070-C196_Woodsboro

Activity Title: Street Improvements

Activity Type:

Construction/reconstruction of streets

Project Number:

0006

Projected Start Date:

02/18/2020

Project Draw Block by HUD:

Not Blocked

Activity Draw Block by HUD:

Not Blocked

Block Drawdown By Grantee:

Not Blocked

National Objective:

Low/Mod: Benefit to low- and moderate-income persons/families

Activity Status:

Completed

Project Title:

Local Infrastructure Program

Projected End Date:

10/30/2023

Project Draw Block Date by HUD:

08/18/2026 by Steven Edwards

Activity Draw Block Date by HUD:

Total Budget:

Grant Number Total Budget Most Impacted and Distressed Budget

B-17-DM-48-0001 \$ 1,246,216.44 \$ 1,246,216.44

B-18-DP-48-0001 \$ 0.00 \$ 0.00

Total: \$ 1,246,216.44 \$ 1,246,216.44

Other Funds: \$ 0.00

Total: \$ 1,246,216.44

Benefit Report Type:

Area Benefit (Survey)

Ancillary Activities

Responsible Organization	Grant Number	Activity Type	Project #	RLF	Activity #	Activity Title	PIA Name	Primary
City of Plum Grove	P-17-TX-48- HIM1	Construction/rec onstruction of streets	0006		INF_HMID_LMI_20- 065-117- C378_PlumGrove	Street Improvements		
Liverpool, city of	P-17-TX-48- HIM1	Construction/rec onstruction of streets	0006		INF_HMID_LMI_20- 065-043- C129_Liverpool	Street Improvements		
Refugio, Town of	P-17-TX-48- HIM1	Construction/rec onstruction of streets	0006		INF_HMID_LMI_20- 065-057- C169_Refugio_SI	Street Improvements		
East Bernard City Hall	P-17-TX-48- HIM1	Construction/rec onstruction	0006		INF_HMID_LMI_20- 065-022-	Street Improvements		



Responsible Organization	Grant Number	Activity Type	Project #	RLF	Activity #	Activity Title	PIA Name	Primary
East Bernard City Hall	P-17-TX-48- HIM1	of streets	0006		C079_EastBernard	Street Improvements		
Nome	P-17-TX-48- HIM1	Construction/rec onstruction of streets	0006		INF_HMID_LMI_20- 065-027- C092_Nome	Street Improvements		
TAFT, CITY OF	P-17-TX-48- HIM1	Construction/rec onstruction of streets	0006		INF_HMID_LMI_20- 065-097-C269_Taft	Street Improvements		
Aransas, County Of	P-17-TX-48- HIM1	Construction/rec onstruction of streets	0006		INF_HMID_LMI_20- 065-098- C270_AransasCoun ty_SI	Street Improvements		
Hardin, County of	P-17-TX-48- HIM1	Construction/rec onstruction of streets	0006		INF_HMID_LMI_20- 065-145- C857_HardinCounty _SI	Street Improvements		
Patton Village, City of	P-17-TX-48- HIM1	Construction/rec onstruction of streets	0006		INF_HMID_LMI_20- 065-082- C235_PattonVillage	Street Improvements		
City of Galveston	P-17-TX-48- HIM1	Construction/rec onstruction of streets	0006		INF_HMID_LMI_20- 065-001- B947_Galveston	Street Improvements		
Liberty, County of	P-17-TX-48- HIM1	Construction/rec onstruction of streets	0006		INF_HMID_LMI_20- 065-095- C264_LibertyCounty	Street Improvements		
CITY OF BROOKSIDE VILLAGE	P-17-TX-48- HIM1	Construction/rec onstruction of streets	0006		INF_HMID_LMI_20- 065-037- C118 Brookside	Street Improvements		
Santa Fe	P-17-TX-48- HIM1	Construction/rec onstruction of streets	0006		INF_HMID_LMI_20- 065-026- C093_SantaFe_SI	Street Improvements		
Port Lavaca	P-17-TX-48- HIM1	Construction/rec onstruction of streets	0006		INF_HMID_LMI_20- 065-071- C198_PortLavaca_ SI	Street Improvements		
Vidor	P-17-TX-48- HIM1	Construction/rec onstruction of streets	0006		INF_HMID_LMI_20- 065-120- C407 Vidor SI	Street Improvements		
Silsbee	P-17-TX-48- HIM1	Construction/rec onstruction of streets	0006		INF_HMID_LMI_20- 065-102- C275_Silsbee_SI	Street Improvements		
Refugio County	P-17-TX-48- HIM1	Construction/rec onstruction of streets	0006		INF_HMID_LMI_20- 065-110- C306_RefugioCount y_SI	Street Improvements		
San Jacinto County	P-17-TX-48- HIM1	Construction/rec onstruction of streets	0006		INF_HMID_LMI_20- 065-093- C261_SanJacintoC ounty	Street Improvements		
Nueces County	P-17-TX-48- HIM1	Construction/rec onstruction of streets	0006		INF_HMID_LMI_20- 065-091- C254_NuecesCount y_SI	Street Improvements		
Tyler County	P-17-TX-48- HIM1	Construction/rec onstruction of streets	0006		INF_HMID_LMI_20- 065-087- C248_TylerCounty_ SI	Street Improvements		
Newton County	P-17-TX-48- HIM1	Construction/rec onstruction of streets	0006		INF_HMID_LMI_20- 065-101- C274_NewtonCount v	Street Improvements		
Fulton	P-17-TX-48- HIM1	Construction/rec onstruction of streets	0006		INF_HMID_LMI_20- 065-054- C164_Fulton_SI	Street Improvements		
Victoria County	P-17-TX-48- HIM1	Construction/rec onstruction of streets	0006		INF_HMID_LMI_20- 065-094- C262_VictoriaCount y_SI	Street Improvements		
Polk County	P-17-TX-48- HIM1	Construction/rec onstruction	0006		INF_HMID_LMI_20- 065-018-	Street Improvements		



Responsible Organization	Grant Number	Activity Type	Project #	RLF	Activity #	Activity Title	PIA Name	Primary
Polk County	P-17-TX-48- HIM1	of streets	0006		C064_PolkCounty	Street Improvements		
CITY OF WEST ORANGE	P-17-TX-48- HIM1	Construction/rec onstruction of streets	0006		INF_HMID_LMI_20- 065-119- C390_WestOrange_ SI	Street Improvements		
Pinehurst	P-17-TX-48- HIM1	Construction/rec onstruction of streets	0006		INF_HMID_LMI_20- 065-034- C113_Pinehurst_SI	Street Improvements		
Jasper County	P-17-TX-48- HIM1	Construction/rec onstruction of streets	0006		INF_HMID_LMI_20- 065-013- C049_JasperCounty	Street Improvements		
Matagorda County	P-17-TX-48- HIM1	Construction/rec onstruction of streets	0006		INF_HMID_LMI_20- 065-123- C430_MatagordaCo unty_SI	Street Improvements		
China	P-17-TX-48- HIM1	Construction/rec onstruction of streets	0006		INF_HMID_LMI_20- 065-049- C156_China	Street Improvements		
Kountze	P-17-TX-48- HIM1	Construction/rec onstruction of streets	0006		INF_HMID_LMI_20- 065-152- C921_Kountze_SI	Street Improvements		
Bayside	P-17-TX-48- HIM1	Construction/rec onstruction of streets	0006		INF_HMID_LMI_20- 065-068- C194_Bayside	Street Improvements		
Waller County	P-17-TX-48- HIM1	Construction/rec onstruction of streets	0006		INF_HMID_LMI_20- 065-062- C180_WallerCounty	Street Improvements		
Groves	P-17-TX-48- HIM1	Construction/rec onstruction of streets	0006		INF_HMID_LMI_20- 065-039- C120_Groves_SI	Street Improvements		
Texas General Land Office	P-17-TX-48- HIM1	Construction/rec onstruction of streets	0006		INIT LIMIT LAW Co	Infrastructure Grantee Support for Subrecipient HMID LMI Street Improvement Activities		Y

Projected BeneficiariesTotalLowModLow/Mod%# of Persons139650731959.17

Projected Accomplishments

Total 18200

of Linear feet of Public Improvement

Proposed budgets for organizations carrying out Activity:

Woodsboro, City of Local Government \$ 1,246,216.44

Location Description:

Construction shall take place in the Town of Woodsboro at Third Street (Ashby-Pugh), Fifth Street, Terminal Street, Third Street (Johnson-1360), Johnson Street, Arno Street, Driscoll Street, Davis Street, Julia Street and Magnolia Street.

Activity Description:

The Town of Woodsboro shall repair and reconstruct the driving surface, sub-grade, and road base by milling,



installing new road base material, installing geogrid textile, and applying 1.5; HMAC pavement on several streets with associated ditch cleaning/regrading and incidental repairs to water and sewer lines and shall complete associated appurtenances. These activities will meet low to moderate income national objective.

Environmental Assessment: COMPLETED

Environmental Reviews: None

Activity Attributes: None

Activity Supporting Documents:

Document HP_SUR_C196_Woodsboro.pdf



Grantee Activity Number: INF_HMID_LMI_20-065-071-

C198 PortLavaca F&D

Activity Title: Flood and Drainage Facilities

Activity Type:

Rehabilitation/reconstruction of a public improvement

Project Number:

0006

Projected Start Date:

02/10/2020

Project Draw Block by HUD:

Not Blocked

Activity Draw Block by HUD:

Not Blocked

Block Drawdown By Grantee:

Not Blocked

National Objective:

Low/Mod: Benefit to low- and moderate-income persons/families

Activity Status:

Under Way

Project Title:

Local Infrastructure Program

Projected End Date:

04/30/2025

Project Draw Block Date by HUD:

08/18/2026 by Steven Edwards

Activity Draw Block Date by HUD:

Total Budget:

Grant Number Total Budget Most Impacted and Distressed Budget

B-17-DM-48-0001 \$ 2,309,949.53 \$ 2,309,949.53

B-18-DP-48-0001 \$ 0.00 \$ 0.00

<u>Total:</u> \$ 2,309,949.53 \$ 2,309,949.53

Other Funds: \$ 0.00

Total: \$ 2,309,949.53

Benefit Report Type:

Area Benefit (Census)

Ancillary Activities

None

Projected Beneficiaries

Total Low Mod Low/Mod%
of Persons 745 300 165 62 42

Projected Accomplishments Total

of Elevated Structures

of Linear feet of Public Improvement 14900



LMI%:	62.42
-------	-------

Responsible Organization Organization Type Proposed Budget

Port Lavaca Unknown \$ 2,309,949.53

Location Description:

Construction shall take place in the City of Port Lavaca at East Chestnut Street, South Street, Benavides Street, Ann Street, Center Street, MLK Drive, West Alice Wilkens Street, Trinity Street, Nueces Street, San Antonio Street, Benavides Street, Ann Street, Center Street, MLK Drive, Lavaca Street, Juanita Street, Trinity Street, and Mulberry Street.

Activity Description:

The City of Port Lavaca shall install reinforced concrete pipe, box culverts, inlets, junction boxes, outfall structures, curbs, utility relocation, and drainage ditch improvements and shall complete associated appurtenances. These activities will meet low to moderate income national objective.

Environmental Assessment: UNDERWAY

Environmental Reviews: None

Activity Attributes: None

Activity Supporting Documents: None



Grantee Activity Number: INF_HMID_LMI_20-065-071-

C198_PortLavaca_SI

Activity Title: Street Improvements

Activity Type:

Construction/reconstruction of streets

Project Number:

0006

Projected Start Date:

02/10/2020

Project Draw Block by HUD:

Not Blocked

Activity Draw Block by HUD:

Not Blocked

Block Drawdown By Grantee:

Not Blocked

National Objective:

Low/Mod: Benefit to low- and moderate-income persons/families

Activity Status:

Under Way

Project Title:

Local Infrastructure Program

Projected End Date:

04/30/2025

Project Draw Block Date by HUD:

08/18/2026 by Steven Edwards

Activity Draw Block Date by HUD:

Total Budget:

Grant Number Total Budget Most Impacted and Distressed Budget

B-17-DM-48-0001 \$ 2,938,095.17 \$ 2,938,095.17

B-18-DP-48-0001 \$ 0.00 \$ 0.00

<u>Total:</u> **\$ 2,938,095.17 \$ 2,938,095.17**

Other Funds: \$ 0.00

Total: \$ 2,938,095.17

Benefit Report Type:

Area Benefit (Census)

Ancillary Activities

Responsible Organization	Grant Number	Activity Type	Project #	RLF	Activity #	Activity Title	PIA Name	Primary
City of Plum Grove	P-17-TX-48- HIM1	Construction/rec onstruction of streets	0006		INF_HMID_LMI_20- 065-117- C378_PlumGrove	Street Improvements		
Liverpool, city of	P-17-TX-48- HIM1	Construction/rec onstruction of streets	0006		INF_HMID_LMI_20- 065-043- C129_Liverpool	Street Improvements		
Woodsboro, City of	P-17-TX-48- HIM1	Construction/rec onstruction of streets	0006		INF_HMID_LMI_20- 065-070- C196_Woodsboro	Street Improvements		
Refugio, Town of	P-17-TX-48-	Construction/r	0006		INF_HMID_LMI_20	Street		



Responsible Organization	Grant Number	Activity Type	Project #	RLF	Activity #	Activity Title	PIA Name	Primary
Refugio, Town of	HIM1	econstruction of streets	0006		-065-057- C169_Refugio_SI	Improvements		
East Bernard City Hall	P-17-TX-48- HIM1	Construction/rec onstruction of streets	0006		INF_HMID_LMI_20- 065-022- C079_EastBernard	Street Improvements		
Nome	P-17-TX-48- HIM1	Construction/rec onstruction of streets	0006		INF_HMID_LMI_20- 065-027- C092_Nome	Street Improvements		
TAFT, CITY OF	P-17-TX-48- HIM1	Construction/rec onstruction of streets	0006		INF_HMID_LMI_20- 065-097-C269_Taft	Street Improvements		
Aransas, County Of	P-17-TX-48- HIM1	Construction/rec onstruction of streets	0006		INF_HMID_LMI_20- 065-098- C270_AransasCoun ty_SI	Street Improvements		
Hardin, County of	P-17-TX-48- HIM1	Construction/rec onstruction of streets	0006		INF_HMID_LMI_20- 065-145- C857_HardinCounty SI	Street Improvements		
Patton Village, City of	P-17-TX-48- HIM1	Construction/rec onstruction of streets	0006		INF_HMID_LMI_20- 065-082- C235_PattonVillage	Street Improvements		
City of Galveston	P-17-TX-48- HIM1	Construction/rec onstruction of streets	0006		INF_HMID_LMI_20- 065-001- B947_Galveston	Street Improvements		
Liberty, County of	P-17-TX-48- HIM1	Construction/rec onstruction of streets	0006		INF_HMID_LMI_20- 065-095- C264_LibertyCounty	Street Improvements		
CITY OF BROOKSIDE VILLAGE	P-17-TX-48- HIM1	Construction/rec onstruction of streets	0006		INF_HMID_LMI_20- 065-037- C118_Brookside	Street Improvements		
Santa Fe	P-17-TX-48- HIM1	Construction/rec onstruction of streets	0006		INF_HMID_LMI_20- 065-026- C093_SantaFe_SI	Street Improvements		
Vidor	P-17-TX-48- HIM1	Construction/rec onstruction of streets	0006		INF_HMID_LMI_20- 065-120- C407_Vidor_SI	Street Improvements		
Silsbee	P-17-TX-48- HIM1	Construction/rec onstruction of streets	0006		INF_HMID_LMI_20- 065-102- C275_Silsbee_SI	Street Improvements		
Refugio County	P-17-TX-48- HIM1	Construction/rec onstruction of streets	0006		INF_HMID_LMI_20- 065-110- C306_RefugioCount y_SI	Street Improvements		
San Jacinto County	P-17-TX-48- HIM1	Construction/rec onstruction of streets	0006		INF_HMID_LMI_20- 065-093- C261_SanJacintoC ounty	Street Improvements		
Nueces County	P-17-TX-48- HIM1	Construction/rec onstruction of streets	0006		INF_HMID_LMI_20- 065-091- C254_NuecesCount y_SI	Street Improvements		
Tyler County	P-17-TX-48- HIM1	Construction/rec onstruction of streets	0006		INF_HMID_LMI_20- 065-087- C248_TylerCounty_ SI	Street Improvements		
Newton County	P-17-TX-48- HIM1	Construction/rec onstruction of streets	0006		INF_HMID_LMI_20- 065-101- C274_NewtonCount y	Street Improvements		
Fulton	P-17-TX-48- HIM1	Construction/rec onstruction of streets	0006		INF_HMID_LMI_20- 065-054- C164_Fulton_SI	Street Improvements		
Victoria County	P-17-TX-48- HIM1	Construction/rec onstruction of streets	0006		INF_HMID_LMI_20- 065-094- C262_VictoriaCount y_SI	Street Improvements		
Polk County	P-17-TX-48- HIM1	Construction/rec onstruction	0006		INF_HMID_LMI_20- 065-018-	Street Improvements		



Responsible Organization	Grant Number	Activity Type	Project #	RLF	Activity #	Activity Title	PIA Name	Primary
Polk County	P-17-TX-48- HIM1	of streets	0006		C064_PolkCounty	Street Improvements		
CITY OF WEST ORANGE	P-17-TX-48- HIM1	Construction/rec onstruction of streets	0006		INF_HMID_LMI_20- 065-119- C390_WestOrange_ SI	Street Improvements		
Pinehurst	P-17-TX-48- HIM1	Construction/rec onstruction of streets	0006		INF_HMID_LMI_20- 065-034- C113_Pinehurst_SI	Street Improvements		
Jasper County	P-17-TX-48- HIM1	Construction/rec onstruction of streets	0006		INF_HMID_LMI_20- 065-013- C049_JasperCounty	Street		
Matagorda County	P-17-TX-48- HIM1	Construction/rec onstruction of streets	0006		INF_HMID_LMI_20- 065-123- C430_MatagordaCo unty SI	Street		
China	P-17-TX-48- HIM1	Construction/rec onstruction of streets	0006		INF_HMID_LMI_20- 065-049- C156 China	Street Improvements		
Kountze	P-17-TX-48- HIM1	Construction/rec onstruction of streets	0006		INF_HMID_LMI_20- 065-152- C921 Kountze SI	Street Improvements		
Bayside	P-17-TX-48- HIM1	Construction/rec onstruction of streets	0006		INF_HMID_LMI_20- 065-068- C194_Bayside	Improvements		
Waller County	P-17-TX-48- HIM1	Construction/rec onstruction of streets	0006		INF_HMID_LMI_20- 065-062- C180_WallerCounty	Street		
Groves	P-17-TX-48- HIM1	Construction/rec onstruction of streets	0006		INF_HMID_LMI_20- 065-039- C120_Groves_SI	Street Improvements		
Texas General Land Office	P-17-TX-48- HIM1	Construction/rec onstruction of streets	0006		INF_HMID_LMI_Gr anteeSupport[H5b]_ SI	Infrastructure Grantee Support for Subrecipient HMID LMI Street Improvement Activities		Y
Projected Beneficia	ries	1	<u> </u>		Total	Low	Mod	Low/Mod%
of Persons					745	300	165	62.42

Projected Accomplishments # of Linear feet of Public Improvement **Total**

14180

LMI%: 62.42

Proposed budgets for organizations carrying out Activity:

Responsible Organization Organization Type Proposed Budget Port Lavaca Unknown \$ 2,938,095.17

Location Description:

Construction shall take place in the City of Port Lavaca at East Chestnut Street, South Street, Benavides Street, Ann Street, Center Street, MLK Drive, West Alice Wilkens Street, Trinity Street, Nueces Street, San Antonio Street, Benavides Street, Ann Street, Center Street, MLK Drive, Lavaca Street, Juanita Street, Trinity Street, and Mulberry Street.

Activity Description:



The City of Port Lavaca shall repair and reconstruct the driving surface, sub-grade, and road base by milling, applying asphalt, and installing driveways and shall complete associated appurtenances. These activities will meet low to moderate income national objective.

Environmental Assessment: UNDERWAY

Environmental Reviews: None

Activity Attributes: None

Activity Supporting Documents: None



Grantee Activity Number: INF_HMID_LMI_20-065-072-

C199_VillageofJonesCreek

Activity Title: Flood and Drainage Facilities

Activity Type:

Rehabilitation/reconstruction of a public improvement

Project Number:

0006

Projected Start Date:

02/27/2020

Project Draw Block by HUD:

Not Blocked

Activity Draw Block by HUD:

Not Blocked

Block Drawdown By Grantee:

Not Blocked

National Objective:

Low/Mod: Benefit to low- and moderate-income persons/families

Activity Status:

Under Way

Project Title:

Local Infrastructure Program

Projected End Date:

02/29/2024

Project Draw Block Date by HUD:

08/18/2026 by Steven Edwards

Activity Draw Block Date by HUD:

Total Budget:

Grant Number Total Budget Most Impacted and Distressed Budget

B-17-DM-48-0001 \$ 200,859.00 \$ 200,859.00

B-18-DP-48-0001 \$ 0.00 \$ 0.00

<u>Total:</u> **\$ 200,859.00 \$ 200,859.00**

Other Funds: \$ 0.00

Total: \$ 200,859.00

Benefit Report Type:

Area Benefit (Survey)

Ancillary Activities

None

Projected Beneficiaries

Total Low Mod Low/Mod%
of Persons

Projected Accomplishments Total

of Elevated Structures

of Linear feet of Public Improvement 5625



Responsible Organization

Organization Type

Proposed Budget

Jones Creek, Village of

Local Government

\$ 200,859.00

Location Description:

Construction shall take place in the Village of Jones Creek at Stephen F. Austin Road and Frontier Lane.

Activity Description:

The Village of Jones Creek shall remove and replace deteriorated and/or undersized culverts, clean/regrade ditches, and complete associated appurtenances. These activities will meet low to moderate income national objective.

Environmental Assessment: UNDERWAY

Environmental Reviews: None

Activity Attributes: None

Activity Supporting Documents:

Document HP_SUR_C199_JonesCreek.pdf



Grantee Activity Number: INF_HMID_LMI_20-065-073-C200_Kirbyville

Activity Title: Sewer Facilities

Activity Type:

Construction/reconstruction of water/sewer lines or systems

Project Number:

0006

Projected Start Date:

01/15/2020

Project Draw Block by HUD:

Not Blocked

Activity Draw Block by HUD:

Not Blocked

Block Drawdown By Grantee:

Not Blocked

National Objective:

Low/Mod: Benefit to low- and moderate-income persons/families

Activity Status:

Completed

Project Title:

Local Infrastructure Program

Projected End Date:

09/30/2023

Project Draw Block Date by HUD:

08/18/2026 by Steven Edwards

Activity Draw Block Date by HUD:

Total Budget:

Grant Number Total Budget Most Impacted and Distressed Budget

B-17-DM-48-0001 \$ 102,430.25 \$ 102,430.25

B-18-DP-48-0001 \$ 0.00 \$ 0.00

<u>Total:</u> **\$ 102,430.25 \$ 102,430.25**

Other Funds: \$ 0.00

Total: \$ 102,430.25

Benefit Report Type:

Area Benefit (Survey)

Ancillary Activities

None

 Projected Beneficiaries
 Total
 Low
 Mod
 Low/Mod%

 # of Persons
 2330
 995
 510
 64.59

Projected Accomplishments Total

of public facilities 1



Responsible Organization

Organization Type

Proposed Budget

Kirbyville

Unknown

\$ 102,430.25

Location Description:

Construction shall take place in the City of Kirbyville at City Wastewater Treatment Plant - 304 S. Smith Street. This project constitutes a city-wide benefit to the persons of City of Kirbyville.

Activity Description:

The City of Kirbyville shall abandon the damaged main trunk line and the wet well; install new sewer main and manholes, manifold connections to sludge drying beds, and one sludge drying bed filter media; conduct pavement repairs; and complete associated appurtenances. These activities will meet low to moderate income national objective.

Environmental Assessment: COMPLETED

Environmental Reviews: None

Activity Attributes: None

Activity Supporting Documents:

Document HP_LMISD_C200_KirbyvilleLMI.pdf



Grantee Activity Number: INF_HMID_LMI_20-065-077-C219_MissouriCity

Activity Title: Flood and Drainage Facilities

Activity Type:

Rehabilitation/reconstruction of a public improvement

Project Number:

0006

Projected Start Date:

02/18/2020

Project Draw Block by HUD:

Not Blocked

Activity Draw Block by HUD:

Not Blocked

Block Drawdown By Grantee:

Not Blocked

National Objective:

Low/Mod: Benefit to low- and moderate-income persons/families

Activity Status:

Under Way

Project Title:

Local Infrastructure Program

Projected End Date:

09/30/2024

Project Draw Block Date by HUD:

08/18/2026 by Steven Edwards

Activity Draw Block Date by HUD:

Total Budget:

Grant Number Total Budget Most Impacted and Distressed Budget

B-17-DM-48-0001 \$ 954,306.00 \$ 954,306.00

B-18-DP-48-0001 \$ 0.00 \$ 0.00

<u>Total:</u> \$ 954,306.00 \$ 954,306.00

Other Funds: \$ 0.00

Total: \$ 954,306.00

Benefit Report Type:

Area Benefit (Census)

Ancillary Activities

None

Projected Beneficiaries Total Low Mod Low/Mod%

of Persons 4195 1250 805 48.99

Projected Accomplishments Total

of Elevated Structures

of Linear feet of Public Improvement 6000

LMI%: 48.99



Responsible Organization

Organization Type

Proposed Budget

Missouri City

Local Government

\$ 954,306.00

Location Description:

Construction shall take place in the City of Missouri City at Cangelosi Ditch.

Activity Description:

The City of Missouri City shall widen the existing Cangelosi Ditch by extending it approximately 6,000 linear feet, widen the channel bottom width, raise the banks, and complete associated appurtenances. These activities will meet low to moderate income national objective. Missouri City was identified by HUD as an FY2019 Exception Grantee (based on 2011-2015 ACS data), reducing their LMI threshold for benefit to 41.98%.

Environmental Reviews: None

Activity Attributes: None

Activity Supporting Documents: None



Grantee Activity Number: INF_HMID_LMI_20-065-078-

C221_SanPatricioCounty

Activity Title: Flood and Drainage Facilities

Activity Type:

Rehabilitation/reconstruction of a public improvement

Project Number:

0006

Projected Start Date:

02/03/2020

Project Draw Block by HUD:

Not Blocked

Activity Draw Block by HUD:

Not Blocked

Block Drawdown By Grantee:

Not Blocked

National Objective:

Low/Mod: Benefit to low- and moderate-income persons/families

Activity Status:

Under Way

Project Title:

Local Infrastructure Program

Projected End Date:

06/30/2025

Project Draw Block Date by HUD:

08/18/2026 by Steven Edwards

Activity Draw Block Date by HUD:

Total Budget:

Grant Number Total Budget Most Impacted and Distressed Budget

B-17-DM-48-0001 \$ 2,041,280.00 \$ 2,041,280.00

B-18-DP-48-0001 \$ 0.00 \$ 0.00

<u>Total:</u> **\$ 2,041,280.00 \$ 2,041,280.00**

Other Funds: \$ 0.00

Total: \$ 2,041,280.00

Benefit Report Type:

Area Benefit (Survey)

Ancillary Activities

None

Projected BeneficiariesTotalLowModLow/Mod%# of Persons1870102516563.64

Projected Accomplishments Total

of Targeted Section 3 Labor Hours

of Section 3 Labor Hours



of Total Labor Hours

of Elevated Structures

Activity funds eligible for DREF (Ike Only)

of cable feet of public utility

of Linear miles of Public Improvement

of Linear feet of Public Improvement 16712

Proposed budgets for organizations carrying out Activity:

Responsible Organization Type Proposed Budget

San Patricio County Unknown \$2,041,280.00

Location Description:

Construction shall take place in San Patricio County at Rancho Chico Site 1 5th St, Rancho Chico Site 2 Gonzalez St, Rancho Chico Site 3 Mary's St., Rancho Chico Site 4 Naranjo St., Rancho Chico Site 5 Villarreal St., Rancho Chico Site 6 Antonia St, Rancho Chico Site 7 Ricardo Ave, Rancho Chico Site 8 Esperanza St., Rancho Chico Site 9 Railroad Ave, Taft SW Site 1, Taft SW E. Pecan St. Site 2, Taft SW Peach St. Site 3, Taft SW Rubio St. Site 4, and Taft SW Verde St. Site 5. This project constitutes a local unit of government-wide benefit to the persons of the Census Designated Places of Rancho Chico and Taft Southwest.

Activity Description:

San Patricio County shall replace storm sewer culverts, regrade roadside ditches, install outfall ditches with associated pavement repair, and complete associated appurtenances. These activities will meet low to moderate income national objective.

Environmental Assessment: UNDERWAY

Environmental Reviews: None

Activity Attributes: None

Activity Supporting Documents:

Document HP_LMISD_C221_SanPatricioCountyLMI.pdf



Grantee Activity Number: INF_HMID_LMI_20-065-080-C233_Richwood

Activity Title: Sewer Facilities

Activity Type:

Construction/reconstruction of water/sewer lines or systems

Project Number:

0006

Projected Start Date:

02/20/2020

Project Draw Block by HUD:

Not Blocked

Activity Draw Block by HUD:

Not Blocked

Block Drawdown By Grantee:

Not Blocked

National Objective:

Low/Mod: Benefit to low- and moderate-income persons/families

Activity Status:

Under Way

Project Title:

Local Infrastructure Program

Projected End Date:

02/29/2024

Project Draw Block Date by HUD:

08/18/2026 by Steven Edwards

Activity Draw Block Date by HUD:

Total Budget:

Grant Number Total Budget Most Impacted and Distressed Budget

B-17-DM-48-0001 \$ 603,153.00 \$ 603,153.00

B-18-DP-48-0001 \$ 0.00 \$ 0.00

<u>Total:</u> \$ 603,153.00 \$ 603,153.00

Other Funds: \$ 0.00

Total: \$ 603,153.00

Benefit Report Type:

Area Benefit (Survey)

Ancillary Activities

None

Projected Beneficiaries Total Low Mod Low/Mod%

of Persons 95 31 37 71.58

Projected Accomplishments

of Linear feet of Public Improvement

2816



Responsible Organization

Organization Type

Proposed Budget

Richwood, City of Local Government

\$ 603,153.00

Location Description:

Construction shall take place in the City of Richwood at Easement off Briar Creek Dr. - 500 LF Southeast of Magnolia Ln. to manhole 135 LF Northwest, Easement Parallel to Briar Creek Dr. - End point of Site 1 to the manhole off Oyster Creek Dr., Quail Run Dr. - Oyster Creek Dr. to manhole 525 LF East, Easement off Quail Run Dr. - End point of Site 3 to 132 LF South, Easement parallel to Quail Run Dr. - Ending point of Site 4 to 275 LF East, Cypress Ct. - Cypress Dr. to 337 LF North and Cypress Ct. - Sycamore Dr. to 490 LF South.

Activity Description:

The City of Richwood shall replace sewer lines by pipe-bursting, manholes, and reconnections and complete associated appurtenances. These activities will meet low to moderate income national objective.

Environmental Assessment: UNDERWAY

Environmental Reviews: None

Activity Attributes: None

Activity Supporting Documents:

Document HP_SUR_C233_Richwood.pdf



Grantee Activity Number: INF_HMID_LMI_20-065-081-C234_Wharton

Activity Title: Flood and Drainage Facilities

Activity Type:

Rehabilitation/reconstruction of a public improvement

Project Number:

0006

Projected Start Date:

02/26/2020

Project Draw Block by HUD:

Not Blocked

Activity Draw Block by HUD:

Not Blocked

Block Drawdown By Grantee:

Not Blocked

National Objective:

Low/Mod: Benefit to low- and moderate-income persons/families

Activity Status:

Under Way

Project Title:

Local Infrastructure Program

Projected End Date:

04/30/2027

Project Draw Block Date by HUD:

08/18/2026 by Steven Edwards

Activity Draw Block Date by HUD:

Total Budget:

Grant Number Total Budget Most Impacted and Distressed Budget

B-17-DM-48-0001 \$ 1,651,067.00 \$ 1,651,067.00

B-18-DP-48-0001 \$ 0.00 \$ 0.00

Total: \$ 1,651,067.00 \$ 1,651,067.00

Other Funds: \$ 0.00

Total: \$ 1,651,067.00

Benefit Report Type:

Area Benefit (Census)

Ancillary Activities

None

Projected Beneficiaries Total Low Mod Low/Mod%

of Persons 1081 674 62.35

Projected Accomplishments Total

of Targeted Section 3 Labor Hours

of Section 3 Labor Hours

of Total Labor Hours



cubic feet of stormwater storage added # of Elevated Structures Activity funds eligible for DREF (Ike Only) # of cable feet of public utility # of Linear miles of Public Improvement # of Linear feet of Public Improvement 3885 LMI%: 51.91 Proposed budgets for organizations carrying out Activity: **Responsible Organization Organization Type Proposed Budget** Wharton Local Government \$ 1,651,067.00 **Location Description:** Construction shall take place in the City of Wharton at SH 60, N Walnut St, N Abell St, and Speed St. **Activity Description:** The City of Wharton shall install and replace storm sewer culverts, regrade existing drainage ditches, install concrete slope paving within existing ditches, associated pavement repair, and complete associated appurtenances. These activities will meet low to moderate income national objective. **Environmental Assessment: UNDERWAY Environmental Reviews:** None **Activity Attributes:** None

Activity Supporting Documents: None



Grantee Activity Number: INF_HMID_LMI_20-065-082-

C235_PattonVillage

Activity Title: Street Improvements

Activity Type:

Construction/reconstruction of streets

Project Number:

0006

Projected Start Date:

02/10/2020

Project Draw Block by HUD:

Not Blocked

Activity Draw Block by HUD:

Not Blocked

Block Drawdown By Grantee:

Not Blocked

National Objective:

Low/Mod: Benefit to low- and moderate-income persons/families

Activity Status:

Completed

Project Title:

Local Infrastructure Program

Projected End Date:

04/30/2024

Project Draw Block Date by HUD:

08/18/2026 by Steven Edwards

Activity Draw Block Date by HUD:

Total Budget:

Grant Number Total Budget Most Impacted and Distressed Budget

B-17-DM-48-0001 \$ 475,106.00 \$ 475,106.00

B-18-DP-48-0001 \$ 0.00 \$ 0.00

<u>Total:</u> **\$ 475,106.00 \$ 475,106.00**

Other Funds: \$ 0.00

Total: \$ 475,106.00

Benefit Report Type:

Area Benefit (Survey)

Ancillary Activities

Responsible Organization	Grant Number	Activity Type	Project #	RLF	Activity #	Activity Title	PIA Name	Primary
City of Plum Grove	P-17-TX-48- HIM1	Construction/rec onstruction of streets	0006		INF_HMID_LMI_20- 065-117- C378_PlumGrove	Street Improvements		
Liverpool, city of	P-17-TX-48- HIM1	Construction/rec onstruction of streets	0006		INF_HMID_LMI_20- 065-043- C129_Liverpool	Street Improvements		
Woodsboro, City of	P-17-TX-48- HIM1	Construction/rec onstruction of streets	0006		INF_HMID_LMI_20- 065-070- C196_Woodsboro	Street Improvements		
Refugio, Town of	P-17-TX-48-	Construction/r	0006		INF_HMID_LMI_20	Street		



Responsible Organization	Grant Number	Activity Type	Project #	RLF	Activity #	Activity Title	PIA Name	Primary
Refugio, Town of	HIM1	econstruction of streets	0006		-065-057- C169_Refugio_SI	Improvements		
East Bernard City Hall	P-17-TX-48- HIM1	Construction/rec onstruction of streets	0006		INF_HMID_LMI_20- 065-022- C079_EastBernard	Street Improvements		
Nome	P-17-TX-48- HIM1	Construction/rec onstruction of streets	0006		INF_HMID_LMI_20- 065-027- C092_Nome	Street Improvements		
TAFT, CITY OF	P-17-TX-48- HIM1	Construction/rec onstruction of streets	0006		INF_HMID_LMI_20- 065-097-C269_Taft	Street Improvements		
Aransas, County Of	P-17-TX-48- HIM1	Construction/rec onstruction of streets	0006		INF_HMID_LMI_20- 065-098- C270_AransasCoun ty_SI	Street Improvements		
Hardin, County of	P-17-TX-48- HIM1	Construction/rec onstruction of streets	0006		INF_HMID_LMI_20- 065-145- C857_HardinCounty _SI	Street Improvements		
City of Galveston	P-17-TX-48- HIM1	Construction/rec onstruction of streets	0006		INF_HMID_LMI_20- 065-001- B947_Galveston	Street Improvements		
Liberty, County of	P-17-TX-48- HIM1	Construction/rec onstruction of streets	0006		INF_HMID_LMI_20- 065-095- C264_LibertyCounty	Street Improvements		
CITY OF BROOKSIDE VILLAGE	P-17-TX-48- HIM1	Construction/rec onstruction of streets	0006		INF_HMID_LMI_20- 065-037- C118_Brookside	Street Improvements		
Santa Fe	P-17-TX-48- HIM1	Construction/rec onstruction of streets	0006		INF_HMID_LMI_20- 065-026- C093_SantaFe_SI	Street Improvements		
Port Lavaca	P-17-TX-48- HIM1	Construction/rec onstruction of streets	0006		INF_HMID_LMI_20- 065-071- C198_PortLavaca_ SI	Street Improvements		
Vidor	P-17-TX-48- HIM1	Construction/rec onstruction of streets	0006		INF_HMID_LMI_20- 065-120- C407 Vidor SI	Street Improvements		
Silsbee	P-17-TX-48- HIM1	Construction/rec onstruction of streets	0006		INF_HMID_LMI_20- 065-102- C275_Silsbee_SI	Street Improvements		
Refugio County	P-17-TX-48- HIM1	Construction/rec onstruction of streets	0006		INF_HMID_LMI_20- 065-110- C306_RefugioCount y_SI	Street Improvements		
San Jacinto County	P-17-TX-48- HIM1	Construction/rec onstruction of streets	0006		INF_HMID_LMI_20- 065-093- C261_SanJacintoC ounty	Street Improvements		
Nueces County	P-17-TX-48- HIM1	Construction/rec onstruction of streets	0006		INF_HMID_LMI_20- 065-091- C254_NuecesCount y_SI	Street Improvements		
Tyler County	P-17-TX-48- HIM1	Construction/rec onstruction of streets	0006		INF_HMID_LMI_20- 065-087- C248_TylerCounty_ SI	Street Improvements		
Newton County	P-17-TX-48- HIM1	Construction/rec onstruction of streets	0006		INF_HMID_LMI_20- 065-101- C274_NewtonCount v	Street Improvements		
Fulton	P-17-TX-48- HIM1	Construction/rec onstruction of streets	0006		INF_HMIĎ_LMI_20- 065-054- C164_Fulton_SI	Street Improvements		
Victoria County	P-17-TX-48- HIM1	Construction/rec onstruction of streets	0006		INF_HMID_LMI_20- 065-094- C262_VictoriaCount y_SI	Street Improvements		
Polk County	P-17-TX-48- HIM1	Construction/rec onstruction	0006		INF_HMID_LMI_20- 065-018-	Street Improvements		



Responsible Organization	Grant Number	Activity Type	Project #	RLF	Activity #	Activity Title	PIA Name	Primary
Polk County	P-17-TX-48- HIM1	of streets	0006		C064_PolkCounty	Street Improvements		
CITY OF WEST ORANGE	P-17-TX-48- HIM1	Construction/rec onstruction of streets	0006		INF_HMID_LMI_20- 065-119- C390_WestOrange_ SI	Street Improvements		
Pinehurst	P-17-TX-48- HIM1	Construction/rec onstruction of streets	0006		INF_HMID_LMI_20- 065-034- C113_Pinehurst_SI	Street Improvements		
Jasper County	P-17-TX-48- HIM1	Construction/rec onstruction of streets	0006		INF_HMID_LMI_20- 065-013- C049_JasperCounty	Street Improvements		
Matagorda County	P-17-TX-48- HIM1	Construction/rec onstruction of streets	0006		INF_HMID_LMI_20- 065-123- C430_MatagordaCo unty_SI	Street Improvements		
China	P-17-TX-48- HIM1	Construction/rec onstruction of streets	0006		INF_HMID_LMI_20- 065-049- C156 China	Street Improvements		
Kountze	P-17-TX-48- HIM1	Construction/rec onstruction of streets	0006		INF_HMID_LMI_20- 065-152- C921_Kountze_SI	Street Improvements		
Bayside	P-17-TX-48- HIM1	Construction/rec onstruction of streets	0006		INF_HMID_LMI_20- 065-068- C194_Bayside	Street Improvements		
Waller County	P-17-TX-48- HIM1	Construction/rec onstruction of streets	0006		INF_HMID_LMI_20- 065-062- C180_WallerCounty	Street Improvements		
Groves	P-17-TX-48- HIM1	Construction/rec onstruction of streets	0006		INF_HMID_LMI_20- 065-039- C120_Groves_SI	Street Improvements		
Texas General Land Office	P-17-TX-48- HIM1	Construction/rec onstruction of streets	0006		INE HMID I MI Cr	Infrastructure Grantee Support for Subrecipient HMID LMI Street Improvement Activities		Y

Projected BeneficiariesTotalLowModLow/Mod%# of Persons192581555070.91

Projected Accomplishments

Total

of Linear feet of Public Improvement

5758

Proposed budgets for organizations carrying out Activity:

Responsible Organization Type Proposed Budget

Patton Village, City of Local Government \$475,106.00

Location Description:

Construction shall take place in the City of Patton Village at 1st Street, Twin Oaks Road, Nomie, Poole Street, and Smith Street. This project constitutes a city-wide benefit to the persons of City Patton Village.

Activity Description:



The City of Patton Village shall repair and reconstruct the driving surface, sub-grade, and road base by milling, applying asphalt, and striping of several streets with incidental repairs to roadside ditches located city-wide and shall complete all associated appurtenances. These activities will meet low to moderate income national objective.

Environmental Assessment: COMPLETED

Environmental Reviews: None

Activity Attributes: None

Activity Supporting Documents:

Document HP_LMISD_C235_PattonVillage.pdf



Grantee Activity Number: INF_HMID_LMI_20-065-083-C236_TexasCity

Activity Title: Flood and Drainage Facilities

Activity Type:

Rehabilitation/reconstruction of a public improvement

Project Number:

0006

Projected Start Date:

02/05/2020

Project Draw Block by HUD:

Not Blocked

Activity Draw Block by HUD:

Not Blocked

Block Drawdown By Grantee:

Not Blocked

National Objective:

Low/Mod: Benefit to low- and moderate-income persons/families

Activity Status:

Under Way

Project Title:

Local Infrastructure Program

Projected End Date:

05/31/2024

Project Draw Block Date by HUD:

08/18/2026 by Steven Edwards

Activity Draw Block Date by HUD:

Total Budget:

Grant Number Total Budget Most Impacted and Distressed Budget

B-17-DM-48-0001 \$ 2,208,638.80 \$ 2,208,638.80

B-18-DP-48-0001 \$ 0.00 \$ 0.00

<u>Total:</u> **\$ 2,208,638.80 \$ 2,208,638.80**

Other Funds: \$ 0.00

Total: \$ 2,208,638.80

Benefit Report Type:

Area Benefit (Survey)

Ancillary Activities

None

Projected BeneficiariesTotalLowModLow/Mod%# of Persons108393063.89

Projected Accomplishments Total

of Elevated Structures

of Linear feet of Public Improvement 2600



Responsible Organization

Organization Type

Proposed Budget

Texas City

Unknown

\$ 2,208,638.80

Location Description:

Construction shall take place in the City of Texas City at Texas Avenue Street and Drainage Improvements from 5th St to Bay St.

Activity Description:

The City of Texas City shall install storm sewer culverts, sidewalks, a wheel chair ramp, and two large storm manholes; make associated pavement repairs; and complete associated appurtenances. These activities will meet low to moderate income national objective.

Environmental Assessment: UNDERWAY

Environmental Reviews: None

Activity Attributes: None

Activity Supporting Documents:

Document HP_SUR_C236_TexasCityLMI.pdf



Grantee Activity Number: INF_HMID_LMI_20-065-084-

C243 PortNeches WF

Activity Title: Water Facilities

Activity Type:

Construction/reconstruction of water/sewer lines or systems

Project Number:

0006

Projected Start Date:

02/05/2020

Project Draw Block by HUD:

Not Blocked

Activity Draw Block by HUD:

Not Blocked

Block Drawdown By Grantee:

Not Blocked

National Objective:

Low/Mod: Benefit to low- and moderate-income persons/families

Activity Status:

Under Way

Project Title:

Local Infrastructure Program

Projected End Date:

01/31/2026

Project Draw Block Date by HUD:

08/18/2026 by Steven Edwards

Activity Draw Block Date by HUD:

Total Budget:

Grant Number Total Budget Most Impacted and Distressed Budget

B-17-DM-48-0001 \$ 2,032,691.70 \$ 2,032,691.70

B-18-DP-48-0001 \$ 0.00 \$ 0.00

<u>Total:</u> **\$ 2,032,691.70 \$ 2,032,691.70**

Other Funds: \$ 0.00

Total: \$ 2,032,691.70

Benefit Report Type:

Area Benefit (Survey)

Ancillary Activities

None

Projected Beneficiaries Total Low Mod Low/Mod%

of Persons 3516 1858 52.84

Projected Accomplishments Total

of Targeted Section 3 Labor Hours

of Section 3 Labor Hours



of Total Labor Hours

Activity funds eligible for DREF (Ike Only)

of Linear miles of Public Improvement

of Linear feet of Public Improvement

of public facilities

Proposed budgets for organizations carrying out Activity:

Responsible OrganizationOrganization TypeProposed BudgetPort NechesUnknown\$ 2,032,691,70

10048

1

Location Description:

Construction shall take place in the City of Port Neches at Water Tower #2 - 2310 Magnolia Port Neches, Texas, Easement along DD#7 Drainage Channel - DD#7 - Easement North of Twin City Hwy and Little Abbeyville - Georgia Avenue and Mockingbird Lane to Alabama Avenue and Hogaboom Road.

Activity Description:

The City of Port Neches shall demolish and remove the existing 250,000-gal water tower; install a new 300,000-gal elevated water tower with mixing system, piping, and electrical components and complete associated appurtenances. Subrecipient shall replace existing water lines and install 10" water lines by open cut, construct 600 LF of 10" water line by boring, connect new water lines to existing lines, install gate valves and fire hydrants and complete associated appurtenances. These activities will meet low to moderate income national objective.

Environmental Assessment: COMPLETED

Environmental Reviews: None

Activity Attributes: None

Activity Supporting Documents:

Document Port Neches Survey Summary.pdf



Grantee Activity Number: INF_HMID_LMI_20-065-086-C247_Ingleside

Activity Title: Flood and Drainage Facilities

Activity Type:

Rehabilitation/reconstruction of a public improvement

Project Number:

0006

Projected Start Date:

02/05/2020

Project Draw Block by HUD:

Not Blocked

Activity Draw Block by HUD:

Not Blocked

Block Drawdown By Grantee:

Not Blocked

National Objective:

Low/Mod: Benefit to low- and moderate-income persons/families

Activity Status:

Under Way

Project Title:

Local Infrastructure Program

Projected End Date:

06/30/2025

Project Draw Block Date by HUD:

08/18/2026 by Steven Edwards

Activity Draw Block Date by HUD:

Total Budget:

Grant Number Total Budget Most Impacted and Distressed Budget

B-17-DM-48-0001 \$ 1,956,296.00 \$ 1,956,296.00

B-18-DP-48-0001 \$ 0.00 \$ 0.00

Total: \$1,956,296.00 \$1,956,296.00

Other Funds: \$ 0.00

Total: \$ 1,956,296.00

Benefit Report Type:

Area Benefit (Survey)

Ancillary Activities

None

Projected BeneficiariesTotalLowModLow/Mod%# of Persons45314514564.02

Projected Accomplishments Total

of Elevated Structures

of Linear feet of Public Improvement 8465



Responsible Organization

Organization Type

Proposed Budget

Ingleside

Local Government

\$ 1,956,296.00

Location Description:

Construction shall take place in the City of Ingleside at Humble Street Earth Ditch Regrading, Amarillo Street Earth Ditch Regrading, Waco Street Earth Ditch Regrading, San Antonio Ave. Underground Drainage Improvements, Waco Street Underground Drainage Improvements, Mustang Drive Underground Drainage Improvement, 215 West of San Angelo Ave. & Mustang Drive Underground Drainage Improvements, 165 LF West of San Angelo Ave. in City ROW Concrete Lined Channel, 165 LF West of San Angelo Ave. in City ROW Concrete lined Channel.

Activity Description:

The City of Ingleside shall re-grade drainage ditches, concrete line earthen channels and redirect drainage flow to a new outfall location south of the project area. These activities will meet low to moderate income national objective.

Environmental Assessment: UNDERWAY

Environmental Reviews: None

Activity Attributes: None

Activity Supporting Documents:

Document HP_SUR_C247_InglesideLMI.pdf



Grantee Activity Number: INF_HMID_LMI_20-065-087-

C248 TylerCounty SF

Activity Title: Sewer Facilities

Activity Type:

Construction/reconstruction of water/sewer lines or systems

Project Number:

0006

Projected Start Date:

03/02/2020

Project Draw Block by HUD:

Not Blocked

Activity Draw Block by HUD:

Not Blocked

Block Drawdown By Grantee:

Not Blocked

National Objective:

Low/Mod: Benefit to low- and moderate-income persons/families

Activity Status:

Under Way

Project Title:

Local Infrastructure Program

Projected End Date:

02/28/2024

Project Draw Block Date by HUD:

08/18/2026 by Steven Edwards

Activity Draw Block Date by HUD:

Total Budget:

Grant Number Total Budget Most Impacted and Distressed Budget

B-17-DM-48-0001 \$ 103,259.37 \$ 103,259.37

B-18-DP-48-0001 \$ 0.00 \$ 0.00

<u>Total:</u> **\$ 103,259.37 \$ 103,259.37**

Other Funds: \$ 0.00

Total: \$ 103,259.37

Benefit Report Type:

Area Benefit (Survey)

Ancillary Activities

None

Projected BeneficiariesTotalLowModLow/Mod%# of Persons665278.79

Projected Accomplishments

of Linear feet of Public Improvement

1290



Responsible Organization

Organization Type

Proposed Budget

Tyler County

Unknown \$ 103,259.37

Location Description:

Construction shall take place in Tyler County along W. Live Oak Street, along S. Reid Street and Along Johnson Street.

Activity Description:

Tyler County shall rehabilitate sanitary sewer line and manholes, replace manholes, reconnect sewer service taps, remove and replace sewer main line cleanout, and complete associated appurtenances. These activities will meet low to moderate income national objective.

Environmental Assessment: UNDERWAY

Environmental Reviews: None

Activity Attributes: None

Activity Supporting Documents:

Document HP_SUR_C248_TylerCounty_SF.pdf



Grantee Activity Number: INF_HMID_LMI_20-065-087-

C248_TylerCounty_SI

Activity Title: Street Improvements

Activity Type:

Construction/reconstruction of streets

Project Number:

0006

Projected Start Date:

03/02/2020

Project Draw Block by HUD:

Not Blocked

Activity Draw Block by HUD:

Not Blocked

Block Drawdown By Grantee:

Not Blocked

National Objective:

Low/Mod: Benefit to low- and moderate-income persons/families

Activity Status:

Under Way

Project Title:

Local Infrastructure Program

Projected End Date:

02/28/2024

Project Draw Block Date by HUD:

08/18/2026 by Steven Edwards

Activity Draw Block Date by HUD:

Total Budget:

Grant Number Total Budget Most Impacted and Distressed Budget

B-17-DM-48-0001 \$ 249,596.55 \$ 249,596.55

B-18-DP-48-0001 \$ 0.00 \$ 0.00

<u>Total:</u> **\$ 249,596.55 \$ 249,596.55**

Other Funds: \$ 0.00

Total: \$ 249,596.55

Benefit Report Type:

Area Benefit (Survey)

Ancillary Activities

Responsible Organization	Grant Number	Activity Type	Project #	RLF	Activity #	Activity Title	PIA Name	Primary
City of Plum Grove	P-17-TX-48- HIM1	Construction/rec onstruction of streets	0006		INF_HMID_LMI_20- 065-117- C378_PlumGrove	Street Improvements		
Liverpool, city of	P-17-TX-48- HIM1	Construction/rec onstruction of streets	0006		INF_HMID_LMI_20- 065-043- C129_Liverpool	Street Improvements		
Woodsboro, City of	P-17-TX-48- HIM1	Construction/rec onstruction of streets	0006		INF_HMID_LMI_20- 065-070- C196_Woodsboro	Street Improvements		
Refugio, Town of	P-17-TX-48-	Construction/r	0006		INF_HMID_LMI_20	Street		



Responsible Organization	Grant Number	Activity Type	Project #	RLF	Activity #	Activity Title	PIA Name	Primary
Refugio, Town of	HIM1	econstruction of streets	0006		-065-057- C169_Refugio_SI	Improvements		
East Bernard City Hall	P-17-TX-48- HIM1	Construction/rec onstruction of streets	0006		INF_HMID_LMI_20- 065-022- C079_EastBernard	Street Improvements		
Nome	P-17-TX-48- HIM1	Construction/rec onstruction of streets	0006		INF_HMID_LMI_20- 065-027- C092_Nome	Street Improvements		
TAFT, CITY OF	P-17-TX-48- HIM1	Construction/rec onstruction of streets	0006		NF_HMID_LMI_20- 065-097-C269_Taft	Street Improvements		
Aransas, County Of	P-17-TX-48- HIM1	Construction/rec onstruction of streets	0006		INF_HMID_LMI_20- 065-098- C270_AransasCoun ty_SI	Street Improvements		
Hardin, County of	P-17-TX-48- HIM1	Construction/rec onstruction of streets	0006		INF_HMID_LMI_20- 065-145- C857_HardinCounty _SI	Street Improvements		
Patton Village, City of	P-17-TX-48- HIM1	Construction/rec onstruction of streets	0006		INF_HMID_LMI_20- 065-082- C235_PattonVillage	Street Improvements		
City of Galveston	P-17-TX-48- HIM1	Construction/rec onstruction of streets	0006		INF_HMID_LMI_20- 065-001- B947_Galveston	Street Improvements		
Liberty, County of	P-17-TX-48- HIM1	Construction/rec onstruction of streets	0006		INF_HMID_LMI_20- 065-095- C264_LibertyCounty	Street Improvements		
CITY OF BROOKSIDE VILLAGE	P-17-TX-48- HIM1	Construction/rec onstruction of streets	0006		INF_HMID_LMI_20- 065-037- C118_Brookside	Street Improvements		
Santa Fe	P-17-TX-48- HIM1	Construction/rec onstruction of streets	0006		INF_HMID_LMI_20- 065-026- C093_SantaFe_SI	Street Improvements		
Port Lavaca	P-17-TX-48- HIM1	Construction/rec onstruction of streets	0006		INF_HMID_LMI_20- 065-071- C198_PortLavaca_ SI	Street Improvements		
Vidor	P-17-TX-48- HIM1	Construction/rec onstruction of streets	0006		INF_HMID_LMI_20- 065-120- C407_Vidor_SI	Street Improvements		
Silsbee	P-17-TX-48- HIM1	Construction/rec onstruction of streets	0006		INF_HMID_LMI_20- 065-102- C275_Silsbee_SI	Street Improvements		
Refugio County	P-17-TX-48- HIM1	Construction/rec onstruction of streets	0006		INF_HMID_LMI_20- 065-110- C306_RefugioCount y_SI	Street Improvements		
San Jacinto County	P-17-TX-48- HIM1	Construction/rec onstruction of streets	0006		INF_HMID_LMI_20- 065-093- C261_SanJacintoC ounty	Street Improvements		
Nueces County	P-17-TX-48- HIM1	Construction/rec onstruction of streets	0006		INF_HMID_LMI_20- 065-091- C254_NuecesCount v SI	Street Improvements		
Newton County	P-17-TX-48- HIM1	Construction/rec onstruction of streets	0006		y_SI INF_HMID_LMI_20- 065-101- C274_NewtonCount y	Street Improvements		
Fulton	P-17-TX-48- HIM1	Construction/rec onstruction of streets	0006		INF_HMID_LMI_20- 065-054- C164_Fulton_SI	Street Improvements		
Victoria County	P-17-TX-48- HIM1	Construction/rec onstruction of streets	0006		INF_HMID_LMI_20- 065-094- C262_VictoriaCount y_SI	Street Improvements		
Polk County	P-17-TX-48- HIM1	Construction/rec onstruction	0006		INF_HMID_LMI_20- 065-018-	Street Improvements		



Responsible Organization	Grant Number	Activity Type	Project #	RLF	Activity #	Activity Title	PIA Name	Primary
Polk County	P-17-TX-48- HIM1	of streets	0006		C064_PolkCounty	Street Improvements		
CITY OF WEST ORANGE	P-17-TX-48- HIM1	Construction/rec onstruction of streets	0006		INF_HMID_LMI_20- 065-119- C390_WestOrange_ SI	Street Improvements		
Pinehurst	P-17-TX-48- HIM1	Construction/rec onstruction of streets	0006		INF_HMID_LMI_20- 065-034- C113_Pinehurst_SI	Street Improvements		
Jasper County	P-17-TX-48- HIM1	Construction/rec onstruction of streets	0006		INF_HMID_LMI_20- 065-013- C049_JasperCounty	Street Improvements		
Matagorda County	P-17-TX-48- HIM1	Construction/rec onstruction of streets	0006		INF_HMID_LMI_20- 065-123- C430_MatagordaCo unty_SI	Street Improvements		
China	P-17-TX-48- HIM1	Construction/rec onstruction of streets	0006		INF_HMID_LMI_20- 065-049- C156_China	Street Improvements		
Kountze	P-17-TX-48- HIM1	Construction/rec onstruction of streets	0006		INF_HMID_LMI_20- 065-152- C921_Kountze_SI	Street Improvements		
Bayside	P-17-TX-48- HIM1	Construction/rec onstruction of streets	0006		INF_HMID_LMI_20- 065-068- C194_Bayside	Street Improvements		
Waller County	P-17-TX-48- HIM1	Construction/rec onstruction of streets	0006		INF_HMID_LMI_20- 065-062- C180_WallerCounty	Street Improvements		
Groves	P-17-TX-48- HIM1	Construction/rec onstruction of streets	0006		INF_HMID_LMI_20- 065-039- C120_Groves_SI	Street Improvements		
Texas General Land Office	P-17-TX-48- HIM1	Construction/rec onstruction of streets	0006		INF_HMID_LMI_Gr anteeSupport[H5b]_ SI	Infrastructure Grantee Support for Subrecipient HMID LMI Street Improvement Activities		Y

Projected Beneficiaries Total Low Mod Low/Mod% # of Persons 66 57 86.36

Projected Accomplishments

Total

of Linear feet of Public Improvement

5600

Proposed budgets for organizations carrying out Activity:

Responsible Organization Organization Type

Proposed Budget

Tyler County

Unknown \$ 249,596.55

Location Description:

Construction shall take place in Tyler County at 16th Street, 17th Street, 19th Street and Lakeview Circle.

Activity Description:

Tyler County shall repair and reconstruct the driving surface, subgrade, and road base by milling, applying asphalt, and striping of several streets with incidental repairs to roadside ditches, and complete all associated appurtenances. These activities will meet low to moderate income national objective.



Environmental Assessment: UNDERWAY

Environmental Reviews: None

Activity Attributes: None

Activity Supporting Documents:

Document HP_SUR_C171_ToddMission_SI.pdf



Grantee Activity Number: INF_HMID_LMI_20-065-087-

C248 TylerCounty WF

Activity Title: Water Facilities

Activity Type:

Construction/reconstruction of water/sewer lines or systems

Project Number:

0006

Projected Start Date:

03/02/2020

Project Draw Block by HUD:

Not Blocked

Activity Draw Block by HUD:

Not Blocked

Block Drawdown By Grantee:

Not Blocked

National Objective:

Low/Mod: Benefit to low- and moderate-income persons/families

Activity Status:

Under Way

Project Title:

Local Infrastructure Program

Projected End Date:

02/28/2024

Project Draw Block Date by HUD:

08/18/2026 by Steven Edwards

Activity Draw Block Date by HUD:

Total Budget:

Grant Number Total Budget Most Impacted and Distressed Budget

B-17-DM-48-0001 \$ 214,753.43 \$ 214,753.43

B-18-DP-48-0001 \$ 0.00 \$ 0.00

<u>Total:</u> **\$ 214,753.43 \$ 214,753.43**

Other Funds: \$ 0.00

Total: \$ 214,753.43

Benefit Report Type:

Area Benefit (Census)

Ancillary Activities

None

Projected Beneficiaries Total Low Mod Low/Mod%

of Persons 1480 500 445 63.85

Projected Accomplishments

of Linear feet of Public Improvement

41600

LMI%: 63.85



Activity Supporting Documents:

Responsible Organization		Organization Type	Proposea Buage
Tyler County		Unknown	\$ 214,753.43
Location Description:			
Construction shall take place in Tyler Construction	ounty at FM 256.		
Activity Description:			
Tyler County shall construct an intercon low to moderate income national object	•	complete associated appurtenances. Thes	se activities will meet
Environmental Assessment:	UNDERWAY		
Environmental Reviews:	None		
Activity Attributes:	None		

None



Grantee Activity Number: INF_HMID_LMI_20-065-088-C249_SourLake_SF

Activity Title: Sewer Facilities

Activity Type:

Construction/reconstruction of water/sewer lines or systems

Project Number:

0006

Projected Start Date:

02/14/2020

Project Draw Block by HUD:

Not Blocked

Activity Draw Block by HUD:

Not Blocked

Block Drawdown By Grantee:

Not Blocked

National Objective:

Low/Mod: Benefit to low- and moderate-income persons/families

Activity Status:

Under Way

Project Title:

Local Infrastructure Program

Projected End Date:

04/30/2024

Project Draw Block Date by HUD:

08/18/2026 by Steven Edwards

Activity Draw Block Date by HUD:

Total Budget:

Grant Number Total Budget Most Impacted and Distressed Budget

B-17-DM-48-0001 \$ 2,327,142.50 \$ 2,327,142.50

B-18-DP-48-0001 \$ 0.00 \$ 0.00

Total: \$2,327,142.50 \$2,327,142.50

Other Funds: \$ 0.00

Total: \$ 2,327,142.50

Benefit Report Type:

Area Benefit (Survey)

Ancillary Activities

None

Projected Beneficiaries Total Low Mod Low/Mod%

of Persons 1906 983 51.57

Projected Accomplishments Total

of public facilities 1



Responsible Organization

Organization Type

Proposed Budget

Sour Lake Unknown \$ 2,327,142.50

Location Description:

Construction shall take place in the City of Sour Lake at City Wastewater Treatment Plant.

Activity Description:

The City of Sour Lake shall construct a 3.5-million-gallon earthen wet-weather flow-storage basin with concrete lining; install a floating aerator; construct a bypass return pump station; replace piping; construct an electrical and control system, security fencing, and access driveway; and complete associated appurtenances. These activities will meet low to moderate income national objective.

Environmental Assessment: UNDERWAY

Environmental Reviews: None

Activity Attributes: None

Activity Supporting Documents:

Document HP_SUR_C249_SourLakeLMI_SF.pdf



Grantee Activity Number: INF_HMID_LMI_20-065-090-C252_Rockport

Activity Title: Flood and Drainage Facilities

Activity Type:

Rehabilitation/reconstruction of a public improvement

Project Number:

0006

Projected Start Date:

01/21/2020

Project Draw Block by HUD:

Not Blocked

Activity Draw Block by HUD:

Not Blocked

Block Drawdown By Grantee:

Not Blocked

National Objective:

Low/Mod: Benefit to low- and moderate-income persons/families

Activity Status:

Under Way

Project Title:

Local Infrastructure Program

Projected End Date:

10/31/2026

Project Draw Block Date by HUD:

08/18/2026 by Steven Edwards

Activity Draw Block Date by HUD:

Total Budget:

Grant Number Total Budget Most Impacted and Distressed Budget

B-17-DM-48-0001 \$ 6,158,036.62 \$ 6,158,036.62

B-18-DP-48-0001 \$ 0.00 \$ 0.00

Total: \$ 6,158,036.62 \$ 6,158,036.62

Other Funds: \$ 0.00

Total: \$ 6,158,036.62

Benefit Report Type:

Area Benefit (Census)

Ancillary Activities

None

Projected Beneficiaries Total Low Mod Low/Mod%

of Persons 5565 3627 65.18

Projected Accomplishments Total

of Elevated Structures

of Linear feet of Public Improvement 10450

LMI%: 46.38



Responsible Organization Organization

Organization Type

Proposed Budget

Rockport Local Government \$ 6,158,036.62

Location Description:

Construction shall take place in the City of Rockport at Market Street, Hackberry Street, Sabinal Street, Ann Street, Orleans Street, Laurel Street and Magnolia Street.

Activity Description:

The City of Rockport shall replace storm sewer culverts; regrade roadside ditches; install outfall ditches, manholes, and junction boxes with associated pavement repair; and complete associated appurtenances. These activities will meet low to moderate income national objective.

Environmental Assessment: UNDERWAY

Environmental Reviews: None

Activity Attributes: None

Activity Supporting Documents: None



Grantee Activity Number: INF_HMID_LMI_20-065-091-

C254_NuecesCounty_PF

Activity Title: Public Facilities

Activity Type:

Rehabilitation/reconstruction of public facilities

Project Number:

0006

Projected Start Date:

03/03/2020

Project Draw Block by HUD:

Not Blocked

Activity Draw Block by HUD:

Not Blocked

Block Drawdown By Grantee:

Not Blocked

National Objective:

Low/Mod: Benefit to low- and moderate-income persons/families

Activity Status:

Under Way

Project Title:

Local Infrastructure Program

Projected End Date:

02/29/2024

Project Draw Block Date by HUD:

08/18/2026 by Steven Edwards

Activity Draw Block Date by HUD:

Total Budget:

Grant Number Total Budget Most Impacted and Distressed Budget

B-17-DM-48-0001 \$ 385,067.00 \$ 385,067.00

B-18-DP-48-0001 \$ 0.00 \$ 0.00

<u>Total:</u> **\$ 385,067.00 \$ 385,067.00**

Other Funds: \$ 0.00

Total: \$ 385,067.00

Benefit Report Type:

Area Benefit (Survey)

Ancillary Activities

Responsible Organization	Grant Number	Activity Type	Project #	RLF	Activity #	Activity Title	PIA Name	Primary
Alvin, City of	P-17-TX-48- HIM1	Rehabilitation/re construction of public facilities	0006		INF_HMID_LMI_20- 065-060- C175_Alvin_PF	Public Facilities		
Hardin, County of	P-17-TX-48- HIM1	Rehabilitation/re construction of public facilities	0006		INF_HMID_LMI_20- 065-145- C857_HardinCounty _PF	Public Facilities		
Robstown, City of	P-17-TX-48- HIM1	Rehabilitation/re construction	0006		INF_HMID_LMI_20- 065-066-	Public Facilities		



Responsible Organization	Grant Number	Activity Type	Project #	RLF	Activity #	Activity Title	PIA Name	Primary
Robstown, City of	P-17-TX-48- HIM1	of public facilities	0006		C192_Robstown	Public Facilities		
CALHOUN COUNTY	P-17-TX-48- HIM1	Rehabilitation/re construction of public facilities	0006		INF_HMID_LMI_20- 065-064- C182_CalhounCoun ty_PF	Public Facilities		
Refugio County	P-17-TX-48- HIM1	Rehabilitation/re construction of public facilities	0006		INF_HMID_LMI_20- 065-110- C306_RefugioCount y_PF	Public Facilities		
Orange	P-17-TX-48- HIM1	Rehabilitation/re construction of public facilities	0006		INF_HMID_LMI_20- 065-140- C594_Orange_PF	Public Facilities		
CITY OF WEST ORANGE	P-17-TX-48- HIM1	Rehabilitation/re construction of public facilities	0006		INF_HMID_LMI_20- 065-119- C390_WestOrange_ PF	Public Facilities		
Texas General Land Office	P-17-TX-48- HIM1	Rehabilitation/re construction of public facilities	0006		INF_HMID_LMI_Gr anteeSupport[H5b]_ PF	Infrastructure Grantee Support for Subrecipient HMID LMI Public Facilities Activities		Y

 Projected Beneficiaries
 Total
 Low
 Mod
 Low/Mod%

 # of Persons
 11515
 5070
 1575
 57.71

Total

1

Projected Accomplishments

of Elevated Structures

of public facilities

Proposed budgets for organizations carrying out Activity:

Responsible OrganizationOrganization TypeProposed BudgetNueces CountyUnknown\$ 385,067.00

Location Description:

Construction shall take place in Nueces County at Nueces County Emergency Notification Marquee Robstown, Texas. This

Activity Description:

Nueces County shall replace and install a new emergency notification marquee sign designed to withstand strong winds and heavy rains and shall complete associated appurtenances. These activities will meet low to moderate income national objective.

Environmental Assessment: UNDERWAY

Environmental Reviews: None

Activity Attributes: None

Activity Supporting Documents:



Environmental Reviews: None

Document HP_LMISD_C254_NuecesCountyLMI_PF.pdf



Grantee Activity Number: INF_HMID_LMI_20-065-091-

C254_NuecesCounty_SI

Activity Title: Street Improvements

Activity Type: Activity Status:

Construction/reconstruction of streets Under Way

Project Number: Project Title:

0006 Local Infrastructure Program

Projected Start Date: Projected End Date:

03/03/2020 02/29/2024

Project Draw Block by HUD: Project Draw Block Date by HUD:

Not Blocked 08/18/2026 by Steven Edwards

Activity Draw Block by HUD: Activity Draw Block Date by HUD:

Not Blocked

Block Drawdown By Grantee:

Not Blocked

National Objective:

Low/Mod: Benefit to low- and moderate-income persons/families

Total Budget:

Grant Number Total Budget Most Impacted and Distressed Budget

B-17-DM-48-0001 \$ 4,260,488.59 \$ 4,260,488.59

B-18-DP-48-0001 \$ 0.00 \$ 0.00

<u>Total:</u> **\$4,260,488.59 \$4,260,488.59**

Other Funds: \$ 0.00

Total: \$ 4,260,488.59

Benefit Report Type:

Area Benefit (Census)

Ancillary Activities

Responsible Organization	Grant Number	Activity Type	Project #	RLF	Activity #	Activity Title	PIA Name	Primary
City of Plum Grove	P-17-TX-48- HIM1	Construction/rec onstruction of streets	0006		INF_HMID_LMI_20- 065-117- C378_PlumGrove	Street Improvements		
Liverpool, city of	P-17-TX-48- HIM1	Construction/rec onstruction of streets	0006		INF_HMID_LMI_20- 065-043- C129_Liverpool	Street Improvements		
Woodsboro, City of	P-17-TX-48- HIM1	Construction/rec onstruction of streets	0006		INF_HMID_LMI_20- 065-070- C196_Woodsboro	Street Improvements		
Refugio, Town of	P-17-TX-48-	Construction/r	0006		INF_HMID_LMI_20	Street		



Responsible Organization	Grant Number	Activity Type	Project #	RLF	Activity #	Activity Title	PIA Name	Primary
Refugio, Town of	HIM1	econstruction of streets	0006		-065-057- C169_Refugio_SI	Improvements		
East Bernard City Hall	P-17-TX-48- HIM1	Construction/rec onstruction of streets	0006		INF_HMID_LMI_20- 065-022- C079_EastBernard	Street Improvements		
Nome	P-17-TX-48- HIM1	Construction/rec onstruction of streets	0006		INF_HMID_LMI_20- 065-027- C092_Nome	Street Improvements		
TAFT, CITY OF	P-17-TX-48- HIM1	Construction/rec onstruction of streets	0006		INF_HMID_LMI_20- 065-097-C269_Taft	Street Improvements		
Aransas, County Of	P-17-TX-48- HIM1	Construction/rec onstruction of streets	0006		INF_HMID_LMI_20- 065-098- C270_AransasCoun ty_SI	Street Improvements		
Hardin, County of	P-17-TX-48- HIM1	Construction/rec onstruction of streets	0006		INF_HMID_LMI_20- 065-145- C857_HardinCounty SI	Street Improvements		
Patton Village, City of	P-17-TX-48- HIM1	Construction/rec onstruction of streets	0006		INF_HMID_LMI_20- 065-082- C235_PattonVillage	Street Improvements		
City of Galveston	P-17-TX-48- HIM1	Construction/rec onstruction of streets	0006		INF_HMID_LMI_20- 065-001- B947_Galveston	Street Improvements		
Liberty, County of	P-17-TX-48- HIM1	Construction/rec onstruction of streets	0006		INF_HMID_LMI_20- 065-095- C264_LibertyCounty	Street Improvements		
CITY OF BROOKSIDE VILLAGE	P-17-TX-48- HIM1	Construction/rec onstruction of streets	0006		INF_HMID_LMI_20- 065-037- C118_Brookside	Street Improvements		
Santa Fe	P-17-TX-48- HIM1	Construction/rec onstruction of streets	0006		INF_HMID_LMI_20- 065-026- C093_SantaFe_SI	Street Improvements		
Port Lavaca	P-17-TX-48- HIM1	Construction/rec onstruction of streets	0006		INF_HMID_LMI_20- 065-071- C198_PortLavaca_ SI	Street Improvements		
Vidor	P-17-TX-48- HIM1	Construction/rec onstruction of streets	0006		INF_HMID_LMI_20- 065-120- C407_Vidor_SI	Street Improvements		
Silsbee	P-17-TX-48- HIM1	Construction/rec onstruction of streets	0006		INF_HMID_LMI_20- 065-102- C275_Silsbee_SI	Street Improvements		
Refugio County	P-17-TX-48- HIM1	Construction/rec onstruction of streets	0006		INF_HMID_LMI_20- 065-110- C306_RefugioCount y_SI	Street Improvements		
San Jacinto County	P-17-TX-48- HIM1	Construction/rec onstruction of streets	0006		INF_HMID_LMI_20- 065-093- C261_SanJacintoC ounty	Street Improvements		
Tyler County	P-17-TX-48- HIM1	Construction/rec onstruction of streets	0006		INF_HMID_LMI_20- 065-087- C248_TylerCounty_ SI	Street Improvements		
Newton County	P-17-TX-48- HIM1	Construction/rec onstruction of streets	0006		INF_HMID_LMI_20- 065-101- C274_NewtonCount V	Street Improvements		
Fulton	P-17-TX-48- HIM1	Construction/rec onstruction of streets	0006		INF_HMID_LMI_20- 065-054- C164_Fulton_SI	Street Improvements		
Victoria County	P-17-TX-48- HIM1	Construction/rec onstruction of streets	0006		INF_HMID_LMI_20- 065-094- C262_VictoriaCount y_SI	Street Improvements		
Polk County	P-17-TX-48- HIM1	Construction/rec onstruction	0006		INF_HMID_LMI_20- 065-018-	Street Improvements		



Responsible Organization	Grant Number	Activity Type	Project #	RLF	Activity #	Activity Title	PIA Name	Primary
Polk County	P-17-TX-48- HIM1	of streets	0006		C064_PolkCounty	Street Improvements		
CITY OF WEST ORANGE	P-17-TX-48- HIM1	Construction/rec onstruction of streets	0006		INF_HMID_LMI_20- 065-119- C390_WestOrange_ SI	Street Improvements		
Pinehurst	P-17-TX-48- HIM1	Construction/rec onstruction of streets	0006		INF_HMID_LMI_20- 065-034- C113_Pinehurst_SI	Street Improvements		
Jasper County	P-17-TX-48- HIM1	Construction/rec onstruction of streets	0006		INF_HMID_LMI_20- 065-013- C049_JasperCounty	Street		
Matagorda County	P-17-TX-48- HIM1	Construction/rec onstruction of streets	0006		INF_HMID_LMI_20- 065-123- C430_MatagordaCo unty SI	Street		
China	P-17-TX-48- HIM1	Construction/rec onstruction of streets	0006		INF_HMID_LMI_20- 065-049- C156_China	Street Improvements		
Kountze	P-17-TX-48- HIM1	Construction/rec onstruction of streets	0006		INF_HMID_LMI_20- 065-152- C921_Kountze_SI	Street Improvements		
Bayside	P-17-TX-48- HIM1	Construction/rec onstruction of streets	0006		INF_HMID_LMI_20- 065-068- C194_Bayside	Street Improvements		
Waller County	P-17-TX-48- HIM1	Construction/rec onstruction of streets	0006		INF_HMID_LMI_20- 065-062- C180_WallerCounty	Street Improvements		
Groves	P-17-TX-48- HIM1	Construction/rec onstruction of streets	0006		INF_HMID_LMI_20- 065-039- C120_Groves_SI	Street Improvements		
Texas General Land Office	P-17-TX-48- HIM1	Construction/rec onstruction of streets	0006		INF_HMID_LMI_Gr anteeSupport[H5b]_ SI	Infrastructure Grantee Support for Subrecipient HMID LMI Street Improvement Activities		Y
Projected Beneficia	l ries				Total	Low	Mod	Low/Mod

 Projected Beneficiaries
 Total
 Low
 Mod
 Low/Mod%

 # of Persons
 20870
 7495
 3365
 52.04

Total

Projected Accomplishments

of Linear feet of Public Improvement 26111

LMI%: 52.04

Proposed budgets for organizations carrying out Activity:

Responsible OrganizationOrganization TypeProposed BudgetNueces CountyUnknown\$ 4,260,488.59

Location Description:

Construction shall take place in Nueces County at County Road 67, County Road 69, Bauer Project and County Road 77 all in Robstown, Texas.

Activity Description:

Nueces County shall repair and reconstruct the driving surface, sub-grade, and road base by milling, applying asphalt, and striping of several streets with incidental repairs to roadside ditches and shall complete all



associated appurtenances. These activities will meet low to moderate income national objective.

Environmental Assessment: UNDERWAY

Environmental Reviews: None

Activity Attributes: None

Activity Supporting Documents: None



Grantee Activity Number: INF_HMID_LMI_20-065-092-

C257_FortBendCounty_ACQ

Activity Title: Acquisition General

Activity Type: Activity Status:

Acquisition - general Under Way

Project Number: Project Title:

0006 Local Infrastructure Program

Projected Start Date: Projected End Date:

03/10/2020 02/28/2026

Project Draw Block by HUD: Project Draw Block Date by HUD:

Not Blocked 08/18/2026 by Steven Edwards

Activity Draw Block by HUD: Activity Draw Block Date by HUD:

Not Blocked

Block Drawdown By Grantee:

Not Blocked

National Objective:

Low/Mod: Benefit to low- and moderate-income persons/families

Total Budget:

Grant Number Total Budget Most Impacted and Distressed Budget

B-17-DM-48-0001 \$ 3,582,281.05 \$ 3,582,281.05

B-18-DP-48-0001 \$ 0.00 \$ 0.00

<u>Total:</u> **\$ 3,582,281.05 \$ 3,582,281.05**

Other Funds: \$ 0.00

Total: \$ 3,582,281.05

Benefit Report Type:

Direct (Households)

Ancillary Activities

Responsible Organization	Grant Number	Activity Type	Project #	RLF	Activity #	Activity Title	PIA Name	Primary
Montgomery County	P-17-TX-48- HIM1	Acquisition - general	9999		INF_HMID_LMB_20 -065-136- C491_Montgomery County_ACQ- 05162024145542	Buyout Program		
Texas General Land Office	P-17-TX-48- HIM1	Acquisition - general	0006		INF_HMID_LMI_Gr anteeSupport[H5b]_ ACQ			Y



Responsible Organization	Grant Number	Activity Type	Project #	RLF	Activity #	Activity Title	PIA Name	Primary
Texas General Land Office	P-17-TX-48- HIM1	Acquisition - general	0006		INF_HMID_LMI_Gr anteeSupport[H5b]_ ACO	Acquisition - General Activities		Y

Projected Beneficiaries	Total	Low	Mod	Low/Mod%
# Renter Households				0.0
# Owner Households	19		19	100.00
# of Households	19		19	100.00
# of Permanent Jobs Created				0.0

Projected Accomplishments Total

of Singlefamily Units 19

of Multifamily Units

of Housing Units 19

Total acquisition compensation to owners

of Parcels acquired voluntarily

of Parcels acquired by admin settlement

of Parcels acquired by condemnation

of buildings (non-residential)

of Properties

Proposed budgets for organizations carrying out Activity:

Responsible OrganizationOrganization TypeProposed BudgetFort Bend CountyLocal Government\$ 3,582,281.05

Location Description:

Activities shall take place in Fort Bend County. Zip Codes 77053, 77083, 77099, 77406, 77407, 77417, 77423, 77435, 77441, 77444, 77450, 77451, 77459, 77461, 77464, 77469, 77471, 77476, 77477, 77478, 77479, 77481, 77485, 77487, 77489, 77494, 77498, 77545, 77583 and 77584.

Activity Description:

Fort Bend County will provide an acquisition program for non-residential properties affected by Hurricane Harvey. Assistance will be provided to non-residential property owners who are located in a floodway or reside in a repetitive flood area and who agree to relocate to outside the floodway or a location of reduced flood risk. These activities will meet low to moderate income national objective.

Environmental Assessment: UNDERWAY

Environmental Reviews: None

Activity Attributes: None

Activity Supporting Documents: None



Grantee Activity Number: INF_HMID_LMI_20-065-092-

C257_FortBendCounty_F&D

Activity Title: Flood and Drainage Facilities

Activity Type:

Rehabilitation/reconstruction of a public improvement

Project Number:

0006

Projected Start Date:

03/11/2020

Project Draw Block by HUD:

Not Blocked

Activity Draw Block by HUD:

Not Blocked

Block Drawdown By Grantee:

Not Blocked

National Objective:

Low/Mod: Benefit to low- and moderate-income persons/families

Activity Status:

Under Way

Project Title:

Local Infrastructure Program

Projected End Date:

02/28/2026

Project Draw Block Date by HUD:

08/18/2026 by Steven Edwards

Activity Draw Block Date by HUD:

Total Budget:

Grant Number Total Budget Most Impacted and Distressed Budget

B-17-DM-48-0001 \$ 13,740,994.95 \$ 13,740,994.95

B-18-DP-48-0001 \$ 0.00 \$ 0.00

<u>Total:</u> **\$ 13,740,994.95 \$ 13,740,994.95**

Other Funds: \$ 0.00

Total: \$ 13,740,994.95

Benefit Report Type:

Area Benefit (Census)

Ancillary Activities

None

Projected Beneficiaries Total Low Mod Low/Mod%

of Persons 18680 4625 4175 47.11

Projected Accomplishments Total

of Elevated Structures

of Linear feet of Public Improvement 29375



LMI%:	47.11
1111 /01	77.11

Proposed budgets for organizations carrying out Activity:

Responsible Organization Organization Type Proposed Budget

Fort Bend County Local Government \$13,740,994.95

Location Description:

Construction shall take place in Fort Bend County at Big Creek Expansion.

Activity Description:

Fort Bend County shall widen and deepen the existing Big Creek watershed channel. These activities will meet low to moderate income national objective. Fort Bend County was identified by HUD as an FY2019 Exception Grantee (based on 2011-2015 ACS data), reducing their LMI threshold for benefit to 45.93%.

Environmental Assessment: UNDERWAY

Environmental Reviews: None

Activity Attributes: None

Activity Supporting Documents: None



Grantee Activity Number: INF_HMID_LMI_20-065-093-

C261_SanJacintoCounty

Activity Title: Street Improvements

Activity Type:

Construction/reconstruction of streets

Project Number:

0006

Projected Start Date:

03/07/2020

Project Draw Block by HUD:

Not Blocked

Activity Draw Block by HUD:

Not Blocked

Block Drawdown By Grantee:

Not Blocked

National Objective:

Low/Mod: Benefit to low- and moderate-income persons/families

Activity Status:

Under Way

Project Title:

Local Infrastructure Program

Projected End Date:

01/31/2024

Project Draw Block Date by HUD:

08/18/2026 by Steven Edwards

Activity Draw Block Date by HUD:

Total Budget:

Grant Number Total Budget Most Impacted and Distressed Budget

B-17-DM-48-0001 \$ 1,698,132.00 \$ 1,698,132.00

B-18-DP-48-0001 \$ 0.00 \$ 0.00

<u>Total:</u> **\$ 1,698,132.00 \$ 1,698,132.00**

Other Funds: \$ 0.00

Total: \$ 1,698,132.00

Benefit Report Type:

Area Benefit (Survey)

Responsible Organization	Grant Number	Activity Type	Project #	RLF	Activity #	Activity Title	PIA Name	Primary
City of Plum Grove	P-17-TX-48- HIM1	Construction/rec onstruction of streets	0006		INF_HMID_LMI_20- 065-117- C378_PlumGrove	Street Improvements		
Liverpool, city of	P-17-TX-48- HIM1	Construction/rec onstruction of streets	0006		INF_HMID_LMI_20- 065-043- C129_Liverpool	Street Improvements		
Woodsboro, City of	P-17-TX-48- HIM1	Construction/rec onstruction of streets	0006		INF_HMID_LMI_20- 065-070- C196_Woodsboro	Street Improvements		
Refugio, Town of	P-17-TX-48-	Construction/r	0006		INF_HMID_LMI_20	Street		



Responsible Organization	Grant Number	Activity Type	Project #	RLF	Activity #	Activity Title	PIA Name	Primary
Refugio, Town of	HIM1	econstruction of streets	0006		-065-057- C169_Refugio_SI	Improvements		
East Bernard City Hall	P-17-TX-48- HIM1	Construction/rec onstruction of streets	0006		INF_HMID_LMI_20- 065-022- C079_EastBernard	Street Improvements		
Nome	P-17-TX-48- HIM1	Construction/rec onstruction of streets	0006		INF_HMID_LMI_20- 065-027- C092_Nome	Street Improvements		
TAFT, CITY OF	P-17-TX-48- HIM1	Construction/rec onstruction of streets	0006		INF_HMID_LMI_20- 065-097-C269_Taft	Street Improvements		
Aransas, County Of	P-17-TX-48- HIM1	Construction/rec onstruction of streets	0006		INF_HMID_LMI_20- 065-098- C270_AransasCoun ty_SI	Street Improvements		
Hardin, County of	P-17-TX-48- HIM1	Construction/rec onstruction of streets	0006		INF_HMID_LMI_20- 065-145- C857_HardinCounty _SI	Street Improvements		
Patton Village, City of	P-17-TX-48- HIM1	Construction/rec onstruction of streets	0006		INF_HMID_LMI_20- 065-082- C235_PattonVillage	Street Improvements		
City of Galveston	P-17-TX-48- HIM1	Construction/rec onstruction of streets	0006		INF_HMID_LMI_20- 065-001- B947_Galveston	Street Improvements		
Liberty, County of	P-17-TX-48- HIM1	Construction/rec onstruction of streets	0006		INF_HMID_LMI_20- 065-095- C264_LibertyCounty	Street Improvements		
CITY OF BROOKSIDE VILLAGE	P-17-TX-48- HIM1	Construction/rec onstruction of streets	0006		INF_HMID_LMI_20- 065-037- C118_Brookside	Street Improvements		
Santa Fe	P-17-TX-48- HIM1	Construction/rec onstruction of streets	0006		INF_HMID_LMI_20- 065-026- C093_SantaFe_SI	Street Improvements		
Port Lavaca	P-17-TX-48- HIM1	Construction/rec onstruction of streets	0006		INF_HMID_LMI_20- 065-071- C198_PortLavaca_ SI	Street Improvements		
Vidor	P-17-TX-48- HIM1	Construction/rec onstruction of streets	0006		INF_HMID_LMI_20- 065-120- C407_Vidor_SI	Street Improvements		
Silsbee	P-17-TX-48- HIM1	Construction/rec onstruction of streets	0006		INF_HMID_LMI_20- 065-102- C275_Silsbee_SI	Street Improvements		
Refugio County	P-17-TX-48- HIM1	Construction/rec onstruction of streets	0006		INF_HMID_LMI_20- 065-110- C306_RefugioCount y_SI	Street Improvements		
Nueces County	P-17-TX-48- HIM1	Construction/rec onstruction of streets	0006		INF_HMID_LMI_20- 065-091- C254_NuecesCount y_SI	Street Improvements		
Tyler County	P-17-TX-48- HIM1	Construction/rec onstruction of streets	0006		INF_HMID_LMI_20- 065-087- C248_TylerCounty_ SI	Street Improvements		
Newton County	P-17-TX-48- HIM1	Construction/rec onstruction of streets	0006		INF_HMID_LMI_20- 065-101- C274_NewtonCount V	Street Improvements		
Fulton	P-17-TX-48- HIM1	Construction/rec onstruction of streets	0006		INF_HMID_LMI_20- 065-054- C164_Fulton_SI	Street Improvements		
Victoria County	P-17-TX-48- HIM1	Construction/rec onstruction of streets	0006		INF_HMID_LMI_20- 065-094- C262_VictoriaCount y_SI	Street Improvements		
Polk County	P-17-TX-48- HIM1	Construction/rec onstruction	0006		INF_HMID_LMI_20- 065-018-	Street Improvements		



Responsible Organization	Grant Number	Activity Type	Project #	RLF	Activity #	Activity Title	PIA Name	Primary
Polk County	P-17-TX-48- HIM1	of streets	0006		C064_PolkCounty	Street Improvements		
CITY OF WEST ORANGE	P-17-TX-48- HIM1	Construction/rec onstruction of streets	0006		INF_HMID_LMI_20- 065-119- C390_WestOrange_ SI	Street Improvements		
Pinehurst	P-17-TX-48- HIM1	Construction/rec onstruction of streets	0006		INF_HMID_LMI_20- 065-034- C113_Pinehurst_SI	Street Improvements		
Jasper County	P-17-TX-48- HIM1	Construction/rec onstruction of streets	0006		INF_HMID_LMI_20- 065-013- C049_JasperCounty	Street Improvements		
Matagorda County	P-17-TX-48- HIM1	Construction/rec onstruction of streets	0006		INF_HMID_LMI_20- 065-123- C430_MatagordaCo unty_SI	Street Improvements		
China	P-17-TX-48- HIM1	Construction/rec onstruction of streets	0006		INF_HMID_LMI_20- 065-049- C156_China	Street Improvements		
Kountze	P-17-TX-48- HIM1	Construction/rec onstruction of streets	0006		INF_HMID_LMI_20- 065-152- C921_Kountze_SI	Street Improvements		
Bayside	P-17-TX-48- HIM1	Construction/rec onstruction of streets	0006		INF_HMID_LMI_20- 065-068- C194_Bayside	Street Improvements		
Waller County	P-17-TX-48- HIM1	Construction/rec onstruction of streets	0006		INF_HMID_LMI_20- 065-062- C180_WallerCounty	Street Improvements		
Groves	P-17-TX-48- HIM1	Construction/rec onstruction of streets	0006		INF_HMID_LMI_20- 065-039- C120_Groves_SI	Street Improvements		
Texas General Land Office	P-17-TX-48- HIM1	Construction/rec onstruction of streets	0006			Infrastructure Grantee Support for Subrecipient HMID LMI Street Improvement Activities		Y

Projected BeneficiariesTotalLowModLow/Mod%# of Persons39422857.87

Projected Accomplishments

of Linear feet of Public Improvement

34460

Proposed budgets for organizations carrying out Activity:

Responsible OrganizationOrganization TypeProposed BudgetSan Jacinto CountyUnknown\$ 1,698,132.00

Location Description:

Construction shall take place in San Jacinto County at Butch Arthur Road, Ellis Lovett Road and Jenette Road. Surveys were conducted near the project locations for the persons benefitting.

Activity Description:

San Jacinto County shall repair and reconstruct the driving surface, sub-grade, and road base by scarifying and reshaping roadway, adding lime treatment to existing base, and installing HMAC/two-course chip seal surface;



replace and install culverts; replace driveway culverts; clean and reshape ditches; install improvements at low water crossing; conduct erosion and sediment control; and complete all associated appurtenances. These activities will meet low to moderate income national objective.

Environmental Assessment: UNDERWAY

Environmental Reviews: None

Activity Attributes: None

Activity Supporting Documents:

Document HP_SUR_C261_SanJacintoCountyLMI.pdf



Grantee Activity Number: INF_HMID_LMI_20-065-094-

C262_VictoriaCounty_F&D

Activity Title: Flood and Drainage Facilities

Activity Type:

Rehabilitation/reconstruction of a public improvement

Project Number:

0006

Projected Start Date:

03/11/2020

Project Draw Block by HUD:

Not Blocked

Activity Draw Block by HUD:

Not Blocked

Block Drawdown By Grantee:

Not Blocked

National Objective:

Low/Mod: Benefit to low- and moderate-income persons/families

Activity Status:

Under Way

Project Title:

Local Infrastructure Program

Projected End Date:

04/30/2025

Project Draw Block Date by HUD:

08/18/2026 by Steven Edwards

Activity Draw Block Date by HUD:

Total Budget:

Grant Number Total Budget Most Impacted and Distressed Budget

B-17-DM-48-0001 \$ 1,295,886.24 \$ 1,295,886.24

B-18-DP-48-0001 \$ 0.00 \$ 0.00

<u>Total:</u> **\$ 1,295,886.24 \$ 1,295,886.24**

Other Funds: \$ 0.00

Total: \$ 1,295,886.24

Benefit Report Type:

Area Benefit (Survey)

Ancillary Activities

None

Projected Beneficiaries Total Low Mod Low/Mod%

of Persons 544 225 129 65.07

Projected Accomplishments Total

of Elevated Structures

of Linear feet of Public Improvement 7101



Proposed budgets for organizations carrying out Activity:

Responsible Organization

Organization Type

Proposed Budget

Victoria County Unknown \$1,295,886.24

Location Description:

Construction shall take place in Victoria County at McFaddin Street, Commerce Street (FM 616), Drainage Ditch 75 LF NE of US 87 Between US 87 and Old Port Lavaca Rd, Preston Street, and Culvert 1: Ninemile Creek.

Activity Description:

Victoria County shall clean, elevate, and excavate drainage ditches; install storm sewer pipe; replace culverts, with incidental street improvements; and complete associated appurtenances. These activities will meet low to moderate income national objective.

Environmental Assessment: UNDERWAY

Environmental Reviews: None

Activity Attributes: None

Activity Supporting Documents:

Document HP_SUR_C262_VictoriaCountyLMI_FD.pdf



Grantee Activity Number: INF_HMID_LMI_20-065-094-

C262_VictoriaCounty_SI

Activity Title: Street Improvements

Activity Type:

Construction/reconstruction of streets

Project Number:

0006

Projected Start Date:

03/11/2020

Project Draw Block by HUD:

Not Blocked

Activity Draw Block by HUD:

Not Blocked

Block Drawdown By Grantee:

Not Blocked

National Objective:

Low/Mod: Benefit to low- and moderate-income persons/families

Activity Status:

Under Way

Project Title:

Local Infrastructure Program

Projected End Date:

04/30/2025

Project Draw Block Date by HUD:

08/18/2026 by Steven Edwards

Activity Draw Block Date by HUD:

Total Budget:

Grant Number Total Budget Most Impacted and Distressed Budget

B-17-DM-48-0001 \$ 1,918,223.13 \$ 1,918,223.13

B-18-DP-48-0001 \$ 0.00 \$ 0.00

<u>Total:</u> **\$ 1,918,223.13 \$ 1,918,223.13**

Other Funds: \$ 0.00

Total: \$ 1,918,223.13

Benefit Report Type:

Area Benefit (Survey)

Responsible Organization	Grant Number	Activity Type	Project #	RLF	Activity #	Activity Title	PIA Name	Primary
City of Plum Grove	P-17-TX-48- HIM1	Construction/rec onstruction of streets	0006		INF_HMID_LMI_20- 065-117- C378_PlumGrove	Street Improvements		
Liverpool, city of	P-17-TX-48- HIM1	Construction/rec onstruction of streets	0006		INF_HMID_LMI_20- 065-043- C129_Liverpool	Street Improvements		
Woodsboro, City of	P-17-TX-48- HIM1	Construction/rec onstruction of streets	0006		INF_HMID_LMI_20- 065-070- C196_Woodsboro	Street Improvements		
Refugio, Town of	P-17-TX-48-	Construction/r	0006		INF_HMID_LMI_20	Street		



Responsible Organization	Grant Number	Activity Type	Project #	RLF	Activity #	Activity Title	PIA Name	Primary
Refugio, Town of	HIM1	econstruction of streets	0006		-065-057- C169_Refugio_SI	Improvements		
East Bernard City Hall	P-17-TX-48- HIM1	Construction/rec onstruction of streets	0006		INF_HMID_LMI_20- 065-022- C079_EastBernard	Street Improvements		
Nome	P-17-TX-48- HIM1	Construction/rec onstruction of streets	0006		INF_HMID_LMI_20- 065-027- C092_Nome	Street Improvements		
TAFT, CITY OF	P-17-TX-48- HIM1	Construction/rec onstruction of streets	0006		NF_HMID_LMI_20- 065-097-C269_Taft	Street Improvements		
Aransas, County Of	P-17-TX-48- HIM1	Construction/rec onstruction of streets	0006		INF_HMID_LMI_20- 065-098- C270_AransasCoun ty_SI	Street Improvements		
Hardin, County of	P-17-TX-48- HIM1	Construction/rec onstruction of streets	0006		INF_HMID_LMI_20- 065-145- C857_HardinCounty _SI	Street Improvements		
Patton Village, City of	P-17-TX-48- HIM1	Construction/rec onstruction of streets	0006		INF_HMID_LMI_20- 065-082- C235_PattonVillage	Street Improvements		
City of Galveston	P-17-TX-48- HIM1	Construction/rec onstruction of streets	0006		INF_HMID_LMI_20- 065-001- B947_Galveston	Street Improvements		
Liberty, County of	P-17-TX-48- HIM1	Construction/rec onstruction of streets	0006		INF_HMID_LMI_20- 065-095- C264_LibertyCounty	Street Improvements		
CITY OF BROOKSIDE VILLAGE	P-17-TX-48- HIM1	Construction/rec onstruction of streets	0006		INF_HMID_LMI_20- 065-037- C118_Brookside	Street Improvements		
Santa Fe	P-17-TX-48- HIM1	Construction/rec onstruction of streets	0006		INF_HMID_LMI_20- 065-026- C093_SantaFe_SI	Street Improvements		
Port Lavaca	P-17-TX-48- HIM1	Construction/rec onstruction of streets	0006		INF_HMID_LMI_20- 065-071- C198_PortLavaca_ SI	Street Improvements		
Vidor	P-17-TX-48- HIM1	Construction/rec onstruction of streets	0006		INF_HMID_LMI_20- 065-120- C407_Vidor_SI	Street Improvements		
Silsbee	P-17-TX-48- HIM1	Construction/rec onstruction of streets	0006		INF_HMID_LMI_20- 065-102- C275_Silsbee_SI	Street Improvements		
Refugio County	P-17-TX-48- HIM1	Construction/rec onstruction of streets	0006		INF_HMID_LMI_20- 065-110- C306_RefugioCount y_SI	Street Improvements		
San Jacinto County	P-17-TX-48- HIM1	Construction/rec onstruction of streets	0006		INF_HMID_LMI_20- 065-093- C261_SanJacintoC ounty	Street Improvements		
Nueces County	P-17-TX-48- HIM1	Construction/rec onstruction of streets	0006		INF_HMID_LMI_20- 065-091- C254_NuecesCount y_SI	Street Improvements		
Tyler County	P-17-TX-48- HIM1	Construction/rec onstruction of streets	0006		INF_HMID_LMI_20- 065-087- C248_TylerCounty_ SI	Street Improvements		
Newton County	P-17-TX-48- HIM1	Construction/rec onstruction of streets	0006		INF_HMID_LMI_20- 065-101- C274_NewtonCount y	Street Improvements		
Fulton	P-17-TX-48- HIM1	Construction/rec onstruction of streets	0006		INF_HMID_LMI_20- 065-054- C164_Fulton_SI	Street Improvements		
Polk County	P-17-TX-48- HIM1	Construction/rec onstruction	0006		INF_HMID_LMI_20- 065-018-	Street Improvements		



Responsible Organization	Grant Number	Activity Type	Project #	RLF	Activity #	Activity Title	PIA Name	Primary
Polk County	P-17-TX-48- HIM1	of streets	0006		C064_PolkCounty	Street Improvements		
CITY OF WEST ORANGE	P-17-TX-48- HIM1	Construction/rec onstruction of streets	0006		INF_HMID_LMI_20- 065-119- C390_WestOrange_ SI			
Pinehurst	P-17-TX-48- HIM1	Construction/rec onstruction of streets	0006		INF_HMID_LMI_20- 065-034- C113_Pinehurst_SI	Street Improvements		
Jasper County	P-17-TX-48- HIM1	Construction/rec onstruction of streets	0006		INF_HMID_LMI_20- 065-013- C049_JasperCounty	Street		
Matagorda County	P-17-TX-48- HIM1	Construction/rec onstruction of streets	0006		INF_HMID_LMI_20- 065-123- C430_MatagordaCo unty_SI	Street		
China	P-17-TX-48- HIM1	Construction/rec onstruction of streets	0006		INF_HMID_LMI_20- 065-049- C156 China	Street Improvements		
Kountze	P-17-TX-48- HIM1	Construction/rec onstruction of streets	0006		INF_HMID_LMI_20- 065-152- C921_Kountze_SI	Improvements		
Bayside	P-17-TX-48- HIM1	Construction/rec onstruction of streets	0006		INF_HMID_LMI_20- 065-068- C194_Bayside	Improvements		
Waller County	P-17-TX-48- HIM1	Construction/rec onstruction of streets	0006		INF_HMID_LMI_20- 065-062- C180_WallerCounty	Street		
Groves	P-17-TX-48- HIM1	Construction/rec onstruction of streets	0006		INF_HMID_LMI_20- 065-039- C120_Groves_SI	Street Improvements		
Texas General Land Office	P-17-TX-48- HIM1	Construction/rec onstruction of streets	0006		INF_HMID_LMI_Gr anteeSupport[H5b]_ SI	Infrastructure Grantee Support for Subrecipient HMID LMI Street Improvement Activities		Y
Projected Beneficia	l ries				Total	Low	Mod	Low/Mod

Projected Accomplishments

of Persons

Total

18

117

of Linear feet of Public Improvement

57325

Proposed budgets for organizations carrying out Activity:

Responsible Organization Organization Type Proposed Budget Victoria County Unknown \$ 1,918,223.13

Location Description:

Construction shall take place in Victoria County at Nursery Road, Minatre Road, Hiller Road, Gin Road, Leita Road 1, Leita Road 2, and Midway Road.

Activity Description:

Victoria County shall rehabilitate and increase road elevation of existing road with flexbase, cement treatment, prime, and seal coat; remove and replace cross-culverts; and complete associated appurtenances. And shall



51

58.97

increase road elevations, rebuild with a crown, and complete associated appurtenances. These activities will meet low to moderate income national objective.

Environmental Assessment: UNDERWAY

Environmental Reviews: None

Activity Attributes: None

Activity Supporting Documents:

Document HP_SUR_C262_VictoriaCo_LMI_SI.pdf



Grantee Activity Number: INF_HMID_LMI_20-065-095-

C264_LibertyCounty

Activity Title: Street Improvements

Activity Type:

Construction/reconstruction of streets

Project Number:

0006

Projected Start Date:

02/25/2020

Project Draw Block by HUD:

Not Blocked

Activity Draw Block by HUD:

Not Blocked

Block Drawdown By Grantee:

Not Blocked

National Objective:

Low/Mod: Benefit to low- and moderate-income persons/families

Activity Status:

Under Way

Project Title:

Local Infrastructure Program

Projected End Date:

02/29/2024

Project Draw Block Date by HUD:

08/18/2026 by Steven Edwards

Activity Draw Block Date by HUD:

Total Budget:

Grant Number Total Budget Most Impacted and Distressed Budget

B-17-DM-48-0001 \$ 4,822,272.00 \$ 4,822,272.00

B-18-DP-48-0001 \$ 0.00 \$ 0.00

<u>Total:</u> **\$4,822,272.00 \$4,822,272.00**

Other Funds: \$ 0.00

Total: \$ 4,822,272.00

Benefit Report Type:

Area Benefit (Survey)

Responsible Organization	Grant Number	Activity Type	Project #	RLF	Activity #	Activity Title	PIA Name	Primary
City of Plum Grove	P-17-TX-48- HIM1	Construction/rec onstruction of streets	0006		INF_HMID_LMI_20- 065-117- C378_PlumGrove	Street Improvements		
Liverpool, city of	P-17-TX-48- HIM1	Construction/rec onstruction of streets	0006		INF_HMID_LMI_20- 065-043- C129_Liverpool	Street Improvements		
Woodsboro, City of	P-17-TX-48- HIM1	Construction/rec onstruction of streets	0006		INF_HMID_LMI_20- 065-070- C196_Woodsboro	Street Improvements		
Refugio, Town of	P-17-TX-48-	Construction/r	0006		INF_HMID_LMI_20	Street		



Responsible Organization	Grant Number	Activity Type	Project #	RLF	Activity #	Activity Title	PIA Name	Primary
Refugio, Town of	HIM1	econstruction of streets	0006		-065-057- C169_Refugio_SI	Improvements		
East Bernard City Hall	P-17-TX-48- HIM1	Construction/rec onstruction of streets	0006		INF_HMID_LMI_20- 065-022- C079_EastBernard	Street Improvements		
Nome	P-17-TX-48- HIM1	Construction/rec onstruction of streets	0006		INF_HMID_LMI_20- 065-027- C092_Nome	Street Improvements		
TAFT, CITY OF	P-17-TX-48- HIM1	Construction/rec onstruction of streets	0006		INF_HMID_LMI_20- 065-097-C269_Taft	Street Improvements		
Aransas, County Of	P-17-TX-48- HIM1	Construction/rec onstruction of streets	0006		INF_HMID_LMI_20- 065-098- C270_AransasCoun ty_SI	Street Improvements		
Hardin, County of	P-17-TX-48- HIM1	Construction/rec onstruction of streets	0006		INF_HMID_LMI_20- 065-145- C857_HardinCounty _SI	Street Improvements		
Patton Village, City of	P-17-TX-48- HIM1	Construction/rec onstruction of streets	0006		INF_HMID_LMI_20- 065-082- C235_PattonVillage	Street Improvements		
City of Galveston	P-17-TX-48- HIM1	Construction/rec onstruction of streets	0006		INF_HMID_LMI_20- 065-001- B947_Galveston	Street Improvements		
CITY OF BROOKSIDE VILLAGE	P-17-TX-48- HIM1	Construction/rec onstruction of streets	0006		INF_HMID_LMI_20- 065-037- C118_Brookside	Street Improvements		
Santa Fe	P-17-TX-48- HIM1	Construction/rec onstruction of streets	0006		INF_HMID_LMI_20- 065-026- C093_SantaFe_SI	Street Improvements		
Port Lavaca	P-17-TX-48- HIM1	Construction/rec onstruction of streets	0006		INF_HMID_LMI_20- 065-071- C198_PortLavaca_ SI	Street Improvements		
Vidor	P-17-TX-48- HIM1	Construction/rec onstruction of streets	0006		INF_HMID_LMI_20- 065-120- C407_Vidor_SI	Street Improvements		
Silsbee	P-17-TX-48- HIM1	Construction/rec onstruction of streets	0006		INF_HMID_LMI_20- 065-102- C275_Silsbee_SI	Street Improvements		
Refugio County	P-17-TX-48- HIM1	Construction/rec onstruction of streets	0006		INF_HMID_LMI_20- 065-110- C306_RefugioCount y_SI	Street Improvements		
San Jacinto County	P-17-TX-48- HIM1	Construction/rec onstruction of streets	0006		INF_HMID_LMI_20- 065-093- C261_SanJacintoC ounty	Street Improvements		
Nueces County	P-17-TX-48- HIM1	Construction/rec onstruction of streets	0006		INF_HMID_LMI_20- 065-091- C254_NuecesCount y_SI	Street Improvements		
Tyler County	P-17-TX-48- HIM1	Construction/rec onstruction of streets	0006		INF_HMID_LMI_20- 065-087- C248_TylerCounty_ SI	Street Improvements		
Newton County	P-17-TX-48- HIM1	Construction/rec onstruction of streets	0006		INF_HMID_LMI_20- 065-101- C274_NewtonCount v	Street Improvements		
Fulton	P-17-TX-48- HIM1	Construction/rec onstruction of streets	0006		INF_HMID_LMI_20- 065-054- C164_Fulton_SI	Street Improvements		
Victoria County	P-17-TX-48- HIM1	Construction/rec onstruction of streets	0006		INF_HMID_LMI_20- 065-094- C262_VictoriaCount y_SI	Street Improvements		
Polk County	P-17-TX-48- HIM1	Construction/rec onstruction	0006		INF_HMID_LMI_20- 065-018-	Street Improvements		



Responsible Organization	Grant Number	Activity Type	Project #	RLF	Activity #	Activity Title	PIA Name	Primary
Polk County	P-17-TX-48- HIM1	of streets	0006		C064_PolkCounty	Street Improvements		
CITY OF WEST ORANGE	P-17-TX-48- HIM1	Construction/rec onstruction of streets	0006		INF_HMID_LMI_20- 065-119- C390_WestOrange_ SI	Street Improvements		
Pinehurst	P-17-TX-48- HIM1	Construction/rec onstruction of streets	0006		INF_HMID_LMI_20- 065-034- C113_Pinehurst_SI	Street Improvements		
Jasper County	P-17-TX-48- HIM1	Construction/rec onstruction of streets	0006		INF_HMID_LMI_20- 065-013- C049_JasperCounty	Street Improvements		
Matagorda County	P-17-TX-48- HIM1	Construction/rec onstruction of streets	0006		INF_HMID_LMI_20- 065-123- C430_MatagordaCo unty_SI	Street Improvements		
China	P-17-TX-48- HIM1	Construction/rec onstruction of streets	0006		INF_HMID_LMI_20- 065-049- C156_China	Street Improvements		
Kountze	P-17-TX-48- HIM1	Construction/rec onstruction of streets	0006		INF_HMID_LMI_20- 065-152- C921_Kountze_SI	Street Improvements		
Bayside	P-17-TX-48- HIM1	Construction/rec onstruction of streets	0006		INF_HMID_LMI_20- 065-068- C194_Bayside	Street Improvements		
Waller County	P-17-TX-48- HIM1	Construction/rec onstruction of streets	0006		INF_HMID_LMI_20- 065-062- C180_WallerCounty	Street Improvements		
Groves	P-17-TX-48- HIM1	Construction/rec onstruction of streets	0006		INF_HMID_LMI_20- 065-039- C120_Groves_SI	Street Improvements		
Texas General Land Office	P-17-TX-48- HIM1	Construction/rec onstruction of streets	0006		INE HMID IMI C.	Infrastructure Grantee Support for Subrecipient HMID LMI Street Improvement Activities		Y

 Projected Beneficiaries
 Total
 Low
 Mod
 Low/Mod%

 # of Persons
 1264
 222
 485
 55.93

Projected Accomplishments
of Linear feet of Public Improvement

Total

93270

Proposed budgets for organizations carrying out Activity:

Responsible Organization

Organization Type

Proposed Budget

Liberty, County of

Local Government

\$ 4,822,272.00

Location Description:

Construction shall take place in Liberty County at CR 401, CR 2071, CR 2174, CR 2050, CR 2850, CR 2132, CR 373, CR 3731, CR 3709, CR 3737, CR 3732, CR 3707, CR 4801, CR 4882 N, CR 4882 S, CR 487, CR 4876 and CR 2176.

Activity Description:

Liberty County shall repair and reconstruct the driving surface, sub-grade, and road base by milling, applying



asphalt, and striping of several streets with incidental repairs to roadside ditches located city-wide and shall complete associated appurtenances. These activities will meet low to moderate income national objective.

Environmental Assessment: UNDERWAY

Environmental Reviews: None

Activity Attributes: None

Activity Supporting Documents:

Document HP_SUR_C264_LibertyLMI_1.pdf

Document HP_SUR_C264_LibertyLMI_2.pdf



Grantee Activity Number: INF_HMID_LMI_20-065-097-C269_Taft

Activity Title: Street Improvements

Activity Type:

Construction/reconstruction of streets

Project Number:

0006

Projected Start Date:

04/30/2020

Project Draw Block by HUD:

Not Blocked

Activity Draw Block by HUD:

Not Blocked

Block Drawdown By Grantee:

Not Blocked

National Objective:

Low/Mod: Benefit to low- and moderate-income persons/families

Activity Status:

Under Way

Project Title:

Local Infrastructure Program

Projected End Date:

02/28/2024

Project Draw Block Date by HUD:

08/18/2026 by Steven Edwards

Activity Draw Block Date by HUD:

Total Budget:

Grant Number Total Budget Most Impacted and Distressed Budget

B-17-DM-48-0001 \$ 285,634.00 \$ 285,634.00

B-18-DP-48-0001 \$ 0.00 \$ 0.00

<u>Total:</u> **\$ 285,634.00 \$ 285,634.00**

Other Funds: \$ 0.00

Total: \$ 285,634.00

Benefit Report Type:

Area Benefit (Census)

Responsible Organization	Grant Number	Activity Type	Project #	RLF	Activity #	Activity Title	PIA Name	Primary
City of Plum Grove	P-17-TX-48- HIM1	Construction/rec onstruction of streets	0006		INF_HMID_LMI_20- 065-117- C378_PlumGrove	Street Improvements		
Liverpool, city of	P-17-TX-48- HIM1	Construction/rec onstruction of streets	0006		INF_HMID_LMI_20- 065-043- C129_Liverpool	Street Improvements		
Woodsboro, City of	P-17-TX-48- HIM1	Construction/rec onstruction of streets	0006		INF_HMID_LMI_20- 065-070- C196_Woodsboro	Street Improvements		
Refugio, Town of	P-17-TX-48- HIM1	Construction/rec onstruction	0006		INF_HMID_LMI_20- 065-057-	Street Improvements		



Responsible Organization	Grant Number	Activity Type	Project #	RLF	Activity #	Activity Title	PIA Name	Primary
Refugio, Town of	P-17-TX-48- HIM1	of streets	0006		C169_Refugio_SI	Street Improvements		
East Bernard City Hall	P-17-TX-48- HIM1	Construction/rec onstruction of streets	0006		INF_HMID_LMI_20- 065-022- C079_EastBernard	Street Improvements		
Nome	P-17-TX-48- HIM1	Construction/rec onstruction of streets	0006		INF_HMID_LMI_20- 065-027- C092 Nome	Street Improvements		
Aransas, County Of	P-17-TX-48- HIM1	Construction/rec onstruction of streets	0006		INF_HMID_LMI_20- 065-098- C270_AransasCoun ty_SI	Street Improvements		
Hardin, County of	P-17-TX-48- HIM1	Construction/rec onstruction of streets	0006		INF_HMID_LMI_20- 065-145- C857_HardinCounty _SI	Street Improvements		
Patton Village, City of	P-17-TX-48- HIM1	Construction/rec onstruction of streets	0006		INF_HMID_LMI_20- 065-082- C235_PattonVillage	Street Improvements		
City of Galveston	P-17-TX-48- HIM1	Construction/rec onstruction of streets	0006		INF_HMID_LMI_20- 065-001- B947_Galveston	Street Improvements		
Liberty, County of	P-17-TX-48- HIM1	Construction/rec onstruction of streets	0006		INF_HMID_LMI_20- 065-095- C264_LibertyCounty	Street Improvements		
CITY OF BROOKSIDE VILLAGE	P-17-TX-48- HIM1	Construction/rec onstruction of streets	0006		INF_HMID_LMI_20- 065-037- C118 Brookside	Street Improvements		
Santa Fe	P-17-TX-48- HIM1	Construction/rec onstruction of streets	0006		INF_HMID_LMI_20- 065-026- C093 SantaFe SI	Street Improvements		
Port Lavaca	P-17-TX-48- HIM1	Construction/rec onstruction of streets	0006		INF_HMID_LMI_20- 065-071- C198_PortLavaca_ SI	Street Improvements		
Vidor	P-17-TX-48- HIM1	Construction/rec onstruction of streets	0006		INF_HMID_LMI_20- 065-120- C407_Vidor_SI	Street Improvements		
Silsbee	P-17-TX-48- HIM1	Construction/rec onstruction of streets	0006		INF_HMID_LMI_20- 065-102- C275_Silsbee_SI	Street Improvements		
Refugio County	P-17-TX-48- HIM1	Construction/rec onstruction of streets	0006		INF_HMID_LMI_20- 065-110- C306_RefugioCount y_SI	Street Improvements		
San Jacinto County	P-17-TX-48- HIM1	Construction/rec onstruction of streets	0006		INF_HMID_LMI_20- 065-093- C261_SanJacintoC ounty	Street Improvements		
Nueces County	P-17-TX-48- HIM1	Construction/rec onstruction of streets	0006		INF_HMID_LMI_20- 065-091- C254_NuecesCount y_SI	Street Improvements		
Tyler County	P-17-TX-48- HIM1	Construction/rec onstruction of streets	0006		INF_HMID_LMI_20- 065-087- C248_TylerCounty_ SI	Street Improvements		
Newton County	P-17-TX-48- HIM1	Construction/rec onstruction of streets	0006		INF_HMID_LMI_20- 065-101- C274_NewtonCount v	Street Improvements		
Fulton	P-17-TX-48- HIM1	Construction/rec onstruction of streets	0006		INF_HMID_LMI_20- 065-054- C164_Fulton_SI	Street Improvements		
Victoria County	P-17-TX-48- HIM1	Construction/rec onstruction of streets	0006		INF_HMID_LMI_20- 065-094- C262_VictoriaCount y_SI	Street Improvements		



Responsible Organization	Grant Number	Activity Type	Project #	RLF	Activity #	Activity Title	PIA Name	Primary
Polk County	P-17-TX-48- HIM1	Construction/rec onstruction of streets	0006		INF_HMID_LMI_20- 065-018- C064_PolkCounty	Street Improvements		
CITY OF WEST ORANGE	P-17-TX-48- HIM1	Construction/rec onstruction of streets	0006		INF_HMID_LMI_20- 065-119- C390_WestOrange_ SI	Street Improvements		
Pinehurst	P-17-TX-48- HIM1	Construction/rec onstruction of streets	0006		INF_HMID_LMI_20- 065-034- C113_Pinehurst_SI	Street Improvements		
Jasper County	P-17-TX-48- HIM1	Construction/rec onstruction of streets	0006		INF_HMID_LMI_20- 065-013- C049_JasperCounty	Street Improvements		
Matagorda County	P-17-TX-48- HIM1	Construction/rec onstruction of streets	0006		INF_HMID_LMI_20- 065-123- C430_MatagordaCo unty SI	Street Improvements		
China	P-17-TX-48- HIM1	Construction/rec onstruction of streets	0006		INF_HMID_LMI_20- 065-049- C156 China	Street Improvements		
Kountze	P-17-TX-48- HIM1	Construction/rec onstruction of streets	0006		INF_HMID_LMI_20- 065-152- C921_Kountze_SI	Street Improvements		
Bayside	P-17-TX-48- HIM1	Construction/rec onstruction of streets	0006		INF_HMID_LMI_20- 065-068- C194_Bayside	Street Improvements		
Waller County	P-17-TX-48- HIM1	Construction/rec onstruction of streets	0006		INF_HMID_LMI_20- 065-062- C180_WallerCounty	Street Improvements		
Groves	P-17-TX-48- HIM1	Construction/rec onstruction of streets	0006		INF_HMID_LMI_20- 065-039- C120_Groves_SI	Street Improvements		
Texas General Land Office	P-17-TX-48- HIM1	Construction/rec onstruction of streets	0006		INE HMID I MI Gr	Infrastructure Grantee Support for Subrecipient HMID LMI Street Improvement Activities		Y

Projected BeneficiariesTotalLowModLow/Mod%# of Persons116573062.66

Total

Projected Accomplishments

of Targeted Section 3 Labor Hours

of Section 3 Labor Hours

of Total Labor Hours

Activity funds eligible for DREF (Ike Only)

of Linear miles of Public Improvement

of Linear feet of Public Improvement 5300

LMI%: 44.81

Proposed budgets for organizations carrying out Activity:

Responsible Organization Organization Type Proposed Budget

TAFT, CITY OF Local Government \$285,634.00



Location Description:

Construction shall take place in the City of Taft at 1st Street, 2nd Street, 3rd Street and Walnut Street. Concrete gutter to be installed at 3rd and Walnut Street.

Activity Description:

The City of Taft shall repair and reconstruct the driving surface, sub-grade, and road base by milling, applying asphalt, and striping of several streets with incidental repairs to roadside ditches located city-wide, install a concrete gutter, and shall complete all associated appurtenances. These activities will meet low to moderate income national objective.

Environmental Assessment:	UNDERWAY		
Environmental Reviews:	None		
Activity Attributes:	one		
Activity Supporting Documents:		None	



Grantee Activity Number: INF_HMID_LMI_20-065-098-

C270_AransasCounty_F&D

Activity Title: Flood and Drainage

Activity Type:

Rehabilitation/reconstruction of a public improvement

Project Number:

0006

Projected Start Date:

06/23/2020

Project Draw Block by HUD:

Not Blocked

Activity Draw Block by HUD:

Not Blocked

Block Drawdown By Grantee:

Not Blocked

National Objective:

Low/Mod: Benefit to low- and moderate-income persons/families

Activity Status:

Under Way

Project Title:

Local Infrastructure Program

Projected End Date:

08/31/2026

Project Draw Block Date by HUD:

08/18/2026 by Steven Edwards

Activity Draw Block Date by HUD:

Total Budget:

Grant Number Total Budget Most Impacted and Distressed Budget

B-17-DM-48-0001 \$ 25,067,407.15 \$ 25,067,407.15

B-18-DP-48-0001 \$ 0.00 \$ 0.00

<u>Total:</u> **\$25,067,407.15 \$25,067,407.15**

Other Funds: \$ 0.00

Total: \$ 25,067,407.15

Benefit Report Type:

Area Benefit (Census)

Ancillary Activities

None

Projected Beneficiaries

Total Low Mod Low/Mod%

of Persons

7058

3732

52.88

Projected Accomplishments Total

of Targeted Section 3 Labor Hours

of Section 3 Labor Hours



of Total Labor Hours

cubic feet of stormwater storage added

of Elevated Structures

Activity funds eligible for DREF (Ike Only)

of cable feet of public utility

of Linear miles of Public Improvement

of Linear feet of Public Improvement 101221

LMI%: 26.49

Proposed budgets for organizations carrying out Activity:

Responsible OrganizationOrganization TypeProposed BudgetAransas, County OfLocal Government\$ 25,067,407.15

Location Description:

Construction shall take place in Aransas County at E. Linden Street, FM 2165 (Pearl St.) Culvert, Maple Street, Traylor Ditch (Traylor Ave.), Traylor Ruby Allen Ditch Interconnect, A-1 Hill Road, Sawyer Lane, Jocelyn Road, Murphy Road, Armstrong Road, Smith Road, Johnson Road, Holden Road, Kirby Road, FM 1069 Culvert #1-5, Mack Road, S. Walker Road, Lee Road #1, Lee Road #2, Shaver Road, Rodeo Drive, Arena Road, Longoria Road, Rabbit Run Road, Adolfo Road Channel, Banty Lane, and Jacoby Lane.

Activity Description:

Aransas County shall install new storm sewer pipe; replace storm sewer culverts; regrade roadside ditches; install outfall ditches and inlet boxes; provide fill and embankment work, topsoil, and associated pavement repair; and complete all associated appurtenances. These activities will meet low to moderate income national objective.

Environmental Assessment: UNDERWAY

Environmental Reviews: None

Activity Attributes: None

Activity Supporting Documents: None



Grantee Activity Number: INF_HMID_LMI_20-065-098-

C270_AransasCounty_SI

Activity Title: Street Improvements

Activity Type: Activity Status:

Construction/reconstruction of streets Under Way

Project Number: Project Title:

0006 Local Infrastructure Program

Projected Start Date: Projected End Date: 06/23/2020 08/31/2026

Project Draw Block by HUD: Project Draw Block Date by HUD:

Not Blocked 08/18/2026 by Steven Edwards

Activity Draw Block by HUD: Activity Draw Block Date by HUD:

Not Blocked

Block Drawdown By Grantee:

Not Blocked

National Objective:

Low/Mod: Benefit to low- and moderate-income persons/families

Total Budget:

Grant Number Total Budget Most Impacted and Distressed Budget

B-17-DM-48-0001 \$ 20,836,104.47 \$ 20,836,104.47

B-18-DP-48-0001 \$ 0.00 \$ 0.00

<u>Total:</u> **\$ 20,836,104.47 \$ 20,836,104.47**

Other Funds: \$ 0.00

Total: \$ 20,836,104.47

Benefit Report Type:

Area Benefit (Survey)

Responsible Organization	Grant Number	Activity Type	Project #	RLF	Activity #	Activity Title	PIA Name	Primary
City of Plum Grove	P-17-TX-48- HIM1	Construction/rec onstruction of streets	0006		INF_HMID_LMI_20- 065-117- C378_PlumGrove	Street Improvements		
Liverpool, city of	P-17-TX-48- HIM1	Construction/rec onstruction of streets	0006		INF_HMID_LMI_20- 065-043- C129_Liverpool	Street Improvements		
Woodsboro, City of	P-17-TX-48- HIM1	Construction/rec onstruction of streets	0006		INF_HMID_LMI_20- 065-070- C196_Woodsboro	Street Improvements		
Refugio, Town of	P-17-TX-48-	Construction/r	0006		INF_HMID_LMI_20	Street		



Responsible Organization	Grant Number	Activity Type	Project #	RLF	Activity #	Activity Title	PIA Name	Primary
Refugio, Town of	HIM1	econstruction of streets	0006		-065-057- C169_Refugio_SI	Improvements		
East Bernard City Hall	P-17-TX-48- HIM1	Construction/rec onstruction of streets	0006		INF_HMID_LMI_20- 065-022- C079_EastBernard	Street Improvements		
Nome	P-17-TX-48- HIM1	Construction/rec onstruction of streets	0006		INF_HMID_LMI_20- 065-027- C092_Nome	Street Improvements		
TAFT, CITY OF	P-17-TX-48- HIM1	Construction/rec onstruction of streets	0006		INF_HMID_LMI_20- 065-097-C269_Taft	Street Improvements		
Hardin, County of	P-17-TX-48- HIM1	Construction/rec onstruction of streets	0006		INF_HMID_LMI_20- 065-145- C857_HardinCounty _SI	Street Improvements		
Patton Village, City of	P-17-TX-48- HIM1	Construction/rec onstruction of streets	0006		INF_HMID_LMI_20- 065-082- C235_PattonVillage	Street Improvements		
City of Galveston	P-17-TX-48- HIM1	Construction/rec onstruction of streets	0006		INF_HMID_LMI_20- 065-001- B947_Galveston	Street Improvements		
Liberty, County of	P-17-TX-48- HIM1	Construction/rec onstruction of streets	0006		INF_HMID_LMI_20- 065-095- C264_LibertyCounty	Street Improvements		
CITY OF BROOKSIDE VILLAGE	P-17-TX-48- HIM1	Construction/rec onstruction of streets	0006		INF_HMID_LMI_20- 065-037- C118_Brookside	Street Improvements		
Santa Fe	P-17-TX-48- HIM1	Construction/rec onstruction of streets	0006		INF_HMID_LMI_20- 065-026- C093_SantaFe_SI	Street Improvements		
Port Lavaca	P-17-TX-48- HIM1	Construction/rec onstruction of streets	0006		INF_HMID_LMI_20- 065-071- C198_PortLavaca_ SI	Street Improvements		
Vidor	P-17-TX-48- HIM1	Construction/rec onstruction of streets	0006		INF_HMID_LMI_20- 065-120- C407_Vidor_SI	Street Improvements		
Silsbee	P-17-TX-48- HIM1	Construction/rec onstruction of streets	0006		INF_HMID_LMI_20- 065-102- C275_Silsbee_SI	Street Improvements		
Refugio County	P-17-TX-48- HIM1	Construction/rec onstruction of streets	0006		INF_HMID_LMI_20- 065-110- C306_RefugioCount y_SI	Street Improvements		
San Jacinto County	P-17-TX-48- HIM1	Construction/rec onstruction of streets	0006		INF_HMID_LMI_20- 065-093- C261_SanJacintoC ounty	Street Improvements		
Nueces County	P-17-TX-48- HIM1	Construction/rec onstruction of streets	0006		INF_HMID_LMI_20- 065-091- C254_NuecesCount y_SI	Street Improvements		
Tyler County	P-17-TX-48- HIM1	Construction/rec onstruction of streets	0006		INF_HMID_LMI_20- 065-087- C248_TylerCounty_ SI	Street Improvements		
Newton County	P-17-TX-48- HIM1	Construction/rec onstruction of streets	0006		INF_HMID_LMI_20- 065-101- C274_NewtonCount v	Street Improvements		
Fulton	P-17-TX-48- HIM1	Construction/rec onstruction of streets	0006		INF_HMIĎ_LMI_20- 065-054- C164_Fulton_SI	Street Improvements		
Victoria County	P-17-TX-48- HIM1	Construction/rec onstruction of streets	0006		INF_HMID_LMI_20- 065-094- C262_VictoriaCount y_SI	Street Improvements		
Polk County	P-17-TX-48- HIM1	Construction/rec onstruction	0006		INF_HMID_LMI_20- 065-018-	Street Improvements		



Responsible Organization	Grant Number	Activity Type	Project #	RLF	Activity #	Activity Title	PIA Name	Primary
Polk County	P-17-TX-48- HIM1	of streets	0006		C064_PolkCounty	Street Improvements		
CITY OF WEST ORANGE	P-17-TX-48- HIM1	Construction/rec onstruction of streets	0006		INF_HMID_LMI_20- 065-119- C390_WestOrange_ SI	Street Improvements		
Pinehurst	P-17-TX-48- HIM1	Construction/rec onstruction of streets	0006		INF_HMID_LMI_20- 065-034- C113_Pinehurst_SI	Street Improvements		
Jasper County	P-17-TX-48- HIM1	Construction/rec onstruction of streets	0006		INF_HMID_LMI_20- 065-013- C049_JasperCounty	Street Improvements		
Matagorda County	P-17-TX-48- HIM1	Construction/rec onstruction of streets	0006		INF_HMID_LMI_20- 065-123- C430_MatagordaCo unty_SI	Street Improvements		
China	P-17-TX-48- HIM1	Construction/rec onstruction of streets	0006		INF_HMID_LMI_20- 065-049- C156 China	Street Improvements		
Kountze	P-17-TX-48- HIM1	Construction/rec onstruction of streets	0006		INF_HMID_LMI_20- 065-152- C921_Kountze_SI	Street Improvements		
Bayside	P-17-TX-48- HIM1	Construction/rec onstruction of streets	0006		INF_HMID_LMI_20- 065-068- C194_Bayside	Street Improvements		
Waller County	P-17-TX-48- HIM1	Construction/rec onstruction of streets	0006		INF_HMID_LMI_20- 065-062- C180_WallerCounty	Street Improvements		
Groves	P-17-TX-48- HIM1	Construction/rec onstruction of streets	0006		INF_HMID_LMI_20- 065-039- C120_Groves_SI	Street Improvements		
Texas General Land Office	P-17-TX-48- HIM1	Construction/rec onstruction of streets	0006			Infrastructure Grantee Support for Subrecipient HMID LMI Street Improvement Activities		Y

Projected BeneficiariesTotalLowModLow/Mod%# of Persons3630204756.39

Projected Accomplishments

of Targeted Section 3 Labor Hours

of Section 3 Labor Hours

of Total Labor Hours

Activity funds eligible for DREF (Ike Only)

of Linear miles of Public Improvement

of Linear feet of Public Improvement

Total

101364

Proposed budgets for organizations carrying out Activity:

Responsible OrganizationOrganization TypeProposed BudgetAransas, County OfLocal Government\$ 20,836,104.47



Location Description:

Construction shall take place in Aransas County at Copano Heights, Northview Drive, Forest Oak Lane, Palmetto Point Road, Holiday Beach Boulevard, Northwest Drive, Northside Drive, Hillcrest Drive, Mesquite Tree Drive, Southview Drive, Sherwood Drive, St. Charles Loop West, St. Charles Loop South, St. Charles Loop East, Rattle Snake Point Road/Lido Road, Four way stop, Outfall Channel #2, South Road of Four-way stop, Outfall Channel #3, Outfall Channel #4, Outfall Channel #5, Old Salt Lake Road, E Sagebrush Drive, Salt Lake Road, Flounder Drive, Allen M. Parks Drive, Ling Road, Dove Road, W Sagebrush Drive, Copano Road, and Loop 1781.

Census Tract(s) 9501.00 Block Groups 1 & 3 identified for beneficiary data in Holiday Beach Drainage & Streets and Loop 1781 Drainage & Streets.

Activity Description:

Aransas County shall construct roadway base, subgrade prep, and asphalt pavement; install side drainpipe and embankment; conduct drainage excavation and pipe removal; and complete all associated appurtenances. These activities will meet low to moderate income national objective.

Environmental Assessment: UNDERWAY

Environmental Reviews: None

Activity Attributes: None

Activity Supporting Documents:

Document HP_SURLMISD_C270_SI.pdf



Grantee Activity Number: INF_HMID_LMI_20-065-101-

C274_NewtonCounty

Activity Title: Street Improvements

Activity Type: Activity Status:

Construction/reconstruction of streets

Under Way

Project Number: Project Title:

0006 Local Infrastructure

0006 Local Infrastructure Program

Projected Start Date: Projected End Date:

02/26/2020 02/28/2024

Project Draw Block by HUD: Project Draw Block Date by HUD:

Not Blocked 08/18/2026 by Steven Edwards

Activity Draw Block by HUD: Activity Draw Block Date by HUD:

Block Drawdown By Grantee:

Not Blocked

Not Blocked

National Objective:

Low/Mod: Benefit to low- and moderate-income persons/families

Total Budget:

Grant Number Total Budget Most Impacted and Distressed Budget

B-17-DM-48-0001 \$ 1,611,419.00 \$ 1,611,419.00

B-18-DP-48-0001 \$ 0.00 \$ 0.00

<u>Total:</u> **\$ 1,611,419.00 \$ 1,611,419.00**

Other Funds: \$ 0.00

Total: \$ 1,611,419.00

Benefit Report Type:

Area Benefit (Survey)

Responsible Organization	Grant Number	Activity Type	Project #	RLF	Activity #	Activity Title	PIA Name	Primary
City of Plum Grove	P-17-TX-48- HIM1	Construction/rec onstruction of streets	0006		INF_HMID_LMI_20- 065-117- C378_PlumGrove	Street Improvements		
Liverpool, city of	P-17-TX-48- HIM1	Construction/rec onstruction of streets	0006		INF_HMID_LMI_20- 065-043- C129_Liverpool	Street Improvements		
Woodsboro, City of	P-17-TX-48- HIM1	Construction/rec onstruction of streets	0006		INF_HMID_LMI_20- 065-070- C196_Woodsboro	Street Improvements		
Refugio, Town of	P-17-TX-48-	Construction/r	0006		INF_HMID_LMI_20	Street		



Responsible Organization	Grant Number	Activity Type	Project #	RLF	Activity #	Activity Title	PIA Name	Primary
Refugio, Town of	HIM1	econstruction of streets	0006		-065-057- C169_Refugio_SI	Improvements		
East Bernard City Hall	P-17-TX-48- HIM1	Construction/rec onstruction of streets	0006		INF_HMID_LMI_20- 065-022- C079_EastBernard	Street Improvements		
Nome	P-17-TX-48- HIM1	Construction/rec onstruction of streets	0006		INF_HMID_LMI_20- 065-027- C092_Nome	Street Improvements		
TAFT, CITY OF	P-17-TX-48- HIM1	Construction/rec onstruction of streets	0006		INF_HMID_LMI_20- 065-097-C269_Taft	Street Improvements		
Aransas, County Of	P-17-TX-48- HIM1	Construction/rec onstruction of streets	0006		INF_HMID_LMI_20- 065-098- C270_AransasCoun ty_SI	Street Improvements		
Hardin, County of	P-17-TX-48- HIM1	Construction/rec onstruction of streets	0006		INF_HMID_LMI_20- 065-145- C857_HardinCounty SI	Street Improvements		
Patton Village, City of	P-17-TX-48- HIM1	Construction/rec onstruction of streets	0006		INF_HMID_LMI_20- 065-082- C235_PattonVillage	Street Improvements		
City of Galveston	P-17-TX-48- HIM1	Construction/rec onstruction of streets	0006		INF_HMID_LMI_20- 065-001- B947_Galveston	Street Improvements		
Liberty, County of	P-17-TX-48- HIM1	Construction/rec onstruction of streets	0006		INF_HMID_LMI_20- 065-095- C264_LibertyCounty	Street Improvements		
CITY OF BROOKSIDE VILLAGE	P-17-TX-48- HIM1	Construction/rec onstruction of streets	0006		INF_HMID_LMI_20- 065-037- C118_Brookside	Street Improvements		
Santa Fe	P-17-TX-48- HIM1	Construction/rec onstruction of streets	0006		INF_HMID_LMI_20- 065-026- C093_SantaFe_SI	Street Improvements		
Port Lavaca	P-17-TX-48- HIM1	Construction/rec onstruction of streets	0006		INF_HMID_LMI_20- 065-071- C198_PortLavaca_ SI	Street Improvements		
Vidor	P-17-TX-48- HIM1	Construction/rec onstruction of streets	0006		INF_HMID_LMI_20- 065-120- C407_Vidor_SI	Street Improvements		
Silsbee	P-17-TX-48- HIM1	Construction/rec onstruction of streets	0006		INF_HMID_LMI_20- 065-102- C275_Silsbee_SI	Street Improvements		
Refugio County	P-17-TX-48- HIM1	Construction/rec onstruction of streets	0006		INF_HMID_LMI_20- 065-110- C306_RefugioCount y_SI	Street Improvements		
San Jacinto County	P-17-TX-48- HIM1	Construction/rec onstruction of streets	0006		INF_HMID_LMI_20- 065-093- C261_SanJacintoC ounty	Street Improvements		
Nueces County	P-17-TX-48- HIM1	Construction/rec onstruction of streets	0006		INF_HMID_LMI_20- 065-091- C254_NuecesCount y_SI	Street Improvements		
Tyler County	P-17-TX-48- HIM1	Construction/rec onstruction of streets	0006		INF_HMID_LMI_20- 065-087- C248_TylerCounty_ SI	Street Improvements		
Fulton	P-17-TX-48- HIM1	Construction/rec onstruction of streets	0006		INF_HMID_LMI_20- 065-054- C164_Fulton_SI	Street Improvements		
Victoria County	P-17-TX-48- HIM1	Construction/rec onstruction of streets	0006		INF_HMID_LMI_20- 065-094- C262_VictoriaCount y_SI	Street Improvements		
Polk County	P-17-TX-48- HIM1	Construction/rec onstruction	0006		INF_HMID_LMI_20- 065-018-	Street Improvements		



Responsible Organization	Grant Number	Activity Type	Project #	RLF	Activity #	Activity Title	PIA Name	Primary
Polk County	P-17-TX-48- HIM1	of streets	0006		C064_PolkCounty	Street Improvements		
CITY OF WEST ORANGE	P-17-TX-48- HIM1	Construction/rec onstruction of streets	0006		INF_HMID_LMI_20- 065-119- C390_WestOrange_ SI	Street Improvements		
Pinehurst	P-17-TX-48- HIM1	Construction/rec onstruction of streets	0006		INF_HMID_LMI_20- 065-034- C113_Pinehurst_SI	Street Improvements		
Jasper County	P-17-TX-48- HIM1	Construction/rec onstruction of streets	0006		INF_HMID_LMI_20- 065-013- C049_JasperCounty	Street Improvements		
Matagorda County	P-17-TX-48- HIM1	Construction/rec onstruction of streets	0006		INF_HMID_LMI_20- 065-123- C430_MatagordaCo unty_SI	Street Improvements		
China	P-17-TX-48- HIM1	Construction/rec onstruction of streets	0006		INF_HMID_LMI_20- 065-049- C156_China	Street Improvements		
Kountze	P-17-TX-48- HIM1	Construction/rec onstruction of streets	0006		INF_HMID_LMI_20- 065-152- C921_Kountze_SI	Street Improvements		
Bayside	P-17-TX-48- HIM1	Construction/rec onstruction of streets	0006		INF_HMID_LMI_20- 065-068- C194_Bayside	Street Improvements		
Waller County	P-17-TX-48- HIM1	Construction/rec onstruction of streets	0006		INF_HMID_LMI_20- 065-062- C180_WallerCounty	Street Improvements		
Groves	P-17-TX-48- HIM1	Construction/rec onstruction of streets	0006		INF_HMID_LMI_20- 065-039- C120_Groves_SI	Street Improvements		
Texas General Land Office	P-17-TX-48- HIM1	Construction/rec onstruction of streets	0006			Infrastructure Grantee Support for Subrecipient HMID LMI Street Improvement Activities		Y

Projected BeneficiariesTotalLowModLow/Mod%# of Persons17912167.60

Projected Accomplishments

of Linear feet of Public Improvement

26700

Proposed budgets for organizations carrying out Activity:

Responsible OrganizationOrganization TypeProposed BudgetNewton CountyLocal Government\$ 1,611,419.00

Location Description:

Construction shall take place in Newton County at Precinct 1 County Road 3016, Precinct 2 County Road 1022, Precinct 3 County Road 2001 and Precinct 4 County Road 4128 and County Road 4129.

Activity Description:

Newton County shall repair and reconstruct the driving surface by regrading, scarifying, and reshaping roadway sections; placing stabilization material, two-course surface treatment, and hot mix asphalt pavement; installing



oil sand; regrading roadside ditches, removing and replacing driveway culverts; and completing associated appurtenances. These activities will meet low to moderate income national objective.

Environmental Assessment: UNDERWAY

Environmental Reviews: None

Activity Attributes: None

Activity Supporting Documents:

Document HP_SUR_C274_NewtonCounty.pdf



Grantee Activity Number: INF_HMID_LMI_20-065-102-C275_Silsbee

Activity Title: Flood and Drainage Facilities

Activity Type:

Rehabilitation/reconstruction of a public improvement

Project Number:

0006

Projected Start Date:

03/11/2020

Project Draw Block by HUD:

Not Blocked

Activity Draw Block by HUD:

Not Blocked

Block Drawdown By Grantee:

Not Blocked

National Objective:

Low/Mod: Benefit to low- and moderate-income persons/families

Activity Status:

Under Way

Project Title:

Local Infrastructure Program

Projected End Date:

12/31/2025

Project Draw Block Date by HUD:

08/18/2026 by Steven Edwards

Activity Draw Block Date by HUD:

Total Budget:

Grant Number Total Budget Most Impacted and Distressed Budget

B-17-DM-48-0001 \$ 513,223.83 \$ 513,223.83

B-18-DP-48-0001 \$ 0.00 \$ 0.00

<u>Total:</u> **\$ 513,223.83 \$ 513,223.83**

Other Funds: \$ 0.00

Total: \$ 513,223.83

Benefit Report Type:

Area Benefit (Survey)

Ancillary Activities

None

Projected Beneficiaries Total Low Mod Low/Mod%

of Persons 110 57 51.82

Projected Accomplishments Total

of Elevated Structures

of Linear feet of Public Improvement 3448



Proposed budgets for organizations carrying out Activity:

Responsible Organization

Organization Type

Proposed Budget

Silsbee Unknown

\$ 513,223.83

Location Description:

Construction shall take place in the City of Silsbee at Rainbow Circle, Lucky Dr., Twilight Blvd., Sunset Blvd., and Easy St. Persons benefitting from this activity were determined by survey.

Activity Description:

The City of Silsbee shall increase the flow capacity of existing channels by excavating, hydromulch seeding, street and culvert improvements; and completing associated appurtenances. These activities will meet the low- to moderate-income national objective.

Environmental Assessment: UNDERWAY

Environmental Reviews: None

Activity Attributes: None

Activity Supporting Documents:

Document HP_SUR_C275_Silsbee.pdf



Grantee Activity Number: INF_HMID_LMI_20-065-102-C275_Silsbee_SI

Activity Title: Street Improvements

Activity Type:

Construction/reconstruction of streets

Project Number:

0006

Projected Start Date:

03/11/2020

Project Draw Block by HUD:

Not Blocked

Activity Draw Block by HUD:

Not Blocked

Block Drawdown By Grantee:

Not Blocked

National Objective:

Low/Mod: Benefit to low- and moderate-income persons/families

Activity Status:

Under Way

Project Title:

Local Infrastructure Program

Projected End Date:

12/31/2025

Project Draw Block Date by HUD:

08/18/2026 by Steven Edwards

Activity Draw Block Date by HUD:

Total Budget:

Grant Number Total Budget Most Impacted and Distressed Budget

B-17-DM-48-0001 \$ 206,707.55 \$ 206,707.55

B-18-DP-48-0001 \$ 0.00 \$ 0.00

<u>Total:</u> **\$ 206,707.55 \$ 206,707.55**

Other Funds: \$ 0.00

Total: \$ 206,707.55

Benefit Report Type:

Area Benefit (Survey)

Responsible Organization	Grant Number	Activity Type	Project #	RLF	Activity #	Activity Title	PIA Name	Primary
City of Plum Grove	P-17-TX-48- HIM1	Construction/rec onstruction of streets	0006		INF_HMID_LMI_20- 065-117- C378_PlumGrove	Street Improvements		
Liverpool, city of	P-17-TX-48- HIM1	Construction/rec onstruction of streets	0006		INF_HMID_LMI_20- 065-043- C129_Liverpool	Street Improvements		
Woodsboro, City of	P-17-TX-48- HIM1	Construction/rec onstruction of streets	0006		INF_HMID_LMI_20- 065-070- C196_Woodsboro	Street Improvements		
Refugio, Town of	P-17-TX-48- HIM1	Construction/rec onstruction	0006		INF_HMID_LMI_20- 065-057-	Street Improvements		



Responsible Organization	Grant Number	Activity Type	Project #	RLF	Activity #	Activity Title	PIA Name	Primary
Refugio, Town of	P-17-TX-48- HIM1	of streets	0006		C169_Refugio_SI	Street Improvements		
East Bernard City Hall	P-17-TX-48- HIM1	Construction/rec onstruction of streets	0006		INF_HMID_LMI_20- 065-022- C079_EastBernard	Street Improvements		
Nome	P-17-TX-48- HIM1	Construction/rec onstruction of streets	0006		INF_HMID_LMI_20- 065-027- C092_Nome	Street Improvements		
TAFT, CITY OF	P-17-TX-48- HIM1	Construction/rec onstruction of streets	0006		INF_HMID_LMI_20- 065-097-C269_Taft	Street Improvements		
Aransas, County Of	P-17-TX-48- HIM1	Construction/rec onstruction of streets	0006		INF_HMID_LMI_20- 065-098- C270_AransasCoun ty_SI	Street Improvements		
Hardin, County of	P-17-TX-48- HIM1	Construction/rec onstruction of streets	0006		INF_HMID_LMI_20- 065-145- C857_HardinCounty _SI	Street Improvements		
Patton Village, City of	P-17-TX-48- HIM1	Construction/rec onstruction of streets	0006		INF_HMID_LMI_20- 065-082- C235_PattonVillage	Street Improvements		
City of Galveston	P-17-TX-48- HIM1	Construction/rec onstruction of streets	0006		INF_HMID_LMI_20- 065-001- B947_Galveston	Street Improvements		
Liberty, County of	P-17-TX-48- HIM1	Construction/rec onstruction of streets	0006		INF_HMID_LMI_20- 065-095- C264_LibertyCounty	Street Improvements		
CITY OF BROOKSIDE VILLAGE	P-17-TX-48- HIM1	Construction/rec onstruction of streets	0006		INF_HMID_LMI_20- 065-037- C118 Brookside	Street Improvements		
Santa Fe	P-17-TX-48- HIM1	Construction/rec onstruction of streets	0006		INF_HMID_LMI_20- 065-026- C093_SantaFe_SI	Street Improvements		
Port Lavaca	P-17-TX-48- HIM1	Construction/rec onstruction of streets	0006		INF_HMID_LMI_20- 065-071- C198_PortLavaca_ SI	Street Improvements		
Vidor	P-17-TX-48- HIM1	Construction/rec onstruction of streets	0006		INF_HMID_LMI_20- 065-120- C407_Vidor_SI	Street Improvements		
Refugio County	P-17-TX-48- HIM1	Construction/rec onstruction of streets	0006		INF_HMID_LMI_20- 065-110- C306_RefugioCount y_SI	Street Improvements		
San Jacinto County	P-17-TX-48- HIM1	Construction/rec onstruction of streets	0006		INF_HMID_LMI_20- 065-093- C261_SanJacintoC ounty	Street Improvements		
Nueces County	P-17-TX-48- HIM1	Construction/rec onstruction of streets	0006		INF_HMID_LMI_20- 065-091- C254_NuecesCount y_SI	Street Improvements		
Tyler County	P-17-TX-48- HIM1	Construction/rec onstruction of streets	0006		INF_HMID_LMI_20- 065-087- C248_TylerCounty_ SI	Street Improvements		
Newton County	P-17-TX-48- HIM1	Construction/rec onstruction of streets	0006		INF_HMID_LMI_20- 065-101- C274_NewtonCount V	Street Improvements		
Fulton	P-17-TX-48- HIM1	Construction/rec onstruction of streets	0006		INF_HMID_LMI_20- 065-054- C164_Fulton_SI	Street Improvements		
Victoria County	P-17-TX-48- HIM1	Construction/rec onstruction of streets	0006		INF_HMID_LMI_20- 065-094- C262_VictoriaCount y_SI	Street Improvements		



Responsible Organization	Grant Number	Activity Type	Project #	RLF	Activity #	Activity Title	PIA Name	Primary
Polk County	P-17-TX-48- HIM1	Construction/rec onstruction of streets	0006		INF_HMID_LMI_20- 065-018- C064_PolkCounty	Street Improvements		
CITY OF WEST ORANGE	P-17-TX-48- HIM1	Construction/rec onstruction of streets	0006		INF_HMID_LMI_20- 065-119- C390_WestOrange_ SI	Street Improvements		
Pinehurst	P-17-TX-48- HIM1	Construction/rec onstruction of streets	0006		INF_HMID_LMI_20- 065-034- C113_Pinehurst_SI	Street Improvements		
Jasper County	P-17-TX-48- HIM1	Construction/rec onstruction of streets	0006		INF_HMID_LMI_20- 065-013- C049_JasperCounty	Street Improvements		
Matagorda County	P-17-TX-48- HIM1	Construction/rec onstruction of streets	0006		INF_HMID_LMI_20- 065-123- C430_MatagordaCo unty_SI	Street Improvements		
China	P-17-TX-48- HIM1	Construction/rec onstruction of streets	0006		INF_HMID_LMI_20- 065-049- C156 China	Street Improvements		
Kountze	P-17-TX-48- HIM1	Construction/rec onstruction of streets	0006		INF_HMID_LMI_20- 065-152- C921_Kountze_SI	Street Improvements		
Bayside	P-17-TX-48- HIM1	Construction/rec onstruction of streets	0006		INF_HMID_LMI_20- 065-068- C194_Bayside	Street Improvements		
Waller County	P-17-TX-48- HIM1	Construction/rec onstruction of streets	0006		INF_HMID_LMI_20- 065-062- C180_WallerCounty	Street Improvements		
Groves	P-17-TX-48- HIM1	Construction/rec onstruction of streets	0006		INF_HMID_LMI_20- 065-039- C120_Groves_SI	Street Improvements		
Texas General Land Office	P-17-TX-48- HIM1	Construction/rec onstruction of streets	0006		INE HMID IMI C.	Infrastructure Grantee Support for Subrecipient HMID LMI Street Improvement Activities		Y

Projected BeneficiariesTotalLowModLow/Mod%# of Persons1105751.82

Total

2015

Projected Accomplishments

of Targeted Section 3 Labor Hours

of Section 3 Labor Hours

of Total Labor Hours

Activity funds eligible for DREF (Ike Only)

of Linear miles of Public Improvement

of Linear feet of Public Improvement

Proposed budgets for organizations carrying out Activity:

Silsbee Unknown \$ 206,707.55



Location Description:

Construction shall take place in the City of Silsbee at Easy Street, Lucky Drive, Twilight Blvd., and Rainbow Circle.

Activity Description:

The City of Silsbee shall repair roads damaged by Hurricane Harvey. Construction will consist of spot base repairs, milling existing pavement, and reconstruction of streets. These activities will meet low to moderate income national objective.

Environmental Assessment: UNDERWAY

Environmental Reviews: None

Activity Attributes: None

Activity Supporting Documents:

Document HP_SUR_C275_Silsbee.pdf



Grantee Activity Number: INF_HMID_LMI_20-065-105-C287_LaMarque

Activity Title: Flood and Drainage Facilities

Activity Type:

Rehabilitation/reconstruction of a public improvement

Project Number:

0006

Projected Start Date:

04/09/2020

Project Draw Block by HUD:

Not Blocked

Activity Draw Block by HUD:

Not Blocked

Block Drawdown By Grantee:

Not Blocked

National Objective:

Low/Mod: Benefit to low- and moderate-income persons/families

Activity Status:

Under Way

Project Title:

Local Infrastructure Program

Projected End Date:

05/31/2026

Project Draw Block Date by HUD:

08/18/2026 by Steven Edwards

Activity Draw Block Date by HUD:

Total Budget:

Grant Number Total Budget Most Impacted and Distressed Budget

B-17-DM-48-0001 \$ 1,449,497.00 \$ 1,449,497.00

B-18-DP-48-0001 \$ 0.00 \$ 0.00

Total: \$ 1,449,497.00 \$ 1,449,497.00

Other Funds: \$ 0.00

Total: \$ 1,449,497.00

Benefit Report Type:

Area Benefit (Census)

Ancillary Activities

None

Projected Beneficiaries Total Low Mod Low/Mod%

of Persons 4000 1525 1120 66.13

Projected Accomplishments Total

of Elevated Structures

of Linear feet of Public Improvement 7617

LMI%: 66.13



Responsible Organization

Organization Type

Proposed Budget

La Marque, City of

Local Government

\$ 1,449,497.00

Location Description:

Construction shall take place in the City of La Marque at Site 1 Cedar Dr, Site 2 Westward Ave. (West side), Site 3 Westward Ave. (East side), Site 4 Melody Dr. (North), Site 5 Melody Dr. (South), Site 6 Easement (East & South) off Westward Ave., Site 7 Easement (South & East) off Magnolia Dr., Site 8 Easement (South) off Houston Dr., Site 9 Lamar Dr./ Fannin St., Site 10 Easement (South) off Fannin and Site 11 - 16.

Activity Description:

The City of LaMarque shall replace storm sewer culverts, regrade roadside ditches, install outfall ditches with associated payement repair, and complete associated appurtenances. These activities will meet low to moderate income national objective.

pavement repair, and complete assoc	ated appurtenances. Th	ese activities will meet	low to moderate income national obje	ctive.
Environmental Assessment	: UNDERWAY			
Environmental Reviews:	None			
Activity Attributes:	None			
Activity Supporting Documents		None		



Grantee Activity Number: INF_HMID_LMI_20-065-106-C288_Pearland

Activity Title: Flood and Drainage Facilities

Activity Type:

Rehabilitation/reconstruction of a public improvement

Project Number:

0006

Projected Start Date:

04/26/2020

Project Draw Block by HUD:

Not Blocked

Activity Draw Block by HUD:

Not Blocked

Block Drawdown By Grantee:

Not Blocked

National Objective:

Low/Mod: Benefit to low- and moderate-income persons/families

Activity Status:

Under Way

Project Title:

Local Infrastructure Program

Projected End Date:

08/31/2026

Project Draw Block Date by HUD:

08/18/2026 by Steven Edwards

Activity Draw Block Date by HUD:

Total Budget:

Grant Number Total Budget Most Impacted and Distressed Budget

B-17-DM-48-0001 \$ 2,357,154.00 \$ 2,357,154.00

B-18-DP-48-0001 \$ 0.00 \$ 0.00

Total: \$2,357,154.00 \$2,357,154.00

Other Funds: \$ 0.00

Total: \$ 2,357,154.00

Benefit Report Type:

Area Benefit (Census)

Ancillary Activities

None

Projected Beneficiaries Total Low Mod Low/Mod%

of Persons 3175 870 610 46.61

Projected Accomplishments Total

of Targeted Section 3 Labor Hours

of Section 3 Labor Hours

of Total Labor Hours



of Elevated Structures

Activity funds eligible for DREF (Ike Only)

of cable feet of public utility

of Linear miles of Public Improvement

of Linear feet of Public Improvement 29629

LMI%: 46.61

Proposed budgets for organizations carrying out Activity:

Responsible Organization Organization Type Proposed Budget

PEARLAND, CITY OF Local Government \$ 2,357,154.00

Location Description:

Construction shall take place in the City of Pearland at Garden Road, O'Day Road, Scott Lane, and North Woody Road.

Activity Description:

The City of Pearland shall replace storm sewer culverts, regrade roadside ditches, install outfall ditches with associated pavement repair, and complete associated appurtenances. These activities will meet low to moderate income national objective. The City of Pearland was identified by HUD as an FY2019 Exception Grantee (based on 2011-2015 ACS data), reducing its LMI threshold for benefit to 41.77%.

Environmental Assessment: UNDERWAY

Environmental Reviews: None

Activity Attributes: None

Activity Supporting Documents: None



Grantee Activity Number: INF HMID LMI 20-065-107-

C294 WhartonCounty F&D

Activity Title: Flood and Drainage Facilities

Activity Type:

Rehabilitation/reconstruction of a public improvement

Project Number:

0006

Projected Start Date:

04/29/2020

Project Draw Block by HUD:

Not Blocked

Activity Draw Block by HUD:

Not Blocked

Block Drawdown By Grantee:

Not Blocked

National Objective:

Low/Mod: Benefit to low- and moderate-income persons/families

Activity Status:

Under Way

Project Title:

Local Infrastructure Program

Projected End Date:

10/31/2026

Project Draw Block Date by HUD:

08/18/2026 by Steven Edwards

Activity Draw Block Date by HUD:

Total Budget:

Grant Number Most Impacted and Distressed Budget Total Budget

B-17-DM-48-0001 \$ 1,419,968.00 \$ 1,419,968.00

B-18-DP-48-0001 \$ 0.00 \$ 0.00

\$ 1,419,968.00 Total: \$ 1,419,968.00

Other Funds: \$ 0.00

Total: \$ 1,419,968.00

Benefit Report Type:

Area Benefit (Survey)

Ancillary Activities

None

Projected Beneficiaries Total Mod Low Low/Mod% # of Persons 181 37 64 55.80

Projected Accomplishments Total

of Elevated Structures

of Linear feet of Public Improvement 13800



Responsible Organization

Organization Type

Proposed Budget

Wharton, County of

Local Government

\$ 1,419,968.00

Location Description:

Construction shall take place in Wharton County at CR 130 Diversion Channel and Lake Nette Ditch.

Activity Description:

Wharton County shall widen an existing 4,500-foot-long diversion channel, construct a new 8,000 LF diversion channel, improve existing culvert channels, and complete associated appurtenances. These activities will meet low to moderate income national objective.

Environmental Assessment: UNDERWAY

Environmental Reviews: None

Activity Attributes: None

Activity Supporting Documents:

Document HP_SUR_C294_WhartonCountyLMI_FD.pdf



Grantee Activity Number: INF_HMID_LMI_20-065-107-

C294 WhartonCounty SF

Activity Title: Sewer Facilities

Activity Type:

Construction/reconstruction of water/sewer lines or systems

Project Number:

0006

Projected Start Date:

04/28/2020

Project Draw Block by HUD:

Not Blocked

Activity Draw Block by HUD:

Not Blocked

Block Drawdown By Grantee:

Not Blocked

National Objective:

Low/Mod: Benefit to low- and moderate-income persons/families

Activity Status:

Under Way

Project Title:

Local Infrastructure Program

Projected End Date:

10/31/2026

Project Draw Block Date by HUD:

08/18/2026 by Steven Edwards

Activity Draw Block Date by HUD:

Total Budget:

Grant Number Total Budget Most Impacted and Distressed Budget

B-17-DM-48-0001 \$ 101,302.13 \$ 101,302.13

B-18-DP-48-0001 \$ 0.00 \$ 0.00

<u>Total:</u> **\$ 101,302.13 \$ 101,302.13**

Other Funds: \$ 0.00

Total: \$ 101,302.13

Benefit Report Type:

Area Benefit (Survey)

Ancillary Activities

None

Projected BeneficiariesTotalLowModLow/Mod%# of Persons96022028552.60

900 220 200

Projected Accomplishments Total

of public facilities 1



Responsible Organization

Organization Type

Proposed Budget

Wharton, County of

Local Government

\$ 101,302.13

Location Description:

Construction shall take place in Wharton County at Boling WWTP - 315 Gulf Street. This project constitutes a city-wide benefit to the persons of City of Boling.

Activity Description:

Wharton County shall install generators and concrete foundations and shall complete associated appurtenances. These activities will meet low to moderate income national objective.

Environmental Assessment: UNDERWAY

Environmental Reviews: None

Activity Attributes: None

Activity Supporting Documents:

Document HP_LMISD_C294_WhartonCountyLMI_SF.pdf



Grantee Activity Number: INF HMID LMI 20-065-109-

C303 AransasPass F&D

Activity Title: Flood and Drainage Facilities

Activity Type:

Rehabilitation/reconstruction of a public improvement

Project Number:

0006

Projected Start Date:

05/01/2020

Project Draw Block by HUD:

Not Blocked

Activity Draw Block by HUD:

Not Blocked

Block Drawdown By Grantee:

Not Blocked

National Objective:

Low/Mod: Benefit to low- and moderate-income persons/families

Activity Status:

Under Way

Project Title:

Local Infrastructure Program

Projected End Date:

02/28/2028

Project Draw Block Date by HUD:

08/18/2026 by Steven Edwards

Activity Draw Block Date by HUD:

Total Budget:

Grant Number Most Impacted and Distressed Budget Total Budget

B-17-DM-48-0001 \$ 9,789,593.78 \$ 9,789,593.78

B-18-DP-48-0001 \$ 0.00 \$ 0.00

Total: \$ 9,789,593.78 \$ 9,789,593.78

Other Funds: \$ 0.00

Total: \$ 9,789,593.78

Benefit Report Type:

Area Benefit (Survey)

Ancillary Activities

None

Projected Beneficiaries Total Mod Low Low/Mod% 62 98

51 # of Persons 235 97

Projected Accomplishments Total

of Elevated Structures

of Linear feet of Public Improvement 15530



Responsible Organization

Organization Type

Proposed Budget

Aransas Pass Local Government \$ 9,789,593.78

Location Description:

Construction shall take place in the City of Aransas Pass at W. Highland TA, W. Deberry Ave., S. Saunders St., W. Greenwood Ave., W. Nelson Ave., W. Wilson Ave., N. McCampbell St., E. Stapp Ave., N. Rife St., Unnamed Road, Pump Station 1 and 2, and New Pump Station - Huff/Wheeler.

Activity Description:

The City of Aransas Pass shall replace storm sewer culverts, regrade roadside ditches, install outfall ditches, install diesel pump station with enclosure on an elevated pump foundation with associated pavement repair, and complete associated appurtenances. These activities will meet low to moderate income national objective.

Environmental Assessment: UNDERWAY

Environmental Reviews: None

Activity Attributes: None

Activity Supporting Documents:

Document HP_SUR_C303_AransasPassLMI_FD.pdf



Grantee Activity Number: INF_HMID_LMI_20-065-109-

C303 AransasPass SF

Activity Title: Sewer Facilities

Activity Type:

Construction/reconstruction of water/sewer lines or systems

Project Number:

0006

Projected Start Date:

05/01/2020

Project Draw Block by HUD:

Not Blocked

Activity Draw Block by HUD:

Not Blocked

Block Drawdown By Grantee:

Not Blocked

National Objective:

Low/Mod: Benefit to low- and moderate-income persons/families

Activity Status:

Under Way

Project Title:

Local Infrastructure Program

Projected End Date:

02/28/2028

Project Draw Block Date by HUD:

08/18/2026 by Steven Edwards

Activity Draw Block Date by HUD:

Total Budget:

Grant Number Total Budget Most Impacted and Distressed Budget

B-17-DM-48-0001 \$ 866,871.79 \$ 866,871.79

B-18-DP-48-0001 \$ 0.00 \$ 0.00

<u>Total:</u> **\$866,871.79 \$866,871.79**

Other Funds: \$ 0.00

Total: \$ 866,871.79

Benefit Report Type:

Area Benefit (Survey)

Ancillary Activities

None

Projected Beneficiaries Total Low Mod Low/Mod%

of Persons 8088 5 4323 53.51

Projected Accomplishments Total

of Targeted Section 3 Labor Hours

of Section 3 Labor Hours



of Total Labor Hours

Activity funds eligible for DREF (Ike Only)

of Linear miles of Public Improvement

of Linear feet of Public Improvement

of public facilities

Proposed budgets for organizations carrying out Activity:

Responsible Organization Organization Type Proposed Budget

2665

7

Aransas Pass Local Government \$866,871.79

Location Description:

Construction shall take place in the City of Aransas Pass at Whering Ln., Wheeler (1), Wheeler (2), Oak Lane Lift, Walmart Lift Station, Harbour Heights Lift Station, King/Commercial St Lift Station, Pelican Cove Lift Station, Bay Harbour Lift Station, and Rhodes Ave Lift Station.

Activity Description:

The City of Aransas Pass shall install sanitary sewer lines, manholes, and service reconnections, rehabilitate existing lift stations, including replacement of pumps, and complete associated appurtenances. These activities will meet the low-to moderate income national objective.

Environmental Assessment: UNDERWAY

Environmental Reviews: None

Activity Attributes: None

Activity Supporting Documents:

Document HP_SUR_C303_AransasPassLMI_SF.pdf



Grantee Activity Number: INF_HMID_LMI_20-065-110-

C306_RefugioCounty_F&D

Activity Title: Flood and Drainage Facilities

Activity Type:

Rehabilitation/reconstruction of a public improvement

Project Number:

0006

Projected Start Date:

04/02/2020

Project Draw Block by HUD:

Not Blocked

Activity Draw Block by HUD:

Not Blocked

Block Drawdown By Grantee:

Not Blocked

National Objective:

Low/Mod: Benefit to low- and moderate-income persons/families

Activity Status:

Under Way

Project Title:

Local Infrastructure Program

Projected End Date:

12/31/2025

Project Draw Block Date by HUD:

08/18/2026 by Steven Edwards

Activity Draw Block Date by HUD:

Total Budget:

Grant Number Total Budget Most Impacted and Distressed Budget

B-17-DM-48-0001 \$ 237,142.76 \$ 237,142.76

B-18-DP-48-0001 \$ 0.00 \$ 0.00

<u>Total:</u> **\$ 237,142.76 \$ 237,142.76**

Other Funds: \$ 0.00

Total: \$ 237,142.76

Benefit Report Type:

Area Benefit (Census)

Ancillary Activities

None

Projected Beneficiaries

Total Low Mod Low/Mod%

of Persons

105

70
66.67

Projected Accomplishments Total

of Targeted Section 3 Labor Hours

of Section 3 Labor Hours

(A)

Responsible Organization
Proposed budgets for organi
LMI%:
of Linear feet of Public Improvement
of Linear miles of Public Improvement
of cable feet of public utility
Activity funds eligible for DREF (Ike Only)
of Elevated Structures
cubic feet of stormwater storage added
of Total Labor Hours

160

LMI%:	24.4
-------	------

Proposed budgets for organizations carrying out Activity:

None

Responsible OrganizationOrganization TypeProposed BudgetRefugio CountyUnknown\$ 237,142.76

Location Description:

Construction shall take place in Refugio County at Autry Road Culvert.

Activity Description:

Environmental Reviews:

Refugio County shall install new culverts, regrade ditches, and complete associated appurtenances. These activities will meet low to moderate income national objective.

Environmental Assessment: UNDERWAY

Activity Attributes: None

Activity Supporting Documents: None



Grantee Activity Number: INF_HMID_LMI_20-065-110-

C306 RefugioCounty PF

Activity Title: Public Facilities

Activity Type:

Rehabilitation/reconstruction of public facilities

Project Number:

0006

Projected Start Date:

04/02/2020

Project Draw Block by HUD:

Not Blocked

Activity Draw Block by HUD:

Not Blocked

Block Drawdown By Grantee:

Not Blocked

National Objective:

Low/Mod: Benefit to low- and moderate-income persons/families

Activity Status:

Under Way

Project Title:

Local Infrastructure Program

Projected End Date:

12/31/2025

Project Draw Block Date by HUD:

08/18/2026 by Steven Edwards

Activity Draw Block Date by HUD:

Total Budget:

Grant Number Total Budget Most Impacted and Distressed Budget

B-17-DM-48-0001 \$ 3,885,263.00 \$ 3,885,263.00

B-18-DP-48-0001 \$ 0.00 \$ 0.00

<u>Total:</u> **\$ 3,885,263.00 \$ 3,885,263.00**

Other Funds: \$ 0.00

Total: \$ 3,885,263.00

Benefit Report Type:

Area Benefit (Survey)

Ancillary Activities

Responsible Organization	Grant Number	Activity Type	Project #	RLF	Activity #	Activity Title	PIA Name	Primary
Alvin, City of	P-17-TX-48- HIM1	Rehabilitation/re construction of public facilities	0006		INF_HMID_LMI_20- 065-060- C175_Alvin_PF	Public Facilities		
Hardin, County of	P-17-TX-48- HIM1	Rehabilitation/re construction of public facilities	0006		INF_HMID_LMI_20- 065-145- C857_HardinCounty _PF	Public Facilities		
Robstown, City of	P-17-TX-48- HIM1	Rehabilitation/re construction	0006		INF_HMID_LMI_20- 065-066-	Public Facilities		



Responsible Organization	Grant Number	Activity Type	Project #	RLF	Activity #	Activity Title	PIA Name	Primary
Robstown, City of	P-17-TX-48- HIM1	of public facilities	0006		C192_Robstown	Public Facilities		
CALHOUN COUNTY	P-17-TX-48- HIM1	Rehabilitation/re construction of public facilities	0006		INF_HMID_LMI_20- 065-064- C182_CalhounCoun ty_PF	Public Facilities		
Nueces County	P-17-TX-48- HIM1	Rehabilitation/re construction of public facilities	0006		INF_HMID_LMI_20- 065-091- C254_NuecesCount y_PF	Public Facilities		
Orange	P-17-TX-48- HIM1	Rehabilitation/re construction of public facilities	0006		INF_HMID_LMI_20- 065-140- C594_Orange_PF	Public Facilities		
CITY OF WEST ORANGE	P-17-TX-48- HIM1	Rehabilitation/re construction of public facilities	0006		INF_HMID_LMI_20- 065-119- C390_WestOrange_ PF	Public Facilities		
Texas General Land Office	P-17-TX-48- HIM1	Rehabilitation/re construction of public facilities	0006		INF_HMID_LMI_Gr anteeSupport[H5b]_ PF	Infrastructure Grantee Support for Subrecipient HMID LMI Public Facilities Activities		Y

Projected BeneficiariesTotalLowModLow/Mod%# of Persons3435113166252.20

Total

Projected Accomplishments

of Elevated Structures

of public facilities 4

Proposed budgets for organizations carrying out Activity:

Responsible OrganizationOrganization TypeProposed BudgetRefugio CountyUnknown\$ 3,885,263.00

Location Description:

Construction shall take place in Refugio County at Mission River Park, Austwell Pier, Bayside Tower and Tivoli Tower. This project constitutes a city-wide benefit to the persons of City of Tivoli, and persons surveyed outside of the City of Tivoli.

Activity Description:

Refugio County shall make repairs to the Austwell Pier Parking Lot in compliance with ADA standards and shall demolish the Mission River Park Pier. Subrecipient shall repair the existing Bayside communication tower, purchase or upgrade equipment for the building and the tower, and complete associated appurtenances. Subrecipient shall construct one new Tivoli communication tower, including buildings and communications equipment, and complete associated appurtenances. These activities will meet low to moderate income national objective.



Environmental Assessment: UNDERWAY

Environmental Reviews: None

Activity Attributes: None

Activity Supporting Documents:

Document HP_SURLMISD_C306_RefugioLMI_PF.pdf



Grantee Activity Number: INF_HMID_LMI_20-065-110-

C306 RefugioCounty SF

Activity Title: Sewer Facilities

Activity Type:

Construction/reconstruction of water/sewer lines or systems

Project Number:

0006

Projected Start Date:

04/02/2020

Project Draw Block by HUD:

Not Blocked

Activity Draw Block by HUD:

Not Blocked

Block Drawdown By Grantee:

Not Blocked

National Objective:

Low/Mod: Benefit to low- and moderate-income persons/families

Activity Status:

Under Way

Project Title:

Local Infrastructure Program

Projected End Date:

12/31/2025

Project Draw Block Date by HUD:

08/18/2026 by Steven Edwards

Activity Draw Block Date by HUD:

Total Budget:

Grant Number Total Budget Most Impacted and Distressed Budget

B-17-DM-48-0001 \$ 952,127.20 \$ 952,127.20

B-18-DP-48-0001 \$ 0.00 \$ 0.00

<u>Total:</u> **\$ 952,127.20 \$ 952,127.20**

Other Funds: \$ 0.00

Total: \$ 952,127.20

Benefit Report Type:

Area Benefit (Survey)

Ancillary Activities

None

Projected BeneficiariesTotalLowModLow/Mod%# of Persons6052606052.89

Projected Accomplishments Total

of public facilities



Responsible Organization

Organization Type

Proposed Budget

Refugio County Unknown \$ 952,127.20

Location Description:

Contruction shall take place in Refugio County at the following location. Refugio County WCID #1 Wastewater Treatment Plant. This project constitutes a city-wide benefit to the persons of City of Tivoli.

Activity Description:

Refugio County shall replace perimeter fencing; enhance the chlorination system, electrical system, generator, plant lift station, pumps system, headworks, and drying bed; and complete associated appurtenances. These activities will meet low to moderate income national objective.

Environmental Assessment: UNDERWAY

Environmental Reviews: None

Activity Attributes: None

Activity Supporting Documents:

Document HP_LMISD_C306_Refugio_SF.pdf



Grantee Activity Number: INF_HMID_LMI_20-065-110-

C306_RefugioCounty_SI

Activity Title: Street Improvements

Activity Type:

Construction/reconstruction of streets

Project Number:

0006

Projected Start Date:

04/02/2020

Project Draw Block by HUD:

Not Blocked

Activity Draw Block by HUD:

Not Blocked

Block Drawdown By Grantee:

Not Blocked

National Objective:

Low/Mod: Benefit to low- and moderate-income persons/families

Activity Status:

Under Way

Project Title:

Local Infrastructure Program

Projected End Date:

12/31/2025

Project Draw Block Date by HUD:

08/18/2026 by Steven Edwards

Activity Draw Block Date by HUD:

Total Budget:

Grant Number Total Budget Most Impacted and Distressed Budget

B-17-DM-48-0001 \$ 4,055,025.49 \$ 4,055,025.49

B-18-DP-48-0001 \$ 0.00 \$ 0.00

<u>Total:</u> **\$4,055,025.49 \$4,055,025.49**

Other Funds: \$ 0.00

Total: \$ 4,055,025.49

Benefit Report Type:

Area Benefit (Census)

Ancillary Activities

Responsible Organization	Grant Number	Activity Type	Project #	RLF	Activity #	Activity Title	PIA Name	Primary
City of Plum Grove	P-17-TX-48- HIM1	Construction/rec onstruction of streets	0006		INF_HMID_LMI_20- 065-117- C378_PlumGrove	Street Improvements		
Liverpool, city of	P-17-TX-48- HIM1	Construction/rec onstruction of streets	0006		INF_HMID_LMI_20- 065-043- C129_Liverpool	Street Improvements		
Woodsboro, City of	P-17-TX-48- HIM1	Construction/rec onstruction of streets	0006		INF_HMID_LMI_20- 065-070- C196_Woodsboro	Street Improvements		
Refugio, Town of	P-17-TX-48-	Construction/r	0006		INF_HMID_LMI_20	Street		



Responsible Organization	Grant Number	Activity Type	Project #	RLF	Activity #	Activity Title	PIA Name	Primary
Refugio, Town of	HIM1	econstruction of streets	0006		-065-057- C169_Refugio_SI	Improvements		
East Bernard City Hall	P-17-TX-48- HIM1	Construction/rec onstruction of streets	0006		INF_HMID_LMI_20- 065-022- C079_EastBernard	Street Improvements		
Nome	P-17-TX-48- HIM1	Construction/rec onstruction of streets	0006		INF_HMID_LMI_20- 065-027- C092_Nome	Street Improvements		
TAFT, CITY OF	P-17-TX-48- HIM1	Construction/rec onstruction of streets	0006		INF_HMID_LMI_20- 065-097-C269_Taft	Street Improvements		
Aransas, County Of	P-17-TX-48- HIM1	Construction/rec onstruction of streets	0006		INF_HMID_LMI_20- 065-098- C270_AransasCoun ty_SI	Street Improvements		
Hardin, County of	P-17-TX-48- HIM1	Construction/rec onstruction of streets	0006		INF_HMID_LMI_20- 065-145- C857_HardinCounty _SI	Street Improvements		
Patton Village, City of	P-17-TX-48- HIM1	Construction/rec onstruction of streets	0006		INF_HMID_LMI_20- 065-082- C235_PattonVillage	Street Improvements		
City of Galveston	P-17-TX-48- HIM1	Construction/rec onstruction of streets	0006		INF_HMID_LMI_20- 065-001- B947_Galveston	Street Improvements		
Liberty, County of	P-17-TX-48- HIM1	Construction/rec onstruction of streets	0006		INF_HMID_LMI_20- 065-095- C264_LibertyCounty	Street Improvements		
CITY OF BROOKSIDE VILLAGE	P-17-TX-48- HIM1	Construction/rec onstruction of streets	0006		INF_HMID_LMI_20- 065-037- C118_Brookside	Street Improvements		
Santa Fe	P-17-TX-48- HIM1	Construction/rec onstruction of streets	0006		INF_HMID_LMI_20- 065-026- C093_SantaFe_SI	Street Improvements		
Port Lavaca	P-17-TX-48- HIM1	Construction/rec onstruction of streets	0006		INF_HMID_LMI_20- 065-071- C198_PortLavaca_ SI	Street Improvements		
Vidor	P-17-TX-48- HIM1	Construction/rec onstruction of streets	0006		INF_HMID_LMI_20- 065-120- C407_Vidor_SI	Street Improvements		
Silsbee	P-17-TX-48- HIM1	Construction/rec onstruction of streets	0006		INF_HMID_LMI_20- 065-102- C275_Silsbee_SI	Street Improvements		
San Jacinto County	P-17-TX-48- HIM1	Construction/rec onstruction of streets	0006		INF_HMID_LMI_20- 065-093- C261_SanJacintoC ounty	Street Improvements		
Nueces County	P-17-TX-48- HIM1	Construction/rec onstruction of streets	0006		INF_HMID_LMI_20- 065-091- C254_NuecesCount y_SI	Street Improvements		
Tyler County	P-17-TX-48- HIM1	Construction/rec onstruction of streets	0006		INF_HMID_LMI_20- 065-087- C248_TylerCounty_ SI	Street Improvements		
Newton County	P-17-TX-48- HIM1	Construction/rec onstruction of streets	0006		INF_HMID_LMI_20- 065-101- C274_NewtonCount V	Street Improvements		
Fulton	P-17-TX-48- HIM1	Construction/rec onstruction of streets	0006		INF_HMIĎ_LMI_20- 065-054- C164_Fulton_SI	Street Improvements		
Victoria County	P-17-TX-48- HIM1	Construction/rec onstruction of streets	0006		INF_HMID_LMI_20- 065-094- C262_VictoriaCount y_SI	Street Improvements		
Polk County	P-17-TX-48- HIM1	Construction/rec onstruction	0006		INF_HMID_LMI_20- 065-018-	Street Improvements		



Responsible Organization	Grant Number	Activity Type	Project #	RLF	Activity #	Activity Title	PIA Name	Primary
Polk County	P-17-TX-48- HIM1	of streets	0006		C064_PolkCounty	Street Improvements		
CITY OF WEST ORANGE	P-17-TX-48- HIM1	Construction/rec onstruction of streets	0006		INF_HMID_LMI_20- 065-119- C390_WestOrange_ SI	Street Improvements		
Pinehurst	P-17-TX-48- HIM1	Construction/rec onstruction of streets	0006		INF_HMID_LMI_20- 065-034- C113_Pinehurst_SI	Street Improvements		
Jasper County	P-17-TX-48- HIM1	Construction/rec onstruction of streets	0006		INF_HMID_LMI_20- 065-013- C049_JasperCounty	Street Improvements		
Matagorda County	P-17-TX-48- HIM1	Construction/rec onstruction of streets	0006		INF_HMID_LMI_20- 065-123- C430_MatagordaCo unty_SI	Street Improvements		
China	P-17-TX-48- HIM1	Construction/rec onstruction of streets	0006		INF_HMID_LMI_20- 065-049- C156 China	Street Improvements		
Kountze	P-17-TX-48- HIM1	Construction/rec onstruction of streets	0006		INF_HMID_LMI_20- 065-152- C921_Kountze_SI	Street Improvements		
Bayside	P-17-TX-48- HIM1	Construction/rec onstruction of streets	0006		INF_HMID_LMI_20- 065-068- C194_Bayside	Street Improvements		
Waller County	P-17-TX-48- HIM1	Construction/rec onstruction of streets	0006		INF_HMID_LMI_20- 065-062- C180_WallerCounty	Street Improvements		
Groves	P-17-TX-48- HIM1	Construction/rec onstruction of streets	0006		INF_HMID_LMI_20- 065-039- C120_Groves_SI	Street Improvements		
Texas General Land Office	P-17-TX-48- HIM1	Construction/rec onstruction of streets	0006			Infrastructure Grantee Support for Subrecipient HMID LMI Street Improvement Activities		Y

Projected Beneficiaries

Total Low Mod Low/Mod%
of Persons

Total Low 165 53.40

Projected Accomplishments

Total

of Targeted Section 3 Labor Hours

of Section 3 Labor Hours

of Total Labor Hours

Activity funds eligible for DREF (Ike Only)

of Linear miles of Public Improvement

of Linear feet of Public Improvement 84778

LMI%: 31.19

Proposed budgets for organizations carrying out Activity:

Responsible OrganizationOrganization TypeProposed BudgetRefugio CountyUnknown\$ 4,055,025.49



Location Description:

Contruction shall take place in Refugio County at Vega Road, Autry Road, Austwell Cemetery Road, Williams Street-Tivoli, Bayside Cemetery Road, Rancho Grande Road, Fourth St., Egery Point, Second St., Russel Ave., West St., Copano Bay Dr., Mitchell Dr., Park St., Plummer Ave., Sandpiper Dr., Paisano Rd., Third St., Black Point Dr., Salt Flat Rd., First St., Spoonbill Dr., Old Gin Rd., Autry Rd., Harris Rd., Wood Ave., Cooke Ave., Cole St., Seagull Dr., Bayview Dr., Driftwood Dr., St. Mary's Dr., and Center St.

Activity Description:

Refugio County shall repair and reconstruct the driving surface, sub-grade, and road base by milling, installing new compacted base material, installing new geo-grid, and applying asphalt to several streets and roads with incidental repairs to roadside ditches and shall complete associated appurtenances. These activities will meet low to moderate income national objective.

Environmental Assessment	: UNDERWAY		
Environmental Reviews:	None		
Activity Attributes:	None		
Activity Supporting Documents:		None	



Grantee Activity Number: INF_HMID_LMI_20-065-110-

C306 RefugioCounty WF

Activity Title: Water Facilities

Activity Type:

Construction/reconstruction of water/sewer lines or systems

Project Number:

0006

Projected Start Date:

04/02/2020

Project Draw Block by HUD:

Not Blocked

Activity Draw Block by HUD:

Not Blocked

Block Drawdown By Grantee:

Not Blocked

National Objective:

Low/Mod: Benefit to low- and moderate-income persons/families

Activity Status:

Under Way

Project Title:

Local Infrastructure Program

Projected End Date:

12/31/2025

Project Draw Block Date by HUD:

08/18/2026 by Steven Edwards

Activity Draw Block Date by HUD:

Total Budget:

Grant Number Total Budget Most Impacted and Distressed Budget

B-17-DM-48-0001 \$ 852,436.30 \$ 852,436.30

B-18-DP-48-0001 \$ 0.00 \$ 0.00

<u>Total:</u> **\$852,436.30 \$852,436.30**

Other Funds: \$ 0.00

Total: \$852,436.30

Benefit Report Type:

Area Benefit (Survey)

Ancillary Activities

None

Projected BeneficiariesTotalLowModLow/Mod%# of Persons6052606052.89

Projected Accomplishments Total

of public facilities 1



Responsible Organization

Organization Type

Proposed Budget

Refugio County Unknown \$852,436.30

Location Description:

Contruction shall take place in Refugio County at Refugio County WCID #1 Water Treatment Plant. This project constitutes a city-wide benefit to the persons of Tivoli CPD, TX in Refugio County.

Activity Description:

Refugio County shall replace perimeter fencing, the pump building, two pumps, and the chlorination system; provide upgrades to electrical and pump controls; and complete associated appurtenances. These activities will meet low to moderate income national objective.

Environmental Assessment: UNDERWAY

Environmental Reviews: None

Activity Attributes: None

Activity Supporting Documents:

Document HP_LMISD_C306_Refugio_WF.pdf



Grantee Activity Number: INF_HMID_LMI_20-065-113-C310_Baytown

Activity Title: Flood and Drainage Facilities

Activity Type:

Rehabilitation/reconstruction of a public improvement

Project Number:

0006

Projected Start Date:

04/15/2020

Project Draw Block by HUD:

Not Blocked

Activity Draw Block by HUD:

Not Blocked

Block Drawdown By Grantee:

Not Blocked

National Objective:

Low/Mod: Benefit to low- and moderate-income persons/families

Activity Status:

Under Way

Project Title:

Local Infrastructure Program

Projected End Date:

12/31/2024

Project Draw Block Date by HUD:

08/18/2026 by Steven Edwards

Activity Draw Block Date by HUD:

Total Budget:

Grant Number Total Budget Most Impacted and Distressed Budget

B-17-DM-48-0001 \$ 1,786,759.00 \$ 1,786,759.00

B-18-DP-48-0001 \$ 0.00 \$ 0.00

Total: \$ 1,786,759.00 \$ 1,786,759.00

Other Funds: \$ 0.00

Total: \$ 1,786,759.00

Benefit Report Type:

Area Benefit (Survey)

Ancillary Activities

None

Projected Beneficiaries Total Low Mod Low/Mod%

of Persons 200 126 63.00

Projected Accomplishments Total

of Elevated Structures

of Linear feet of Public Improvement 3620



Responsible Organization

Organization Type

Proposed Budget

Baytown

Local Government

\$ 1,786,759.00

Location Description:

Construction shall take place in the City of Baytown at Lincoln Cedars Drive, Booker Street/Carver Street, Site 1 Outfall (Southwest), Site 2 South and East Circle Drive, Site 3 Outfall (East) and Site 4 Drainage Ditch (East of East Circle Drive).

Activity Description:

The City of Baytown shall replace storm sewer culverts, regrade roadside ditches, rehab outfall ditches with associated pavement repair, and complete associated appurtenances. These activities will meet low to moderate income national objective.

Environmental Assessment: UNDERWAY

Environmental Reviews: None

Activity Attributes: None

Activity Supporting Documents:

Document HP_SUR_C310_Baytown.pdf



Grantee Activity Number: INF HMID LMI 20-065-114-C313 Gregory

Activity Title: Sewer Facilities

Activity Type:

Construction/reconstruction of water/sewer lines or systems

Project Number:

0006

Projected Start Date:

04/29/2020

Project Draw Block by HUD:

Not Blocked

Activity Draw Block by HUD:

Not Blocked

Block Drawdown By Grantee:

Not Blocked

National Objective:

Low/Mod: Benefit to low- and moderate-income persons/families

Activity Status:

Under Way

Project Title:

Local Infrastructure Program

Projected End Date:

09/30/2024

Project Draw Block Date by HUD:

08/18/2026 by Steven Edwards

Activity Draw Block Date by HUD:

Total Budget:

Grant Number Total Budget Most Impacted and Distressed Budget

B-17-DM-48-0001 \$ 47,920.00 \$ 47,920.00

B-18-DP-48-0001 \$ 0.00 \$ 0.00

\$ 47,920.00 \$ 47,920.00 Total:

Other Funds: \$ 0.00

Total: \$ 47,920.00

Benefit Report Type:

Area Benefit (Survey)

Ancillary Activities

None

Projected Beneficiaries Total Mod Low/Mod% Low 100.00

of Persons 94 94

Projected Accomplishments Total

of public facilities 1



Responsible Organization Organization Type Proposed Budget GREGORY, CITY OF

Local Government \$ 47,920.00

Location Description:

Installation shall take place in the City of Gregory at Orchid Circle Lift Station - Orchid Circle.

Activity Description:

The City of Gregory shall install 2 emergency backup generators and shall complete associated appurtenances. These activities will meet low to moderate income national objective.

Environmental Assessment: UNDERWAY

Environmental Reviews: None

Activity Attributes: None

Activity Supporting Documents: None



Grantee Activity Number: INF_HMID_LMI_20-065-117-C378_PlumGrove

Activity Title: Street Improvements

Activity Type:

Construction/reconstruction of streets

Project Number:

0006

Projected Start Date:

06/07/2020

Project Draw Block by HUD:

Not Blocked

Activity Draw Block by HUD:

Not Blocked

Block Drawdown By Grantee:

Not Blocked

National Objective:

Low/Mod: Benefit to low- and moderate-income persons/families

Activity Status:

Completed

Project Title:

Local Infrastructure Program

Projected End Date:

02/28/2024

Project Draw Block Date by HUD:

08/18/2026 by Steven Edwards

Activity Draw Block Date by HUD:

Total Budget:

Grant Number Total Budget Most Impacted and Distressed Budget

B-17-DM-48-0001 \$ 406,185.00 \$ 406,185.00

B-18-DP-48-0001 \$ 0.00 \$ 0.00

<u>Total:</u> \$ 406,185.00 \$ 406,185.00

Other Funds: \$ 0.00

Total: \$ 406,185.00

Benefit Report Type:

Area Benefit (Survey)

Ancillary Activities

Responsible Organization	Grant Number	Activity Type	Project #	RLF	Activity #	Activity Title	PIA Name	Primary
Liverpool, city of	P-17-TX-48- HIM1	Construction/rec onstruction of streets	0006		INF_HMID_LMI_20- 065-043- C129_Liverpool	Street Improvements		
Woodsboro, City of	P-17-TX-48- HIM1	Construction/rec onstruction of streets	0006		INF_HMID_LMI_20- 065-070- C196_Woodsboro	Street Improvements		
Refugio, Town of	P-17-TX-48- HIM1	Construction/rec onstruction of streets	0006		INF_HMID_LMI_20- 065-057- C169_Refugio_SI	Street Improvements		
East Bernard City Hall	P-17-TX-48- HIM1	Construction/rec onstruction	0006		INF_HMID_LMI_20- 065-022-	Street Improvements		



Responsible Organization	Grant Number	Activity Type	Project #	RLF	Activity #	Activity Title	PIA Name	Primary
East Bernard City Hall	P-17-TX-48- HIM1	of streets	0006		C079_EastBernard	Street Improvements		
Nome	P-17-TX-48- HIM1	Construction/rec onstruction of streets	0006		INF_HMID_LMI_20- 065-027- C092_Nome	Street Improvements		
TAFT, CITY OF	P-17-TX-48- HIM1	Construction/rec onstruction of streets	0006		INF_HMID_LMI_20- 065-097-C269_Taft	Street Improvements		
Aransas, County Of	P-17-TX-48- HIM1	Construction/rec onstruction of streets	0006		INF_HMID_LMI_20- 065-098- C270_AransasCoun ty_SI	Street Improvements		
Hardin, County of	P-17-TX-48- HIM1	Construction/rec onstruction of streets	0006		INF_HMID_LMI_20- 065-145- C857_HardinCounty _SI	Street Improvements		
Patton Village, City of	P-17-TX-48- HIM1	Construction/rec onstruction of streets	0006		INF_HMID_LMI_20- 065-082- C235_PattonVillage	Street Improvements		
City of Galveston	P-17-TX-48- HIM1	Construction/rec onstruction of streets	0006		INF_HMID_LMI_20- 065-001- B947_Galveston	Street Improvements		
Liberty, County of	P-17-TX-48- HIM1	Construction/rec onstruction of streets	0006		INF_HMID_LMI_20- 065-095- C264_LibertyCounty	Street Improvements		
CITY OF BROOKSIDE VILLAGE	P-17-TX-48- HIM1	Construction/rec onstruction of streets	0006		INF_HMID_LMI_20- 065-037- C118 Brookside	Street Improvements		
Santa Fe	P-17-TX-48- HIM1	Construction/rec onstruction of streets	0006		INF_HMID_LMI_20- 065-026- C093_SantaFe_SI	Street Improvements		
Port Lavaca	P-17-TX-48- HIM1	Construction/rec onstruction of streets	0006		INF_HMID_LMI_20- 065-071- C198_PortLavaca_ SI	Street Improvements		
Vidor	P-17-TX-48- HIM1	Construction/rec onstruction of streets	0006		INF_HMID_LMI_20- 065-120- C407 Vidor SI	Street Improvements		
Silsbee	P-17-TX-48- HIM1	Construction/rec onstruction of streets	0006		INF_HMID_LMI_20- 065-102- C275_Silsbee_SI	Street Improvements		
Refugio County	P-17-TX-48- HIM1	Construction/rec onstruction of streets	0006		INF_HMID_LMI_20- 065-110- C306_RefugioCount y_SI	Street Improvements		
San Jacinto County	P-17-TX-48- HIM1	Construction/rec onstruction of streets	0006		INF_HMID_LMI_20- 065-093- C261_SanJacintoC ounty	Street Improvements		
Nueces County	P-17-TX-48- HIM1	Construction/rec onstruction of streets	0006		INF_HMID_LMI_20- 065-091- C254_NuecesCount y_SI	Street Improvements		
Tyler County	P-17-TX-48- HIM1	Construction/rec onstruction of streets	0006		INF_HMID_LMI_20- 065-087- C248_TylerCounty_ SI	Street Improvements		
Newton County	P-17-TX-48- HIM1	Construction/rec onstruction of streets	0006		INF_HMID_LMI_20- 065-101- C274_NewtonCount y	Street Improvements		
Fulton	P-17-TX-48- HIM1	Construction/rec onstruction of streets	0006		INF_HMID_LMI_20- 065-054- C164_Fulton_SI	Street Improvements		
Victoria County	P-17-TX-48- HIM1	Construction/rec onstruction of streets	0006		INF_HMID_LMI_20- 065-094- C262_VictoriaCount y_SI	Street Improvements		
Polk County	P-17-TX-48- HIM1	Construction/rec onstruction	0006		INF_HMID_LMI_20- 065-018-	Street Improvements		



Organization	Number	Activity Type	Project #	RLF	Activity #	Activity Title	PIA Name	Filliary
Polk County	P-17-TX-48- HIM1	of streets	0006		C064_PolkCounty	Street Improvements		
CITY OF WEST ORANGE	P-17-TX-48- HIM1	Construction/rec onstruction of streets	0006		INF_HMID_LMI_20- 065-119- C390_WestOrange_ SI	Street Improvements		
Pinehurst	P-17-TX-48- HIM1	Construction/rec onstruction of streets	0006		INF_HMID_LMI_20- 065-034- C113_Pinehurst_SI	Street Improvements		
Jasper County	P-17-TX-48- HIM1	Construction/rec onstruction of streets	0006		INF_HMID_LMI_20- 065-013- C049_JasperCounty	Street		
Matagorda County	P-17-TX-48- HIM1	Construction/rec onstruction of streets	0006		INF_HMID_LMI_20- 065-123- C430_MatagordaCo unty_SI	Street		
China	P-17-TX-48- HIM1	Construction/rec onstruction of streets	0006		INF_HMID_LMI_20- 065-049- C156 China	Improvements		
Kountze	P-17-TX-48- HIM1	Construction/rec onstruction of streets	0006		INF_HMID_LMI_20- 065-152- C921_Kountze_SI	Street Improvements		
Bayside	P-17-TX-48- HIM1	Construction/rec onstruction of streets	0006		INF_HMID_LMI_20- 065-068- C194_Bayside	Improvements		
Waller County	P-17-TX-48- HIM1	Construction/rec onstruction of streets	0006		INF_HMID_LMI_20- 065-062- C180_WallerCounty	Street		
Groves	P-17-TX-48- HIM1	Construction/rec onstruction of streets	0006		INF_HMID_LMI_20- 065-039- C120_Groves_SI	Improvements		
Texas General Land Office	P-17-TX-48- HIM1	Construction/rec onstruction of streets	0006			Infrastructure Grantee Support for Subrecipient HMID LMI Street Improvement Activities		Y
Projected Beneficia	ries	1			Total	Low	Mod	Low/Mod9

RLF

Activity #

Projected Accomplishments

Responsible

Grant

Activity Type

Total

470

of Linear feet of Public Improvement

2360

Proposed budgets for organizations carrying out Activity:

Responsible Organization

Organization Type

Activity Title

Primary

PIA Name

Proposed Budget

51.06

City of Plum Grove

of Persons

Local Government

190

50

\$ 406,185.00

Location Description:

Construction shall take place in the City of Plum Grove at FM 1010/Plum Grove Street and CR 351. This project constitutes a city-wide benefit to the persons of City of Plum Grove.

Activity Description:

The City of Plum Grove shall repair and reconstruct the driving surface and road base by applying asphalt, chip-seal over a limestone flex base, and replacing all cross-culverts, driveway culverts and intersection culverts,



with incidental repairs to roadside ditches located adjacent to street improvements and complete associated appurtenances. These activities will meet low to moderate income national objective.

Environmental Assessment: COMPLETED

Environmental Reviews: None

Activity Attributes: None

Activity Supporting Documents:

Document HP_LMISD_C378_PlumGrove.pdf



Grantee Activity Number: INF_HMID_LMI_20-065-118-

C388 BrazoriaCounty

Activity Title: Flood and Drainage Facilities

Activity Type:

Rehabilitation/reconstruction of a public improvement

Project Number:

0006

Projected Start Date:

06/05/2020

Project Draw Block by HUD:

Not Blocked

Activity Draw Block by HUD:

Not Blocked

Block Drawdown By Grantee:

Not Blocked

National Objective:

Low/Mod: Benefit to low- and moderate-income persons/families

Activity Status:

Under Way

Project Title:

Local Infrastructure Program

Projected End Date:

02/28/2028

Project Draw Block Date by HUD:

08/18/2026 by Steven Edwards

Activity Draw Block Date by HUD:

Total Budget:

Grant Number Total Budget Most Impacted and Distressed Budget

B-17-DM-48-0001 \$ 10,917,829.00 \$ 10,917,829.00

B-18-DP-48-0001 \$ 0.00 \$ 0.00

<u>Total:</u> **\$ 10,917,829.00 \$ 10,917,829.00**

Other Funds: \$ 0.00

Total: \$ 10,917,829.00

Benefit Report Type:

Area Benefit (Survey)

Ancillary Activities

None

 Projected Beneficiaries
 Total
 Low
 Mod
 Low/Mod%

 # of Persons
 4459
 875
 1909
 62.44

Projected Accomplishments Total

of Targeted Section 3 Labor Hours

of Section 3 Labor Hours



of Total Labor Hours

cubic feet of stormwater storage added

of Elevated Structures

Activity funds eligible for DREF (Ike Only)

of cable feet of public utility

of Linear miles of Public Improvement

of Linear feet of Public Improvement 18100

Proposed budgets for organizations carrying out Activity:

Responsible OrganizationOrganization TypeProposed BudgetBrazoria CountyLocal Government\$ 10,917,829.00

Construction shall take place in Brazoria County at Wild Peach Village Drainage Improvements, Choate and Chigger Roadway and Ditch Improvements, and Hastings Roadway and Ditch Improvements.

Activity Description:

Location Description:

Brazoria County shall increase capacity of the roadside ditch, culvert improvements and complete all associated appurtenances for the Wild Peach Village project, and shall perform culvert improvements, roadside ditch regrading, roadway improvements, widen and improve channels, increase capacity of the roadside ditch, and complete all associated appurtenances for the Hastings Road Area project. These activities will meet low to moderate income national objective.

Environmental Assessment: UNDERWAY

Environmental Reviews: None

Activity Attributes: None

Activity Supporting Documents:

Document BrazoriaCoC388HVInf_CR3 80.pdf

Document HP_LMISD_C388.pdf



Grantee Activity Number: INF_HMID_LMI_20-065-119-

C390_WestOrange_F&D

Activity Title: Flood and Drainage Facilities

Activity Type:

Rehabilitation/reconstruction of a public improvement

Project Number:

0006

Projected Start Date:

06/01/2020

Project Draw Block by HUD:

Not Blocked

Activity Draw Block by HUD:

Not Blocked

Block Drawdown By Grantee:

Not Blocked

National Objective:

Low/Mod: Benefit to low- and moderate-income persons/families

Activity Status:

Under Way

Project Title:

Local Infrastructure Program

Projected End Date:

12/31/2027

Project Draw Block Date by HUD:

08/18/2026 by Steven Edwards

Activity Draw Block Date by HUD:

Total Budget:

Grant Number Total Budget Most Impacted and Distressed Budget

B-17-DM-48-0001 \$ 2,549,149.05 \$ 2,549,149.05

B-18-DP-48-0001 \$ 0.00 \$ 0.00

<u>Total:</u> **\$2,549,149.05 \$2,549,149.05**

Other Funds: \$ 0.00

Total: \$ 2,549,149.05

Benefit Report Type:

Area Benefit (Survey)

Ancillary Activities

None

Projected Beneficiaries

Total Low Mod Low/Mod%
of Persons 3374 2606 77 24

Projected Accomplishments Total

of Elevated Structures

of Linear feet of Public Improvement 59335



Responsible Organization

Organization Type

Proposed Budget

CITY OF WEST ORANGE

Local Government

\$ 2,549,149.05

Location Description:

Construction shall take place in the City of West Orange at Edgar Brown Dr., MacArthur Dr., South Ave., Linda St., Katherine St., Joyce St., Irene St., Henrietta St., Gloria St., Tanglewood Ave. 1-3, Ester St., Donnell St., Carol St., Broad St., Alder St., Stakes St., Sims St., Davis Ave., Holley Ln., Broussard St., Mulberry St., Plum St., Crabtree Ave., Bradford St, Dayton St., Western Ave., Jasper St., Bowie Ave., Milam Ave. and Dowling St.

Activity Description:

The City of West Orange shall deepen, widen, and regrade ditches, remove debris and replace culverts, repair driveways and shall complete all associated appurtenances. These activities will meet low to moderate income national objective.

Environmental Assessment: UNDERWAY

Environmental Reviews: None

Activity Attributes: None

Activity Supporting Documents:

Document HP_SUR_C390_WestOrangeLMI.pdf



Grantee Activity Number: INF_HMID_LMI_20-065-119-

C390 WestOrange PF

Activity Title: Public Facilities

Activity Type:

Rehabilitation/reconstruction of public facilities

Project Number:

0006

Projected Start Date:

06/01/2020

Project Draw Block by HUD:

Not Blocked

Activity Draw Block by HUD:

Not Blocked

Block Drawdown By Grantee:

Not Blocked

National Objective:

Low/Mod: Benefit to low- and moderate-income persons/families

Activity Status:

Under Way

Project Title:

Local Infrastructure Program

Projected End Date:

12/31/2027

Project Draw Block Date by HUD:

08/18/2026 by Steven Edwards

Activity Draw Block Date by HUD:

Total Budget:

Grant Number Total Budget Most Impacted and Distressed Budget

B-17-DM-48-0001 \$ 619,001.91 \$ 619,001.91

B-18-DP-48-0001 \$ 0.00 \$ 0.00

<u>Total:</u> **\$ 619,001.91 \$ 619,001.91**

Other Funds: \$ 0.00

Total: \$ 619,001.91

Benefit Report Type:

Area Benefit (Survey)

Ancillary Activities

Responsible Organization	Grant Number	Activity Type	Project #	RLF	Activity #	Activity Title	PIA Name	Primary
Alvin, City of	P-17-TX-48- HIM1	Rehabilitation/re construction of public facilities	0006		INF_HMID_LMI_20- 065-060- C175_Alvin_PF	Public Facilities		
Hardin, County of	P-17-TX-48- HIM1	Rehabilitation/re construction of public facilities	0006		INF_HMID_LMI_20- 065-145- C857_HardinCounty _PF	Public Facilities		
Robstown, City of	P-17-TX-48- HIM1	Rehabilitation/re construction	0006		INF_HMID_LMI_20- 065-066-	Public Facilities		



Responsible Organization	Grant Number	Activity Type	Project #	RLF	Activity #	Activity Title	PIA Name	Primary
Robstown, City of	P-17-TX-48- HIM1	of public facilities	0006		C192_Robstown	Public Facilities		
CALHOUN COUNTY	P-17-TX-48- HIM1	Rehabilitation/re construction of public facilities	0006		INF_HMID_LMI_20- 065-064- C182_CalhounCoun ty_PF	Public Facilities		
Refugio County	P-17-TX-48- HIM1	Rehabilitation/re construction of public facilities	0006		INF_HMID_LMI_20- 065-110- C306_RefugioCount y_PF	Public Facilities		
Nueces County	P-17-TX-48- HIM1	Rehabilitation/re construction of public facilities	0006		INF_HMID_LMI_20- 065-091- C254_NuecesCount y_PF	Public Facilities		
Orange	P-17-TX-48- HIM1	Rehabilitation/re construction of public facilities	0006		INF_HMID_LMI_20- 065-140- C594_Orange_PF	Public Facilities		
Texas General Land Office	P-17-TX-48- HIM1	Rehabilitation/re construction of public facilities	0006		INF_HMID_LMI_Gr anteeSupport[H5b]_ PF	Infrastructure Grantee Support for Subrecipient HMID LMI Public Facilities Activities		Y

Projected BeneficiariesTotalLowModLow/Mod%# of Persons3374260677.24

Total

1

Projected Accomplishments

of Elevated Structures

of public facilities

Proposed budgets for organizations carrying out Activity:

Responsible Organization Organization Type Proposed Budget

CITY OF WEST ORANGE Local Government \$619,001.91

Location Description:

Construction shall take place in the City of West Orange at Fire Department Equipment Compound - 2700 Austin Ave.

Activity Description:

The City of West Orange shall procure a pumper truck, a rescue boat, air packs and bunker gear and shall complete all associated appurtenances. These activities will meet low to moderate income national objective.

Environmental Assessment: UNDERWAY

Environmental Reviews: None

Activity Attributes: None

Activity Supporting Documents:



Environmental Reviews: None

Document HP_SUR_C390_WestOrangeLMI.pdf



Grantee Activity Number: INF_HMID_LMI_20-065-119-

C390 WestOrange SF

Activity Title: Sewer Facilities

Activity Type:

Construction/reconstruction of water/sewer lines or systems

Project Number:

0006

Projected Start Date:

06/01/2020

Project Draw Block by HUD:

Not Blocked

Activity Draw Block by HUD:

Not Blocked

Block Drawdown By Grantee:

Not Blocked

National Objective:

Low/Mod: Benefit to low- and moderate-income persons/families

Activity Status:

Under Way

Project Title:

Local Infrastructure Program

Projected End Date:

12/31/2027

Project Draw Block Date by HUD:

08/18/2026 by Steven Edwards

Activity Draw Block Date by HUD:

Total Budget:

Grant Number Total Budget Most Impacted and Distressed Budget

B-17-DM-48-0001 \$ 1,396,216.78 \$ 1,396,216.78

B-18-DP-48-0001 \$ 0.00 \$ 0.00

<u>Total:</u> **\$ 1,396,216.78 \$ 1,396,216.78**

Other Funds: \$ 0.00

Total: \$ 1,396,216.78

Benefit Report Type:

Area Benefit (Survey)

Ancillary Activities

None

Projected Beneficiaries

Total Low Mod Low/Mod%
of Persons

3374

2606

77.24

Total

501 Fei Suils 5374 2000 17.

Projected Accomplishments

of public facilities



Responsible Organization

Organization Type

Proposed Budget

CITY OF WEST ORANGE

Local Government

\$ 1,396,216.78

Location Description:

Construction shall take place in the City of West Orange at WWTP.

Activity Description:

The City of West Orange shall reconstruct and elevate the wastewater treatment facility to include site fill, concrete paving, a precast concrete building and motor control center, a generator with automatic transfer switch and shall complete all associated appurtenances. These activities will meet low to moderate income national objective.

Environmental Assessment: UNDERWAY

Environmental Reviews: None

Activity Attributes: None

Activity Supporting Documents:

Document HP_SUR_C390_WestOrangeLMI.pdf



Grantee Activity Number: INF_HMID_LMI_20-065-119-

C390_WestOrange_SI

Activity Title: Street Improvements

Activity Type:

Construction/reconstruction of streets

Project Number:

0006

Projected Start Date:

06/01/2020

Project Draw Block by HUD:

Not Blocked

Activity Draw Block by HUD:

Not Blocked

Block Drawdown By Grantee:

Not Blocked

National Objective:

Low/Mod: Benefit to low- and moderate-income persons/families

Activity Status:

Under Way

Project Title:

Local Infrastructure Program

Projected End Date:

12/31/2027

Project Draw Block Date by HUD:

08/18/2026 by Steven Edwards

Activity Draw Block Date by HUD:

Total Budget:

Grant Number Total Budget Most Impacted and Distressed Budget

B-17-DM-48-0001 \$ 2,775,933.56 \$ 2,775,933.56

B-18-DP-48-0001 \$ 0.00 \$ 0.00

<u>Total:</u> **\$ 2,775,933.56 \$ 2,775,933.56**

Other Funds: \$ 0.00

Total: \$ 2,775,933.56

Benefit Report Type:

Area Benefit (Survey)

Ancillary Activities

Responsible Organization	Grant Number	Activity Type	Project #	RLF	Activity #	Activity Title	PIA Name	Primary
City of Plum Grove	P-17-TX-48- HIM1	Construction/rec onstruction of streets	0006		INF_HMID_LMI_20- 065-117- C378_PlumGrove	Street Improvements		
Liverpool, city of	P-17-TX-48- HIM1	Construction/rec onstruction of streets	0006		INF_HMID_LMI_20- 065-043- C129_Liverpool	Street Improvements		
Woodsboro, City of	P-17-TX-48- HIM1	Construction/rec onstruction of streets	0006		INF_HMID_LMI_20- 065-070- C196_Woodsboro	Street Improvements		
Refugio, Town of	P-17-TX-48-	Construction/r	0006		INF_HMID_LMI_20	Street		



Responsible Organization	Grant Number	Activity Type	Project #	RLF	Activity #	Activity Title	PIA Name	Primary
Refugio, Town of	HIM1	econstruction of streets	0006		-065-057- C169_Refugio_SI	Improvements		
East Bernard City Hall	P-17-TX-48- HIM1	Construction/rec onstruction of streets	0006		INF_HMID_LMI_20- 065-022- C079_EastBernard	Street Improvements		
Nome	P-17-TX-48- HIM1	Construction/rec onstruction of streets	0006		INF_HMID_LMI_20- 065-027- C092_Nome	Street Improvements		
TAFT, CITY OF	P-17-TX-48- HIM1	Construction/rec onstruction of streets	0006		INF_HMID_LMI_20- 065-097-C269_Taft	Street Improvements		
Aransas, County Of	P-17-TX-48- HIM1	Construction/rec onstruction of streets	0006		INF_HMID_LMI_20- 065-098- C270_AransasCoun ty_SI	Street Improvements		
Hardin, County of	P-17-TX-48- HIM1	Construction/rec onstruction of streets	0006		INF_HMID_LMI_20- 065-145- C857_HardinCounty SI	Street Improvements		
Patton Village, City of	P-17-TX-48- HIM1	Construction/rec onstruction of streets	0006		INF_HMID_LMI_20- 065-082- C235_PattonVillage	Street Improvements		
City of Galveston	P-17-TX-48- HIM1	Construction/rec onstruction of streets	0006		INF_HMID_LMI_20- 065-001- B947_Galveston	Street Improvements		
Liberty, County of	P-17-TX-48- HIM1	Construction/rec onstruction of streets	0006		INF_HMID_LMI_20- 065-095- C264_LibertyCounty	Street Improvements		
CITY OF BROOKSIDE VILLAGE	P-17-TX-48- HIM1	Construction/rec onstruction of streets	0006		INF_HMID_LMI_20- 065-037- C118_Brookside	Street Improvements		
Santa Fe	P-17-TX-48- HIM1	Construction/rec onstruction of streets	0006		INF_HMID_LMI_20- 065-026- C093_SantaFe_SI	Street Improvements		
Port Lavaca	P-17-TX-48- HIM1	Construction/rec onstruction of streets	0006		INF_HMID_LMI_20- 065-071- C198_PortLavaca_ SI	Street Improvements		
Vidor	P-17-TX-48- HIM1	Construction/rec onstruction of streets	0006		INF_HMID_LMI_20- 065-120- C407_Vidor_SI	Street Improvements		
Silsbee	P-17-TX-48- HIM1	Construction/rec onstruction of streets	0006		INF_HMID_LMI_20- 065-102- C275_Silsbee_SI	Street Improvements		
Refugio County	P-17-TX-48- HIM1	Construction/rec onstruction of streets	0006		INF_HMID_LMI_20- 065-110- C306_RefugioCount y_SI	Street Improvements		
San Jacinto County	P-17-TX-48- HIM1	Construction/rec onstruction of streets	0006		INF_HMID_LMI_20- 065-093- C261_SanJacintoC ounty	Street Improvements		
Nueces County	P-17-TX-48- HIM1	Construction/rec onstruction of streets	0006		INF_HMID_LMI_20- 065-091- C254_NuecesCount y_SI	Street Improvements		
Tyler County	P-17-TX-48- HIM1	Construction/rec onstruction of streets	0006		INF_HMID_LMI_20- 065-087- C248_TylerCounty_ SI	Street Improvements		
Newton County	P-17-TX-48- HIM1	Construction/rec onstruction of streets	0006		INF_HMID_LMI_20- 065-101- C274_NewtonCount y	Street Improvements		
Fulton	P-17-TX-48- HIM1	Construction/rec onstruction of streets	0006		INF_HMIĎ_LMI_20- 065-054- C164_Fulton_SI	Street Improvements		
Victoria County	P-17-TX-48- HIM1	Construction/rec onstruction	0006		INF_HMID_LMI_20- 065-094-	Street Improvements		



Responsible Organization	Grant Number	Activity Type	Project #	RLF	Activity #	Activity Title	PIA Name	Primary
Victoria County	P-17-TX-48- HIM1	of streets	0006		C262_VictoriaCount y_SI	Street Improvements		
Polk County	P-17-TX-48- HIM1	Construction/rec onstruction of streets	0006		INF_HMID_LMI_20- 065-018- C064_PolkCounty	Street Improvements		
Pinehurst	P-17-TX-48- HIM1	Construction/rec onstruction of streets	0006		INF_HMID_LMI_20- 065-034- C113_Pinehurst_SI	Street Improvements		
Jasper County	P-17-TX-48- HIM1	Construction/rec onstruction of streets	0006		INF_HMID_LMI_20- 065-013- C049_JasperCounty	Street Improvements		
Matagorda County	P-17-TX-48- HIM1	Construction/rec onstruction of streets	0006		INF_HMID_LMI_20- 065-123- C430_MatagordaCo unty_SI	Street Improvements		
China	P-17-TX-48- HIM1	Construction/rec onstruction of streets	0006		INF_HMID_LMI_20- 065-049- C156_China	Street Improvements		
Kountze	P-17-TX-48- HIM1	Construction/rec onstruction of streets	0006		INF_HMID_LMI_20- 065-152- C921_Kountze_SI	Street Improvements		
Bayside	P-17-TX-48- HIM1	Construction/rec onstruction of streets	0006		INF_HMID_LMI_20- 065-068- C194_Bayside	Improvements		
Waller County	P-17-TX-48- HIM1	Construction/rec onstruction of streets	0006		INF_HMID_LMI_20- 065-062- C180_WallerCounty	Street		
Groves	P-17-TX-48- HIM1	Construction/rec onstruction of streets	0006		INF_HMID_LMI_20- 065-039- C120_Groves_SI	Street Improvements		
Texas General Land Office	P-17-TX-48- HIM1	Construction/rec onstruction of streets	0006		INF_HMID_LMI_Gr anteeSupport[H5b]_ SI	Infrastructure Grantee Support for Subrecipient HMID LMI Street Improvement Activities		Y

Projected BeneficiariesTotalLowModLow/Mod%# of Persons3374260677.24

Projected Accomplishments

of Linear feet of Public Improvement

29533

Proposed budgets for organizations carrying out Activity:

Responsible OrganizationOrganization TypeProposed BudgetCITY OF WEST ORANGELocal Government\$ 2,775,933.56

Location Description:

Construction shall take place in the City of West Orange at South Avenue, Western Avenue, Flint St., Dayton St., Travis St., Burnet St., Smith St., Dowling St., Milam St., Newton St., Alamo Circle, Buffalo St., Mustang St., Longhorn Ave., Westmore Ave., Greenbriar St., South Ave at Adams Bayou and Western Ave at Adams Bayou.

Activity Description:

The City of West Orange shall repair and reconstruct driving surfaces by installing new compacted base material, milling, applying asphalt and striping several streets as needed; shall replace metal guard fencing,



riprap slope protection, and install terminal anchors to bridges and shall complete all associated appurtenances. These activities will meet low to moderate income national objective.

Environmental Assessment: UNDERWAY

Environmental Reviews: None

Activity Attributes: None

Activity Supporting Documents:

Document HP_SUR_C390_WestOrangeLMI.pdf



Grantee Activity Number: INF_HMID_LMI_20-065-120-C407_Vidor_F&D

Activity Title: Flood and Drainage Facilities

Activity Type:

Rehabilitation/reconstruction of a public improvement

Project Number:

0006

Projected Start Date:

06/15/2020

Project Draw Block by HUD:

Not Blocked

Activity Draw Block by HUD:

Not Blocked

Block Drawdown By Grantee:

Not Blocked

National Objective:

Low/Mod: Benefit to low- and moderate-income persons/families

Activity Status:

Under Way

Project Title:

Local Infrastructure Program

Projected End Date:

08/31/2026

Project Draw Block Date by HUD:

08/18/2026 by Steven Edwards

Activity Draw Block Date by HUD:

Total Budget:

Grant Number Total Budget Most Impacted and Distressed Budget

B-17-DM-48-0001 \$ 1,478,195.50 \$ 1,478,195.50

B-18-DP-48-0001 \$ 0.00 \$ 0.00

Total: \$ 1,478,195.50 \$ 1,478,195.50

Other Funds: \$ 0.00

Total: \$ 1,478,195.50

Benefit Report Type:

Area Benefit (Census)

Ancillary Activities

None

Projected Beneficiaries Total Low Mod Low/Mod%

of Persons 1200 380 315 57.92

Projected Accomplishments Total

of Elevated Structures

of Linear feet of Public Improvement 735

LMI%: 57.92



Responsible OrganizationOrganization TypeProposed BudgetVidorUnknown\$ 1,478,195.50

Location Description:

Construction shall take place in the City of Vidor at Elgie Street and Tiger Creek Crossing.

None

Activity Description:

Environmental Reviews:

The City of Vidor shall install new storm sewer pipe; replace storm sewer culverts; regrade roadside ditches; install outfall ditches and inlet boxes; provide fill and embankment work, topsoil, and associated pavement repair; and shall complete all associated appurtenances. These activities will meet low to moderate income national objective.

Environmental Assessment: UNDERWAY

Activity Attributes: None

Activity Supporting Documents: None



Grantee Activity Number: INF_HMID_LMI_20-065-120-C407_Vidor_SI

Activity Title: Street Improvements

Activity Type:

Construction/reconstruction of streets

Project Number:

0006

Projected Start Date:

06/15/2020

Project Draw Block by HUD:

Not Blocked

Activity Draw Block by HUD:

Not Blocked

Block Drawdown By Grantee:

Not Blocked

National Objective:

Low/Mod: Benefit to low- and moderate-income persons/families

Activity Status:

Under Way

Project Title:

Local Infrastructure Program

Projected End Date:

08/31/2026

Project Draw Block Date by HUD:

08/18/2026 by Steven Edwards

Activity Draw Block Date by HUD:

Total Budget:

Grant Number Total Budget Most Impacted and Distressed Budget

B-17-DM-48-0001 \$ 3,419,878.50 \$ 3,419,878.50

B-18-DP-48-0001 \$ 0.00 \$ 0.00

<u>Total:</u> **\$ 3,419,878.50 \$ 3,419,878.50**

Other Funds: \$ 0.00

Total: \$ 3,419,878.50

Benefit Report Type:

Area Benefit (Census)

Ancillary Activities

Responsible Organization	Grant Number	Activity Type	Project #	RLF	Activity #	Activity Title	PIA Name	Primary
City of Plum Grove	P-17-TX-48- HIM1	Construction/rec onstruction of streets	0006		INF_HMID_LMI_20- 065-117- C378_PlumGrove	Street Improvements		
Liverpool, city of	P-17-TX-48- HIM1	Construction/rec onstruction of streets	0006		INF_HMID_LMI_20- 065-043- C129_Liverpool	Street Improvements		
Woodsboro, City of	P-17-TX-48- HIM1	Construction/rec onstruction of streets	0006		INF_HMID_LMI_20- 065-070- C196_Woodsboro	Street Improvements		
Refugio, Town of	P-17-TX-48- HIM1	Construction/rec onstruction	0006		INF_HMID_LMI_20- 065-057-	Street Improvements		



Responsible Organization	Grant Number	Activity Type	Project #	RLF	Activity #	Activity Title	PIA Name	Primary
Refugio, Town of	P-17-TX-48- HIM1	of streets	0006		C169_Refugio_SI	Street Improvements		
East Bernard City Hall	P-17-TX-48- HIM1	Construction/rec onstruction of streets	0006		INF_HMID_LMI_20- 065-022- C079_EastBernard	Street Improvements		
Nome	P-17-TX-48- HIM1	Construction/rec onstruction of streets	0006		INF_HMID_LMI_20- 065-027- C092_Nome	Street Improvements		
TAFT, CITY OF	P-17-TX-48- HIM1	Construction/rec onstruction of streets	0006		NF_HMID_LMI_20- 065-097-C269_Taft	Street Improvements		
Aransas, County Of	P-17-TX-48- HIM1	Construction/rec onstruction of streets	0006		INF_HMID_LMI_20- 065-098- C270_AransasCoun ty_SI	Street Improvements		
Hardin, County of	P-17-TX-48- HIM1	Construction/rec onstruction of streets	0006		INF_HMID_LMI_20- 065-145- C857_HardinCounty _SI	Street Improvements		
Patton Village, City of	P-17-TX-48- HIM1	Construction/rec onstruction of streets	0006		INF_HMID_LMI_20- 065-082- C235_PattonVillage	Street Improvements		
City of Galveston	P-17-TX-48- HIM1	Construction/rec onstruction of streets	0006		INF_HMID_LMI_20- 065-001- B947_Galveston	Street Improvements		
Liberty, County of	P-17-TX-48- HIM1	Construction/rec onstruction of streets	0006		INF_HMID_LMI_20- 065-095- C264_LibertyCounty	Street Improvements		
CITY OF BROOKSIDE VILLAGE	P-17-TX-48- HIM1	Construction/rec onstruction of streets	0006		INF_HMID_LMI_20- 065-037- C118 Brookside	Street Improvements		
Santa Fe	P-17-TX-48- HIM1	Construction/rec onstruction of streets	0006		INF_HMID_LMI_20- 065-026- C093_SantaFe_SI	Street Improvements		
Port Lavaca	P-17-TX-48- HIM1	Construction/rec onstruction of streets	0006		INF_HMID_LMI_20- 065-071- C198_PortLavaca_ SI	Street Improvements		
Silsbee	P-17-TX-48- HIM1	Construction/rec onstruction of streets	0006		INF_HMID_LMI_20- 065-102- C275_Silsbee_SI	Street Improvements		
Refugio County	P-17-TX-48- HIM1	Construction/rec onstruction of streets	0006		INF_HMID_LMI_20- 065-110- C306_RefugioCount y_SI	Street Improvements		
San Jacinto County	P-17-TX-48- HIM1	Construction/rec onstruction of streets	0006		INF_HMID_LMI_20- 065-093- C261_SanJacintoC ounty	Street Improvements		
Nueces County	P-17-TX-48- HIM1	Construction/rec onstruction of streets	0006		INF_HMID_LMI_20- 065-091- C254_NuecesCount y_SI	Street Improvements		
Tyler County	P-17-TX-48- HIM1	Construction/rec onstruction of streets	0006		INF_HMID_LMI_20- 065-087- C248_TylerCounty_ SI	Street Improvements		
Newton County	P-17-TX-48- HIM1	Construction/rec onstruction of streets	0006		INF_HMID_LMI_20- 065-101- C274_NewtonCount V	Street Improvements		
Fulton	P-17-TX-48- HIM1	Construction/rec onstruction of streets	0006		INF_HMID_LMI_20- 065-054- C164_Fulton_SI	Street Improvements		
Victoria County	P-17-TX-48- HIM1	Construction/rec onstruction of streets	0006		INF_HMID_LMI_20- 065-094- C262_VictoriaCount y_SI	Street Improvements		



Responsible Organization	Grant Number	Activity Type	Project #	RLF	Activity #	Activity Title	PIA Name	Primary
Polk County	P-17-TX-48- HIM1	Construction/rec onstruction of streets	0006		INF_HMID_LMI_20- 065-018- C064_PolkCounty	Street Improvements		
CITY OF WEST ORANGE	P-17-TX-48- HIM1	Construction/rec onstruction of streets	0006		INF_HMID_LMI_20- 065-119- C390_WestOrange_ SI	Street Improvements		
Pinehurst	P-17-TX-48- HIM1	Construction/rec onstruction of streets	0006		INF_HMID_LMI_20- 065-034- C113_Pinehurst_SI	Street Improvements		
Jasper County	P-17-TX-48- HIM1	Construction/rec onstruction of streets	0006		INF_HMID_LMI_20- 065-013- C049_JasperCounty	Street Improvements		
Matagorda County	P-17-TX-48- HIM1	Construction/rec onstruction of streets	0006		INF_HMID_LMI_20- 065-123- C430_MatagordaCo unty SI	Street Improvements		
China	P-17-TX-48- HIM1	Construction/rec onstruction of streets	0006		INF_HMID_LMI_20- 065-049- C156 China	Street Improvements		
Kountze	P-17-TX-48- HIM1	Construction/rec onstruction of streets	0006		INF_HMID_LMI_20- 065-152- C921_Kountze_SI	Street Improvements		
Bayside	P-17-TX-48- HIM1	Construction/rec onstruction of streets	0006		INF_HMID_LMI_20- 065-068- C194_Bayside	Street Improvements		
Waller County	P-17-TX-48- HIM1	Construction/rec onstruction of streets	0006		INF_HMID_LMI_20- 065-062- C180_WallerCounty	Street Improvements		
Groves	P-17-TX-48- HIM1	Construction/rec onstruction of streets	0006		INF_HMID_LMI_20- 065-039- C120_Groves_SI	Street Improvements		
Texas General Land Office	P-17-TX-48- HIM1	Construction/rec onstruction of streets	0006		INE HMID I MI Gr	Infrastructure Grantee Support for Subrecipient HMID LMI Street Improvement Activities		Y

Projected BeneficiariesTotalLowModLow/Mod%# of Persons3980126091054.52

Total

Projected Accomplishments

of Targeted Section 3 Labor Hours

of Section 3 Labor Hours

of Total Labor Hours

Activity funds eligible for DREF (Ike Only)

of Linear miles of Public Improvement

of Linear feet of Public Improvement 3260

LMI%: 54.52

Proposed budgets for organizations carrying out Activity:

Responsible OrganizationOrganization TypeProposed BudgetVidorUnknown\$ 3,419,878.50



Location Description:

Construction shall take place in the City of Vidor at North Archie Street and Alamo Street Bridge.

Activity Description:

The City of Vidor shall conduct roadway improvements by reconstructing the driving surface, subgrade, road base milling, applying asphalt, reconstructing manholes, and striping of several streets and shall complete all associated appurtenances. Subrecipient shall also replace and install concrete bridges with slope paving and rip rap and shall complete all associated appurtenances. These activities will meet low to moderate income national objective.

Environmental Assessment:	UNDERWAY		
Environmental Reviews:	None		
Activity Attributes:	lone		
Activity Supporting Documents:		None	



Grantee Activity Number: INF_HMID_LMI_20-065-121-

C408_JeffersonCounty_F&D

Activity Title: Flood and Drainage Facilities

Activity Type:

Rehabilitation/reconstruction of a public improvement

Project Number:

0006

Projected Start Date:

05/28/2020

Project Draw Block by HUD:

Not Blocked

Activity Draw Block by HUD:

Not Blocked

Block Drawdown By Grantee:

Not Blocked

National Objective:

Low/Mod: Benefit to low- and moderate-income persons/families

Activity Status:

Under Way

Project Title:

Local Infrastructure Program

Projected End Date:

06/30/2026

Project Draw Block Date by HUD:

08/18/2026 by Steven Edwards

Activity Draw Block Date by HUD:

Total Budget:

Grant Number Total Budget Most Impacted and Distressed Budget

B-17-DM-48-0001 \$ 4,492,944.60 \$ 4,492,944.60

B-18-DP-48-0001 \$ 0.00 \$ 0.00

<u>Total:</u> **\$4,492,944.60 \$4,492,944.60**

Other Funds: \$ 0.00

Total: \$ 4,492,944.60

Benefit Report Type:

Area Benefit (Survey)

Ancillary Activities

None

Projected BeneficiariesTotalLowModLow/Mod%# of Persons188685036764.53

Projected Accomplishments Total

of Elevated Structures

of Linear feet of Public Improvement 2750



Responsible Organization

Organization Type

Proposed Budget

Jefferson County Unknown

\$ 4,492,944.60

Location Description:

Construction shall take placein Jefferson County at Crane Bayou. Service area includes persons of Census Tracts and Block Groups 002100-3 and 002200-3.

Activity Description:

Jefferson County shall increase the capacity of existing ditches and crossings; reconstruct and elevate a bridge; replace culverts; reconstruct existing ditches; add concrete lining; provide fill; complete embankment work; install transfer switches, tanks, two generators, SCADA, and electrical components; construct generator housing; and complete associated appurtenances. These activities will meet the urgent need national objective.

Environmental Assessment: UNDERWAY

Environmental Reviews: None

Activity Attributes: None

Activity Supporting Documents:

Document HP_SURLMISD_C408_JeffersonCountyLMI_FD.pdf



Grantee Activity Number: INF_HMID_LMI_20-065-123-

C430 MatagordaCounty SI

Activity Title: Street Improvements

Activity Type:

Construction/reconstruction of streets

Project Number:

0006

Projected Start Date:

06/10/2020

Project Draw Block by HUD:

Not Blocked

Activity Draw Block by HUD:

Not Blocked

Block Drawdown By Grantee:

Not Blocked

National Objective:

Low/Mod: Benefit to low- and moderate-income persons/families

Activity Status:

Under Way

Project Title:

Local Infrastructure Program

Projected End Date:

02/28/2027

Project Draw Block Date by HUD:

08/18/2026 by Steven Edwards

Activity Draw Block Date by HUD:

Total Budget:

Grant Number Total Budget Most Impacted and Distressed Budget

B-17-DM-48-0001 \$ 849,578.35 \$ 849,578.35

B-18-DP-48-0001 \$ 0.00 \$ 0.00

<u>Total:</u> **\$849,578.35 \$849,578.35**

Other Funds: \$ 0.00

Total: \$ 849,578.35

Benefit Report Type:

Area Benefit (Census)

Ancillary Activities

Responsible Organization	Grant Number	Activity Type	Project #	RLF	Activity #	Activity Title	PIA Name	Primary
City of Plum Grove	P-17-TX-48- HIM1	Construction/rec onstruction of streets	0006		INF_HMID_LMI_20- 065-117- C378_PlumGrove	Street Improvements		
Liverpool, city of	P-17-TX-48- HIM1	Construction/rec onstruction of streets	0006		INF_HMID_LMI_20- 065-043- C129_Liverpool	Street Improvements		
Woodsboro, City of	P-17-TX-48- HIM1	Construction/rec onstruction of streets	0006		INF_HMID_LMI_20- 065-070- C196_Woodsboro	Street Improvements		
Refugio, Town of	P-17-TX-48-	Construction/r	0006		INF_HMID_LMI_20	Street		



Responsible Organization	Grant Number	Activity Type	Project #	RLF	Activity #	Activity Title	PIA Name	Primary
Refugio, Town of	HIM1	econstruction of streets	0006		-065-057- C169_Refugio_SI	Improvements		
East Bernard City Hall	P-17-TX-48- HIM1	Construction/rec onstruction of streets	0006		INF_HMID_LMI_20- 065-022- C079_EastBernard	Street Improvements		
Nome	P-17-TX-48- HIM1	Construction/rec onstruction of streets	0006		INF_HMID_LMI_20- 065-027- C092_Nome	Street Improvements		
TAFT, CITY OF	P-17-TX-48- HIM1	Construction/rec onstruction of streets	0006		INF_HMID_LMI_20- 065-097-C269_Taft	Street Improvements		
Aransas, County Of	P-17-TX-48- HIM1	Construction/rec onstruction of streets	0006		INF_HMID_LMI_20- 065-098- C270_AransasCoun ty_SI	Street Improvements		
Hardin, County of	P-17-TX-48- HIM1	Construction/rec onstruction of streets	0006		INF_HMID_LMI_20- 065-145- C857_HardinCounty _SI	Street Improvements		
Patton Village, City of	P-17-TX-48- HIM1	Construction/rec onstruction of streets	0006		INF_HMID_LMI_20- 065-082- C235_PattonVillage	Street Improvements		
City of Galveston	P-17-TX-48- HIM1	Construction/rec onstruction of streets	0006		INF_HMID_LMI_20- 065-001- B947_Galveston	Street Improvements		
Liberty, County of	P-17-TX-48- HIM1	Construction/rec onstruction of streets	0006		INF_HMID_LMI_20- 065-095- C264_LibertyCounty	Street Improvements		
CITY OF BROOKSIDE VILLAGE	P-17-TX-48- HIM1	Construction/rec onstruction of streets	0006		INF_HMID_LMI_20- 065-037- C118_Brookside	Street Improvements		
Santa Fe	P-17-TX-48- HIM1	Construction/rec onstruction of streets	0006		INF_HMID_LMI_20- 065-026- C093_SantaFe_SI	Street Improvements		
Port Lavaca	P-17-TX-48- HIM1	Construction/rec onstruction of streets	0006		INF_HMID_LMI_20- 065-071- C198_PortLavaca_ SI	Street Improvements		
Vidor	P-17-TX-48- HIM1	Construction/rec onstruction of streets	0006		INF_HMID_LMI_20- 065-120- C407_Vidor_SI	Street Improvements		
Silsbee	P-17-TX-48- HIM1	Construction/rec onstruction of streets	0006		INF_HMID_LMI_20- 065-102- C275_Silsbee_SI	Street Improvements		
Refugio County	P-17-TX-48- HIM1	Construction/rec onstruction of streets	0006		INF_HMID_LMI_20- 065-110- C306_RefugioCount y_SI	Street Improvements		
San Jacinto County	P-17-TX-48- HIM1	Construction/rec onstruction of streets	0006		INF_HMID_LMI_20- 065-093- C261_SanJacintoC ounty	Street Improvements		
Nueces County	P-17-TX-48- HIM1	Construction/rec onstruction of streets	0006		INF_HMID_LMI_20- 065-091- C254_NuecesCount y SI	Street Improvements		
Tyler County	P-17-TX-48- HIM1	Construction/rec onstruction of streets	0006		y_SI INF_HMID_LMI_20- 065-087- C248_TylerCounty_ SI	Street Improvements		
Newton County	P-17-TX-48- HIM1	Construction/rec onstruction of streets	0006		INF_HMID_LMI_20- 065-101- C274_NewtonCount y	Street Improvements		
Fulton	P-17-TX-48- HIM1	Construction/rec onstruction of streets	0006		INF_HMID_LMI_20- 065-054- C164_Fulton_SI	Street Improvements		
Victoria County	P-17-TX-48- HIM1	Construction/rec onstruction	0006		INF_HMID_LMI_20- 065-094-	Street Improvements		



Responsible Organization	Grant Number	Activity Type	Project #	RLF	Activity #	Activity Title	PIA Name	Primary
Victoria County	P-17-TX-48- HIM1	of streets	0006		C262_VictoriaCount y_SI	Street Improvements		
Polk County	P-17-TX-48- HIM1	Construction/rec onstruction of streets	0006		y_SI INF_HMID_LMI_20- 065-018- C064_PolkCounty	Street Improvements		
CITY OF WEST ORANGE	P-17-TX-48- HIM1	Construction/rec onstruction of streets	0006		INF_HMID_LMI_20- 065-119- C390_WestOrange_ SI	Street Improvements		
Pinehurst	P-17-TX-48- HIM1	Construction/rec onstruction of streets	0006		INF_HMID_LMI_20- 065-034- C113_Pinehurst_SI	Street Improvements		
Jasper County	P-17-TX-48- HIM1	Construction/rec onstruction of streets	0006		INF_HMID_LMI_20- 065-013- C049_JasperCounty	Street Improvements		
China	P-17-TX-48- HIM1	Construction/rec onstruction of streets	0006		INF_HMID_LMI_20- 065-049- C156_China	Street Improvements		
Kountze	P-17-TX-48- HIM1	Construction/rec onstruction of streets	0006		INF_HMID_LMI_20- 065-152- C921_Kountze_SI	Street Improvements		
Bayside	P-17-TX-48- HIM1	Construction/rec onstruction of streets	0006		INF_HMID_LMI_20- 065-068- C194_Bayside	Street Improvements		
Waller County	P-17-TX-48- HIM1	Construction/rec onstruction of streets	0006		INF_HMID_LMI_20- 065-062- C180_WallerCounty	Street Improvements		
Groves	P-17-TX-48- HIM1	Construction/rec onstruction of streets	0006		INF_HMID_LMI_20- 065-039- C120_Groves_SI	Street Improvements		
Texas General Land Office	P-17-TX-48- HIM1	Construction/rec onstruction of streets	0006		INE HMID I MI Gr	Infrastructure Grantee Support for Subrecipient HMID LMI Street Improvement Activities		Y

Projected BeneficiariesTotalLowModLow/Mod%# of Persons1005252.00

Projected Accomplishments

of Targeted Section 3 Labor Hours

of Section 3 Labor Hours

of Total Labor Hours

Activity funds eligible for DREF (Ike Only)

of Linear miles of Public Improvement

of Linear feet of Public Improvement 9050

LMI%: 32.32

Proposed budgets for organizations carrying out Activity:

Responsible Organization

Organization Type

Total

Proposed Budget

Matagorda County Unknown \$849,578.35

Location Description:



Construction shall take place Matagorda County in the City of Sargent at Marlin Drive.

Activity Description:

Matagorda County shall reclaim and stabilize existing roadway with concrete, limestone base, roadway prime coat, and 2-course seal coat and shall complete all associated appurtenances. These activities will meet low to moderate income national objective.

Environmental Assessment: UNDERWAY

Environmental Reviews: None

Activity Attributes: None

Activity Supporting Documents: None



Grantee Activity Number: INF_HMID_LMI_20-065-127-C438_Danbury

Activity Title: Sewer Facilities

Activity Type:

Construction/reconstruction of water/sewer lines or systems

Project Number:

0006

Projected Start Date:

07/23/2020

Project Draw Block by HUD:

Not Blocked

Activity Draw Block by HUD:

Not Blocked

Block Drawdown By Grantee:

Not Blocked

National Objective:

Low/Mod: Benefit to low- and moderate-income persons/families

Activity Status:

Under Way

Project Title:

Local Infrastructure Program

Projected End Date:

05/31/2024

Project Draw Block Date by HUD:

08/18/2026 by Steven Edwards

Activity Draw Block Date by HUD:

Total Budget:

Grant Number Total Budget Most Impacted and Distressed Budget

B-17-DM-48-0001 \$ 154,952.25 \$ 154,952.25

B-18-DP-48-0001 \$ 0.00 \$ 0.00

<u>Total:</u> **\$ 154,952.25 \$ 154,952.25**

Other Funds: \$ 0.00

Total: \$ 154,952.25

Benefit Report Type:

Area Benefit (Census)

Ancillary Activities

None

Projected Beneficiaries Total Low Mod Low/Mod%

of Persons 84 54 64.29

Projected Accomplishments Total

of Targeted Section 3 Labor Hours

of Section 3 Labor Hours

of Total Labor Hours



Activity funds eligible for DREF (Ike Only)

of Linear miles of Public Improvement

of Linear feet of Public Improvement

of public facilities

LMI%: 50.5

Proposed budgets for organizations carrying out Activity:

Responsible Organization

Organization Type

Proposed Budget

DANBURY, CITY OF

Local Government

1415

\$ 154,952.25

Location Description:

Construction shall take place in the City of Danbury at Alley between Avenue J and Avenue K, Alley between Avenue K and Avenue L, and Novak Road and Alley between Ave C and Ave D.

Activity Description:

The City of Danbury shall rehabilitate sanitary sewer line, replace manholes and shall complete all associated appurtenances. These activities will meet low to moderate income national objective.

Environmental Assessment: UNDERWAY

Environmental Reviews: None

Activity Attributes: None

Activity Supporting Documents: None



Grantee Activity Number: INF_HMID_LMI_20-065-135-C481_MontBelvieu

Activity Title: Sewer Facilities

Activity Type:

Construction/reconstruction of water/sewer lines or systems

Project Number:

0006

Projected Start Date:

06/15/2020

Project Draw Block by HUD:

Not Blocked

Activity Draw Block by HUD:

Not Blocked

Block Drawdown By Grantee:

Not Blocked

National Objective:

Low/Mod: Benefit to low- and moderate-income persons/families

Activity Status:

Completed

Project Title:

Local Infrastructure Program

Projected End Date:

08/31/2023

Project Draw Block Date by HUD:

08/18/2026 by Steven Edwards

Activity Draw Block Date by HUD:

Total Budget:

Grant Number Total Budget Most Impacted and Distressed Budget

B-17-DM-48-0001 \$ 534,732.00 \$ 534,732.00

B-18-DP-48-0001 \$ 0.00 \$ 0.00

<u>Total:</u> **\$ 534,732.00 \$ 534,732.00**

Other Funds: \$ 0.00

Total: \$ 534,732.00

Benefit Report Type:

Area Benefit (Survey)

Ancillary Activities

None

Projected Beneficiaries Total Low Mod Low/Mod%

of Persons 678 561 82.74

Projected Accomplishments

of Linear feet of Public Improvement

5664



Responsible Organization

Organization Type

Proposed Budget

MONT BELVIEU, CITY OF

Local Government

\$ 534,732.00

Location Description:

Construction shall take place in the City of Mont Belvieu at Hwy 147 - North Main St. to Langston Dr.

Activity Description:

The City of Mont Belvieu shall construct a gravity sewer line and shall complete all associated appurtenances. These activities will meet low to moderate income national objective.

Environmental Assessment: COMPLETED

Environmental Reviews: None

Activity Attributes: None

Activity Supporting Documents:

Document HP_SUR_C481_MontBelvieu.pdf



Grantee Activity Number: INF_HMID_LMI_20-065-136-

C491 MontgomeryCounty F&D

Activity Title: Flood and Drainage

Activity Type:

Rehabilitation/reconstruction of a public improvement

Project Number:

0006

Projected Start Date:

07/14/2020

Project Draw Block by HUD:

Not Blocked

Activity Draw Block by HUD:

Not Blocked

Block Drawdown By Grantee:

Not Blocked

National Objective:

Low/Mod: Benefit to low- and moderate-income persons/families

Activity Status:

Under Way

Project Title:

Local Infrastructure Program

Projected End Date:

05/31/2026

Project Draw Block Date by HUD:

08/18/2026 by Steven Edwards

Activity Draw Block Date by HUD:

08/18/2026 by Steven Edwards

Total Budget:

Grant Number Total Budget Most Impacted and Distressed Budget

B-17-DM-48-0001 \$ 7,712,515.91 \$ 7,712,515.91

B-18-DP-48-0001 \$ 0.00 \$ 0.00

<u>Total:</u> **\$7,712,515.91 \$7,712,515.91**

Other Funds: \$ 0.00

Total: \$ 7,712,515.91

Benefit Report Type:

Area Benefit (Census)

Ancillary Activities

None

Projected Beneficiaries

Total Low Mod Low/Mod%
of Persons 1620 1035 63.89

Projected Accomplishments Total

of Elevated Structures

of Linear feet of Public Improvement 27037



LMI%:	56.31
-------	-------

Responsible Organization Organization Type Proposed Budget

Montgomery County Local Government \$7,712,515.91

Location Description:

Construction shall take place in Montgomery County at Porter Lane (Both Sides of the Street), Jerry Lane (Both Sides of the Street), Bobby Lane (Both Sides of the Street), Deuster Lane (Both Sides of the Street), Alexander Lane (Both Sides of the Street), and Louise Lane.

Activity Description:

Montgomery County shall install new storm sewer pipe; replace storm sewer culverts; regrade roadside ditches; install outfall ditches and inlet boxes; provide fill and embankment work, topsoil, and associated pavement repair; perform roadway reconstruction; and complete all associated

appurtenances. These activities will meet low to moderate income national objective.

Environmental Reviews:	None

Activity Attributes:	None
----------------------	------

Activity Supporting Documents:	None



Grantee Activity Number: INF_HMID_LMI_20-065-140-C594_Orange_F&D

Activity Title: Flood and Drainage

Activity Type:

Rehabilitation/reconstruction of a public improvement

Project Number:

0006

Projected Start Date:

09/13/2020

Project Draw Block by HUD:

Not Blocked

Activity Draw Block by HUD:

Not Blocked

Block Drawdown By Grantee:

Not Blocked

National Objective:

Low/Mod: Benefit to low- and moderate-income persons/families

Activity Status:

Under Way

Project Title:

Local Infrastructure Program

Projected End Date:

05/31/2026

Project Draw Block Date by HUD:

08/18/2026 by Steven Edwards

Activity Draw Block Date by HUD:

08/18/2026 by Steven Edwards

Total Budget:

Grant Number Total Budget Most Impacted and Distressed Budget

B-17-DM-48-0001 \$ 5,929,847.40 \$ 5,929,847.40

B-18-DP-48-0001 \$ 0.00 \$ 0.00

Total: \$5,929,847.40 \$5,929,847.40

Other Funds: \$ 0.00

Total: \$ 5,929,847.40

Benefit Report Type:

Area Benefit (Census)

Ancillary Activities

None

Projected Beneficiaries Total Low Mod Low/Mod%

of Persons 6445 3650 56.63

Projected Accomplishments Total

of Elevated Structures

of Linear feet of Public Improvement 6588

LMI%: 56.63



Responsible OrganizationOrganization TypeProposed BudgetOrangeUnknown\$ 5,929,847.40

Location Description:

Construction shall take place in the City of Orange at Coopers Gully Channel Phase 2 and Coopers Gully Channel Phase 2.B.

Activity Description:

The City of Orangeshall widen existing ditches and add concrete lining, repair bridge rip-rap and slope protection (bridge headwalls), and complete all associated appurtenances. These activities will meet low to moderate income national objective.

Environmental Assessment: UNDERWAY

Environmental Reviews: None

Activity Attributes: None

Activity Supporting Documents: None



Grantee Activity Number: INF_HMID_LMI_20-065-140-C594_Orange_PF

Activity Title: Public Facilities

Activity Type:

Rehabilitation/reconstruction of public facilities

Project Number:

0006

Projected Start Date:

09/13/2020

Project Draw Block by HUD:

Not Blocked

Activity Draw Block by HUD:

Not Blocked

Block Drawdown By Grantee:

Not Blocked

National Objective:

Low/Mod: Benefit to low- and moderate-income persons/families

Activity Status:

Under Way

Project Title:

Local Infrastructure Program

Projected End Date:

05/31/2026

Project Draw Block Date by HUD:

08/18/2026 by Steven Edwards

Activity Draw Block Date by HUD:

08/18/2026 by Steven Edwards

Total Budget:

Grant Number Total Budget Most Impacted and Distressed Budget

B-17-DM-48-0001 \$ 809,000.00 \$ 809,000.00

B-18-DP-48-0001 \$ 0.00 \$ 0.00

<u>Total:</u> \$809,000.00 \$809,000.00

Other Funds: \$ 0.00

Total: \$ 809,000.00

Benefit Report Type:

Area Benefit (Census)

Ancillary Activities

Responsible Organization	Grant Number	Activity Type	Project #	RLF	Activity #	Activity Title	PIA Name	Primary
Alvin, City of	P-17-TX-48- HIM1	Rehabilitation/re construction of public facilities	0006		INF_HMID_LMI_20- 065-060- C175_Alvin_PF	Public Facilities		
Hardin, County of	P-17-TX-48- HIM1	Rehabilitation/re construction of public facilities	0006		INF_HMID_LMI_20- 065-145- C857_HardinCounty _PF	Public Facilities		
Robstown, City of	P-17-TX-48- HIM1	Rehabilitation/re construction of public	0006		INF_HMID_LMI_20- 065-066- C192_Robstown	Public Facilities		



Responsible Organization	Grant Number	Activity Type	Project #	RLF	Activity #	Activity Title	PIA Name	Primary
Robstown, City of	P-17-TX-48- HIM1	facilities	0006		INF_HMID_LMI_20- 065-066- C192_Robstown	Public Facilities		
CALHOUN COUNTY	P-17-TX-48- HIM1	Rehabilitation/re construction of public facilities	0006		INF_HMID_LMI_20- 065-064- C182_CalhounCoun ty_PF	Public Facilities		
Refugio County	P-17-TX-48- HIM1	Rehabilitation/re construction of public facilities	0006		INF_HMID_LMI_20- 065-110- C306_RefugioCount y_PF	Public Facilities		
Nueces County	P-17-TX-48- HIM1	Rehabilitation/re construction of public facilities	0006		INF_HMID_LMI_20- 065-091- C254_NuecesCount y_PF	Public Facilities		
CITY OF WEST ORANGE	P-17-TX-48- HIM1	Rehabilitation/re construction of public facilities	0006		INF_HMID_LMI_20- 065-119- C390_WestOrange_ PF	Public Facilities		
Texas General Land Office	P-17-TX-48- HIM1	Rehabilitation/re construction of public facilities	0006		INF_HMID_LMI_Gr anteeSupport[H5b]_ PF	Infrastructure Grantee Support for Subrecipient HMID LMI Public Facilities Activities		Y

Projected BeneficiariesTotalLowModLow/Mod%# of Persons10575629059.48

Total

3

Projected Accomplishments

of Elevated Structures

of public facilities

LMI%: 56.4

Proposed budgets for organizations carrying out Activity:

Responsible Organization Organization Type Proposed Budget

Orange Unknown \$809,000.00

Location Description:

Equipment will be housed in the City of Orange at HC Pumper - 501 7th Street and HC SAR Vehicle - 1705 MacArthur Drive.

Activity Description:

The City of Orange shall purchase a custom high clearance fire pumper truck, and 2 high ground clearance vehicles. These activities will meet low to moderate income national objective.

Environmental Assessment: UNDERWAY

Environmental Reviews: None

Activity Attributes: None



Environmental Reviews:	None		
Activity Supporting Documents:		None	



Grantee Activity Number: INF_HMID_LMI_20-065-142-

C782 PortArthur F&D

Activity Title: Flood and Drainage

Activity Type:

Rehabilitation/reconstruction of a public improvement

Project Number:

0006

Projected Start Date:

02/24/2021

Project Draw Block by HUD:

Not Blocked

Activity Draw Block by HUD:

Not Blocked

Block Drawdown By Grantee:

Not Blocked

National Objective:

Low/Mod: Benefit to low- and moderate-income persons/families

Activity Status:

Under Way

Project Title:

Local Infrastructure Program

Projected End Date:

12/31/2027

Project Draw Block Date by HUD:

08/18/2026 by Steven Edwards

Activity Draw Block Date by HUD:

08/18/2026 by Steven Edwards

Total Budget:

Grant Number Total Budget Most Impacted and Distressed Budget

B-17-DM-48-0001 \$ 11,294,842.12 \$ 11,294,842.12

B-18-DP-48-0001 \$ 0.00 \$ 0.00

<u>Total:</u> **\$11,294,842.12 \$11,294,842.12**

Other Funds: \$ 0.00

Total: \$ 11,294,842.12

Benefit Report Type:

Area Benefit (Survey)

Ancillary Activities

None

 Projected Beneficiaries
 Total
 Low
 Mod
 Low/Mod%

 # of Persons
 54160
 19610
 11040
 56.59

Projected AccomplishmentsTotal# of Targeted Section 3 Labor Hours1

of Section 3 Labor Hours



of Total Labor Hours 1

of Elevated Structures

of Linear feet of Public Improvement 46864

Proposed budgets for organizations carrying out Activity:

Responsible Organization Organization Type Proposed Budget

Port Arthur Unknown \$ 11,294,842.12

Location Description:

Construction shall take place in the City of Port Arthur at El Vista, Port Acres Community, and Stonegate Golf Course.

Activity Description:

The City of Port Arthur shall install new storm sewer pipe; replace storm sewer culverts; regrade roadside ditches; install outfall ditches and inlet boxes; provide fill and embankment work, topsoil, and associated pavement repair; and shall complete all associated appurtenances. Subrecipient will also re-shape and create new retention basins. These activities will meet low to moderate income national objective.

Environmental Assessment: UNDERWAY

Environmental Reviews: None

Activity Attributes

Subject to Section 3 Requirements: Yes

Activity Supporting Documents:

Document HP_LMISD_C782.pdf



Grantee Activity Number: INF_HMID_LMI_20-065-144-

C843 Beaumont WF

Activity Title: Water Facilities

Activity Type:

Construction/reconstruction of water/sewer lines or systems

Project Number:

0006

Projected Start Date:

03/10/2021

Project Draw Block by HUD:

Not Blocked

Activity Draw Block by HUD:

Not Blocked

Block Drawdown By Grantee:

Not Blocked

National Objective:

Low/Mod: Benefit to low- and moderate-income persons/families

Activity Status:

Under Way

Project Title:

Local Infrastructure Program

Projected End Date:

05/31/2026

Project Draw Block Date by HUD:

08/18/2026 by Steven Edwards

Activity Draw Block Date by HUD:

Total Budget:

Grant Number Total Budget Most Impacted and Distressed Budget

B-17-DM-48-0001 \$ 9,861,717.39 \$ 9,861,717.39

B-18-DP-48-0001 \$ 0.00 \$ 0.00

<u>Total:</u> **\$ 9,861,717.39 \$ 9,861,717.39**

Other Funds: \$ 0.00

Total: \$ 9,861,717.39

Benefit Report Type:

Area Benefit (Survey)

Ancillary Activities

None

Projected BeneficiariesTotalLowModLow/Mod%# of Persons1329057882559.31

Projected AccomplishmentsTotal# of Targeted Section 3 Labor Hours1

of Section 3 Labor Hours



of Total Labor Hours 1

of Linear feet of Public Improvement

Proposed budgets for organizations carrying out Activity:

Responsible Organization Organization Type Proposed Budget

17340

Beaumont Local Government \$ 9,861,717.39

Location Description:

Construction shall take place in the City of Beaumont at Pine Street Water Treatment Plant - 1550 Pine Street, Beaumont, Texas 77703.

Activity Description:

The City of Beaumont shall install a 42-in steel pipe waterline, a 36-in steel pipe waterline, manholes, dish head plug, pavement replacement and site work associated with construction and complete associated appurtenances. These activities will meet low to moderate income national objective.

Environmental Assessment: UNDERWAY

Environmental Reviews: None

Activity Attributes

Subject to Section 3 Requirements: Yes

Activity Supporting Documents:

Document HP_SUR_C843_Beaumont.pdf



Grantee Activity Number: INF_HMID_LMI_20-065-145-

C857_HardinCounty_F&D

Activity Title: Flood and Drainage

Activity Type:

Rehabilitation/reconstruction of a public improvement

Project Number:

0006

Projected Start Date:

02/26/2021

Project Draw Block by HUD:

Not Blocked

Activity Draw Block by HUD:

Not Blocked

Block Drawdown By Grantee:

Not Blocked

National Objective:

Low/Mod: Benefit to low- and moderate-income persons/families

Activity Status:

Under Way

Project Title:

Local Infrastructure Program

Projected End Date:

06/30/2027

Project Draw Block Date by HUD:

08/18/2026 by Steven Edwards

Activity Draw Block Date by HUD:

Total Budget:

Grant Number Total Budget Most Impacted and Distressed Budget

B-17-DM-48-0001 \$ 829,532.45 \$ 829,532.45

B-18-DP-48-0001 \$ 0.00 \$ 0.00

<u>Total:</u> **\$829,532.45 \$829,532.45**

Other Funds: \$ 0.00

Total: \$ 829,532.45

Benefit Report Type:

Area Benefit (Census)

Ancillary Activities

None

Projected BeneficiariesTotalLowModLow/Mod%# of Persons113519539051.54

Projected Accomplishments
of Targeted Section 3 Labor Hours

1

of Section 3 Labor Hours



of Total Labor Hours 1

of Elevated Structures

of Linear feet of Public Improvement 30447

LMI%: 51.54

Proposed budgets for organizations carrying out Activity:

Responsible Organization

Organization Type

Proposed Budget

Hardin, County of Local Government \$829,532.45

Location Description:

Construction shall take place in Hardin County at Murphy Dr., Birch Dr., 1st St., 2nd St., Weaver St., Big Thicket Dr., Flowers Dr., Bishop Loop, Spruce Rd., Collins Rd., Chessher St., Crow Rd., Sycamore Rd., Moore Rd., Pecan Grove Rd., Eastham St., Buchanan Dr., Bronx Rd., Sycamore Rd., Chessher St., Crow Rd., Collins Rd., Flowers Dr., Jackson Loop, Doucette Rd., Williams Rd., Rose Rd., Brown Rd., Old Sour Lake Rd. South, Old Sour Lake Rd. North,

Activity Description:

Hardin County shall install drainage culverts, reshape and excavate roadside ditches, complete road/driveway surface and subsurface repairs for culvert trenches, and complete all associated appurtenances. These activities will meet low to moderate income national objective.

Environmental Assessment: UNDERWAY

Environmental Reviews: None

Activity Attributes

Subject to Section 3 Requirements: Yes



Grantee Activity Number: INF_HMID_LMI_20-065-145-

C857_HardinCounty_PF

Activity Title: Public Facilities

Activity Type:

Rehabilitation/reconstruction of public facilities

Project Number:

0006

Projected Start Date:

02/26/2021

Project Draw Block by HUD:

Not Blocked

Activity Draw Block by HUD:

Not Blocked

Block Drawdown By Grantee:

Not Blocked

National Objective:

Low/Mod: Benefit to low- and moderate-income persons/families

Activity Status:

Under Way

Project Title:

Local Infrastructure Program

Projected End Date:

02/28/2026

Project Draw Block Date by HUD:

08/18/2026 by Steven Edwards

Activity Draw Block Date by HUD:

08/18/2026 by Steven Edwards

Total Budget:

Grant Number Total Budget Most Impacted and Distressed Budget

B-17-DM-48-0001 \$ 413,202.75 \$ 413,202.75

B-18-DP-48-0001 \$ 0.00 \$ 0.00

<u>Total:</u> **\$413,202.75 \$413,202.75**

Other Funds: \$ 0.00

Total: \$ 413,202.75

Benefit Report Type:

Area Benefit (Census)

Responsible Organization	Grant Number	Activity Type	Project #	RLF	Activity #	Activity Title	PIA Name	Primary
Alvin, City of	P-17-TX-48- HIM1	Rehabilitation/re construction of public facilities	0006		INF_HMID_LMI_20- 065-060- C175_Alvin_PF	Public Facilities		
Robstown, City of	P-17-TX-48- HIM1	Rehabilitation/re construction of public facilities	0006		INF_HMID_LMI_20- 065-066- C192_Robstown	Public Facilities		
CALHOUN COUNTY	P-17-TX-48- HIM1	Rehabilitation/re construction	0006		INF_HMID_LMI_20- 065-064-	Public Facilities		_



Responsible Organization	Grant Number	Activity Type	Project #	RLF	Activity #	Activity Title	PIA Name	Primary
CALHOUN COUNTY	P-17-TX-48- HIM1	of public facilities	0006		C182_CalhounCoun ty_PF	Public Facilities		
Refugio County	P-17-TX-48- HIM1	Rehabilitation/re construction of public facilities	0006		INF_HMID_LMI_20- 065-110- C306_RefugioCount y_PF	Public Facilities		
Nueces County	P-17-TX-48- HIM1	Rehabilitation/re construction of public facilities	0006		INF_HMID_LMI_20- 065-091- C254_NuecesCount y_PF	Public Facilities		
Orange	P-17-TX-48- HIM1	Rehabilitation/re construction of public facilities	0006		INF_HMID_LMI_20- 065-140- C594_Orange_PF	Public Facilities		
CITY OF WEST ORANGE	P-17-TX-48- HIM1	Rehabilitation/re construction of public facilities	0006		INF_HMID_LMI_20- 065-119- C390_WestOrange_ PF	Public Facilities		
Texas General Land Office	P-17-TX-48- HIM1	Rehabilitation/re construction of public facilities	0006		INF_HMID_LMI_Gr anteeSupport[H5b]_ PF	Infrastructure Grantee Support for Subrecipient HMID LMI Public Facilities Activities		Y
Projected Beneficiar	ies			I	Total	Low	Mod	Low/Mod%

# of Persons	2370	1225	51.69
Projected Accomplishments	Total		
# of Targeted Section 3 Labor Hours	1		
# of Section 3 Labor Hours	1		
# of Total Labor Hours	1		
# of Elevated Structures			
# of public facilities	3		
LMI%:			31.69

Responsible OrganizationOrganization TypeProposed BudgetHardin, County ofLocal Government\$ 413,202.75

Location Description:

Improvements shall take place in Hardin County at Saratoga Fire Department , Kountze Fire Department and Fire Protection Radio Tower and Equipment in Silsbee.

Activity Description:

Hardin County shall purchase a high clearance fire truck and truck mounted radios. And shall construct a free-standing radio tower and install equipmentand shall complete all associated appurtenances. These activities will meet low to moderate income national objective.



Environmental Assessment: UNDERWAY

Environmental Reviews: None

Activity Attributes
Subject to Section 3 Requirements: Yes

None



Grantee Activity Number: INF_HMID_LMI_20-065-145-

C857_HardinCounty_SI

Activity Title: Street Improvements

Activity Type:

Construction/reconstruction of streets

Project Number:

0006

Projected Start Date:

02/26/2021

Project Draw Block by HUD:

Not Blocked

Activity Draw Block by HUD:

Not Blocked

Block Drawdown By Grantee:

Not Blocked

National Objective:

Low/Mod: Benefit to low- and moderate-income persons/families

Activity Status:

Under Way

Project Title:

Local Infrastructure Program

Projected End Date:

06/30/2027

Project Draw Block Date by HUD:

08/18/2026 by Steven Edwards

Activity Draw Block Date by HUD:

08/18/2026 by Steven Edwards

Total Budget:

Grant Number Total Budget Most Impacted and Distressed Budget

B-17-DM-48-0001 \$ 6,473,241.40 \$ 6,473,241.40

B-18-DP-48-0001 \$ 0.00 \$ 0.00

<u>Total:</u> \$ 6,473,241.40 \$ 6,473,241.40

Other Funds: \$ 0.00

Total: \$ 6,473,241.40

Benefit Report Type:

Area Benefit (Census)

Responsible Organization	Grant Number	Activity Type	Project #	RLF	Activity #	Activity Title	PIA Name	Primary
City of Plum Grove	P-17-TX-48- HIM1	Construction/rec onstruction of streets	0006		INF_HMID_LMI_20- 065-117- C378_PlumGrove	Street Improvements		
Liverpool, city of	P-17-TX-48- HIM1	Construction/rec onstruction of streets	0006		INF_HMID_LMI_20- 065-043- C129_Liverpool	Street Improvements		
Woodsboro, City of	P-17-TX-48- HIM1	Construction/rec onstruction of streets	0006		INF_HMID_LMI_20- 065-070- C196_Woodsboro	Street Improvements		
Refugio, Town of	P-17-TX-48-	Construction/r	0006		INF_HMID_LMI_20	Street		



Responsible Organization	Grant Number	Activity Type	Project #	RLF	Activity #	Activity Title	PIA Name	Primary
Refugio, Town of	HIM1	econstruction of streets	0006		-065-057- C169_Refugio_SI	Improvements		
East Bernard City Hall	P-17-TX-48- HIM1	Construction/rec onstruction of streets	0006		INF_HMID_LMI_20- 065-022- C079_EastBernard	Street Improvements		
Nome	P-17-TX-48- HIM1	Construction/rec onstruction of streets	0006		INF_HMID_LMI_20- 065-027- C092_Nome	Street Improvements		
TAFT, CITY OF	P-17-TX-48- HIM1	Construction/rec onstruction of streets	0006		INF_HMID_LMI_20- 065-097-C269_Taft	Street Improvements		
Aransas, County Of	P-17-TX-48- HIM1	Construction/rec onstruction of streets	0006		INF_HMID_LMI_20- 065-098- C270_AransasCoun ty_SI	Street Improvements		
Patton Village, City of	P-17-TX-48- HIM1	Construction/rec onstruction of streets	0006		INF_HMID_LMI_20- 065-082- C235_PattonVillage	Street Improvements		
City of Galveston	P-17-TX-48- HIM1	Construction/rec onstruction of streets	0006		INF_HMID_LMI_20- 065-001- B947_Galveston	Street Improvements		
Liberty, County of	P-17-TX-48- HIM1	Construction/rec onstruction of streets	0006		INF_HMID_LMI_20- 065-095- C264_LibertyCounty	Street Improvements		
CITY OF BROOKSIDE VILLAGE	P-17-TX-48- HIM1	Construction/rec onstruction of streets	0006		INF_HMID_LMI_20- 065-037- C118_Brookside	Street Improvements		
Santa Fe	P-17-TX-48- HIM1	Construction/rec onstruction of streets	0006		INF_HMID_LMI_20- 065-026- C093_SantaFe_SI	Street Improvements		
Port Lavaca	P-17-TX-48- HIM1	Construction/rec onstruction of streets	0006		INF_HMID_LMI_20- 065-071- C198_PortLavaca_ SI	Street Improvements		
Vidor	P-17-TX-48- HIM1	Construction/rec onstruction of streets	0006		INF_HMID_LMI_20- 065-120- C407_Vidor_SI	Street Improvements		
Silsbee	P-17-TX-48- HIM1	Construction/rec onstruction of streets	0006		INF_HMID_LMI_20- 065-102- C275_Silsbee_SI	Street Improvements		
Refugio County	P-17-TX-48- HIM1	Construction/rec onstruction of streets	0006		INF_HMID_LMI_20- 065-110- C306_RefugioCount y_SI	Street Improvements		
San Jacinto County	P-17-TX-48- HIM1	Construction/rec onstruction of streets	0006		INF_HMID_LMI_20- 065-093- C261_SanJacintoC ounty	Street Improvements		
Nueces County	P-17-TX-48- HIM1	Construction/rec onstruction of streets	0006		INF_HMID_LMI_20- 065-091- C254_NuecesCount y_SI	Street Improvements		
Tyler County	P-17-TX-48- HIM1	Construction/rec onstruction of streets	0006		INF_HMID_LMI_20- 065-087- C248_TylerCounty_ SI	Street Improvements		
Newton County	P-17-TX-48- HIM1	Construction/rec onstruction of streets	0006		INF_HMID_LMI_20- 065-101- C274_NewtonCount v	Street Improvements		
Fulton	P-17-TX-48- HIM1	Construction/rec onstruction of streets	0006		INF_HMIĎ_LMI_20- 065-054- C164_Fulton_SI	Street Improvements		
Victoria County	P-17-TX-48- HIM1	Construction/rec onstruction of streets	0006		INF_HMID_LMI_20- 065-094- C262_VictoriaCount y_SI	Street Improvements		
Polk County	P-17-TX-48- HIM1	Construction/rec onstruction	0006		INF_HMID_LMI_20- 065-018-	Street Improvements		



Responsible Organization	Grant Number	Activity Type	Project #	RLF	Activity #	Activity Title	PIA Name	Primary
Polk County	P-17-TX-48- HIM1	of streets	0006		C064_PolkCounty	Street Improvements		
CITY OF WEST ORANGE	P-17-TX-48- HIM1	Construction/rec onstruction of streets	0006		INF_HMID_LMI_20- 065-119- C390_WestOrange_ SI	Street Improvements		
Pinehurst	P-17-TX-48- HIM1	Construction/rec onstruction of streets	0006		INF_HMID_LMI_20- 065-034- C113_Pinehurst_SI	Street Improvements		
Jasper County	P-17-TX-48- HIM1	Construction/rec onstruction of streets	0006		INF_HMID_LMI_20- 065-013- C049_JasperCounty	Street Improvements		
Matagorda County	P-17-TX-48- HIM1	Construction/rec onstruction of streets	0006		INF_HMID_LMI_20- 065-123- C430_MatagordaCo unty SI	Street Improvements		
China	P-17-TX-48- HIM1	Construction/rec onstruction of streets	0006		INF_HMID_LMI_20- 065-049- C156 China	Street Improvements		
Kountze	P-17-TX-48- HIM1	Construction/rec onstruction of streets	0006		INF_HMID_LMI_20- 065-152- C921_Kountze_SI	Street Improvements		
Bayside	P-17-TX-48- HIM1	Construction/rec onstruction of streets	0006		INF_HMID_LMI_20- 065-068- C194_Bayside	Street Improvements		
Waller County	P-17-TX-48- HIM1	Construction/rec onstruction of streets	0006		INF_HMID_LMI_20- 065-062- C180_WallerCounty	Street Improvements		
Groves	P-17-TX-48- HIM1	Construction/rec onstruction of streets	0006		INF_HMID_LMI_20- 065-039- C120_Groves_SI	Street Improvements		
Texas General Land Office	P-17-TX-48- HIM1	Construction/rec onstruction of streets	0006		INF_HMID_LMI_Gr anteeSupport[H5b]_ SI	Infrastructure Grantee Support for Subrecipient HMID LMI Street Improvement Activities		Y

Projected Beneficiaries	Total	Low	Mod	Low/Mod%
# of Persons	1780	440	580	57.30
Projected Accomplishments	т	otal		
# of Targeted Section 3 Labor Hours	1			
# of Section 3 Labor Hours	1			
# of Total Labor Hours	1			
# of Linear feet of Public Improvement	4	6713		
LMI%:				57.3
				07.0

Responsible OrganizationOrganization TypeProposed BudgetHardin, County ofLocal Government\$ 6,473,241.40

Location Description:

Construction shall take place in Hardin County at Jackson Loop, Doucette Rd., Pine Ln., Williams Dr., Rose Rd., Brown Rd., Old Sour Lake Rd. (North), Old Sour Lake Rd. (South), and Gore Store Road.



Hardin County shall complete roadway surface and subsurface repairs, remove/replace drainage culverts, and complete all associated appurtenances. These activities will meet low to moderate income national objective.

Environmental Assessment: UNDERWAY

Environmental Reviews: None

Activity Attributes

Subject to Section 3 Requirements: Yes



Grantee Activity Number: INF_HMID_LMI_20-065-146-

C865_RoseCity_F&D

Activity Title: Flood and Drainage

Activity Type:

Rehabilitation/reconstruction of a public improvement

Project Number:

0006

Projected Start Date:

02/01/2021

Project Draw Block by HUD:

Not Blocked

Activity Draw Block by HUD:

Not Blocked

Block Drawdown By Grantee:

Not Blocked

National Objective:

Low/Mod: Benefit to low- and moderate-income persons/families

Activity Status:

Under Way

Project Title:

Local Infrastructure Program

Projected End Date:

02/28/2027

Project Draw Block Date by HUD:

08/18/2026 by Steven Edwards

Activity Draw Block Date by HUD:

Total Budget:

Grant Number Total Budget Most Impacted and Distressed Budget

B-17-DM-48-0001 \$ 2,000,895.00 \$ 2,000,895.00

B-18-DP-48-0001 \$ 0.00 \$ 0.00

<u>Total:</u> **\$2,000,895.00 \$2,000,895.00**

Other Funds: \$ 0.00

Total: \$ 2,000,895.00

Benefit Report Type:

Area Benefit (Survey)

Ancillary Activities

None

Projected Beneficiaries

Total Low Mod Low/Mod%
of Persons

397

313

78.84

Projected AccomplishmentsTotal# of Targeted Section 3 Labor Hours1# of Section 3 Labor Hours1



of Total Labor Hours 1

of Elevated Structures

of Linear feet of Public Improvement 5745

Proposed budgets for organizations carrying out Activity:

Responsible Organization Organization Type Proposed Budget

Rose City Unknown \$ 2,000,895.00

Location Description:

Construction shall take place in the City of Rose City at Existing channel between Rose City Dr. and Peacock St., Existing channel parallel to Camellia St., Existing Channel between Rose City Dr. and Cardinal Dr. and Existing Channel between Rose City Dr and Cardinal Dr.

Activity Description:

The City of Rose City shall improve existing drainage facilities by clearing, grubbing and excavating the drainage channel, installing concrete lining and road crossings and complete associated appurtenances. These activities will meet low to moderate income national objective.

Environmental Assessment: UNDERWAY

Environmental Reviews: None

Activity Attributes

Subject to Section 3 Requirements: Yes

Activity Supporting Documents:

Document HP_SUR_C865_RoseCity.pdf



Grantee Activity Number: INF_HMID_LMI_20-065-152-C921_Kountze_SF

Activity Title: Sewer Facilities

Activity Type:

Construction/reconstruction of water/sewer lines or systems

Project Number:

0006

Projected Start Date:

03/31/2021

Project Draw Block by HUD:

Not Blocked

Activity Draw Block by HUD:

Not Blocked

Block Drawdown By Grantee:

Not Blocked

National Objective:

Low/Mod: Benefit to low- and moderate-income persons/families

Activity Status:

Under Way

Project Title:

Local Infrastructure Program

Projected End Date:

02/28/2025

Project Draw Block Date by HUD:

08/18/2026 by Steven Edwards

Activity Draw Block Date by HUD:

Total Budget:

Grant Number Total Budget Most Impacted and Distressed Budget

B-17-DM-48-0001 \$ 984,539.55 \$ 984,539.55

B-18-DP-48-0001 \$ 0.00 \$ 0.00

<u>Total:</u> **\$ 984,539.55 \$ 984,539.55**

Other Funds: \$ 0.00

Total: \$ 984,539.55

Benefit Report Type:

Area Benefit (Survey)

Ancillary Activities

None

 Projected Beneficiaries
 Total
 Low
 Mod
 Low/Mod%

 # of Persons
 585
 165
 146
 53.16

Projected Accomplishments

of Targeted Section 3 Labor Hours

1

of Section 3 Labor Hours
of Total Labor Hours



Activity funds eligible for DREF (Ike Only)

of Linear miles of Public Improvement

of Linear feet of Public Improvement 5440

of public facilities 1

Proposed budgets for organizations carrying out Activity:

Responsible Organization Organization Proposed Budget

Kountze Unknown \$984,539.55

Location Description:

Construction shall take place in the City of Kountze at City Wastewater Treatment Plant and Sewer Collection System Improvements thought out the city. Service area includes persons of Census Tracts and Block Group 030400 BG-2.

Activity Description:

The City of Kountze shall rehabilitate sewer lines; demolish the existing lift station and construct a new lift station to include submersible sewage pumps, piping, a wet well extension top, a steel access platform with stairs and railings, electrical systems, and chain link fence and gate complete associated appurtenances. These activities will meet low to moderate income national objective.

Environmental Assessment: UNDERWAY

Environmental Reviews: None

Activity Attributes

Subject to Section 3 Requirements: Yes

Activity Supporting Documents:

Document HP_SURLMISD_C921_KountzeLMI_SF.pdf



Grantee Activity Number: INF_HMID_LMI_20-065-152-C921_Kountze_SI

Activity Title: Street Improvements

Activity Type:

Construction/reconstruction of streets

Project Number:

0006

Projected Start Date:

03/31/2021

Project Draw Block by HUD:

Not Blocked

Activity Draw Block by HUD:

Not Blocked

Block Drawdown By Grantee:

Not Blocked

National Objective:

Low/Mod: Benefit to low- and moderate-income persons/families

Activity Status:

Under Way

Project Title:

Local Infrastructure Program

Projected End Date:

02/28/2025

Project Draw Block Date by HUD:

08/18/2026 by Steven Edwards

Activity Draw Block Date by HUD:

Total Budget:

Grant Number Total Budget Most Impacted and Distressed Budget

B-17-DM-48-0001 \$ 746,449.73 \$ 746,449.73

B-18-DP-48-0001 \$ 0.00 \$ 0.00

Total: **\$746,449.73 \$746,449.73**

Other Funds: \$ 0.00

Total: \$ 746,449.73

Benefit Report Type:

Area Benefit (Survey)

Responsible Organization	Grant Number	Activity Type	Project #	RLF	Activity #	Activity Title	PIA Name	Primary
City of Plum Grove	P-17-TX-48- HIM1	Construction/rec onstruction of streets	0006		INF_HMID_LMI_20- 065-117- C378_PlumGrove	Street Improvements		
Liverpool, city of	P-17-TX-48- HIM1	Construction/rec onstruction of streets	0006		INF_HMID_LMI_20- 065-043- C129_Liverpool	Street Improvements		
Woodsboro, City of	P-17-TX-48- HIM1	Construction/rec onstruction of streets	0006		INF_HMID_LMI_20- 065-070- C196_Woodsboro	Street Improvements		
Refugio, Town of	P-17-TX-48- HIM1	Construction/rec onstruction	0006		INF_HMID_LMI_20- 065-057-	Street Improvements		



Responsible Organization	Grant Number	Activity Type	Project #	RLF	Activity #	Activity Title	PIA Name	Primary
Refugio, Town of	P-17-TX-48- HIM1	of streets	0006		C169_Refugio_SI	Street Improvements		
East Bernard City Hall	P-17-TX-48- HIM1	Construction/rec onstruction of streets	0006		INF_HMID_LMI_20- 065-022- C079_EastBernard	Street Improvements		
Nome	P-17-TX-48- HIM1	Construction/rec onstruction of streets	0006		INF_HMID_LMI_20- 065-027- C092_Nome	Street Improvements		
TAFT, CITY OF	P-17-TX-48- HIM1	Construction/rec onstruction of streets	0006		INF_HMID_LMI_20- 065-097-C269_Taft	Street Improvements		
Aransas, County Of	P-17-TX-48- HIM1	Construction/rec onstruction of streets	0006		INF_HMID_LMI_20- 065-098- C270_AransasCoun ty_SI	Street Improvements		
Hardin, County of	P-17-TX-48- HIM1	Construction/rec onstruction of streets	0006		INF_HMID_LMI_20- 065-145- C857_HardinCounty _SI	Street Improvements		
Patton Village, City of	P-17-TX-48- HIM1	Construction/rec onstruction of streets	0006		INF_HMID_LMI_20- 065-082- C235_PattonVillage	Street Improvements		
City of Galveston	P-17-TX-48- HIM1	Construction/rec onstruction of streets	0006		INF_HMID_LMI_20- 065-001- B947_Galveston	Street Improvements		
Liberty, County of	P-17-TX-48- HIM1	Construction/rec onstruction of streets	0006		INF_HMID_LMI_20- 065-095- C264_LibertyCounty	Street Improvements		
CITY OF BROOKSIDE VILLAGE	P-17-TX-48- HIM1	Construction/rec onstruction of streets	0006		INF_HMID_LMI_20- 065-037- C118_Brookside	Street Improvements		
Santa Fe	P-17-TX-48- HIM1	Construction/rec onstruction of streets	0006		INF_HMID_LMI_20- 065-026- C093_SantaFe_SI	Street Improvements		
Port Lavaca	P-17-TX-48- HIM1	Construction/rec onstruction of streets	0006		INF_HMID_LMI_20- 065-071- C198_PortLavaca_ SI	Street Improvements		
Vidor	P-17-TX-48- HIM1	Construction/rec onstruction of streets	0006		INF_HMID_LMI_20- 065-120- C407_Vidor_SI	Street Improvements		
Silsbee	P-17-TX-48- HIM1	Construction/rec onstruction of streets	0006		INF_HMID_LMI_20- 065-102- C275_Silsbee_SI	Street Improvements		
Refugio County	P-17-TX-48- HIM1	Construction/rec onstruction of streets	0006		INF_HMID_LMI_20- 065-110- C306_RefugioCount y_SI	Street Improvements		
San Jacinto County	P-17-TX-48- HIM1	Construction/rec onstruction of streets	0006		INF_HMID_LMI_20- 065-093- C261_SanJacintoC ounty	Street Improvements		
Nueces County	P-17-TX-48- HIM1	Construction/rec onstruction of streets	0006		INF_HMID_LMI_20- 065-091- C254_NuecesCount y SI	Street Improvements		
Tyler County	P-17-TX-48- HIM1	Construction/rec onstruction of streets	0006		y_SI INF_HMID_LMI_20- 065-087- C248_TylerCounty_ SI	Street Improvements		
Newton County	P-17-TX-48- HIM1	Construction/rec onstruction of streets	0006		INF_HMID_LMI_20- 065-101- C274_NewtonCount y	Street Improvements		
Fulton	P-17-TX-48- HIM1	Construction/rec onstruction of streets	0006		INF_HMID_LMI_20- 065-054- C164_Fulton_SI	Street Improvements		
Victoria County	P-17-TX-48- HIM1	Construction/rec onstruction	0006		INF_HMID_LMI_20- 065-094-	Street Improvements		



Responsible Organization	Grant Number	Activity Type	Project #	RLF	Activity #	Activity Title	PIA Name	Primary
Victoria County	P-17-TX-48- HIM1	of streets	0006		C262_VictoriaCount	Street Improvements		
Polk County	P-17-TX-48- HIM1	Construction/rec onstruction of streets	0006		INF_HMID_LMI_20- 065-018- C064_PolkCounty	Street Improvements		
CITY OF WEST ORANGE	P-17-TX-48- HIM1	Construction/rec onstruction of streets	0006		INF_HMID_LMI_20- 065-119- C390_WestOrange_ SI	Street Improvements		
Pinehurst	P-17-TX-48- HIM1	Construction/rec onstruction of streets	0006		INF_HMID_LMI_20- 065-034- C113_Pinehurst_SI	Street Improvements		
Jasper County	P-17-TX-48- HIM1	Construction/rec onstruction of streets	0006		INF_HMID_LMI_20- 065-013- C049_JasperCounty	Street Improvements		
Matagorda County	P-17-TX-48- HIM1	Construction/rec onstruction of streets	0006		INF_HMID_LMI_20- 065-123- C430_MatagordaCo unty SI	Street Improvements		
China	P-17-TX-48- HIM1	Construction/rec onstruction of streets	0006		INF_HMID_LMI_20- 065-049- C156 China	Street Improvements		
Bayside	P-17-TX-48- HIM1	Construction/rec onstruction of streets	0006		INF_HMID_LMI_20- 065-068- C194_Bayside	Street Improvements		
Waller County	P-17-TX-48- HIM1	Construction/rec onstruction of streets	0006		INF_HMID_LMI_20- 065-062- C180_WallerCounty	Street Improvements		
Groves	P-17-TX-48- HIM1	Construction/rec onstruction of streets	0006		INF_HMID_LMI_20- 065-039- C120_Groves_SI	Street Improvements		
Texas General Land Office	P-17-TX-48- HIM1	Construction/rec onstruction of streets	0006		INF_HMID_LMI_Gr anteeSupport[H5b]_ SI	Infrastructure Grantee Support for Subrecipient HMID LMI Street Improvement Activities		Y

Projected BeneficiariesTotalLowModLow/Mod%# of Persons281657.14

Projected Accomplishments

of Targeted Section 3 Labor Hours

of Section 3 Labor Hours

1

of Total Labor Hours

1

Activity funds eligible for DREF (Ike Only)

of Linear miles of Public Improvement

of Linear feet of Public Improvement

2250

Proposed budgets for organizations carrying out Activity:

Responsible OrganizationOrganization TypeProposed BudgetKountzeUnknown\$ 746,449.73



Location Description:

Construction shall take place in the City of Kountze at Walter Lane.

Activity Description:

The City of Kountze shall repair and reconstruction a street with sediment control fence, lime-fly ash treatment, two-inch HMAC, reinforced concrete pipe, box culvert and headwalls, and complete all associated appurtenances. These activities will meet low to moderate income national objective.

Environmental Assessment: UNDERWAY

Environmental Reviews: None

Activity Attributes

Subject to Section 3 Requirements: Yes

Activity Supporting Documents:

Document HP_SUR_C921_KountzeLMI_SI.pdf



Grantee Activity Number: INF_HMID_LMI_GranteeSupport[H5b]_ACQ

Activity Title: Infrastructure Grantee Support for

Subrecipient HMID LMI Acquisition - General

Activities

Activity Type:

Acquisition - general

Project Number:

0006

Projected Start Date:

08/25/2018

Project Draw Block by HUD:

Not Blocked

Activity Draw Block by HUD:

Not Blocked

Block Drawdown By Grantee:

Not Blocked

National Objective:

Low/Mod: Benefit to low- and moderate-income persons/families

Activity Status:

Under Way

Project Title:

Local Infrastructure Program

Projected End Date:

08/25/2026

Project Draw Block Date by HUD:

08/18/2026 by Steven Edwards

Activity Draw Block Date by HUD:

Total Budget:

Grant Number Total Budget Most Impacted and Distressed Budget

B-17-DM-48-0001 \$ 136,265.44 \$ 136,265.44

B-18-DP-48-0001 \$ 0.00 \$ 0.00

<u>Total:</u> **\$ 136,265.44 \$ 136,265.44**

Other Funds: \$ 0.00

Total: \$ 136,265.44

Benefit Report Type:

NA

Responsible Organization	Grant Number	Activity Type	Project #	RLF	Activity #	Activity Title	PIA Name	Primary
Montgomery County	P-17-TX-48- HIM1	Acquisition - general	9999		INF_HMID_LMB_20 -065-136- C491_Montgomery County_ACQ- 05162024145542	Buyout Program		
Fort Bend County	P-17-TX-48- HIM1	Acquisition - general	0006		INF_HMID_LMI_20- 065-092- C257_FortBendCo	Acquisition General		



Responsible Organization	Grant Number	Activity Type	Project #	RLF	Activity #	Activity Title	PIA Name	Primary
Fort Bend County	P-17-TX-48- HIM1	Acquisition - general	0006		unty_ACQ	Acquisition General		

Responsible Organization Organization Type Proposed Budget

Texas General Land Office State Agency \$136,265.44

Location Description:

Activity Description:

Infrastructure Grantee Support for Subrecipient HMID Low/Moderate Income Acquisition - general activities - see "Associated Activities" for full list of activities, beneficiaries, and accomplishments.

Environmental Assessment: EXEMPT

Environmental Reviews: None

Activity Attributes: None



Grantee Activity Number: INF HMID LMI GranteeSupport[H5b] F&D

Activity Title: Infrastructure Grantee Support for

Subrecipient HMID LMI Reconstruction of a

Public Improvement

Activity Type:

Rehabilitation/reconstruction of a public improvement

Project Number:

0006

Projected Start Date:

08/25/2018

Project Draw Block by HUD:

Not Blocked

Activity Draw Block by HUD:

Not Blocked

Block Drawdown By Grantee:

Not Blocked

National Objective:

Low/Mod: Benefit to low- and moderate-income persons/families

Activity Status:

Under Way

Project Title:

Local Infrastructure Program

Projected End Date:

08/25/2026

Project Draw Block Date by HUD:

08/18/2026 by Steven Edwards

Activity Draw Block Date by HUD:

Total Budget:

Grant Number Total Budget Most Impacted and Distressed Budget

B-17-DM-48-0001 \$ 3,633,072.06 \$ 3,633,072.06

B-18-DP-48-0001 \$ 0.00 \$ 0.00

Total: \$ 3,633,072.06 \$ 3,633,072.06

Other Funds: \$ 0.00

Total: \$ 3,633,072.06

Benefit Report Type:

NA

Ancillary Activities

None

Projected Accomplishments

of Targeted Section 3 Labor Hours

of Section 3 Labor Hours

of Total Labor Hours

Total



of Elevated Structures

Activity funds eligible for DREF (Ike Only)

of cable feet of public utility

of Linear miles of Public Improvement

of Linear feet of Public Improvement

Proposed budgets for organizations carrying out Activity:

Responsible OrganizationOrganization TypeProposed BudgetTexas General Land OfficeState Agency\$ 3,633,072.06

Location Description:

Activity Description:

Infrastructure Grantee Support for Subrecipient HMID Low/Moderate Income Reconstruction of a Public Improvement - see "Associated Activities" for full list of activities, beneficiaries, and accomplishments.

Environmental Assessment: EXEMPT

Environmental Reviews: None

Activity Attributes: None



Grantee Activity Number: INF_HMID_LMI_GranteeSupport[H5b]_HI

Activity Title: Infrastructure Grantee Support for

Subrecipient HMID LMI Housing Incentives

Activities

Activity Type:

Housing incentives to encourage resettlement

Project Number:

0006

Projected Start Date:

08/25/2018

Project Draw Block by HUD:

Not Blocked

Activity Draw Block by HUD:

Not Blocked

Block Drawdown By Grantee:

Not Blocked

National Objective:

Low/Mod: Benefit to low- and moderate-income persons/families

Activity Status:

Under Way

Project Title:

Local Infrastructure Program

Projected End Date:

08/25/2026

Project Draw Block Date by HUD:

08/18/2026 by Steven Edwards

Activity Draw Block Date by HUD:

Total Budget:

Grant Number Total Budget Most Impacted and Distressed Budget

B-17-DM-48-0001 \$ 61,265.44 \$ 61,265.44

B-18-DP-48-0001 \$ 0.00 \$ 0.00

<u>Total:</u> **\$ 61,265.44 \$ 61,265.44**

Other Funds: \$ 0.00

Total: \$ 61,265.44

Benefit Report Type:

NA

Responsible Organization	Grant Number	Activity Type	Project #	RLF	Activity #	Activity Title	PIA Name	Primary
Fort Bend County	P-17-TX-48- HIM1	Housing incentives to encourage resettlement	0006		INF_HMID_LMHI_2 0-065-092- C257_FortBendCou nty	Acquisition -		



None

Responsible Organization

Activity Attributes:

Activity Supporting Documents:

Texas General Land Office State Agency \$ 61,265.44

Location Description:

Activity Description:

Infrastructure Grantee Support for Subrecipient HMID Low/Moderate Income Housing Incentives - see "Associated Activities" for full list of activities, beneficiaries, and accomplishments.

Environmental Assessment: EXEMPT

Environmental Reviews: None

Organization Type

Proposed Budget

None



Grantee Activity Number: INF_HMID_LMI_GranteeSupport[H5b]_PF

Activity Title: Infrastructure Grantee Support for

Subrecipient HMID LMI Public Facilities

Activities

Activity Type:

Rehabilitation/reconstruction of public facilities

Project Number:

0006

Projected Start Date:

08/25/2018

Project Draw Block by HUD:

Not Blocked

Activity Draw Block by HUD:

Not Blocked

Block Drawdown By Grantee:

Not Blocked

National Objective:

Low/Mod: Benefit to low- and moderate-income persons/families

Activity Status:

Under Way

Project Title:

Local Infrastructure Program

Projected End Date:

08/25/2026

Project Draw Block Date by HUD:

08/18/2026 by Steven Edwards

Activity Draw Block Date by HUD:

Total Budget:

Grant Number Total Budget Most Impacted and Distressed Budget

B-17-DM-48-0001 \$ 851,152.06 \$ 851,152.06

B-18-DP-48-0001 \$ 0.00 \$ 0.00

Total: \$851,152.06 \$851,152.06

Other Funds: \$ 0.00

Total: \$ 851,152.06

Benefit Report Type:

NA

Responsible Organization	Grant Number	Activity Type	Project #	RLF	Activity #	Activity Title	PIA Name	Primary
Alvin, City of	P-17-TX-48- HIM1	Rehabilitation/re construction of public facilities	0006		INF_HMID_LMI_20- 065-060- C175_Alvin_PF	Public Facilities		
Hardin, County of	P-17-TX-48- HIM1	Rehabilitation/re construction of public facilities	0006		INF_HMID_LMI_20- 065-145- C857_HardinCounty _PF	Public Facilities		



Responsible Organization	Grant Number	Activity Type	Project #	RLF	Activity #	Activity Title	PIA Name	Primary
Robstown, City of	P-17-TX-48- HIM1	Rehabilitation/re construction of public facilities	0006		INF_HMID_LMI_20- 065-066- C192_Robstown	Public Facilities		
CALHOUN COUNTY	P-17-TX-48- HIM1	Rehabilitation/re construction of public facilities	0006		INF_HMID_LMI_20- 065-064- C182_CalhounCoun ty_PF	Public Facilities		
Refugio County	P-17-TX-48- HIM1	Rehabilitation/re construction of public facilities	0006		INF_HMID_LMI_20- 065-110- C306_RefugioCount y_PF	Public Facilities		
Nueces County	P-17-TX-48- HIM1	Rehabilitation/re construction of public facilities	0006		INF_HMID_LMI_20- 065-091- C254_NuecesCount y_PF	Public Facilities		
Orange	P-17-TX-48- HIM1	Rehabilitation/re construction of public facilities	0006		INF_HMID_LMI_20- 065-140- C594_Orange_PF	Public Facilities		
CITY OF WEST ORANGE	P-17-TX-48- HIM1	Rehabilitation/re construction of public facilities	0006		INF_HMID_LMI_20- 065-119- C390_WestOrange_ PF	Public Facilities		

Responsible OrganizationOrganization TypeProposed BudgetTexas General Land OfficeState Agency\$ 851,152.06

Location Description:

Activity Description:

Infrastructure Grantee Support for Subrecipient HMID LMI Public Facilities activities- see "Associated Activities" for full list of activities, beneficiaries and accomplishments.

Environmental Assessment: EXEMPT

Environmental Reviews: None

Activity Attributes: None



Grantee Activity Number: INF_HMID_LMI_GranteeSupport[H5b]_SI

Activity Title: Infrastructure Grantee Support for

Subrecipient HMID LMI Street Improvement

Activities

Activity Type:

Construction/reconstruction of streets

Project Number:

0006

Projected Start Date:

08/25/2018

Project Draw Block by HUD:

Not Blocked

Activity Draw Block by HUD:

Not Blocked

Block Drawdown By Grantee:

Not Blocked

National Objective:

Low/Mod: Benefit to low- and moderate-income persons/families

Activity Status:

Under Way

Project Title:

Local Infrastructure Program

Projected End Date:

08/25/2026

Project Draw Block Date by HUD:

08/18/2026 by Steven Edwards

Activity Draw Block Date by HUD:

Total Budget:

Grant Number Total Budget Most Impacted and Distressed Budget

B-17-DM-48-0001 \$ 3,524,951.07 \$ 3,524,951.07

B-18-DP-48-0001 \$ 0.00 \$ 0.00

Total: \$3,524,951.07 \$3,524,951.07

Other Funds: \$ 0.00

Total: \$ 3,524,951.07

Benefit Report Type:

NA

Responsible Organization	Grant Number	Activity Type	Project #	RLF	Activity #	Activity Title	PIA Name	Primary
City of Plum Grove	P-17-TX-48- HIM1	Construction/rec onstruction of streets	0006		INF_HMID_LMI_20- 065-117- C378_PlumGrove	Street Improvements		
Liverpool, city of	P-17-TX-48- HIM1	Construction/rec onstruction of streets	0006		INF_HMID_LMI_20- 065-043- C129_Liverpool	Street Improvements		
Woodsboro, City of	P-17-TX-48- HIM1	Construction/rec onstruction	0006		INF_HMID_LMI_20- 065-070-	Street Improvements		



Responsible Organization	Grant Number	Activity Type	Project #	RLF	Activity #	Activity Title	PIA Name	Primary
Woodsboro, City of	P-17-TX-48- HIM1	of streets	0006		C196_Woodsboro	Street Improvements		
Refugio, Town of	P-17-TX-48- HIM1	Construction/rec onstruction of streets	0006		INF_HMID_LMI_20- 065-057- C169_Refugio_SI	Street Improvements		
East Bernard City Hall	P-17-TX-48- HIM1	Construction/rec onstruction of streets	0006		INF_HMID_LMI_20- 065-022- C079_EastBernard	Street Improvements		
Nome	P-17-TX-48- HIM1	Construction/rec onstruction of streets	0006		INF_HMID_LMI_20- 065-027- C092_Nome	Street Improvements		
TAFT, CITY OF	P-17-TX-48- HIM1	Construction/rec onstruction of streets	0006		INF_HMID_LMI_20- 065-097-C269_Taft	Street Improvements		
Aransas, County Of	P-17-TX-48- HIM1	Construction/rec onstruction of streets	0006		INF_HMID_LMI_20- 065-098- C270_AransasCoun ty_SI	Street Improvements		
Hardin, County of	P-17-TX-48- HIM1	Construction/rec onstruction of streets	0006		INF_HMID_LMI_20- 065-145- C857_HardinCounty _SI	Street Improvements		
Patton Village, City of	P-17-TX-48- HIM1	Construction/rec onstruction of streets	0006		INF_HMID_LMI_20- 065-082- C235_PattonVillage	Street Improvements		
City of Galveston	P-17-TX-48- HIM1	Construction/rec onstruction of streets	0006		INF_HMID_LMI_20- 065-001- B947_Galveston	Street Improvements		
Liberty, County of	P-17-TX-48- HIM1	Construction/rec onstruction of streets	0006		INF_HMID_LMI_20- 065-095- C264_LibertyCounty	Street Improvements		
CITY OF BROOKSIDE VILLAGE	P-17-TX-48- HIM1	Construction/rec onstruction of streets	0006		INF_HMID_LMI_20- 065-037- C118_Brookside	Street Improvements		
Santa Fe	P-17-TX-48- HIM1	Construction/rec onstruction of streets	0006		INF_HMID_LMI_20- 065-026- C093_SantaFe_SI	Street Improvements		
Port Lavaca	P-17-TX-48- HIM1	Construction/rec onstruction of streets	0006		INF_HMID_LMI_20- 065-071- C198_PortLavaca_ SI	Street Improvements		
Vidor	P-17-TX-48- HIM1	Construction/rec onstruction of streets	0006		INF_HMID_LMI_20- 065-120- C407_Vidor_SI	Street Improvements		
Silsbee	P-17-TX-48- HIM1	Construction/rec onstruction of streets	0006		INF_HMID_LMI_20- 065-102- C275_Silsbee_SI	Street Improvements		
Refugio County	P-17-TX-48- HIM1	Construction/rec onstruction of streets	0006		INF_HMID_LMI_20- 065-110- C306_RefugioCount y_SI	Street Improvements		
San Jacinto County	P-17-TX-48- HIM1	Construction/rec onstruction of streets	0006		INF_HMID_LMI_20- 065-093- C261_SanJacintoC ounty	Street Improvements		
Nueces County	P-17-TX-48- HIM1	Construction/rec onstruction of streets	0006		INF_HMID_LMI_20- 065-091- C254_NuecesCount y_SI	Street Improvements		
Tyler County	P-17-TX-48- HIM1	Construction/rec onstruction of streets	0006		INF_HMID_LMI_20- 065-087- C248_TylerCounty_ SI	Street Improvements		
Newton County	P-17-TX-48- HIM1	Construction/rec onstruction of streets	0006		INF_HMID_LMI_20- 065-101- C274_NewtonCount y	Street Improvements		
Fulton	P-17-TX-48- HIM1	Construction/rec onstruction	0006		INF_HMID_LMI_20- 065-054-	Street Improvements		



Responsible Organization	Grant Number	Activity Type	Project #	RLF	Activity #	Activity Title	PIA Name	Primary
Fulton	P-17-TX-48- HIM1	of streets	0006		C164_Fulton_SI	Street Improvements		
Victoria County	P-17-TX-48- HIM1	Construction/rec onstruction of streets	0006		INF_HMID_LMI_20- 065-094- C262_VictoriaCount y_SI	Street Improvements		
Polk County	P-17-TX-48- HIM1	Construction/rec onstruction of streets	0006		INF_HMID_LMI_20- 065-018- C064_PolkCounty	Street Improvements		
CITY OF WEST ORANGE	P-17-TX-48- HIM1	Construction/rec onstruction of streets	0006		INF_HMID_LMI_20- 065-119- C390_WestOrange_ SI	Street Improvements		
Pinehurst	P-17-TX-48- HIM1	Construction/rec onstruction of streets	0006		INF_HMID_LMI_20- 065-034- C113_Pinehurst_SI	Street Improvements		
Jasper County	P-17-TX-48- HIM1	Construction/rec onstruction of streets	0006		INF_HMID_LMI_20- 065-013- C049_JasperCounty	Street Improvements		
Matagorda County	P-17-TX-48- HIM1	Construction/rec onstruction of streets	0006		INF_HMID_LMI_20- 065-123- C430_MatagordaCo unty_SI	Street Improvements		
China	P-17-TX-48- HIM1	Construction/rec onstruction of streets	0006		INF_HMID_LMI_20- 065-049- C156_China	Street Improvements		
Kountze	P-17-TX-48- HIM1	Construction/rec onstruction of streets	0006		INF_HMID_LMI_20- 065-152- C921_Kountze_SI	Street Improvements		
Bayside	P-17-TX-48- HIM1	Construction/rec onstruction of streets	0006		INF_HMID_LMI_20- 065-068- C194_Bayside	Street Improvements		
Waller County	P-17-TX-48- HIM1	Construction/rec onstruction of streets	0006		INF_HMID_LMI_20- 065-062- C180_WallerCounty	Street Improvements		
Groves	P-17-TX-48- HIM1	Construction/rec onstruction of streets	0006		INF_HMID_LMI_20- 065-039- C120_Groves_SI	Street Improvements		

Responsible OrganizationOrganization TypeProposed BudgetTexas General Land OfficeState Agency\$ 3,524,951.07

Location Description:

Activity Description:

Infrastructure Grantee Support for Subrecipient HMID Low/Moderate Income Street Improvement activities - see "Associated Activities" for full list of activities, beneficiaries, and accomplishments.



Environmental Assessment	: EXEMPT			
Environmental Reviews:	None			
Activity Attributes:	None			
Activity Supporting Documents:	:	None		



Grantee Activity Number: INF_HMID_LMI_GranteeSupport[H5b]_WSF

Activity Title: Infrastructure Grantee Support for

Subrecipient HMID LMI Water or Sewer lines

or systems Activities

Activity Type:

Construction/reconstruction of water/sewer lines or systems

Project Number:

0006

Projected Start Date:

08/25/2018

Project Draw Block by HUD:

Not Blocked

Activity Draw Block by HUD:

Not Blocked

Block Drawdown By Grantee:

Not Blocked

National Objective:

Low/Mod: Benefit to low- and moderate-income persons/families

Activity Status:

Under Way

Project Title:

Local Infrastructure Program

Projected End Date:

08/25/2026

Project Draw Block Date by HUD:

08/18/2026 by Steven Edwards

Activity Draw Block Date by HUD:

Total Budget:

Grant Number Total Budget Most Impacted and Distressed Budget

B-17-DM-48-0001 \$ 2,249,317.01 \$ 2,249,317.01

B-18-DP-48-0001 \$ 0.00 \$ 0.00

<u>Total:</u> **\$ 2,249,317.01 \$ 2,249,317.01**

Other Funds: \$ 0.00

Total: \$ 2,249,317.01

Benefit Report Type:

NA

Ancillary Activities

None



Texas General Land Office State Agency \$ 2,249,317.01

Location Description:

Activity Description:

Infrastructure Grantee Support for Subrecipient HMID LMI Water or Sewer lines or systems Activities - see "Associated Activities" for full list of activities, beneficiaries and accomplishments.

Organization Type

Proposed Budget

Environmental Assessment: EXEMPT

Environmental Reviews: None

Activity Attributes: None

Responsible Organization



Grantee Activity Number: INF_HMID_NA_20-065-098-

C270_AransasCounty_PLAN

Activity Title: Planning Study

Activity Type:

Planning

Project Number:

0006

Projected Start Date:

06/23/2020

Project Draw Block by HUD:

Not Blocked

Activity Draw Block by HUD:

Not Blocked

Block Drawdown By Grantee:

Not Blocked

National Objective:

Not Applicable (for Planning/Administration or Unprogrammed

Funds only)

Activity Status:

Under Way

Project Title:

Local Infrastructure Program

Projected End Date:

08/31/2026

Project Draw Block Date by HUD:

08/18/2026 by Steven Edwards

Activity Draw Block Date by HUD:

Total Budget:

Grant Number Total Budget Most Impacted and Distressed Budget

B-17-DM-48-0001 \$ 398,925.00 \$ 398,925.00

B-18-DP-48-0001 \$ 0.00 \$ 0.00

<u>Total:</u> **\$ 398,925.00 \$ 398,925.00**

Other Funds: \$ 0.00

Total: \$ 398,925.00

Benefit Report Type:

Area Benefit (Survey)

Responsible Organization	Grant Number	Activity Type	Project #	RLF	Activity #	Activity Title	PIA Name	Primary
Wharton, County of	P-17-TX-48- HIM1	Planning	0006		INF_HMID_NA_20- 065-107- C294_WhartonCoun ty_PLAN	Planning Study		
Vidor	P-17-TX-48- HIM1	Planning	0006		INF_HMID_NA_20- 065-120- C407_Vidor_PLAN	Planning Study		
Jefferson County	P-17-TX-48- HIM1	Planning	0006		INF_HMID_NA_20- 065-121- C408_JeffersonCo	Planning Study		



Responsible Organization	Grant Number	Activity Type	Project #	RLF	Activity #	Activity Title	PIA Name	Primary
Jefferson County	P-17-TX-48- HIM1	Planning	0006		unty_PLAN	Planning Study		
Texas General Land Office	P-17-TX-48- HIM1	Planning	0006		nteeSupport[H5h] D	Infrastructure Grantee Support for Subrecipient HMID Planning Activities		Y

Responsible OrganizationOrganization TypeProposed BudgetAransas, County OfLocal Government\$ 398,925.00

Location Description:

Activities shall take place in Aransas County. Zip Codes 78336, 78358 and 78382.

Activity Description:

Aransas County will conduct a Feasibility/Planning Study to determine how a protected fiber optic communications loop could prevent failure of communications systems in future storms.

Environmental Assessment: EXEMPT

Environmental Reviews: None

Activity Attributes: None



Grantee Activity Number: INF_HMID_NA_20-065-107-

C294 WhartonCounty PLAN

Activity Title: Planning Study

Activity Type: Activity Status:

Planning Under Way

Project Number: Project Title:

0006 Local Infrastructure Program

Projected Start Date: Projected End Date:

04/28/2020 10/31/2026

Project Draw Block by HUD: Project Draw Block Date by HUD:

Not Blocked 08/18/2026 by Steven Edwards

Activity Draw Block by HUD: Activity Draw Block Date by HUD:

Block Drawdown By Grantee:

Not Blocked

Not Blocked

National Objective:

Not Applicable (for Planning/Administration or Unprogrammed Funds only)

Total Budget:

Grant Number Total Budget Most Impacted and Distressed Budget

B-17-DM-48-0001 \$ 103,189.00 \$ 103,189.00

B-18-DP-48-0001 \$ 0.00 \$ 0.00

<u>Total:</u> **\$ 103,189.00 \$ 103,189.00**

Other Funds: \$ 0.00

Total: \$ 103,189.00

Benefit Report Type:

Area Benefit (Census)

Responsible Organization	Grant Number	Activity Type	Project #	RLF	Activity #	Activity Title	PIA Name	Primary
Aransas, County Of	P-17-TX-48- HIM1	Planning	0006		INF_HMID_NA_20- 065-098- C270_AransasCoun ty_PLAN	Planning Study		
Vidor	P-17-TX-48- HIM1	Planning	0006		INF_HMID_NA_20- 065-120- C407_Vidor_PLAN	Planning Study		
Jefferson County	P-17-TX-48- HIM1	Planning	0006		INF_HMID_NA_20- 065-121- C408_JeffersonCo	Planning Study		



Responsible Organization	Grant Number	Activity Type	Project #	RLF	Activity #	Activity Title	PIA Name	Primary
Jefferson County	P-17-TX-48- HIM1	Planning	0006		unty_PLAN	Planning Study		
Texas General Land Office	P-17-TX-48- HIM1	Planning	0006		INF_HMID_NA_Gra nteeSupport[H5b]_P LAN	Infrastructure Grantee Support for Subrecipient HMID Planning Activities		Y

Projected Beneficiaries

Total

Low

Mod

Low/Mod%

of Persons

LMI%: 42.29

Proposed budgets for organizations carrying out Activity:

Responsible Organization

Organization Type

Proposed Budget

Wharton, County of

Local Government

\$ 103,189.00

Location Description:

Activities shall take place in Wharton County at Lower Peach Creek - Upstream by Lee & Lane to Downstream to the San Bernard River.

Activity Description:

Wharton County shall conduct a Hydraulic Analysis Study of Lower Peach Creek from Lee¿s Lane to the San Bernard River. The study will include development of an unsteady HEC-RAS/2D hydraulic model, which will be used to evaluate localized rainfall flooding and regional Colorado River flooding and to evaluate the 2-year, 10-year, 25-year, 100-year, and 500-year flood risk in the region.

Environmental Assessment: EXEMPT

Environmental Reviews: None

Activity Attributes: None

Activity Supporting Documents: None



Grantee Activity Number: INF_HMID_NA_20-065-120-C407_Vidor_PLAN

Activity Title: Planning Study

Activity Type:

Planning

Project Number:

0006

Projected Start Date:

06/14/2020

Project Draw Block by HUD:

Not Blocked

Activity Draw Block by HUD:

Not Blocked

Block Drawdown By Grantee:

Not Blocked

National Objective:

Not Applicable (for Planning/Administration or Unprogrammed Funds only)

Activity Status:

Under Way

Project Title:

Local Infrastructure Program

Projected End Date:

08/31/2026

Project Draw Block Date by HUD:

08/18/2026 by Steven Edwards

Activity Draw Block Date by HUD:

Total Budget:

Grant Number Total Budget Most Impacted and Distressed Budget

B-17-DM-48-0001 \$ 424,000.00 \$ 424,000.00

B-18-DP-48-0001 \$ 0.00 \$ 0.00

<u>Total:</u> **\$ 424,000.00 \$ 424,000.00**

Other Funds: \$ 0.00

Total: \$ 424,000.00

Benefit Report Type:

Area Benefit (Census)

Responsible Organization	Grant Number	Activity Type	Project #	RLF	Activity #	Activity Title	PIA Name	Primary
Aransas, County Of	P-17-TX-48- HIM1	Planning	0006		INF_HMID_NA_20- 065-098- C270_AransasCoun ty_PLAN	Planning Study		
Wharton, County of	P-17-TX-48- HIM1	Planning	0006		INF_HMID_NA_20- 065-107- C294_WhartonCoun ty_PLAN	Planning Study		
Jefferson County	P-17-TX-48- HIM1	Planning	0006		INF_HMID_NA_20- 065-121- C408_JeffersonCo	Planning Study		



Responsible Organization	Grant Number	Activity Type	Project #	RLF	Activity #	Activity Title	PIA Name	Primary
Jefferson County	P-17-TX-48- HIM1	Planning	0006		unty_PLAN	Planning Study		
Texas General Land Office	P-17-TX-48- HIM1	Planning	0006		nteeSunnort[H5h] P	Infrastructure Grantee Support for Subrecipient HMID Planning Activities		Y

Projected Beneficiaries

Total

Low

Mod

Low/Mod%

of Persons

LMI%: 47.12

Proposed budgets for organizations carrying out Activity:

Responsible OrganizationOrganization TypeProposed BudgetVidorUnknown\$ 424,000.00

Location Description:

Activities shall take place at Anderson Gully in the City of Vidor.

Activity Description:

The City of Vidor will conduct a planning study of an inundated area affected by Hurricane Harvey. The City will utilize the information gained to construct improvements to reduce risk and loss.

Environmental Assessment: EXEMPT

Environmental Reviews: None

Activity Attributes: None

Activity Supporting Documents: None



Grantee Activity Number: INF_HMID_NA_20-065-121-

C408_JeffersonCounty_PLAN

Activity Title: Planning Study

Activity Type:

Planning

Project Number:

0006

Projected Start Date:

05/28/2020

Project Draw Block by HUD:

Not Blocked

Activity Draw Block by HUD:

Not Blocked

Block Drawdown By Grantee:

Not Blocked

National Objective:

Not Applicable (for Planning/Administration or Unprogrammed Funds only)

Activity Status:

Under Way

Project Title:

Local Infrastructure Program

Projected End Date:

06/30/2026

Project Draw Block Date by HUD:

08/18/2026 by Steven Edwards

Activity Draw Block Date by HUD:

Total Budget:

Grant Number Total Budget Most Impacted and Distressed Budget

B-17-DM-48-0001 \$ 227,582.00 \$ 227,582.00

B-18-DP-48-0001 \$ 0.00 \$ 0.00

<u>Total:</u> **\$ 227,582.00 \$ 227,582.00**

Other Funds: \$ 0.00

Total: \$ 227,582.00

Benefit Report Type:

Area Benefit (Census)

Responsible Organization	Grant Number	Activity Type	Project #	RLF	Activity #	Activity Title	PIA Name	Primary
Aransas, County Of	P-17-TX-48- HIM1	Planning	0006		INF_HMID_NA_20- 065-098- C270_AransasCoun ty_PLAN			
Wharton, County of	P-17-TX-48- HIM1	Planning	0006		INF_HMID_NA_20- 065-107- C294_WhartonCoun ty_PLAN	Planning Study		
Vidor	P-17-TX-48- HIM1	Planning	0006		INF_HMID_NA_20- 065-120-	Planning Study		



Responsible Organization	Grant Number	Activity Type	Project #	RLF	Activity #	Activity Title	PIA Name	Primary
Vidor	P-17-TX-48- HIM1	Planning	0006		C407_Vidor_PLAN	Planning Study		
Texas General Land Office	P-17-TX-48- HIM1	Planning	0006		INF_HIVIID_INA_Gra	Infrastructure Grantee Support for Subrecipient HMID Planning Activities		Y

Projected Beneficiaries

Total

Low

Mod

Low/Mod%

of Persons

LMI%: 36.6

Proposed budgets for organizations carrying out Activity:

Responsible Organization

Organization Type

Proposed Budget

Jefferson County

Unknown \$ 227,582.00

Location Description:

Activities shall take place at Mayhaw Bayou Drainage Study Update.

Activity Description:

Jefferson County will conduct a drainage study to assess the downstream effects of culvert crossings located at IH-10 and Ditch M400 and Ditch M400A, lateral of Mayhaw Bayou.

Environmental Assessment: EXEMPT

Environmental Reviews: None

Activity Attributes: None

Activity Supporting Documents: None



Grantee Activity Number: INF HMID NA GranteeSupport[H5b] PLAN

Activity Title: Infrastructure Grantee Support for Subrecipient HMID Planning Activities

Activity Type:

Planning

Project Number: 0006

Projected Start Date:

08/25/2018

Project Draw Block by HUD:

Not Blocked

Activity Draw Block by HUD:

Not Blocked

Block Drawdown By Grantee:

Not Blocked

National Objective:

Not Applicable (for Planning/Administration or Unprogrammed Funds only)

Activity Status:

Under Way

Project Title:

Local Infrastructure Program

Projected End Date:

08/25/2026

Project Draw Block Date by HUD:

08/18/2026 by Steven Edwards

Activity Draw Block Date by HUD:

Total Budget:

Most Impacted and Distressed Budget Grant Number Total Budget

B-17-DM-48-0001 \$ 242,873.72 \$ 242,873.72

B-18-DP-48-0001 \$ 0.00 \$ 0.00

Total: \$ 242,873.72 \$ 242,873.72

Other Funds: \$ 0.00

Total: \$ 242,873.72

Benefit Report Type:

NA

Responsible Organization	Grant Number	Activity Type	Project #	RLF	Activity #	Activity Title	PIA Name	Primary
	D 47 TV 40				INF_HMID_NA_20-			
Aransas, County Of	P-17-TX-48- HIM1	Planning	0006		065-098- C270 AransasCoun	Planning Study		
					ty_PLAN			
Wharton, County of	P-17-TX-48- HIM1	Planning	0006		INF_HMID_NA_20- 065-107- C294_WhartonCoun ty_PLAN	Planning Study		
Vidor	P-17-TX-48- HIM1	Planning	0006		INF_HMID_NA_20- 065-120-	Planning Study		



Responsible Organization	Grant Number	Activity Type	Project #	RLF	Activity #	Activity Title	PIA Name	Primary
Vidor	P-17-TX-48- HIM1	Planning	0006		C407_Vidor_PLAN	Planning Study		
Jefferson County	P-17-TX-48- HIM1	Planning	0006		INF_HMID_NA_20- 065-121- C408_JeffersonCou ntv_PLAN	Planning Study		

Proposed budgets for organizations carrying out Activity:

Responsible Organization	Organization Type	Proposed Budget
Texas General Land Office	State Agency	\$ 242,873.72

Location Description:

Activity Description:

Infrastructure Grantee Support for Subrecipient HMID Planning - see "Associated Activities" for full list of activities, beneficiaries, and accomplishments.

Environmental Assessment: EXEMPT

Environmental Reviews: None

Activity Attributes: None

Activity Supporting Documents: None



Grantee Activity Number: INF HMID SB 20-065-120-C407 Vidor C&D

Activity Title: Clearance and Demolition

Activity Type:

Clearance and Demolition

Project Number:

0006

Projected Start Date:

06/15/2020

Project Draw Block by HUD:

Not Blocked

Activity Draw Block by HUD:

Not Blocked

Block Drawdown By Grantee:

Not Blocked

National Objective:

Slums and Blight: Aid in the elimination/prevention of slums and blight

Activity Status:

Under Way

Project Title:

Local Infrastructure Program

Projected End Date:

08/31/2026

Project Draw Block Date by HUD:

08/18/2026 by Steven Edwards

Activity Draw Block Date by HUD:

Total Budget:

Grant Number Total Budget Most Impacted and Distressed Budget

B-17-DM-48-0001 \$ 300,943.50 \$ 300,943.50

B-18-DP-48-0001 \$ 0.00 \$ 0.00

<u>Total:</u> \$300,943.50 \$300,943.50

Other Funds: \$ 0.00

Total: \$ 300,943.50

Benefit Report Type:

Area Benefit (Survey)

Ancillary Activities

Responsible Organization	Grant Number	Activity Type	Project #	RLF	Activity #	Activity Title	PIA Name	Primary
Texas General Land Office	P-17-TX-48- HIM1	Clearance and Demolition	0006			Infrastructure Grantee Support for Subrecipient HMID SB Clearance and Demolition Activities		Y

Projected Beneficiaries Total Low Mod Low/Mod%



of Persons 10730 2790 2245 46.92

Projected Accomplishments Total

of Singlefamily Units 33

of Multifamily Units

of Housing Units 33

of Targeted Section 3 Labor Hours

of Section 3 Labor Hours

of Total Labor Hours

Activity funds eligible for DREF (Ike Only)

of Non-business Organizations benefitting

of Businesses

of public facilities

of buildings (non-residential)

of Properties

Proposed budgets for organizations carrying out Activity:

Responsible OrganizationOrganization TypeProposed BudgetVidorUnknown\$ 300,943.50

Location Description:

Activities shall take place in the City of Vidor. Zip Code 77662. ¿This project constitutes a city-wide benefit to the persons of City of Vidor.

Activity Description:

The City of Vidor shall conduct clearance and demolition activities on abandoned homes on a slum and blight spot basis. These activities will meet the slum and blight national objective.

Environmental Assessment: UNDERWAY

Environmental Reviews: None

Activity Attributes: None

Activity Supporting Documents:



Environmental Reviews:	None
------------------------	------

Document HP_LMISD_C407_Vidor.pdf



Grantee Activity Number: INF HMID SB GranteeSupport[H5b] C&D

Activity Title: Infrastructure Grantee Support for

Subrecipient HMID SB Clearance and

Demolition Activities

Activity Type:

Clearance and Demolition

Project Number:

0006

Projected Start Date:

08/25/2018

Project Draw Block by HUD:

Not Blocked

Activity Draw Block by HUD:

Not Blocked

Block Drawdown By Grantee:

Not Blocked

National Objective:

Slums and Blight: Aid in the elimination/prevention of slums and

blight

Activity Status:

Under Way

Project Title:

Local Infrastructure Program

Projected End Date:

08/25/2026

Project Draw Block Date by HUD:

08/18/2026 by Steven Edwards

Activity Draw Block Date by HUD:

Total Budget:

Grant Number Total Budget Most Impacted and Distressed Budget

B-17-DM-48-0001 \$ 61,940.78 \$ 61,940.78

B-18-DP-48-0001 \$ 0.00 \$ 0.00

<u>Total:</u> **\$ 61,940.78 \$ 61,940.78**

Other Funds: \$ 0.00

Total: \$ 61,940.78

Benefit Report Type:

NA

Responsible Organization	Grant Number	Activity Type	Project #	RLF	Activity #	Activity Title	PIA Name	Primary
Vidor	P-17-TX-48- HIM1	Clearance and Demolition	0006		INF_HMID_SB_20- 065-120- C407_Vidor_C&D	Clearance and Demolition		



Proposed budgets for organizations carrying out Activity:

Activity Supporting Documents:

Responsible Organization
Texas General Land Office
State Agency
\$ 61,940.78

Location Description:

Activity Description:

Infrastructure Grantee Support for Subrecipient HMID Slums and Blight Clearance and Demolition activities - see "Associated Activities" for full list of activities, beneficiaries, and accomplishments.

Environmental Assessment: EXEMPT

Environmental Reviews: None

Activity Attributes: None

None



Grantee Activity Number: INF_HMID_UN_20-065-013-C049_JasperCounty

Activity Title: Street Improvements

Activity Type:

Construction/reconstruction of streets

Project Number:

0006

Projected Start Date:

11/05/2019

Project Draw Block by HUD:

Not Blocked

Activity Draw Block by HUD:

Not Blocked

Block Drawdown By Grantee:

Not Blocked

National Objective:

Urgent Need: A community development need having a particular urgency because existing conditions pose a serious and immediate threat to the health and welfare of the community

Activity Status:

Under Way

Project Title:

Local Infrastructure Program

Projected End Date:

02/29/2024

Project Draw Block Date by HUD:

08/18/2026 by Steven Edwards

Activity Draw Block Date by HUD:

Total Budget:

Grant Number Total Budget Most Impacted and Distressed Budget

B-17-DM-48-0001 \$ 430,466.10 \$ 430,466.10

B-18-DP-48-0001 \$ 0.00 \$ 0.00

<u>Total:</u> **\$430,466.10 \$430,466.10**

Other Funds: \$ 0.00

Total: \$ 430,466.10

Benefit Report Type:

Area Benefit (Survey)

Responsible Organization	Grant Number	Activity Type	Project #	RLF	Activity #	Activity Title	PIA Name	Primary
Taylor Landing, City of	P-17-TX-48- HIM1	Construction/rec onstruction of streets	0006		INF_HMID_UN_20- 065-151- C916_TaylorLandin g_SI	Street Improvements		
Rose Hill Acres, City of	P-17-TX-48- HIM1	Construction/rec onstruction of streets	0006		INF_HMID_UN_20- 065-148- C903_RoseHillAcre s_SI	Street		



Responsible Organization	Grant Number	Activity Type	Project #	RLF	Activity #	Activity Title	PIA Name	Primary
Nome	P-17-TX-48- HIM1	Construction/rec onstruction of streets	0006		INF_HMID_UN_20- 065-027- C092_Nome	Street Improvements		
Liberty, County of	P-17-TX-48- HIM1	Construction/rec onstruction of streets	0006		INF_HMID_UN_20- 065-095- C264_LibertyCounty	Street Improvements		
Vidor	P-17-TX-48- HIM1	Construction/rec onstruction of streets	0006		INF_HMID_UN_20- 065-120- C407_Vidor_SI	Street Improvements		
Lumberton	P-17-TX-48- HIM1	Construction/rec onstruction of streets	0006		INF_HMID_UN_20- 065-069- C195_Lumberton	Street Improvements		
Refugio County	P-17-TX-48- HIM1	Construction/rec onstruction of streets	0006		INF_HMID_UN_20- 065-110- C306_RefugioCount y_SI	Street Improvements		
San Jacinto County	P-17-TX-48- HIM1	Construction/rec onstruction of streets	0006		INF_HMID_UN_20- 065-093- C261_SanJacintoC ounty	Street Improvements		
Bevil Oaks	P-17-TX-48- HIM1	Construction/rec onstruction of streets	0006		INF_HMID_UN_20- 065-147- C902_BevilOaks_SI	Street Improvements		
Matagorda County	P-17-TX-48- HIM1	Construction/rec onstruction of streets	0006		INF_HMID_UN_20- 065-123- C430_MatagordaCo unty SI	Street Improvements		
China	P-17-TX-48- HIM1	Construction/rec onstruction of streets	0006		INF_HMID_UN_20- 065-049- C156_China	Street Improvements		
Groves	P-17-TX-48- HIM1	Construction/rec onstruction of streets	0006		INF_HMID_UN_20- 065-039- C120_Groves_SI	Street Improvements		
Texas General Land Office	P-17-TX-48- HIM1	Construction/rec onstruction of streets	0006		INF_HMID_UN_Gra nteeSupport[H5b]_S I	Infrastructure Grantee Support for Subrecipient HMID UN Street Improvement Activities		Y

Projected BeneficiariesTotalLowModLow/Mod%# of Persons1635634.36

Projected Accomplishments
of Linear feet of Public Improvement
70

Proposed budgets for organizations carrying out Activity:

Responsible OrganizationOrganization TypeProposed BudgetJasper CountyLocal Government\$ 430,466.10

Location Description:

Construction shall take place in Jasper County at CR 826 Bridge.

Activity Description:

Jasper County shall repair and reconstruct the driving surface, sub-grade, and road base by milling, applying asphalt, and striping; replace a culvert for one street; replace three bridges to include repairs to roadside



ditches; and complete all associated appurtenances. These activities will meet the urgent need national objective.

Environmental Assessment: UNDERWAY

Environmental Reviews: None

Activity Attributes: None

Activity Supporting Documents:

Document HP_SUR_C049_JasperCountyUN.pdf



Grantee Activity Number: INF_HMID_UN_20-065-027-C092_Nome

Activity Title: Street Improvements

Activity Type:

Construction/reconstruction of streets

Project Number:

0006

Projected Start Date:

11/14/2019

Project Draw Block by HUD:

Not Blocked

Activity Draw Block by HUD:

Not Blocked

Block Drawdown By Grantee:

Not Blocked

National Objective:

Urgent Need: A community development need having a particular urgency because existing conditions pose a serious and immediate threat to the health and welfare of the community

Activity Status:

Under Way

Project Title:

Local Infrastructure Program

Projected End Date:

02/29/2024

Project Draw Block Date by HUD:

08/18/2026 by Steven Edwards

Activity Draw Block Date by HUD:

Total Budget:

Grant Number Total Budget Most Impacted and Distressed Budget

B-17-DM-48-0001 \$ 58,516.80 \$ 58,516.80

B-18-DP-48-0001 \$ 0.00 \$ 0.00

<u>Total:</u> **\$ 58,516.80 \$ 58,516.80**

Other Funds: \$ 0.00

Total: \$ 58,516.80

Benefit Report Type:

Area Benefit (Survey)

Responsible Organization	Grant Number	Activity Type	Project #	RLF	Activity #	Activity Title	PIA Name	Primary
Taylor Landing, City of	P-17-TX-48- HIM1	Construction/rec onstruction of streets	0006		INF_HMID_UN_20- 065-151- C916_TaylorLandin g_SI	Street Improvements		
Rose Hill Acres, City of	P-17-TX-48- HIM1	Construction/rec onstruction of streets	0006		INF_HMID_UN_20- 065-148- C903_RoseHillAcre s_SI	Street Improvements		



Responsible Organization	Grant Number	Activity Type	Project #	RLF	Activity #	Activity Title	PIA Name	Primary
Liberty, County of	P-17-TX-48- HIM1	Construction/rec onstruction of streets	0006		INF_HMID_UN_20- 065-095- C264_LibertyCounty	Street Improvements		
Vidor	P-17-TX-48- HIM1	Construction/rec onstruction of streets	0006		INF_HMID_UN_20- 065-120- C407_Vidor_SI	Street Improvements		
Lumberton	P-17-TX-48- HIM1	Construction/rec onstruction of streets	0006		INF_HMID_UN_20- 065-069- C195_Lumberton	Street Improvements		
Refugio County	P-17-TX-48- HIM1	Construction/rec onstruction of streets	0006		INF_HMID_UN_20- 065-110- C306_RefugioCount y_SI	Street Improvements		
San Jacinto County	P-17-TX-48- HIM1	Construction/rec onstruction of streets	0006		INF_HMID_UN_20- 065-093- C261_SanJacintoC ounty	Street Improvements		
Bevil Oaks	P-17-TX-48- HIM1	Construction/rec onstruction of streets	0006		INF_HMID_UN_20- 065-147- C902_BevilOaks_SI	Street Improvements		
Jasper County	P-17-TX-48- HIM1	Construction/rec onstruction of streets	0006		INF_HMID_UN_20- 065-013- C049_JasperCounty	Street Improvements		
Matagorda County	P-17-TX-48- HIM1	Construction/rec onstruction of streets	0006		INF_HMID_UN_20- 065-123- C430_MatagordaCo unty_SI	Street Improvements		
China	P-17-TX-48- HIM1	Construction/rec onstruction of streets	0006		INF_HMID_UN_20- 065-049- C156_China	Street Improvements		
Groves	P-17-TX-48- HIM1	Construction/rec onstruction of streets	0006		INF_HMID_UN_20- 065-039- C120_Groves_SI	Street Improvements		
Texas General Land Office	P-17-TX-48- HIM1	Construction/rec onstruction of streets	0006		INF_HMID_UN_Gra nteeSupport[H5b]_S I	Infrastructure Grantee Support for Subrecipient HMID UN Street Improvement Activities		Y

Projected BeneficiariesTotalLowModLow/Mod%# of Persons7342.86

Projected Accomplishments

of Linear feet of Public Improvement

715

Proposed budgets for organizations carrying out Activity:

Responsible OrganizationOrganization TypeProposed BudgetNomeLocal Government\$ 58,516.80

Location Description:

Construction shall take place in the City of Nome at South Briarwood.

Activity Description:



The City of Nome shall repair and reconstruct the driving surface, sub-grade, and road base by milling, applying 2¿ Hot Mix Asphalt Concrete, striping of several streets with incidental repairs, and completing associated appurtenances. These activities will meet the urgent need national objective.

Environmental Assessment: UNDERWAY

Environmental Reviews: None

Activity Attributes: None

Activity Supporting Documents:

Document HP_SUR_C092_NomeUN.pdf



Grantee Activity Number: INF_HMID_UN_20-065-029-C096_Dickinson

Activity Title: Flood and Drainage Facilities

Activity Type:

Rehabilitation/reconstruction of a public improvement

Project Number:

0006

Projected Start Date:

11/19/2019

Project Draw Block by HUD:

Not Blocked

Activity Draw Block by HUD:

Not Blocked

Block Drawdown By Grantee:

Not Blocked

National Objective:

Urgent Need: A community development need having a particular urgency because existing conditions pose a serious and immediate

threat to the health and welfare of the community

Activity Status:

Under Way

Project Title:

Local Infrastructure Program

Projected End Date:

08/31/2024

Project Draw Block Date by HUD:

08/18/2026 by Steven Edwards

Activity Draw Block Date by HUD:

Total Budget:

Grant Number Total Budget Most Impacted and Distressed Budget

B-17-DM-48-0001 \$ 1,377,150.00 \$ 1,377,150.00

B-18-DP-48-0001 \$ 0.00 \$ 0.00

<u>Total:</u> **\$ 1,377,150.00 \$ 1,377,150.00**

Other Funds: \$ 0.00

Total: \$ 1,377,150.00

Benefit Report Type:

Area Benefit (Census)

Responsible Organization	Grant Number	Activity Type	Project #	RLF	Activity #	Activity Title	PIA Name	Primary
Nederland, City of	P-17-TX-48- HIM1	Rehabilitation/re construction of a public improvement			INF_HMID_UN_20- 065-149- C905_Nederland_F &D	Flood and		
PORTLAND, CITY OF	P-17-TX-48- HIM1	Rehabilitation/re construction of a public improvement			INF_HMID_UN_20- 065-129- C440_Portland	Flood and Drainage		



Responsible Organization	Grant Number	Activity Type	Project #	RLF	Activity #	Activity Title	PIA Name	Primary
CORPUS CHRISTI, CITY OF	P-17-TX-48- HIM1	Rehabilitation/re construction of a public improvement	0006		INF_HMID_UN_20- 065-133- C445_CorpusChristi	Flood and Drainage		
Orange, County of	P-17-TX-48- HIM1	Rehabilitation/re construction of a public improvement	0006		INF_HMID_UN_20- 065-150- C911_OrangeCount y_F&D	Flood and Drainage Facilities		
Simonton, City of	P-17-TX-48- HIM1	Rehabilitation/re construction of a public improvement	0006		INF_HMID_UN_20- 065-131- C442_Simonton	Flood and Drainage		
Colorado, County of	P-17-TX-48- HIM1	Rehabilitation/re construction of a public improvement	0006		INF_HMID_UN_20- 065-079- C231_ColoradoCou nty	Flood and Drainage Facilities		
Wharton, County of	P-17-TX-48- HIM1	Rehabilitation/re construction of a public improvement	0006		INF_HMID_UN_20- 065-107- C294_WhartonCoun ty_F&D	Flood and Drainage Facilities		
PEARLAND, CITY OF	P-17-TX-48- HIM1	Rehabilitation/re construction of a public improvement	0006		INF_HMID_UN_20- 065-106- C288_Pearland	Flood and Drainage Facilities		
Pine Forest	P-17-TX-48- HIM1	Rehabilitation/re construction of a public improvement	0006		INF_HMID_UN_20- 065-154- C933_PineForest_F &D	Flood and Drainage		
City of Friendswood	P-17-TX-48- HIM1	Rehabilitation/re construction of a public improvement	0006		INF_HMID_UN_20- 065-134- C451_Friendswood	Flood and Drainage		
Jefferson County	P-17-TX-48- HIM1	Rehabilitation/re construction of a public improvement	0006		INF_HMID_UN_20- 065-121- C408_JeffersonCou nty_F&D	Flood and Drainage		
League City	P-17-TX-48- HIM1	Rehabilitation/re construction of a public improvement	0006		INF_HMID_UN_20- 065-141- C780_LeagueCity_ F&D	Flood and Drainage		
Port Aransas	P-17-TX-48- HIM1	Rehabilitation/re construction of a public improvement	0006		INF_HMID_UN_20- 065-143- C811_PortAransas_ F&D	Flood and Drainage		
Rockport	P-17-TX-48- HIM1	Rehabilitation/re construction of a public improvement	0006		INF_HMID_UN_20- 065-090- C252_Rockport	Flood and Drainage Facilities		
Orange	P-17-TX-48- HIM1	Rehabilitation/re construction of a public improvement	0006		INF_HMID_UN_20- 065-140- C594_Orange_F&D	Flood and Drainage		
Victoria County	P-17-TX-48- HIM1	Rehabilitation/re construction of a public improvement	0006		INF_HMID_UN_20- 065-094- C262_VictoriaCount y_F&D	Flood and Drainage Facilities		
Dayton	P-17-TX-48- HIM1	Rehabilitation/re construction of a public improvement	0006		INF_HMID_UN_20- 065-126- C437_Dayton	Flood and Drainage Facilities		
Bridge City	P-17-TX-48- HIM1	Rehabilitation/re construction of a public improvement	0006		INF_HMID_UN_20- 065-153- C929_BridgeCity_F &D	Flood and Drainage Facilities		
Aransas Pass	P-17-TX-48- HIM1	Rehabilitation/re construction of a public improvement	0006		INF_HMID_UN_20- 065-109- C303_AransasPass _F&D	Flood and Drainage Facilities		
Texas General Land Office	P-17-TX-48- HIM1	Rehabilitation/re construction of a public	0006		INF_HMID_UN_Gra nteeSupport[H5b]_F &D			Y



Responsible Organization	Grant Number	Activity Type	Project #	RLF	Activity #	Activity Title	PIA Name	Primary
Texas General Land Office	P-17-TX-48- HIM1	improvement	0006	1	INF_HMID_UN_Gra nteeSupport[H5b]_F &D			Y

 Projected Beneficiaries
 Total
 Low
 Mod
 Low/Mod%

 # of Persons
 855
 60
 220
 32.75

Projected Accomplishments Total

of Elevated Structures

of Linear feet of Public Improvement 7400

LMI%: 32.75

Proposed budgets for organizations carrying out Activity:

Responsible OrganizationOrganization TypeProposed BudgetDickinsonUnknown\$ 1,377,150.00

Location Description:

Construction shall take place in the City of Dickinson at the Pin Oak Drive Drainage Improvements.

Activity Description:

The City of Dickinson shall install reinforced concrete pipe, modify existing culverts, desilt ditches, perform associated pavement repair, and complete associated appurtenances. These activities meet the urgent need national objective.

Environmental Assessment: UNDERWAY

Environmental Reviews: None

Activity Attributes: None

Activity Supporting Documents: None



Grantee Activity Number: INF_HMID_UN_20-065-039-C120_Groves_SF

Activity Title: Sewer Facilities

Activity Type:

Construction/reconstruction of water/sewer lines or systems

Project Number:

0006

Projected Start Date:

12/27/2019

Project Draw Block by HUD:

Not Blocked

Activity Draw Block by HUD:

Not Blocked

Block Drawdown By Grantee:

Not Blocked

National Objective:

Urgent Need: A community development need having a particular urgency because existing conditions pose a serious and immediate threat to the health and welfare of the community

Activity Status:

Under Way

Project Title:

Local Infrastructure Program

Projected End Date:

01/31/2025

Project Draw Block Date by HUD:

08/18/2026 by Steven Edwards

Activity Draw Block Date by HUD:

Total Budget:

Grant Number Total Budget Most Impacted and Distressed Budget

B-17-DM-48-0001 \$ 1,073,689.01 \$ 1,073,689.01

B-18-DP-48-0001 \$ 0.00 \$ 0.00

<u>Total:</u> **\$ 1,073,689.01 \$ 1,073,689.01**

Other Funds: \$ 0.00

Total: \$ 1,073,689.01

Benefit Report Type:

Area Benefit (Survey)

Ancillary Activities

None

Projected Beneficiaries Total Low Mod Low/Mod%

Total

of Persons 15685 3040 2040 32.39

Projected Accomplishments

of public facilities 1



Proposed budgets for organizations carrying out Activity:

Responsible Organization

Organization Type

Proposed Budget

Groves

Unknown

\$ 1,073,689.01

Location Description:

Construction shall take place in the City of Groves at Taft Lift Station - 2661 Taft Street. This project constitutes a city-wide benefit to the persons of City of Groves.

Activity Description:

The City of Groves shall bypass the current facility, construct a new flow control box, rehabilitate the existing junction box, abandon the existing wet well at the Taft Lift Station, and complete associated appurtenances. These activities will meet the urgent need national objective.

Environmental Assessment: UNDERWAY

Environmental Reviews: None

Activity Attributes: None

Activity Supporting Documents:

Document HP_LMISD_C120_GrovesUN_SF.pdf



Grantee Activity Number: INF_HMID_UN_20-065-039-C120_Groves_SI

Activity Title: Street Improvements

Activity Type:

Construction/reconstruction of streets

Project Number:

0006

Projected Start Date:

12/27/2019

Project Draw Block by HUD:

Not Blocked

Activity Draw Block by HUD:

Not Blocked

Block Drawdown By Grantee:

Not Blocked

National Objective:

Urgent Need: A community development need having a particular urgency because existing conditions pose a serious and immediate threat to the health and welfare of the community

Activity Status:

Under Way

Project Title:

Local Infrastructure Program

Projected End Date:

01/31/2025

Project Draw Block Date by HUD:

08/18/2026 by Steven Edwards

Activity Draw Block Date by HUD:

Total Budget:

Grant Number Total Budget Most Impacted and Distressed Budget

B-17-DM-48-0001 \$ 2,221,724.85 \$ 2,221,724.85

B-18-DP-48-0001 \$ 0.00 \$ 0.00

<u>Total:</u> **\$ 2,221,724.85 \$ 2,221,724.85**

Other Funds: \$ 0.00

Total: \$ 2,221,724.85

Benefit Report Type:

Area Benefit (Census)

Responsible Organization	Grant Number	Activity Type	Project #	RLF	Activity #	Activity Title	PIA Name	Primary
Taylor Landing, City of	P-17-TX-48- HIM1	Construction/rec onstruction of streets	0006		INF_HMID_UN_20- 065-151- C916_TaylorLandin g_SI	Street Improvements		
Rose Hill Acres, City of	P-17-TX-48- HIM1	Construction/rec onstruction of streets	0006		INF_HMID_UN_20- 065-148- C903_RoseHillAcre s_SI	Street		



Responsible Organization	Grant Number	Activity Type	Project #	RLF	Activity #	Activity Title	PIA Name	Primary
Nome	P-17-TX-48- HIM1	Construction/rec onstruction of streets	0006		INF_HMID_UN_20- 065-027- C092_Nome	Street Improvements		
Liberty, County of	P-17-TX-48- HIM1	Construction/rec onstruction of streets	0006		INF_HMID_UN_20- 065-095- C264_LibertyCounty	Street Improvements		
Vidor	P-17-TX-48- HIM1	Construction/rec onstruction of streets	0006		INF_HMID_UN_20- 065-120- C407_Vidor_SI	Street Improvements		
Lumberton	P-17-TX-48- HIM1	Construction/rec onstruction of streets	0006		INF_HMID_UN_20- 065-069- C195_Lumberton	Street Improvements		
Refugio County	P-17-TX-48- HIM1	Construction/rec onstruction of streets	0006		INF_HMID_UN_20- 065-110- C306_RefugioCount y_SI	Street Improvements		
San Jacinto County	P-17-TX-48- HIM1	Construction/rec onstruction of streets	0006		INF_HMID_UN_20- 065-093- C261_SanJacintoC ounty	Street Improvements		
Bevil Oaks	P-17-TX-48- HIM1	Construction/rec onstruction of streets	0006		INF_HMID_UN_20- 065-147- C902_BevilOaks_SI	Street Improvements		
Jasper County	P-17-TX-48- HIM1	Construction/rec onstruction of streets	0006		INF_HMID_UN_20- 065-013- C049_JasperCounty	Street Improvements		
Matagorda County	P-17-TX-48- HIM1	Construction/rec onstruction of streets	0006		INF_HMID_UN_20- 065-123- C430_MatagordaCo unty_SI	Street Improvements		
China	P-17-TX-48- HIM1	Construction/rec onstruction of streets	0006		INF_HMID_UN_20- 065-049- C156_China	Street Improvements		
Texas General Land Office	P-17-TX-48- HIM1	Construction/rec onstruction of streets	0006		INF_HMID_UN_Gra nteeSupport[H5b]_S I	Infrastructure Grantee Support for Subrecipient HMID UN Street Improvement Activities		Y

Projected BeneficiariesTotalLowModLow/Mod%# of Persons50000.00

Projected Accomplishments

of Linear feet of Public Improvement

24056

LMI%: 31.95

Proposed budgets for organizations carrying out Activity:

Responsible OrganizationOrganization TypeProposed BudgetGrovesUnknown\$ 2,221,724.85

Location Description:

Construction shall take place in the City of Groves at South Avenue, Bay Street, Woodlawn Street, Allison Street, Real Boulevard, Jackson Boulevard, Mire Street, Willis Street, Ruby Drive, Cooley Avenue, Smith Street, 25th Street, Graves Avenue, Cove Drive, Martin Street, David Street, Montrose Ave, Royal Ave, Kent St, Jackson Blvd, and Adams Blvd.



A -1!-		D			
ACTI	/ITV	Desc	ru	οτιο	n:
	,				

The City of Groves shall rework existing base, add additional flexible base, install two-course surface treatment, adjust water valve boxes and manhole tops, and complete all associated appurtenances. These activities will meet the urgent need national objective.

Environmental Assessment: UNDERWAY

Environmental Reviews: None

Activity Attributes: None

Activity Supporting Documents: None



Grantee Activity Number: INF HMID UN 20-065-049-C156 China

Activity Title: Street Improvements

Activity Type:

Construction/reconstruction of streets

Project Number:

0006

Projected Start Date:

12/20/2019

Project Draw Block by HUD:

Not Blocked

Activity Draw Block by HUD:

Not Blocked

Block Drawdown By Grantee:

Not Blocked

National Objective:

Urgent Need: A community development need having a particular urgency because existing conditions pose a serious and immediate threat to the health and welfare of the community

Activity Status:

Under Way

Project Title:

Local Infrastructure Program

Projected End Date:

02/29/2024

Project Draw Block Date by HUD:

08/18/2026 by Steven Edwards

Activity Draw Block Date by HUD:

Total Budget:

Grant Number Total Budget Most Impacted and Distressed Budget

B-17-DM-48-0001 \$ 86,453.69 \$ 86,453.69

B-18-DP-48-0001 \$ 0.00 \$ 0.00

Total: \$86,453.69 \$86,453.69

Other Funds: \$ 0.00

Total: \$ 86,453.69

Benefit Report Type:

Area Benefit (Survey)

Responsible Organization	Grant Number	Activity Type	Project #	RLF	Activity #	Activity Title	PIA Name	Primary
Taylor Landing, City of	P-17-TX-48- HIM1	Construction/rec onstruction of streets	0006		INF_HMID_UN_20- 065-151- C916_TaylorLandin g_SI	Street Improvements		
Rose Hill Acres, City of	P-17-TX-48- HIM1	Construction/rec onstruction of streets	0006		INF_HMID_UN_20- 065-148- C903_RoseHillAcre s_SI	Street		



Responsible Organization	Grant Number	Activity Type	Project #	RLF	Activity #	Activity Title	PIA Name	Primary
Nome	P-17-TX-48- HIM1	Construction/rec onstruction of streets	0006		INF_HMID_UN_20- 065-027- C092_Nome	Street Improvements		
Liberty, County of	P-17-TX-48- HIM1	Construction/rec onstruction of streets	0006		INF_HMID_UN_20- 065-095- C264_LibertyCounty	Street Improvements		
Vidor	P-17-TX-48- HIM1	Construction/rec onstruction of streets	0006		INF_HMID_UN_20- 065-120- C407_Vidor_SI	Street Improvements		
Lumberton	P-17-TX-48- HIM1	Construction/rec onstruction of streets	0006		INF_HMID_UN_20- 065-069- C195_Lumberton	Street Improvements		
Refugio County	P-17-TX-48- HIM1	Construction/rec onstruction of streets	0006		INF_HMID_UN_20- 065-110- C306_RefugioCount y_SI	Street Improvements		
San Jacinto County	P-17-TX-48- HIM1	Construction/rec onstruction of streets	0006		INF_HMID_UN_20- 065-093- C261_SanJacintoC ounty	Street Improvements		
Bevil Oaks	P-17-TX-48- HIM1	Construction/rec onstruction of streets	0006		INF_HMID_UN_20- 065-147- C902_BevilOaks_SI	Street Improvements		
Jasper County	P-17-TX-48- HIM1	Construction/rec onstruction of streets	0006		INF_HMID_UN_20- 065-013- C049_JasperCounty	Street Improvements		
Matagorda County	P-17-TX-48- HIM1	Construction/rec onstruction of streets	0006		INF_HMID_UN_20- 065-123- C430_MatagordaCo unty_SI	Street Improvements		
Groves	P-17-TX-48- HIM1	Construction/rec onstruction of streets	0006		INF_HMID_UN_20- 065-039- C120_Groves_SI	Street Improvements		
Texas General Land Office	P-17-TX-48- HIM1	Construction/rec onstruction of streets	0006		INF_HMID_UN_Gra nteeSupport[H5b]_S I	Infrastructure Grantee Support for Subrecipient HMID UN Street Improvement Activities		Y

Projected BeneficiariesTotalLowModLow/Mod%# of Persons14428.57

Projected Accomplishments

of Linear feet of Public Improvement

2010

Proposed budgets for organizations carrying out Activity:

Responsible OrganizationOrganization TypeProposed BudgetChinaUnknown\$ 86,453.69

Location Description:

Construction shall take place in the City of China at Barnett Road.

Activity Description:



The City of China shall repair and reconstruct the driving surface, re-work base material, add additional flexible base, adjust water valve boxes and manhole tops, install surface treatment and striping of several streets, and complete all associated appurtenances. These activities will meet the urgent need national objective.

Environmental Assessment: UNDERWAY

Environmental Reviews: None

Activity Attributes: None

Activity Supporting Documents:

Document HP_SUR_C156_ChinaUN.pdf



Grantee Activity Number: INF HMID UN 20-065-064-

C182 CalhounCounty PF

Activity Title: Public Facilities

Activity Type:

Rehabilitation/reconstruction of public facilities

Project Number:

0006

Projected Start Date:

01/21/2020

Project Draw Block by HUD:

Not Blocked

Activity Draw Block by HUD:

Not Blocked

Block Drawdown By Grantee:

Not Blocked

National Objective:

Urgent Need: A community development need having a particular urgency because existing conditions pose a serious and immediate

threat to the health and welfare of the community

Activity Status:

Under Way

Project Title:

Local Infrastructure Program

Projected End Date:

10/30/2027

Project Draw Block Date by HUD:

08/18/2026 by Steven Edwards

Activity Draw Block Date by HUD:

Total Budget:

Grant Number Total Budget Most Impacted and Distressed Budget

B-17-DM-48-0001 \$ 1,583,555.39 \$ 1,583,555.39

B-18-DP-48-0001 \$ 0.00 \$ 0.00

\$ 1,583,555.39 \$ 1,583,555.39 Total:

Other Funds: \$ 0.00

Total: \$ 1,583,555.39

Benefit Report Type:

Area Benefit (Survey)

Responsible Organization	Grant Number	Activity Type	Project #	RLF	Activity #	Activity Title	PIA Name	Primary
Aransas, County Of	P-17-TX-48- HIM1	Rehabilitation/re construction of public facilities	0006		INF_HMID_UN_20- 065-098- C270_AransasCoun ty_PF	Public Facilities		
Hardin, County of	P-17-TX-48- HIM1	Rehabilitation/re construction of public facilities	0006		INF_HMID_UN_20- 065-145- C857_HardinCounty _PF	Public Facilities		



Responsible Organization	Grant Number	Activity Type	Project #	RLF	Activity #	Activity Title	PIA Name	Primary
Refugio County	P-17-TX-48- HIM1	Rehabilitation/re construction of public facilities	0006		INF_HMID_UN_20- 065-110- C306_RefugioCount y_PF	Public Facilities		
Orange	P-17-TX-48- HIM1	Rehabilitation/re construction of public facilities	0006		INF_HMID_UN_20- 065-140- C594_Orange_PF	Public Facilities		
Texas General Land Office	P-17-TX-48- HIM1	Rehabilitation/re construction of public facilities	0006		INF_HMID_UN_Gra nteeSupport[H5b]_P F	Infrastructure Grantee Support for Subrecipient HMID UN Public Facilities Activities		Y

 Projected Beneficiaries
 Total
 Low
 Mod
 Low/Mod%

 # of Persons
 21405
 5460
 3530
 42.00

Total

Projected Accomplishments

of public facilities

Proposed budgets for organizations carrying out Activity:

Responsible Organization Organization Type Proposed Budget

CALHOUN COUNTY Local Government \$ 1,583,555.39

Location Description:

of Elevated Structures

Construction shall take place in Calhoun County at the Calhoun County Courthouse Control Center, Port Lavaca Radio Tower, Port O'Connor Radio Tower and Union Carbide Radio Tower. This project constitutes a county-wide benefit to the persons of Calhoun County.

Activity Description:

Calhoun County shall install a specialized repeater system at the county¿s Radio Towers, install equipment at the command and control center, and complete associated appurtenances. These activities will meet the urgent need national objective.

Environmental Assessment: UNDERWAY

Environmental Reviews: None

Activity Attributes: None

Activity Supporting Documents:



Environmental Reviews: None

Document HP_LMISD_C182_CalhounCountyUN_PF.pdf



Grantee Activity Number: INF_HMID_UN_20-065-069-C195_Lumberton

Activity Title: Street Improvements

Activity Type:

Construction/reconstruction of streets

Project Number:

0006

Projected Start Date:

01/21/2020

Project Draw Block by HUD:

Not Blocked

Activity Draw Block by HUD:

Not Blocked

Block Drawdown By Grantee:

Not Blocked

National Objective:

Urgent Need: A community development need having a particular urgency because existing conditions pose a serious and immediate threat to the health and welfare of the community

Activity Status:

Under Way

Project Title:

Local Infrastructure Program

Projected End Date:

02/28/2024

Project Draw Block Date by HUD:

08/18/2026 by Steven Edwards

Activity Draw Block Date by HUD:

Total Budget:

Grant Number Total Budget Most Impacted and Distressed Budget

B-17-DM-48-0001 \$ 685,606.37 \$ 685,606.37

B-18-DP-48-0001 \$ 0.00 \$ 0.00

<u>Total:</u> \$ 685,606.37 \$ 685,606.37

Other Funds: \$ 0.00

Total: \$ 685,606.37

Benefit Report Type:

Area Benefit (Survey)

Responsible Organization	Grant Number	Activity Type	Project #	RLF	Activity #	Activity Title	PIA Name	Primary
Taylor Landing, City of	P-17-TX-48- HIM1	Construction/rec onstruction of streets	0006		INF_HMID_UN_20- 065-151- C916_TaylorLandin g_SI	Street Improvements		
Rose Hill Acres, City of	P-17-TX-48- HIM1	Construction/rec onstruction of streets	0006		INF_HMID_UN_20- 065-148- C903_RoseHillAcre s_SI	Street		



Responsible Organization	Grant Number	Activity Type	Project #	RLF	Activity #	Activity Title	PIA Name	Primary
Nome	P-17-TX-48- HIM1	Construction/rec onstruction of streets	0006		INF_HMID_UN_20- 065-027- C092_Nome	Street Improvements		
Liberty, County of	P-17-TX-48- HIM1	Construction/rec onstruction of streets	0006		INF_HMID_UN_20- 065-095- C264_LibertyCounty	Street Improvements		
Vidor	P-17-TX-48- HIM1	Construction/rec onstruction of streets	0006		INF_HMID_UN_20- 065-120- C407_Vidor_SI	Street Improvements		
Refugio County	P-17-TX-48- HIM1	Construction/rec onstruction of streets	0006		INF_HMID_UN_20- 065-110- C306_RefugioCount y_SI	Street Improvements		
San Jacinto County	P-17-TX-48- HIM1	Construction/rec onstruction of streets	0006		INF_HMID_UN_20- 065-093- C261_SanJacintoC ounty	Street Improvements		
Bevil Oaks	P-17-TX-48- HIM1	Construction/rec onstruction of streets	0006		INF_HMID_UN_20- 065-147- C902_BevilOaks_SI	Street Improvements		
Jasper County	P-17-TX-48- HIM1	Construction/rec onstruction of streets	0006		INF_HMID_UN_20- 065-013- C049_JasperCounty	Street Improvements		
Matagorda County	P-17-TX-48- HIM1	Construction/rec onstruction of streets	0006		INF_HMID_UN_20- 065-123- C430_MatagordaCo unty_SI	Street Improvements		
China	P-17-TX-48- HIM1	Construction/rec onstruction of streets	0006		INF_HMID_UN_20- 065-049- C156_China	Street Improvements		
Groves	P-17-TX-48- HIM1	Construction/rec onstruction of streets	0006		INF_HMID_UN_20- 065-039- C120_Groves_SI	Street Improvements		
Texas General Land Office	P-17-TX-48- HIM1	Construction/rec onstruction of streets	0006		INE HMID LIN Gra			Y

Projected BeneficiariesTotalLowModLow/Mod%# of Persons1772514.12

Projected Accomplishments

of Linear feet of Public Improvement

8409

Proposed budgets for organizations carrying out Activity:

Responsible OrganizationOrganization TypeProposed BudgetLumbertonUnknown\$ 685,606.37

Location Description:

Construction shall take place in the City of Lumberton at Mark Loop, Michael Loop (1), Michael Loop (2), John Loop and Taft Ave.

Activity Description:



The City of Lumberton shall repair and reconstruct the driving surface, sub-grade, and road base by milling, applying asphalt, and striping of several streets with incidental repairs to roadside ditches, and complete all associated appurtenances. These activities will meet the urgent need national objective.

Environmental Assessment: UNDERWAY

Environmental Reviews: None

Activity Attributes: None

Activity Supporting Documents:

Document HP_SUR_C195_LumbertonUN.pdf



Grantee Activity Number: INF_HMID_UN_20-065-079-

C231 ColoradoCounty

Activity Title: Flood and Drainage Facilities

Activity Type:

Rehabilitation/reconstruction of a public improvement

Project Number:

0006

Projected Start Date:

02/24/2020

Project Draw Block by HUD:

Not Blocked

Activity Draw Block by HUD:

Not Blocked

Block Drawdown By Grantee:

Not Blocked

National Objective:

Urgent Need: A community development need having a particular urgency because existing conditions pose a serious and immediate

threat to the health and welfare of the community

Activity Status:

Completed

Project Title:

Local Infrastructure Program

Projected End Date:

02/29/2024

Project Draw Block Date by HUD:

08/18/2026 by Steven Edwards

Activity Draw Block Date by HUD:

Total Budget:

Grant Number Total Budget Most Impacted and Distressed Budget

B-17-DM-48-0001 \$ 221,125.00 \$ 221,125.00

B-18-DP-48-0001 \$ 0.00 \$ 0.00

<u>Total:</u> **\$ 221,125.00 \$ 221,125.00**

Other Funds: \$ 0.00

Total: \$ 221,125.00

Benefit Report Type:

Area Benefit (Survey)

Responsible Organization	Grant Number	Activity Type	Project #	RLF	Activity #	Activity Title	PIA Name	Primary
Nederland, City of	P-17-TX-48- HIM1	Rehabilitation/re construction of a public improvement			INF_HMID_UN_20- 065-149- C905_Nederland_F &D	Flood and		
PORTLAND, CITY OF	P-17-TX-48- HIM1	Rehabilitation/re construction of a public improvement			INF_HMID_UN_20- 065-129- C440_Portland	Flood and Drainage		



Responsible Organization	Grant Number	Activity Type	Project #	RLF	Activity #	Activity Title	PIA Name	Primary
CORPUS CHRISTI, CITY OF	P-17-TX-48- HIM1	Rehabilitation/re construction of a public improvement	0006		INF_HMID_UN_20- 065-133- C445_CorpusChristi	Flood and Drainage		
Orange, County of	P-17-TX-48- HIM1	Rehabilitation/re construction of a public improvement	0006		INF_HMID_UN_20- 065-150- C911_OrangeCount y_F&D	Flood and Drainage Facilities		
Simonton, City of	P-17-TX-48- HIM1	Rehabilitation/re construction of a public improvement	0006		INF_HMID_UN_20- 065-131- C442_Simonton	Flood and Drainage		
Wharton, County of	P-17-TX-48- HIM1	Rehabilitation/re construction of a public improvement	0006		INF_HMID_UN_20- 065-107- C294_WhartonCoun ty_F&D	Flood and Drainage Facilities		
PEARLAND, CITY OF	P-17-TX-48- HIM1	Rehabilitation/re construction of a public improvement	0006		INF_HMID_UN_20- 065-106- C288_Pearland	Flood and Drainage Facilities		
Pine Forest	P-17-TX-48- HIM1	Rehabilitation/re construction of a public improvement	0006		INF_HMID_UN_20- 065-154- C933_PineForest_F &D	Flood and Drainage		
City of Friendswood	P-17-TX-48- HIM1	Rehabilitation/re construction of a public improvement	0006		INF_HMID_UN_20- 065-134- C451_Friendswood	Flood and Drainage		
Jefferson County	P-17-TX-48- HIM1	Rehabilitation/re construction of a public improvement	0006		INF_HMID_UN_20- 065-121- C408_JeffersonCou nty_F&D	Flood and Drainage		
League City	P-17-TX-48- HIM1	Rehabilitation/re construction of a public improvement	0006		INF_HMID_UN_20- 065-141- C780_LeagueCity_ F&D	Flood and Drainage		
Port Aransas	P-17-TX-48- HIM1	Rehabilitation/re construction of a public improvement	0006		INF_HMID_UN_20- 065-143- C811_PortAransas_ F&D	Flood and Drainage		
Rockport	P-17-TX-48- HIM1	Rehabilitation/re construction of a public improvement	0006		INF_HMID_UN_20- 065-090- C252_Rockport	Flood and Drainage Facilities		
Orange	P-17-TX-48- HIM1	Rehabilitation/re construction of a public improvement	0006		INF_HMID_UN_20- 065-140- C594_Orange_F&D	Flood and Drainage		
Victoria County	P-17-TX-48- HIM1	Rehabilitation/re construction of a public improvement	0006		INF_HMID_UN_20- 065-094- C262_VictoriaCount y_F&D	Flood and Drainage Facilities		
Dickinson	P-17-TX-48- HIM1	Rehabilitation/re construction of a public improvement	0006		INF_HMID_UN_20- 065-029- C096_Dickinson	Flood and Drainage Facilities		
Dayton	P-17-TX-48- HIM1	Rehabilitation/re construction of a public improvement	0006		INF_HMID_UN_20- 065-126- C437_Dayton	Flood and Drainage Facilities		
Bridge City	P-17-TX-48- HIM1	Rehabilitation/re construction of a public improvement	0006		INF_HMID_UN_20- 065-153- C929_BridgeCity_F &D	Flood and Drainage Facilities		
Aransas Pass	P-17-TX-48- HIM1	Rehabilitation/re construction of a public improvement	0006		INF_HMID_UN_20- 065-109- C303_AransasPass _F&D	Flood and Drainage Facilities		
Texas General Land Office	P-17-TX-48- HIM1	Rehabilitation/re construction of a public	0006		INF_HMID_UN_Gra nteeSupport[H5b]_F &D			Y



Responsible Organization	Grant Number	Activity Type	Project #	RLF	Activity #	Activity Title	PIA Name	Primary
Texas General Land Office	P-17-TX-48- HIM1	improvement	0006	1	INF_HMID_UN_Gra nteeSupport[H5b]_F &D			Y

Projected BeneficiariesTotalLowModLow/Mod%# of Persons9333.33

Projected Accomplishments Total

of Elevated Structures

of Linear feet of Public Improvement 60

Proposed budgets for organizations carrying out Activity:

Colorado, County of Local Government \$ 221,125.00

Location Description:

Construction shall take place in Colorado County in the City of Alleyton at CR 103.

Activity Description:

Colorado County shall remove existing culverts, install new larger culverts and wingwalls with associated ancillary road work, and complete associated appurtenances. These activities meets the urgent need national objective.

Environmental Assessment: COMPLETED

Environmental Reviews: None

Activity Attributes: None

Activity Supporting Documents:

Document HP_SUR_C231_ColoradoCountyUN.pdf



Grantee Activity Number: INF_HMID_UN_20-065-084-

C243 PortNeches SF

Activity Title: Sewer Facilities

Activity Type:

Construction/reconstruction of water/sewer lines or systems

Project Number:

0006

Projected Start Date:

07/28/2022

Project Draw Block by HUD:

Not Blocked

Activity Draw Block by HUD:

Not Blocked

Block Drawdown By Grantee:

Not Blocked

National Objective:

Urgent Need: A community development need having a particular urgency because existing conditions pose a serious and immediate

threat to the health and welfare of the community

Activity Status:

Under Way

Project Title:

Local Infrastructure Program

Projected End Date:

01/31/2026

Project Draw Block Date by HUD:

08/18/2026 by Steven Edwards

Activity Draw Block Date by HUD:

Total Budget:

Grant Number Total Budget Most Impacted and Distressed Budget

B-17-DM-48-0001 \$ 934,385.86 \$ 934,385.86

B-18-DP-48-0001 \$ 0.00 \$ 0.00

Total: \$ 934,385.86 \$ 934,385.86

Other Funds: \$ 0.00

Total: \$ 934,385.86

Benefit Report Type:

Area Benefit (Survey)

Ancillary Activities

None

Projected Beneficiaries Total Low Mod Low/Mod%

1

of Persons 12825 2075 1490 27.80

Projected Accomplishments Total

of Targeted Section 3 Labor Hours



of Section 3 Labor Hours

of Total Labor Hours

Activity funds eligible for DREF (Ike Only)

of Linear miles of Public Improvement

of public facilities

1

Proposed budgets for organizations carrying out Activity:

Responsible Organization Organization Type Proposed Budget

Port Neches Unknown \$ 934,385.86

Location Description:

Construction shall take place in the City of Port Neches at the Wastewater Treatment Plant at the end of Georgia Avenue. This activity will provide a city-wide benefit to the persons of the City of Port Neches.

Activity Description:

Port Neches shall remove and replace the existing chlorination system atthe city'swastewater treatment plant—including the building, chlorine feed equipment, and storage tanks—and complete associated appurtenances. These activities shall meet the urgent need national objective.

Environmental Assessment: UNDERWAY

Environmental Reviews: None

Activity Attributes

Subject to Section 3 Requirements: Yes

Activity Supporting Documents:

Document HP_LMISD_C243_PortNeches_SF.pdf



Grantee Activity Number: INF_HMID_UN_20-065-087-

C248 TylerCounty WF

Activity Title: Water Facilities

Activity Type:

Construction/reconstruction of water/sewer lines or systems

Project Number:

0006

Projected Start Date:

03/02/2020

Project Draw Block by HUD:

Not Blocked

Activity Draw Block by HUD:

Not Blocked

Block Drawdown By Grantee:

Not Blocked

National Objective:

Urgent Need: A community development need having a particular urgency because existing conditions pose a serious and immediate

threat to the health and welfare of the community

Activity Status:

Under Way

Project Title:

Local Infrastructure Program

Projected End Date:

02/28/2024

Project Draw Block Date by HUD:

08/18/2026 by Steven Edwards

Activity Draw Block Date by HUD:

Total Budget:

Grant Number Total Budget Most Impacted and Distressed Budget

B-17-DM-48-0001 \$ 190,787.65 \$ 190,787.65

B-18-DP-48-0001 \$ 0.00 \$ 0.00

<u>Total:</u> **\$ 190,787.65 \$ 190,787.65**

Other Funds: \$ 0.00

Total: \$ 190,787.65

Benefit Report Type:

Area Benefit (Survey)

Ancillary Activities

None

Projected Beneficiaries Total Low Mod Low/Mod%

of Persons 2465 730 260 40.16

Projected Accomplishments Total

of public facilities 2



Proposed budgets for organizations carrying out Activity:

Responsible Organization

Organization Type

Proposed Budget

Tyler County Unknown \$190,787.65

Location Description:

Construction shall take place in Tyler County at Hwy 190 Pumping Station and Industrial Park Water Well. This project constitutes a city-wide benefit to the persons of City of Woodville.

Activity Description:

Tyler County shall install new natural gas generators, perform SCADA system modifications, and complete associated appurtenances. These activities will meet the urgent need national objective.

Environmental Assessment: UNDERWAY

Environmental Reviews: None

Activity Attributes: None

Activity Supporting Documents:

Document HP_LMISD_C248_TylerCountyUN_WF.pdf



Grantee Activity Number: INF_HMID_UN_20-065-090-C252_Rockport

Activity Title: Flood and Drainage Facilities

Activity Type:

Rehabilitation/reconstruction of a public improvement

Project Number:

0006

Projected Start Date:

01/21/2020

Project Draw Block by HUD:

Not Blocked

Activity Draw Block by HUD:

Not Blocked

Block Drawdown By Grantee:

Not Blocked

National Objective:

Urgent Need: A community development need having a particular urgency because existing conditions pose a serious and immediate threat to the health and welfare of the community

Activity Status:

Under Way

Project Title:

Local Infrastructure Program

Projected End Date:

10/31/2026

Project Draw Block Date by HUD:

08/18/2026 by Steven Edwards

Activity Draw Block Date by HUD:

Total Budget:

Grant Number Total Budget Most Impacted and Distressed Budget

B-17-DM-48-0001 \$ 2,167,724.38 \$ 2,167,724.38

B-18-DP-48-0001 \$ 0.00 \$ 0.00

<u>Total:</u> **\$ 2,167,724.38 \$ 2,167,724.38**

Other Funds: \$ 0.00

Total: \$ 2,167,724.38

Benefit Report Type:

Area Benefit (Census)

Responsible Organization	Grant Number	Activity Type	Project #	RLF	Activity #	Activity Title	PIA Name	Primary
Nederland, City of	P-17-TX-48- HIM1	Rehabilitation/re construction of a public improvement			INF_HMID_UN_20- 065-149- C905_Nederland_F &D	Flood and		
PORTLAND, CITY OF	P-17-TX-48- HIM1	Rehabilitation/re construction of a public improvement			INF_HMID_UN_20- 065-129- C440_Portland	Flood and Drainage		



Responsible Organization	Grant Number	Activity Type	Project #	RLF	Activity #	Activity Title	PIA Name	Primary
CORPUS CHRISTI, CITY OF	P-17-TX-48- HIM1	Rehabilitation/re construction of a public improvement	0006		INF_HMID_UN_20- 065-133- C445_CorpusChristi	Flood and Drainage		
Orange, County of	P-17-TX-48- HIM1	Rehabilitation/re construction of a public improvement	0006		INF_HMID_UN_20- 065-150- C911_OrangeCount y_F&D	Flood and Drainage Facilities		
Simonton, City of	P-17-TX-48- HIM1	Rehabilitation/re construction of a public improvement	0006		INF_HMID_UN_20- 065-131- C442_Simonton	Flood and Drainage		
Colorado, County of	P-17-TX-48- HIM1	Rehabilitation/re construction of a public improvement	0006		INF_HMID_UN_20- 065-079- C231_ColoradoCou nty	Flood and Drainage Facilities		
Wharton, County of	P-17-TX-48- HIM1	Rehabilitation/re construction of a public improvement	0006		INF_HMID_UN_20- 065-107- C294_WhartonCoun ty_F&D	Flood and Drainage Facilities		
PEARLAND, CITY OF	P-17-TX-48- HIM1	Rehabilitation/re construction of a public improvement	0006		INF_HMID_UN_20- 065-106- C288_Pearland	Flood and Drainage Facilities		
Pine Forest	P-17-TX-48- HIM1	Rehabilitation/re construction of a public improvement	0006		INF_HMID_UN_20- 065-154- C933_PineForest_F &D	Flood and Drainage		
City of Friendswood	P-17-TX-48- HIM1	Rehabilitation/re construction of a public improvement	0006		INF_HMID_UN_20- 065-134- C451_Friendswood	Flood and Drainage		
Jefferson County	P-17-TX-48- HIM1	Rehabilitation/re construction of a public improvement	0006		INF_HMID_UN_20- 065-121- C408_JeffersonCou nty_F&D	Flood and Drainage		
League City	P-17-TX-48- HIM1	Rehabilitation/re construction of a public improvement	0006		INF_HMID_UN_20- 065-141- C780_LeagueCity_ F&D	Flood and Drainage		
Port Aransas	P-17-TX-48- HIM1	Rehabilitation/re construction of a public improvement	0006		INF_HMID_UN_20- 065-143- C811_PortAransas_ F&D	Flood and Drainage		
Orange	P-17-TX-48- HIM1	Rehabilitation/re construction of a public improvement	0006		INF_HMID_UN_20- 065-140- C594_Orange_F&D	Flood and Drainage		
Victoria County	P-17-TX-48- HIM1	Rehabilitation/re construction of a public improvement	0006		INF_HMID_UN_20- 065-094- C262_VictoriaCount y_F&D	Flood and Drainage Facilities		
Dickinson	P-17-TX-48- HIM1	Rehabilitation/re construction of a public improvement	0006		INF_HMID_UN_20- 065-029- C096_Dickinson	Flood and Drainage Facilities		
Dayton	P-17-TX-48- HIM1	Rehabilitation/re construction of a public improvement	0006		INF_HMID_UN_20- 065-126- C437_Dayton	Flood and Drainage Facilities		
Bridge City	P-17-TX-48- HIM1	Rehabilitation/re construction of a public improvement	0006		INF_HMID_UN_20- 065-153- C929_BridgeCity_F &D	Flood and Drainage Facilities		
Aransas Pass	P-17-TX-48- HIM1	Rehabilitation/re construction of a public improvement	0006		INF_HMID_UN_20- 065-109- C303_AransasPass _F&D	Flood and Drainage Facilities		
Texas General Land Office	P-17-TX-48- HIM1	Rehabilitation/re construction of a public	0006		INF_HMID_UN_Gra nteeSupport[H5b]_F &D			Y



Responsible Organization	Grant Number	Activity Type	Project #	RLF	Activity #	Activity Title	PIA Name	Primary
Texas General Land Office	P-17-TX-48- HIM1	improvement	0006		INF_HMID_UN_Gra nteeSupport[H5b]_F &D			Y

Projected BeneficiariesTotalLowModLow/Mod%# of Persons10190.00

Projected Accomplishments Total

of Targeted Section 3 Labor Hours

of Section 3 Labor Hours

of Total Labor Hours

of Elevated Structures

Activity funds eligible for DREF (Ike Only)

of cable feet of public utility

of Linear miles of Public Improvement

of Linear feet of Public Improvement 3048

LMI%: 15.5

Proposed budgets for organizations carrying out Activity:

Responsible OrganizationOrganization TypeProposed BudgetRockportLocal Government\$ 2,167,724.38

Location Description:

Construction shall take place in the City of Rockport at the Tule Ditch System and Nassau Drive Bulkhead Replacement.

Activity Description:

The City of Rockport shall replace storm sewer culverts; regrade roadside ditches; install outfall ditches and crossings, manholes, and junction boxes with associated pavement repair; and complete associated appurtenances. For the Bulkhead Replacement project, Subrecipient shall demolish existing bulkhead, regrade as required, install erosion controls and install new bulkhead with reinforcements and all associated appurtenances. These activities meets the urgent need national objective.

Environmental Assessment: UNDERWAY

Environmental Reviews: None

Activity Attributes: None

Activity Supporting Documents: None



Grantee Activity Number: INF HMID UN 20-065-093-

C261 SanJacintoCounty

Activity Title: Street Improvements

Activity Type:

Construction/reconstruction of streets

Project Number:

0006

Projected Start Date:

03/07/2020

Project Draw Block by HUD:

Not Blocked

Activity Draw Block by HUD:

Not Blocked

Block Drawdown By Grantee:

Not Blocked

National Objective:

Urgent Need: A community development need having a particular urgency because existing conditions pose a serious and immediate

threat to the health and welfare of the community

Activity Status:

Under Way

Project Title:

Local Infrastructure Program

Projected End Date:

01/31/2024

Project Draw Block Date by HUD:

08/18/2026 by Steven Edwards

Activity Draw Block Date by HUD:

Total Budget:

Grant Number Total Budget Most Impacted and Distressed Budget

B-17-DM-48-0001 \$559,660.00 \$ 559,660.00

B-18-DP-48-0001 \$ 0.00 \$ 0.00

\$ 559,660.00 \$ 559,660.00 Total:

Other Funds: \$ 0.00

Total: \$ 559,660.00

Benefit Report Type:

Area Benefit (Survey)

Responsible Organization	Grant Number	Activity Type	Project #	RLF	Activity #	Activity Title	PIA Name	Primary
Taylor Landing, City of	P-17-TX-48- HIM1	Construction/rec onstruction of streets	0006		INF_HMID_UN_20- 065-151- C916_TaylorLandin g_SI	Street		
Rose Hill Acres, City of	P-17-TX-48- HIM1	Construction/rec onstruction of streets	0006		INF_HMID_UN_20- 065-148- C903_RoseHillAcre s_SI	Street Improvements		



Responsible Organization	Grant Number	Activity Type	Project #	RLF	Activity #	Activity Title	PIA Name	Primary
Nome	P-17-TX-48- HIM1	Construction/rec onstruction of streets	0006		INF_HMID_UN_20- 065-027- C092_Nome	Street Improvements		
Liberty, County of	P-17-TX-48- HIM1	Construction/rec onstruction of streets	0006		INF_HMID_UN_20- 065-095- C264_LibertyCounty	Street Improvements		
Vidor	P-17-TX-48- HIM1	Construction/rec onstruction of streets	0006		INF_HMID_UN_20- 065-120- C407_Vidor_SI	Street Improvements		
Lumberton	P-17-TX-48- HIM1	Construction/rec onstruction of streets	0006		INF_HMID_UN_20- 065-069- C195_Lumberton	Street Improvements		
Refugio County	P-17-TX-48- HIM1	Construction/rec onstruction of streets	0006		INF_HMID_UN_20- 065-110- C306_RefugioCount y_SI	Street Improvements		
Bevil Oaks	P-17-TX-48- HIM1	Construction/rec onstruction of streets	0006		INF_HMID_UN_20- 065-147- C902_BevilOaks_SI	Street Improvements		
Jasper County	P-17-TX-48- HIM1	Construction/rec onstruction of streets	0006		INF_HMID_UN_20- 065-013- C049_JasperCounty	Street Improvements		
Matagorda County	P-17-TX-48- HIM1	Construction/rec onstruction of streets	0006		INF_HMID_UN_20- 065-123- C430_MatagordaCo unty_SI	Street Improvements		
China	P-17-TX-48- HIM1	Construction/rec onstruction of streets	0006		INF_HMID_UN_20- 065-049- C156_China	Street Improvements		
Groves	P-17-TX-48- HIM1	Construction/rec onstruction of streets	0006		INF_HMID_UN_20- 065-039- C120_Groves_SI	Street Improvements		
Texas General Land Office	P-17-TX-48- HIM1	Construction/rec onstruction of streets	0006		INF_HMID_UN_Gra nteeSupport[H5b]_S I	Infrastructure Grantee Support for Subrecipient HMID UN Street Improvement Activities		Y

 Projected Beneficiaries
 Total
 Low
 Mod
 Low/Mod%

 # of Persons
 1115
 60
 248
 27.62

Projected Accomplishments

of Linear feet of Public Improvement

4500

Proposed budgets for organizations carrying out Activity:

Responsible OrganizationOrganization TypeProposed BudgetSan Jacinto CountyUnknown\$ 559,660.00

Location Description:

Construction shall take place in San Jacinto County at Morris Creek Road, Waterwood Parkway Culvert #1 and Waterwood Parkway Culvert #2. Service area includes persons of Census Tract and Block Group 200300 BG 3 and persons surveyed near Morris Creek Road.

Activity Description:



San Jacinto County shall repair and reconstruct the driving surface, sub-grade, and road base by scarifying and reshaping roadway, adding lime treatment to existing base, and installing HMAC/two-course chip seal surface; replace and install culverts; replace driveway culverts; clean and reshape ditches; install improvements at low water crossing; conduct erosion and sediment control; and complete all associated appurtenances. Subrecipient shall replace culverts, replace grate inlet with junction box, cut and restore asphalt pavement, install cement stabilized backfill and rock rip rap slope protection, and complete all associated appurtenances. These activities will meet the urgent need national objective.

Environmental Assessment: UNDERWAY

Environmental Reviews: None

Activity Attributes: None

Activity Supporting Documents:

Document HP_SURLMISD_C261_SanJacintoCountyUN.pdf



Grantee Activity Number: INF HMID UN 20-065-094-

C262 VictoriaCounty F&D

Activity Status:

Local Infrastructure Program

Projected End Date:

Project Draw Block Date by HUD:

Project Title:

Under Way

04/30/2025

Activity Title: Flood and Drainage Facilities

Activity Type:

Rehabilitation/reconstruction of a public improvement

Project Number:

0006

Projected Start Date:

03/11/2020

Project Draw Block by HUD:

Not Blocked

Activity Draw Block by HUD:

Not Blocked

Block Drawdown By Grantee:

Not Blocked

National Objective:

Urgent Need: A community development need having a particular urgency because existing conditions pose a serious and immediate threat to the health and welfare of the community

08/18/2026 by Steven Edwards **Activity Draw Block Date by HUD:**

Total Budget:

Grant Number Total Budget Most Impacted and Distressed Budget

B-17-DM-48-0001 \$ 419,858.24 \$ 419,858.24

B-18-DP-48-0001 \$ 0.00 \$ 0.00

\$ 419,858.24 \$ 419,858.24 Total:

Other Funds: \$ 0.00

Total: \$ 419,858.24

Benefit Report Type:

Area Benefit (Census)

Responsible Organization	Grant Number	Activity Type	Project #	RLF	Activity #	Activity Title	PIA Name	Primary
Nederland, City of	P-17-TX-48- HIM1	Rehabilitation/re construction of a public improvement			INF_HMID_UN_20- 065-149- C905_Nederland_F &D	Flood and Drainage		
PORTLAND, CITY OF	P-17-TX-48- HIM1	Rehabilitation/re construction of a public improvement			INF_HMID_UN_20- 065-129- C440_Portland	Flood and Drainage		



Responsible Organization	Grant Number	Activity Type	Project #	RLF	Activity #	Activity Title	PIA Name	Primary
CORPUS CHRISTI, CITY OF	P-17-TX-48- HIM1	Rehabilitation/re construction of a public improvement	0006		INF_HMID_UN_20- 065-133- C445_CorpusChristi	Flood and Drainage		
Orange, County of	P-17-TX-48- HIM1	Rehabilitation/re construction of a public improvement	0006		INF_HMID_UN_20- 065-150- C911_OrangeCount y_F&D	Flood and Drainage Facilities		
Simonton, City of	P-17-TX-48- HIM1	Rehabilitation/re construction of a public improvement	0006		INF_HMID_UN_20- 065-131- C442_Simonton	Flood and Drainage		
Colorado, County of	P-17-TX-48- HIM1	Rehabilitation/re construction of a public improvement	0006		INF_HMID_UN_20- 065-079- C231_ColoradoCou nty	Flood and Drainage Facilities		
Wharton, County of	P-17-TX-48- HIM1	Rehabilitation/re construction of a public improvement	0006		INF_HMID_UN_20- 065-107- C294_WhartonCoun ty_F&D	Flood and Drainage Facilities		
PEARLAND, CITY OF	P-17-TX-48- HIM1	Rehabilitation/re construction of a public improvement	0006		INF_HMID_UN_20- 065-106- C288_Pearland	Flood and Drainage Facilities		
Pine Forest	P-17-TX-48- HIM1	Rehabilitation/re construction of a public improvement	0006		INF_HMID_UN_20- 065-154- C933_PineForest_F &D	Flood and Drainage		
City of Friendswood	P-17-TX-48- HIM1	Rehabilitation/re construction of a public improvement	0006		INF_HMID_UN_20- 065-134- C451_Friendswood	Flood and Drainage		
Jefferson County	P-17-TX-48- HIM1	Rehabilitation/re construction of a public improvement	0006		INF_HMID_UN_20- 065-121- C408_JeffersonCou nty_F&D	Flood and Drainage		
League City	P-17-TX-48- HIM1	Rehabilitation/re construction of a public improvement	0006		INF_HMID_UN_20- 065-141- C780_LeagueCity_ F&D	Flood and Drainage		
Port Aransas	P-17-TX-48- HIM1	Rehabilitation/re construction of a public improvement	0006		INF_HMID_UN_20- 065-143- C811_PortAransas_ F&D	Flood and Drainage		
Rockport	P-17-TX-48- HIM1	Rehabilitation/re construction of a public improvement	0006		INF_HMID_UN_20- 065-090- C252_Rockport	Flood and Drainage Facilities		
Orange	P-17-TX-48- HIM1	Rehabilitation/re construction of a public improvement	0006		INF_HMID_UN_20- 065-140- C594_Orange_F&D	Flood and Drainage		
Dickinson	P-17-TX-48- HIM1	Rehabilitation/re construction of a public improvement	0006		INF_HMID_UN_20- 065-029- C096_Dickinson	Flood and Drainage Facilities		
Dayton	P-17-TX-48- HIM1	Rehabilitation/re construction of a public improvement	0006		INF_HMID_UN_20- 065-126- C437_Dayton	Flood and Drainage Facilities		
Bridge City	P-17-TX-48- HIM1	Rehabilitation/re construction of a public improvement	0006		INF_HMID_UN_20- 065-153- C929_BridgeCity_F &D	Flood and Drainage Facilities		
Aransas Pass	P-17-TX-48- HIM1	Rehabilitation/re construction of a public improvement	0006		INF_HMID_UN_20- 065-109- C303_AransasPass _F&D	Flood and Drainage Facilities		
Texas General Land Office	P-17-TX-48- HIM1	Rehabilitation/re construction of a public	0006		INF_HMID_UN_Gra nteeSupport[H5b]_F &D			Y



Responsible Organization	Grant Number	Activity Type	Project #	RLF	Activity #	Activity Title	PIA Name	Primary
Texas General Land Office	P-17-TX-48- HIM1	improvement	0006		INF_HMID_UN_Gra nteeSupport[H5b]_F &D			Y

 Projected Beneficiaries
 Total
 Low
 Mod
 Low/Mod%

 # of Persons
 875
 70
 250
 36.57

Total

Projected Accomplishments

of Elevated Structures

LMI%: 36.57

Proposed budgets for organizations carrying out Activity:

Responsible Organization Organization Type Proposed Budget

Victoria County Unknown \$419,858.24

Location Description:

Construction shall take place in Victoria County at Fordyce Road.

Activity Description:

Victoria County shall remove and replace the existing culverts with larger culverts, install multiple new box culverts and a pedestrian handrail, and complete associated appurtenances. These activities will meet the urgent need national objective.

Environmental Assessment: UNDERWAY

Environmental Reviews: None

Activity Attributes: None

Activity Supporting Documents: None



Grantee Activity Number: INF_HMID_UN_20-065-095-

C264_LibertyCounty

Activity Title: Street Improvements

Activity Type:

Construction/reconstruction of streets

Project Number:

0006

Projected Start Date:

02/25/2020

Project Draw Block by HUD:

Not Blocked

Activity Draw Block by HUD:

Not Blocked

Block Drawdown By Grantee:

Not Blocked

National Objective:

Urgent Need: A community development need having a particular urgency because existing conditions pose a serious and immediate

threat to the health and welfare of the community

Activity Status:

Under Way

Project Title:

Local Infrastructure Program

Projected End Date:

02/29/2024

Project Draw Block Date by HUD:

08/18/2026 by Steven Edwards

Activity Draw Block Date by HUD:

Total Budget:

Grant Number Total Budget Most Impacted and Distressed Budget

B-17-DM-48-0001 \$ 99,231.00 \$ 99,231.00

B-18-DP-48-0001 \$ 0.00 \$ 0.00

<u>Total:</u> \$99,231.00 \$99,231.00

Other Funds: \$ 0.00

Total: \$ 99,231.00

Benefit Report Type:

Area Benefit (Survey)

Responsible Organization	Grant Number	Activity Type	Project #	RLF	Activity #	Activity Title	PIA Name	Primary
Taylor Landing, City of	P-17-TX-48- HIM1	Construction/rec onstruction of streets	0006		INF_HMID_UN_20- 065-151- C916_TaylorLandin g_SI	Street Improvements		
Rose Hill Acres, City of	P-17-TX-48- HIM1	Construction/rec onstruction of streets	0006		INF_HMID_UN_20- 065-148- C903_RoseHillAcre s_SI	Street Improvements		



Responsible Organization	Grant Number	Activity Type	Project #	RLF	Activity #	Activity Title	PIA Name	Primary
Nome	P-17-TX-48- HIM1	Construction/rec onstruction of streets	0006		INF_HMID_UN_20- 065-027- C092_Nome	Street Improvements		
Vidor	P-17-TX-48- HIM1	Construction/rec onstruction of streets	0006		INF_HMID_UN_20- 065-120- C407_Vidor_SI	Street Improvements		
Lumberton	P-17-TX-48- HIM1	Construction/rec onstruction of streets	0006		INF_HMID_UN_20- 065-069- C195_Lumberton	Street Improvements		
Refugio County	P-17-TX-48- HIM1	Construction/rec onstruction of streets	0006		INF_HMID_UN_20- 065-110- C306_RefugioCount y_SI	Street Improvements		
San Jacinto County	P-17-TX-48- HIM1	Construction/rec onstruction of streets	0006		INF_HMID_UN_20- 065-093- C261_SanJacintoC ounty	Street Improvements		
Bevil Oaks	P-17-TX-48- HIM1	Construction/rec onstruction of streets	0006		INF_HMID_UN_20- 065-147- C902_BevilOaks_SI	Street Improvements		
Jasper County	P-17-TX-48- HIM1	Construction/rec onstruction of streets	0006		INF_HMID_UN_20- 065-013- C049_JasperCounty	Street Improvements		
Matagorda County	P-17-TX-48- HIM1	Construction/rec onstruction of streets	0006		INF_HMID_UN_20- 065-123- C430_MatagordaCo unty_SI	Street Improvements		
China	P-17-TX-48- HIM1	Construction/rec onstruction of streets	0006		INF_HMID_UN_20- 065-049- C156_China	Street Improvements		
Groves	P-17-TX-48- HIM1	Construction/rec onstruction of streets	0006		INF_HMID_UN_20- 065-039- C120_Groves_SI	Street Improvements		
Texas General Land Office	P-17-TX-48- HIM1	Construction/rec onstruction of streets	0006		INE HMID LIN Gra	Infrastructure Grantee Support for Subrecipient HMID UN Street Improvement Activities		Y

Projected BeneficiariesTotalLowModLow/Mod%# of Persons214438.10

Projected Accomplishments
of Linear feet of Public Improvement

6900

Proposed budgets for organizations carrying out Activity:

Responsible OrganizationOrganization TypeProposed BudgetLiberty, County ofLocal Government\$ 99,231.00

Location Description:

Construction shall take place in Liberty County at CR 2319.

Activity Description:

Liberty County shall repair and reconstruct the driving surface, sub-grade, and road base by milling, applying asphalt, and striping of several streets with incidental repairs to roadside ditches located city-wide and shall



complete associated appurtenances. These activities will meet the urgent need national objective.

Environmental Assessment: UNDERWAY

Environmental Reviews: None

Activity Attributes: None

Activity Supporting Documents:

Document HP_SUR_C264_LibertyUN.pdf



Grantee Activity Number: INF_HMID_UN_20-065-098-

C270_AransasCounty_PF

Activity Title: Public Facilities

Activity Type:

Rehabilitation/reconstruction of public facilities

Project Number:

0006

Projected Start Date:

06/23/2020

Project Draw Block by HUD:

Not Blocked

Activity Draw Block by HUD:

Not Blocked

Block Drawdown By Grantee:

Not Blocked

National Objective:

Urgent Need: A community development need having a particular urgency because existing conditions pose a serious and immediate

threat to the health and welfare of the community

Activity Status:

Under Way

Project Title:

Local Infrastructure Program

Projected End Date:

08/31/2026

Project Draw Block Date by HUD:

08/18/2026 by Steven Edwards

Activity Draw Block Date by HUD:

Total Budget:

Grant Number Total Budget Most Impacted and Distressed Budget

B-17-DM-48-0001 \$ 7,562,212.38 \$ 7,562,212.38

B-18-DP-48-0001 \$ 0.00 \$ 0.00

<u>Total:</u> **\$ 7,562,212.38 \$ 7,562,212.38**

Other Funds: \$ 0.00

Total: \$ 7,562,212.38

Benefit Report Type:

Area Benefit (Survey)

Responsible Organization	Grant Number	Activity Type	Project #	RLF	Activity #	Activity Title	PIA Name	Primary
Hardin, County of	P-17-TX-48- HIM1	Rehabilitation/re construction of public facilities	0006		INF_HMID_UN_20- 065-145- C857_HardinCounty _PF	Public Facilities		
CALHOUN COUNTY	P-17-TX-48- HIM1	Rehabilitation/re construction of public facilities	0006		INF_HMID_UN_20- 065-064- C182_CalhounCoun ty_PF	Public Facilities		



Responsible Organization	Grant Number	Activity Type	Project #	RLF	Activity #	Activity Title	PIA Name	Primary
Refugio County	P-17-TX-48- HIM1	Rehabilitation/re construction of public facilities	0006		INF_HMID_UN_20- 065-110- C306_RefugioCount y_PF	Public Facilities		
Orange	P-17-TX-48- HIM1	Rehabilitation/re construction of public facilities	0006		INF_HMID_UN_20- 065-140- C594_Orange_PF	Public Facilities		
Texas General Land Office	P-17-TX-48- HIM1	Rehabilitation/re construction of public facilities	0006			Infrastructure Grantee Support for Subrecipient HMID UN Public Facilities Activities		Y

 Projected Beneficiaries
 Total
 Low
 Mod
 Low/Mod%

 # of Persons
 23835
 6630
 4160
 45.27

Total

Projected Accomplishments

of Elevated Structures

of public facilities 3

Proposed budgets for organizations carrying out Activity:

Responsible Organization Organization Type Proposed Budget

Aransas, County Of Local Government \$7,562,212.38

Location Description:

Construction shall take place in Aransas County at Rockport VFD Radio Tower, Rockport, Rockport Center for the Arts Parking, and Downtown Anchor Public Areas.

Activity Description:

Aransas County shall construct a radio tower; install foundation, grounding, and tower communications equipment; and complete associated appurtenances. Construct and install underground water, sewer, and gas lines; install storm drains, traffic controls, and light poles; provide street repairs; construct parking lot improvements, including curb, gutter, and sidewalks; construct a public meeting room and public bathrooms; install signage, landscaping, and irrigation systems; relocate gas mains, drainage pipes, and inlets; and complete all associated appurtenances. These activities meet the urgent need national objective.

Environmental Assessment: UNDERWAY

Environmental Reviews: None

Activity Attributes: None

Activity Supporting Documents:



Environmental Reviews: None	vironmental Reviews:	None
------------------------------------	----------------------	------

Document HP_LMISD_C270_AransasCo.pdf



Grantee Activity Number: INF HMID UN 20-065-106-C288 Pearland

Activity Title: Flood and Drainage Facilities

Activity Type:

Rehabilitation/reconstruction of a public improvement

Project Number:

0006

Projected Start Date:

04/26/2020

Project Draw Block by HUD:

Not Blocked

Activity Draw Block by HUD:

Not Blocked

Block Drawdown By Grantee:

Not Blocked

National Objective:

Urgent Need: A community development need having a particular urgency because existing conditions pose a serious and immediate

threat to the health and welfare of the community

Activity Status:

Under Way

Project Title:

Local Infrastructure Program

Projected End Date:

08/31/2026

Project Draw Block Date by HUD:

08/18/2026 by Steven Edwards

Activity Draw Block Date by HUD:

Total Budget:

Most Impacted and Distressed Budget Grant Number Total Budget

B-17-DM-48-0001 \$ 299,993.00 \$ 299,993.00

B-18-DP-48-0001 \$ 0.00 \$ 0.00

Total: \$ 299,993.00 \$ 299,993.00

Other Funds: \$ 0.00

Total: \$ 299,993.00

Benefit Report Type:

Area Benefit (Census)

Responsible Organization	Grant Number	Activity Type	Project #	RLF	Activity #	Activity Title	PIA Name	Primary
Nederland, City of	P-17-TX-48- HIM1	Rehabilitation/re construction of a public improvement			INF_HMID_UN_20- 065-149- C905_Nederland_F &D	Flood and		
PORTLAND, CITY OF	P-17-TX-48- HIM1	Rehabilitation/re construction of a public improvement			INF_HMID_UN_20- 065-129- C440_Portland	Flood and Drainage		



Responsible Organization	Grant Number	Activity Type	Project #	RLF	Activity #	Activity Title	PIA Name	Primary
CORPUS CHRISTI, CITY OF	P-17-TX-48- HIM1	Rehabilitation/re construction of a public improvement	0006		INF_HMID_UN_20- 065-133- C445_CorpusChristi	Flood and Drainage		
Orange, County of	P-17-TX-48- HIM1	Rehabilitation/re construction of a public improvement	0006		INF_HMID_UN_20- 065-150- C911_OrangeCount y_F&D	Flood and Drainage Facilities		
Simonton, City of	P-17-TX-48- HIM1	Rehabilitation/re construction of a public improvement	0006		INF_HMID_UN_20- 065-131- C442_Simonton	Flood and Drainage		
Colorado, County of	P-17-TX-48- HIM1	Rehabilitation/re construction of a public improvement	0006		INF_HMID_UN_20- 065-079- C231_ColoradoCou nty	Flood and Drainage Facilities		
Wharton, County of	P-17-TX-48- HIM1	Rehabilitation/re construction of a public improvement	0006		INF_HMID_UN_20- 065-107- C294_WhartonCoun ty_F&D	Flood and Drainage Facilities		
Pine Forest	P-17-TX-48- HIM1	Rehabilitation/re construction of a public improvement	0006		INF_HMID_UN_20- 065-154- C933_PineForest_F &D	Flood and Drainage		
City of Friendswood	P-17-TX-48- HIM1	Rehabilitation/re construction of a public improvement	0006		INF_HMID_UN_20- 065-134- C451_Friendswood	Flood and Drainage		
Jefferson County	P-17-TX-48- HIM1	Rehabilitation/re construction of a public improvement	0006		INF_HMID_UN_20- 065-121- C408_JeffersonCou nty_F&D	Flood and Drainage		
League City	P-17-TX-48- HIM1	Rehabilitation/re construction of a public improvement	0006		INF_HMID_UN_20- 065-141- C780_LeagueCity_ F&D	Flood and Drainage		
Port Aransas	P-17-TX-48- HIM1	Rehabilitation/re construction of a public improvement	0006		INF_HMID_UN_20- 065-143- C811_PortAransas_ F&D	Flood and Drainage		
Rockport	P-17-TX-48- HIM1	Rehabilitation/re construction of a public improvement	0006		INF_HMID_UN_20- 065-090- C252_Rockport	Flood and Drainage Facilities		
Orange	P-17-TX-48- HIM1	Rehabilitation/re construction of a public improvement	0006		INF_HMID_UN_20- 065-140- C594_Orange_F&D	Flood and Drainage		
Victoria County	P-17-TX-48- HIM1	Rehabilitation/re construction of a public improvement	0006		INF_HMID_UN_20- 065-094- C262_VictoriaCount y_F&D	Flood and Drainage Facilities		
Dickinson	P-17-TX-48- HIM1	Rehabilitation/re construction of a public improvement	0006		INF_HMID_UN_20- 065-029- C096_Dickinson	Flood and Drainage Facilities		
Dayton	P-17-TX-48- HIM1	Rehabilitation/re construction of a public improvement	0006		INF_HMID_UN_20- 065-126- C437_Dayton	Flood and Drainage Facilities		
Bridge City	P-17-TX-48- HIM1	Rehabilitation/re construction of a public improvement	0006		INF_HMID_UN_20- 065-153- C929_BridgeCity_F &D	Flood and Drainage Facilities		
Aransas Pass	P-17-TX-48- HIM1	Rehabilitation/re construction of a public improvement	0006		INF_HMID_UN_20- 065-109- C303_AransasPass F&D	Flood and Drainage Facilities		
Texas General Land Office	P-17-TX-48- HIM1	Rehabilitation/re construction of a public	0006		INF_HMID_UN_Gra nteeSupport[H5b]_F &D			Y



Responsible Organization	Grant Number	Activity Type	Project #	RLF	Activity #	Activity Title	PIA Name	Primary
Texas General Land Office	P-17-TX-48- HIM1	improvement	0006		INF_HMID_UN_Gra nteeSupport[H5b]_F &D			Y

 Projected Beneficiaries
 Total
 Low
 Mod
 Low/Mod%

 # of Persons
 1215
 255
 115
 30.45

Total

Projected Accomplishments

of Targeted Section 3 Labor Hours

of Section 3 Labor Hours

of Total Labor Hours

of Elevated Structures

Activity funds eligible for DREF (Ike Only)

of cable feet of public utility

of Linear miles of Public Improvement

of Linear feet of Public Improvement 1934

LMI%: 30.45

Proposed budgets for organizations carrying out Activity:

Responsible Organization Organization Type Proposed Budget

PEARLAND, CITY OF Local Government \$ 299,993.00

Location Description:

Construction shall take place in the City of Pearland at Woody Road/Mimosa Acres.

Activity Description:

The City of Pearland shall replace storm sewer culverts, regrade roadside ditches, install outfall ditches with associated pavement repair, and complete associated appurtenances. These activities will meet the urgent need national objective.

Environmental Assessment: UNDERWAY

Environmental Reviews: None

Activity Attributes: None

Activity Supporting Documents: None



Grantee Activity Number: INF HMID UN 20-065-107-

C294 WhartonCounty F&D

Activity Title: Flood and Drainage Facilities

Activity Type:

Rehabilitation/reconstruction of a public improvement

Project Number:

0006

Projected Start Date:

04/29/2020

Project Draw Block by HUD:

Not Blocked

Activity Draw Block by HUD:

Not Blocked

Block Drawdown By Grantee:

Not Blocked

National Objective:

Urgent Need: A community development need having a particular urgency because existing conditions pose a serious and immediate

threat to the health and welfare of the community

Activity Status:

Under Way

Project Title:

Local Infrastructure Program

Projected End Date:

10/31/2026

Project Draw Block Date by HUD:

08/18/2026 by Steven Edwards

Activity Draw Block Date by HUD:

Total Budget:

Grant Number Total Budget Most Impacted and Distressed Budget

B-17-DM-48-0001 \$ 274,984.00 \$ 274,984.00

B-18-DP-48-0001 \$ 0.00 \$ 0.00

\$ 274,984.00 \$ 274,984.00 Total:

Other Funds: \$ 0.00

Total: \$ 274,984.00

Benefit Report Type:

Area Benefit (Survey)

Responsible Organization	Grant Number	Activity Type	Project #	RLF	Activity #	Activity Title	PIA Name	Primary
Nederland, City of	P-17-TX-48- HIM1	Rehabilitation/re construction of a public improvement			INF_HMID_UN_20- 065-149- C905_Nederland_F &D	Flood and		
PORTLAND, CITY OF	P-17-TX-48- HIM1	Rehabilitation/re construction of a public improvement			INF_HMID_UN_20- 065-129- C440_Portland	Flood and Drainage		



Responsible Organization	Grant Number	Activity Type	Project #	RLF	Activity #	Activity Title	PIA Name	Primary
CORPUS CHRISTI, CITY OF	P-17-TX-48- HIM1	Rehabilitation/re construction of a public improvement	0006		INF_HMID_UN_20- 065-133- C445_CorpusChristi	Flood and Drainage		
Orange, County of	P-17-TX-48- HIM1	Rehabilitation/re construction of a public improvement	0006		INF_HMID_UN_20- 065-150- C911_OrangeCount y_F&D	Flood and Drainage Facilities		
Simonton, City of	P-17-TX-48- HIM1	Rehabilitation/re construction of a public improvement	0006		INF_HMID_UN_20- 065-131- C442_Simonton	Flood and Drainage		
Colorado, County of	P-17-TX-48- HIM1	Rehabilitation/re construction of a public improvement	0006		INF_HMID_UN_20- 065-079- C231_ColoradoCou nty	Flood and Drainage Facilities		
PEARLAND, CITY OF	P-17-TX-48- HIM1	Rehabilitation/re construction of a public improvement	0006		INF_HMID_UN_20- 065-106- C288_Pearland	Flood and Drainage Facilities		
Pine Forest	P-17-TX-48- HIM1	Rehabilitation/re construction of a public improvement	0006		INF_HMID_UN_20- 065-154- C933_PineForest_F &D	Flood and Drainage		
City of Friendswood	P-17-TX-48- HIM1	Rehabilitation/re construction of a public improvement	0006		INF_HMID_UN_20- 065-134- C451_Friendswood	Flood and Drainage		
Jefferson County	P-17-TX-48- HIM1	Rehabilitation/re construction of a public improvement	0006		INF_HMID_UN_20- 065-121- C408_JeffersonCou nty_F&D	Flood and Drainage		
League City	P-17-TX-48- HIM1	Rehabilitation/re construction of a public improvement	0006		INF_HMID_UN_20- 065-141- C780_LeagueCity_ F&D	Flood and Drainage		
Port Aransas	P-17-TX-48- HIM1	Rehabilitation/re construction of a public improvement	0006		INF_HMID_UN_20- 065-143- C811_PortAransas_ F&D	Flood and Drainage		
Rockport	P-17-TX-48- HIM1	Rehabilitation/re construction of a public improvement	0006		INF_HMID_UN_20- 065-090- C252_Rockport	Flood and Drainage Facilities		
Orange	P-17-TX-48- HIM1	Rehabilitation/re construction of a public improvement	0006		INF_HMID_UN_20- 065-140- C594_Orange_F&D	Flood and Drainage		
Victoria County	P-17-TX-48- HIM1	Rehabilitation/re construction of a public improvement	0006		INF_HMID_UN_20- 065-094- C262_VictoriaCount y_F&D	Flood and Drainage Facilities		
Dickinson	P-17-TX-48- HIM1	Rehabilitation/re construction of a public improvement	0006		INF_HMID_UN_20- 065-029- C096_Dickinson	Flood and Drainage Facilities		
Dayton	P-17-TX-48- HIM1	Rehabilitation/re construction of a public improvement	0006		INF_HMID_UN_20- 065-126- C437_Dayton	Flood and Drainage Facilities		
Bridge City	P-17-TX-48- HIM1	Rehabilitation/re construction of a public improvement	0006		INF_HMID_UN_20- 065-153- C929_BridgeCity_F &D	Flood and Drainage Facilities		
Aransas Pass	P-17-TX-48- HIM1	Rehabilitation/re construction of a public improvement	0006		INF_HMID_UN_20- 065-109- C303_AransasPass F&D	Flood and Drainage Facilities		
Texas General Land Office	P-17-TX-48- HIM1	Rehabilitation/re construction of a public	0006		INF_HMID_UN_Gra nteeSupport[H5b]_F &D			Y



Responsible Organization	Grant Number	Activity Type	Project #	RLF	Activity #	Activity Title	PIA Name	Primary
Texas General Land Office	P-17-TX-48- HIM1	improvement	0006	1	INF_HMID_UN_Gra nteeSupport[H5b]_F &D			Y

Projected BeneficiariesTotalLowModLow/Mod%# of Persons132322946.21

Projected Accomplishments Total

of Elevated Structures

of Linear feet of Public Improvement 150

Proposed budgets for organizations carrying out Activity:

Wharton, County of Local Government \$ 274,984.00

Location Description:

Construction shall take place in Wharton County at CR 150/CR 133 and CR 133.

Activity Description:

Wharton County shall widen an existing 4,500-foot-long diversion channel, construct a new 8,000 LF diversion channel, improve existing culvert channels, and complete associated appurtenances. These activities will meet the urgent need national objective.

Environmental Assessment: UNDERWAY

Environmental Reviews: None

Activity Attributes: None

Activity Supporting Documents:

Document HP_SUR_C294_WhartonCountyUN_FD.pdf



Grantee Activity Number: INF_HMID_UN_20-065-107-

C294 WhartonCounty SF

Activity Title: Sewer Facilities

Activity Type:

Construction/reconstruction of water/sewer lines or systems

Project Number:

0006

Projected Start Date:

04/29/2020

Project Draw Block by HUD:

Not Blocked

Activity Draw Block by HUD:

Not Blocked

Block Drawdown By Grantee:

Not Blocked

National Objective:

Urgent Need: A community development need having a particular urgency because existing conditions pose a serious and immediate

threat to the health and welfare of the community

Activity Status:

Under Way

Project Title:

Local Infrastructure Program

Projected End Date:

10/31/2026

Project Draw Block Date by HUD:

08/18/2026 by Steven Edwards

Activity Draw Block Date by HUD:

Total Budget:

Grant Number Total Budget Most Impacted and Distressed Budget

B-17-DM-48-0001 \$ 10,017.80 \$ 10,017.80

B-18-DP-48-0001 \$ 0.00 \$ 0.00

<u>Total:</u> **\$ 10,017.80 \$ 10,017.80**

Other Funds: \$ 0.00

Total: \$ 10,017.80

Benefit Report Type:

Area Benefit (Survey)

Ancillary Activities

None

Projected Beneficiaries

Total

Low Mod

Low/Mod%

of Persons



Proposed budgets for organizations carrying out Activity:

Responsible Organization

Organization Type

Proposed Budget

Wharton, County of

Local Government

\$ 10,017.80

Location Description:

Construction shall take place in Wharton County at Louise WWTP - 300 FM 160.

Activity Description:

Wharton County shall install generators and concrete foundations and shall complete associated appurtenances. These activities will meet the urgent need national objective.

Environmental Assessment: UNDERWAY

Environmental Reviews: None

Activity Attributes: None

Activity Supporting Documents: None



Grantee Activity Number: INF_HMID_UN_20-065-107-

C294_WhartonCounty_WF

Activity Title: Water Facilities

Activity Type:

Construction/reconstruction of water/sewer lines or systems

Project Number:

0006

Projected Start Date:

04/29/2020

Project Draw Block by HUD:

Not Blocked

Activity Draw Block by HUD:

Not Blocked

Block Drawdown By Grantee:

Not Blocked

National Objective:

Urgent Need: A community development need having a particular urgency because existing conditions pose a serious and immediate

threat to the health and welfare of the community

Activity Status:

Under Way

Project Title:

Local Infrastructure Program

Projected End Date:

10/31/2026

Project Draw Block Date by HUD:

08/18/2026 by Steven Edwards

Activity Draw Block Date by HUD:

Total Budget:

Grant Number Total Budget Most Impacted and Distressed Budget

B-17-DM-48-0001 \$ 121,638.07 \$ 121,638.07

B-18-DP-48-0001 \$ 0.00 \$ 0.00

<u>Total:</u> **\$ 121,638.07 \$ 121,638.07**

Other Funds: \$ 0.00

Total: \$ 121,638.07

Benefit Report Type:

Area Benefit (Survey)

Ancillary Activities

None

Projected Beneficiaries Total Low Mod Low/Mod%

Total

1

of Persons 600 140 35 29.17

Projected Accomplishments

of public facilities



Proposed budgets for organizations carrying out Activity:

Responsible Organization

Organization Type

Proposed Budget

Wharton, County of

Local Government

\$ 121,638.07

Location Description:

Construction shall take place in Wharton County at Louise Water Plant #2 - 206 S. Colorado Street. This project constitutes a city-wide benefit to the persons of City of Louise.

Activity Description:

Wharton County shall install a generator and concrete foundation and shall complete associated appurtenances. These activities will meet the urgent need national objective.

Environmental Assessment: UNDERWAY

Environmental Reviews: None

Activity Attributes: None

Activity Supporting Documents:

Document HP_LMISD_C294_WhartonCountyUN_WF.pdf



Grantee Activity Number: INF HMID UN 20-065-109-

C303 AransasPass F&D

Activity Title: Flood and Drainage Facilities

Activity Type:

Rehabilitation/reconstruction of a public improvement

Project Number:

0006

Projected Start Date:

05/01/2020

Project Draw Block by HUD:

Not Blocked

Activity Draw Block by HUD:

Not Blocked

Block Drawdown By Grantee:

Not Blocked

National Objective:

Urgent Need: A community development need having a particular urgency because existing conditions pose a serious and immediate

threat to the health and welfare of the community

Activity Status:

Under Way

Project Title:

Local Infrastructure Program

Projected End Date:

02/28/2028

Project Draw Block Date by HUD:

08/18/2026 by Steven Edwards

Activity Draw Block Date by HUD:

Total Budget:

Grant Number Total Budget Most Impacted and Distressed Budget

B-17-DM-48-0001 \$ 1,365,195.43 \$ 1,365,195.43

B-18-DP-48-0001 \$ 0.00 \$ 0.00

\$ 1,365,195.43 \$ 1,365,195.43 Total:

Other Funds: \$ 0.00

Total: \$ 1,365,195.43

Benefit Report Type:

Area Benefit (Survey)

Responsible Organization	Grant Number	Activity Type	Project #	RLF	Activity #	Activity Title	PIA Name	Primary
Nederland, City of	P-17-TX-48- HIM1	Rehabilitation/re construction of a public improvement			INF_HMID_UN_20- 065-149- C905_Nederland_F &D	Flood and		
PORTLAND, CITY OF	P-17-TX-48- HIM1	Rehabilitation/re construction of a public improvement			INF_HMID_UN_20- 065-129- C440_Portland	Flood and Drainage		



Responsible Organization	Grant Number	Activity Type	Project #	RLF	Activity #	Activity Title	PIA Name	Primary
CORPUS CHRISTI, CITY OF	P-17-TX-48- HIM1	Rehabilitation/re construction of a public improvement	0006		INF_HMID_UN_20- 065-133- C445_CorpusChristi	Flood and Drainage		
Orange, County of	P-17-TX-48- HIM1	Rehabilitation/re construction of a public improvement	0006		INF_HMID_UN_20- 065-150- C911_OrangeCount y_F&D	Flood and Drainage Facilities		
Simonton, City of	P-17-TX-48- HIM1	Rehabilitation/re construction of a public improvement	0006		INF_HMID_UN_20- 065-131- C442_Simonton	Flood and Drainage		
Colorado, County of	P-17-TX-48- HIM1	Rehabilitation/re construction of a public improvement	0006		INF_HMID_UN_20- 065-079- C231_ColoradoCou nty	Flood and Drainage Facilities		
Wharton, County of	P-17-TX-48- HIM1	Rehabilitation/re construction of a public improvement	0006		INF_HMID_UN_20- 065-107- C294_WhartonCoun ty_F&D	Flood and Drainage Facilities		
PEARLAND, CITY OF	P-17-TX-48- HIM1	Rehabilitation/re construction of a public improvement	0006		INF_HMID_UN_20- 065-106- C288_Pearland	Flood and Drainage Facilities		
Pine Forest	P-17-TX-48- HIM1	Rehabilitation/re construction of a public improvement	0006		INF_HMID_UN_20- 065-154- C933_PineForest_F &D	Flood and Drainage		
City of Friendswood	P-17-TX-48- HIM1	Rehabilitation/re construction of a public improvement	0006		INF_HMID_UN_20- 065-134- C451_Friendswood	Flood and Drainage		
Jefferson County	P-17-TX-48- HIM1	Rehabilitation/re construction of a public improvement	0006		INF_HMID_UN_20- 065-121- C408_JeffersonCou nty_F&D	Flood and Drainage		
League City	P-17-TX-48- HIM1	Rehabilitation/re construction of a public improvement	0006		INF_HMID_UN_20- 065-141- C780_LeagueCity_ F&D	Flood and Drainage		
Port Aransas	P-17-TX-48- HIM1	Rehabilitation/re construction of a public improvement	0006		INF_HMID_UN_20- 065-143- C811_PortAransas_ F&D	Flood and Drainage		
Rockport	P-17-TX-48- HIM1	Rehabilitation/re construction of a public improvement	0006		INF_HMID_UN_20- 065-090- C252_Rockport	Flood and Drainage Facilities		
Orange	P-17-TX-48- HIM1	Rehabilitation/re construction of a public improvement	0006		INF_HMID_UN_20- 065-140- C594_Orange_F&D	Flood and Drainage		
Victoria County	P-17-TX-48- HIM1	Rehabilitation/re construction of a public improvement	0006		INF_HMID_UN_20- 065-094- C262_VictoriaCount y_F&D	Flood and Drainage Facilities		
Dickinson	P-17-TX-48- HIM1	Rehabilitation/re construction of a public improvement	0006		INF_HMID_UN_20- 065-029- C096_Dickinson	Flood and Drainage Facilities		
Dayton	P-17-TX-48- HIM1	Rehabilitation/re construction of a public improvement	0006		INF_HMID_UN_20- 065-126- C437_Dayton	Flood and Drainage Facilities		
Bridge City	P-17-TX-48- HIM1	Rehabilitation/re construction of a public improvement	0006		INF_HMID_UN_20- 065-153- C929_BridgeCity_F &D	Flood and Drainage Facilities		
Texas General Land Office	P-17-TX-48- HIM1	Rehabilitation/re construction of a public	0006		INF_HMID_UN_Gra nteeSupport[H5b]_F &D			Y



Responsible Organization	Grant Number	Activity Type	Project #	RLF	Activity #	Activity Title	PIA Name	Primary
Texas General Land Office	P-17-TX-48- HIM1	improvement	0006		INF_HMID_UN_Gra nteeSupport[H5b]_F &D			Y

Projected BeneficiariesTotalLowModLow/Mod%# of Persons71181140.85

Projected Accomplishments Total

of Elevated Structures

of Linear feet of Public Improvement 3625

Proposed budgets for organizations carrying out Activity:

Aransas Pass Local Government \$ 1,365,195.43

Location Description:

Construction shall take place in the City of Aransas Pass at W. Johnson and S. 13th Street.

Activity Description:

The City of Aransas Pass shall replace storm sewer culverts, regrade roadside ditches, install outfall ditches with associated pavement repair, and complete associated appurtenances. These activities will meet the urgent need national objective.

Environmental Assessment: UNDERWAY

Environmental Reviews: None

Activity Attributes: None

Activity Supporting Documents:

Document HP_SUR_C303_AransasPassUN_FD.pdf



Grantee Activity Number: INF HMID UN 20-065-110-

C306 RefugioCounty PF

Activity Title: Public Facilities

Activity Type:

Rehabilitation/reconstruction of public facilities

Project Number:

0006

Projected Start Date:

04/01/2020

Project Draw Block by HUD:

Not Blocked

Activity Draw Block by HUD:

Not Blocked

Block Drawdown By Grantee:

Not Blocked

National Objective:

Urgent Need: A community development need having a particular urgency because existing conditions pose a serious and immediate

threat to the health and welfare of the community

Activity Status:

Under Way

Project Title:

Local Infrastructure Program

Projected End Date:

12/31/2025

Project Draw Block Date by HUD:

08/18/2026 by Steven Edwards

Activity Draw Block Date by HUD:

Total Budget:

Grant Number Total Budget Most Impacted and Distressed Budget

B-17-DM-48-0001 \$ 605,300.00 \$ 605,300.00

B-18-DP-48-0001 \$ 0.00 \$ 0.00

\$ 605,300.00 \$ 605,300.00 Total:

Other Funds: \$ 0.00

Total: \$ 605,300.00

Benefit Report Type:

Area Benefit (Survey)

Responsible Organization	Grant Number	Activity Type	Project #	RLF	Activity #	Activity Title	PIA Name	Primary
Aransas, County Of	P-17-TX-48- HIM1	Rehabilitation/re construction of public facilities	0006		INF_HMID_UN_20- 065-098- C270_AransasCoun ty_PF	Public Facilities		
Hardin, County of	P-17-TX-48- HIM1	Rehabilitation/re construction of public facilities	0006		INF_HMID_UN_20- 065-145- C857_HardinCounty _PF	Public Facilities		



Responsible Organization	Grant Number	Activity Type	Project #	RLF	Activity #	Activity Title	PIA Name	Primary
CALHOUN COUNTY	P-17-TX-48- HIM1	Rehabilitation/re construction of public facilities	0006		INF_HMID_UN_20- 065-064- C182_CalhounCoun ty_PF	Public Facilities		
Orange	P-17-TX-48- HIM1	Rehabilitation/re construction of public facilities	0006		INF_HMID_UN_20- 065-140- C594_Orange_PF	Public Facilities		
Texas General Land Office	P-17-TX-48- HIM1	Rehabilitation/re construction of public facilities	0006		INF_HMID_UN_Gra nteeSupport[H5b]_P F	Infrastructure Grantee Support for Subrecipient HMID UN Public Facilities Activities		Y

 Projected Beneficiaries
 Total
 Low
 Mod
 Low/Mod%

 # of Persons
 7120
 1620
 1100
 38.20

Total

Projected Accomplishments

of Elevated Structures

of public facilities 1

Proposed budgets for organizations carrying out Activity:

Responsible Organization Organization Type Proposed Budget

Refugio County Unknown \$605,300.00

Location Description:

Construction shall take place in Refugio County at the Dispatch Center in the Refugio County Courthouse. This project constitutes a county-wide benefit to the persons of Refugio County.

Activity Description:

Refugio County shall remove and replace exisiting equipment and systems at Dispatch Center located in the Refugio County Courthouse. These activities will meet the urgent need national objective.

Environmental Assessment: UNDERWAY

Environmental Reviews: None

Activity Attributes: None

Activity Supporting Documents:



Environmental Reviews: None

Document HP_LMISD_C306_RefugioCountyUN_PF.pdf



Grantee Activity Number: INF_HMID_UN_20-065-110-

C306_RefugioCounty_SI

Activity Title: Street Improvements

Activity Type:

Construction/reconstruction of streets

Project Number:

0006

Projected Start Date:

04/02/2020

Project Draw Block by HUD:

Not Blocked

Activity Draw Block by HUD:

Not Blocked

Block Drawdown By Grantee:

Not Blocked

National Objective:

Urgent Need: A community development need having a particular urgency because existing conditions pose a serious and immediate

threat to the health and welfare of the community

Activity Status:

Under Way

Project Title:

Local Infrastructure Program

Projected End Date:

12/31/2025

Project Draw Block Date by HUD:

08/18/2026 by Steven Edwards

Activity Draw Block Date by HUD:

Total Budget:

Grant Number Total Budget Most Impacted and Distressed Budget

B-17-DM-48-0001 \$ 1,376,905.25 \$ 1,376,905.25

B-18-DP-48-0001 \$ 0.00 \$ 0.00

<u>Total:</u> **\$ 1,376,905.25 \$ 1,376,905.25**

Other Funds: \$ 0.00

Total: \$ 1,376,905.25

Benefit Report Type:

Area Benefit (Census)

Responsible Organization	Grant Number	Activity Type	Project #	RLF	Activity #	Activity Title	PIA Name	Primary
Taylor Landing, City of	P-17-TX-48- HIM1	Construction/rec onstruction of streets	0006		INF_HMID_UN_20- 065-151- C916_TaylorLandin g_SI	Street Improvements		
Rose Hill Acres, City of	P-17-TX-48- HIM1	Construction/rec onstruction of streets	0006		INF_HMID_UN_20- 065-148- C903_RoseHillAcre s_SI	Street Improvements		



Responsible Organization	Grant Number	Activity Type	Project #	RLF	Activity #	Activity Title	PIA Name	Primary
Nome	P-17-TX-48- HIM1	Construction/rec onstruction of streets	0006		INF_HMID_UN_20- 065-027- C092_Nome	Street Improvements		
Liberty, County of	P-17-TX-48- HIM1	Construction/rec onstruction of streets	0006		INF_HMID_UN_20- 065-095- C264_LibertyCounty	Street Improvements		
Vidor	P-17-TX-48- HIM1	Construction/rec onstruction of streets	0006		INF_HMID_UN_20- 065-120- C407_Vidor_SI	Street Improvements		
Lumberton	P-17-TX-48- HIM1	Construction/rec onstruction of streets	0006		INF_HMID_UN_20- 065-069- C195_Lumberton	Street Improvements		
San Jacinto County	P-17-TX-48- HIM1	Construction/rec onstruction of streets	0006		INF_HMID_UN_20- 065-093- C261_SanJacintoC ounty	Street Improvements		
Bevil Oaks	P-17-TX-48- HIM1	Construction/rec onstruction of streets	0006		INF_HMID_UN_20- 065-147- C902_BevilOaks_SI	Street Improvements		
Jasper County	P-17-TX-48- HIM1	Construction/rec onstruction of streets	0006		INF_HMID_UN_20- 065-013- C049_JasperCounty	Street Improvements		
Matagorda County	P-17-TX-48- HIM1	Construction/rec onstruction of streets	0006		INF_HMID_UN_20- 065-123- C430_MatagordaCo unty_SI	Street Improvements		
China	P-17-TX-48- HIM1	Construction/rec onstruction of streets	0006		INF_HMID_UN_20- 065-049- C156_China	Street Improvements		
Groves	P-17-TX-48- HIM1	Construction/rec onstruction of streets	0006		INF_HMID_UN_20- 065-039- C120_Groves_SI	Street Improvements		
Texas General Land Office	P-17-TX-48- HIM1	Construction/rec onstruction of streets	0006		INE HMID LIN Cro	Infrastructure Grantee Support for Subrecipient HMID UN Street Improvement Activities		Y

Projected Beneficiaries

Total Low Mod Low/Mod%
of Persons

12

0.00

Projected Accomplishments

Total

of Targeted Section 3 Labor Hours

of Section 3 Labor Hours

of Total Labor Hours

Activity funds eligible for DREF (Ike Only)

of Linear miles of Public Improvement

of Linear feet of Public Improvement 33060

LMI%: 31.19

Proposed budgets for organizations carrying out Activity:

Responsible OrganizationOrganization TypeProposed BudgetRefugio CountyUnknown\$ 1,376,905.25



Location Description:

Construction shall take place in Refugio County at Suntide Road, Oakwood Cemetery Road, Toups Road and River Road.

Activity Description:

Refugio County shall repair and reconstruct the driving surface, sub-grade, and road base by milling, installing new compacted base material, installing new geo-grid, and applying asphalt to several streets and roads with incidental repairs to roadside ditches and shall complete associated appurtenances. These activities will meet the urgent need national objective.

Environmental Assessment:	UNDERWAY		
Environmental Reviews:	None		
Activity Attributes:	lone		
Activity Supporting Documents:		None	



Grantee Activity Number: INF_HMID_UN_20-065-114-C313_Gregory

Activity Title: Sewer Facilities

Activity Type:

Construction/reconstruction of water/sewer lines or systems

Project Number:

0006

Projected Start Date:

04/29/2020

Project Draw Block by HUD:

Not Blocked

Activity Draw Block by HUD:

Not Blocked

Block Drawdown By Grantee:

Not Blocked

National Objective:

Urgent Need: A community development need having a particular urgency because existing conditions pose a serious and immediate

threat to the health and welfare of the community

Activity Status:

Under Way

Project Title:

Local Infrastructure Program

Projected End Date:

09/30/2024

Project Draw Block Date by HUD:

08/18/2026 by Steven Edwards

Activity Draw Block Date by HUD:

Total Budget:

Grant Number Total Budget Most Impacted and Distressed Budget

B-17-DM-48-0001 \$ 54,050.00 \$ 54,050.00

B-18-DP-48-0001 \$ 0.00 \$ 0.00

<u>Total:</u> **\$ 54,050.00 \$ 54,050.00**

Other Funds: \$ 0.00

Total: \$ 54,050.00

Benefit Report Type:

Area Benefit (Survey)

Ancillary Activities

None

Projected Beneficiaries Total Low Mod Low/Mod%

of Persons 663 0.00

Projected Accomplishments

of public facilities

1



Proposed budgets for organizations carrying out Activity:

Responsible Organization

Organization Type

Proposed Budget

GREGORY, CITY OF

Local Government

\$ 54,050.00

Location Description:

Installation shall take place in the City of Gregory at North and Liberty Lift Station - North and Liberty Street.

Activity Description:

The City of Gregory shall install 2 emergency backup generators and shall complete associated appurtenances. These activities will meet the urgent need national objective.

Environmental Assessment: UNDERWAY

Environmental Reviews: None

Activity Attributes: None



Grantee Activity Number: INF_HMID_UN_20-065-120-C407_Vidor_SI

Activity Title: Street Improvements

Activity Type:

Construction/reconstruction of streets

Project Number:

0006

Projected Start Date:

06/15/2020

Project Draw Block by HUD:

Not Blocked

Activity Draw Block by HUD:

Not Blocked

Block Drawdown By Grantee:

Not Blocked

National Objective:

Urgent Need: A community development need having a particular urgency because existing conditions pose a serious and immediate threat to the health and welfare of the community

Activity Status:

Under Way

Project Title:

Local Infrastructure Program

Projected End Date:

08/31/2026

Project Draw Block Date by HUD:

08/18/2026 by Steven Edwards

Activity Draw Block Date by HUD:

Total Budget:

Grant Number Total Budget Most Impacted and Distressed Budget

B-17-DM-48-0001 \$ 33,244.50 \$ 33,244.50

B-18-DP-48-0001 \$ 0.00 \$ 0.00

<u>Total:</u> \$ 33,244.50 \$ 33,244.50

Other Funds: \$ 0.00

Total: \$ 33,244.50

Benefit Report Type:

Area Benefit (Census)

Responsible Organization	Grant Number	Activity Type	Project #	RLF	Activity #	Activity Title	PIA Name	Primary
Taylor Landing, City of	P-17-TX-48- HIM1	Construction/rec onstruction of streets	0006		INF_HMID_UN_20- 065-151- C916_TaylorLandin g_SI	Street Improvements		
Rose Hill Acres, City of	P-17-TX-48- HIM1	Construction/rec onstruction of streets	0006		INF_HMID_UN_20- 065-148- C903_RoseHillAcre s_SI	Street		



Nome	of Targeted Section 3				Tota	1		
Nome		ehmante					125	20.00
Nome	•	ies						Low/Mod%
Nome			onstruction of	0006		Grantee Suppor for Subrecipien HMID UN Stree Improvement	t	Y
Nome	Groves		onstruction of	0006	065-039-	Improvements		
Nome	China		onstruction of	0006	INF_HMID_UN_20 065-049- C156_China	Improvements		
Nome HIM1 onstruction of streets on struction of stree	Matagorda County		onstruction of	0006	065-123- C430_Matagorda0	Street		
Nome HIM1 onstruction of streets 0006	Jasper County		onstruction of	0006	065-013- C049_JasperCour	Street ty Improvements		
Nome P-17-1X-48-HIM1 onstruction of streets onstruction of onstruction of streets onstruction of onstruction of streets onstruction of onstruction of onstruction of streets onstruction of onstruction onstr	Bevil Oaks		onstruction of	0006	065-147-	Street		
Nome P-17-TX-48-HIM1 onstruction of streets onstruction of street onstruction of streets onstruction of onstruction onstruction onstruction of onstruction of onstruction on	San Jacinto County		onstruction of	0006	065-093- C261_SanJacinto ounty	Street C Improvements		
Nome P-17-1X-48-HIM1 onstruction of streets onstruction on streets onstruction on streets on the street onstruction of streets on the street onstruction of streets on the street on t	Refugio County		onstruction of	0006	065-110- C306_RefugioCou	Street		
Nome	Lumberton		onstruction of	0006	065-069- C195_Lumbertor	Improvements		
Nome P-17-1X-48- onstruction of streets onstruction of Street Improvements	Liberty, County of		onstruction of	0006	065-095-	Street		
	Nome			0006	C092_Nome	Improvements		

Activity Title

Primary

PIA Name

Proposed budgets for organizations carrying out Activity:

Activity Type

Project #

RLF

Activity #

Grant

Number

Responsible

Organization

Responsible Organization Organization Type Proposed Budget Vidor Unknown \$ 33,244.50

191

LMI%:

of Total Labor Hours

Activity funds eligible for DREF (Ike Only) # of Linear miles of Public Improvement # of Linear feet of Public Improvement

20

	_	
I ACSTIAN	DACC	'rintion'
Location	I Desc	,,,,,,,,,,,,,,,,,,,,,,,,,,,,,,,,,,,,,,,

Construction shall take place the City of Vidor at Avery Street.

Activity Description:

The City of Vidor shall conduct roadway improvements by reconstructing the driving surface, subgrade, road base milling, applying asphalt, reconstructing manholes, and striping of several streets and shall complete all associated appurtenances. Subrecipient shall also replace and install concrete bridges with slope paving and rip rap and shall complete all associated appurtenances. These activities will meet the urgent need national objective.

Environmental Assessment:	UNDERWAY		
Environmental Reviews:	None		
Activity Attributes:	lone		
Activity Supporting Documents:		None	



Grantee Activity Number: INF_HMID_UN_20-065-121-

C408 JeffersonCounty F&D

Activity Title: Flood and Drainage

Activity Type:

Rehabilitation/reconstruction of a public improvement

Project Number:

0006

Projected Start Date:

05/28/2020

Project Draw Block by HUD:

Not Blocked

Activity Draw Block by HUD:

Not Blocked

Block Drawdown By Grantee:

Not Blocked

National Objective:

Urgent Need: A community development need having a particular urgency because existing conditions pose a serious and immediate

threat to the health and welfare of the community

Activity Status:

Under Way

Project Title:

Local Infrastructure Program

Projected End Date:

06/30/2026

Project Draw Block Date by HUD:

08/18/2026 by Steven Edwards

Activity Draw Block Date by HUD:

Total Budget:

Grant Number Total Budget Most Impacted and Distressed Budget

B-17-DM-48-0001 \$ 1,219,000.00 \$ 1,219,000.00

B-18-DP-48-0001 \$ 0.00 \$ 0.00

<u>Total:</u> **\$ 1,219,000.00 \$ 1,219,000.00**

Other Funds: \$ 0.00

Total: \$ 1,219,000.00

Benefit Report Type:

Area Benefit (Census)

Responsible Organization	Grant Number	Activity Type	Project #	RLF	Activity #	Activity Title	PIA Name	Primary
Nederland, City of	P-17-TX-48- HIM1	Rehabilitation/re construction of a public improvement			INF_HMID_UN_20- 065-149- C905_Nederland_F &D	Flood and		
PORTLAND, CITY OF	P-17-TX-48- HIM1	Rehabilitation/re construction of a public improvement			INF_HMID_UN_20- 065-129- C440_Portland	Flood and Drainage		



Responsible Organization	Grant Number	Activity Type	Project #	RLF	Activity #	Activity Title	PIA Name	Primary
CORPUS CHRISTI, CITY OF	P-17-TX-48- HIM1	Rehabilitation/re construction of a public improvement	0006		INF_HMID_UN_20- 065-133- C445_CorpusChristi	Flood and Drainage		
Orange, County of	P-17-TX-48- HIM1	Rehabilitation/re construction of a public improvement	0006		INF_HMID_UN_20- 065-150- C911_OrangeCount y_F&D	Flood and Drainage Facilities		
Simonton, City of	P-17-TX-48- HIM1	Rehabilitation/re construction of a public improvement	0006		INF_HMID_UN_20- 065-131- C442_Simonton	Flood and Drainage		
Colorado, County of	P-17-TX-48- HIM1	Rehabilitation/re construction of a public improvement	0006		INF_HMID_UN_20- 065-079- C231_ColoradoCou nty	Flood and Drainage Facilities		
Wharton, County of	P-17-TX-48- HIM1	Rehabilitation/re construction of a public improvement	0006		INF_HMID_UN_20- 065-107- C294_WhartonCoun ty_F&D	Flood and Drainage Facilities		
PEARLAND, CITY OF	P-17-TX-48- HIM1	Rehabilitation/re construction of a public improvement	0006		INF_HMID_UN_20- 065-106- C288_Pearland	Flood and Drainage Facilities		
Pine Forest	P-17-TX-48- HIM1	Rehabilitation/re construction of a public improvement	0006		INF_HMID_UN_20- 065-154- C933_PineForest_F &D	Flood and Drainage		
City of Friendswood	P-17-TX-48- HIM1	Rehabilitation/re construction of a public improvement	0006		INF_HMID_UN_20- 065-134- C451_Friendswood	Flood and Drainage		
League City	P-17-TX-48- HIM1	Rehabilitation/re construction of a public improvement	0006		INF_HMID_UN_20- 065-141- C780_LeagueCity_ F&D	Flood and Drainage		
Port Aransas	P-17-TX-48- HIM1	Rehabilitation/re construction of a public improvement	0006		INF_HMID_UN_20- 065-143- C811_PortAransas_ F&D	Flood and Drainage		
Rockport	P-17-TX-48- HIM1	Rehabilitation/re construction of a public improvement	0006		INF_HMID_UN_20- 065-090- C252_Rockport	Flood and Drainage Facilities		
Orange	P-17-TX-48- HIM1	Rehabilitation/re construction of a public improvement	0006		INF_HMID_UN_20- 065-140- C594_Orange_F&D	Flood and Drainage		
Victoria County	P-17-TX-48- HIM1	Rehabilitation/re construction of a public improvement	0006		INF_HMID_UN_20- 065-094- C262_VictoriaCount y_F&D	Flood and Drainage Facilities		
Dickinson	P-17-TX-48- HIM1	Rehabilitation/re construction of a public improvement	0006		INF_HMID_UN_20- 065-029- C096_Dickinson	Flood and Drainage Facilities		
Dayton	P-17-TX-48- HIM1	Rehabilitation/re construction of a public improvement	0006		INF_HMID_UN_20- 065-126- C437_Dayton	Flood and Drainage Facilities		
Bridge City	P-17-TX-48- HIM1	Rehabilitation/re construction of a public improvement	0006		INF_HMID_UN_20- 065-153- C929_BridgeCity_F &D	Flood and Drainage Facilities		
Aransas Pass	P-17-TX-48- HIM1	Rehabilitation/re construction of a public improvement	0006		INF_HMID_UN_20- 065-109- C303_AransasPass _F&D	Flood and Drainage Facilities		
Texas General Land Office	P-17-TX-48- HIM1	Rehabilitation/re construction of a public	0006		INF_HMID_UN_Gra nteeSupport[H5b]_F &D			Y



Responsible Organization	Grant Number	Activity Type	Project #	RLF	Activity #	Activity Title	PIA Name	Primary
Texas General Land Office	P-17-TX-48- HIM1	improvement	0006	1	INF_HMID_UN_Gra nteeSupport[H5b]_F &D			Y

 Projected Beneficiaries
 Total
 Low
 Mod
 Low/Mod%

 # of Persons
 12615
 2965
 1430
 34.84

Projected Accomplishments Total

of Elevated Structures

LMI%: 34.84

Proposed budgets for organizations carrying out Activity:

Responsible Organization Organization Type Proposed Budget

Jefferson County Unknown \$1,219,000.00

Location Description:

Construction shall take place in Jefferson County at Crane Bayou.

Activity Description:

Jefferson County shall increase the capacity of existing ditches and crossings; reconstruct and elevate a bridge; replace culverts; reconstruct existing ditches; add concrete lining; provide fill; complete embankment work; install transfer switches, tanks, two generators, SCADA, and electrical components; construct generator housing; and complete associated appurtenances. These activities will meet the urgent need national objective.

Environmental Assessment: UNDERWAY

Environmental Reviews: None

Activity Attributes: None



Grantee Activity Number: INF_HMID_UN_20-065-123-

C430_MatagordaCounty_SI

Activity Title: Street Improvements

Activity Type:

Construction/reconstruction of streets

Project Number:

0006

Projected Start Date:

06/10/2020

Project Draw Block by HUD:

Not Blocked

Activity Draw Block by HUD:

Not Blocked

Block Drawdown By Grantee:

Not Blocked

National Objective:

Urgent Need: A community development need having a particular urgency because existing conditions pose a serious and immediate

threat to the health and welfare of the community

Activity Status:

Under Way

Project Title:

Local Infrastructure Program

Projected End Date:

02/28/2027

Project Draw Block Date by HUD:

08/18/2026 by Steven Edwards

Activity Draw Block Date by HUD:

Total Budget:

Grant Number Total Budget Most Impacted and Distressed Budget

B-17-DM-48-0001 \$ 127,554.54 \$ 127,554.54

B-18-DP-48-0001 \$ 0.00 \$ 0.00

<u>Total:</u> **\$ 127,554.54 \$ 127,554.54**

Other Funds: \$ 0.00

Total: \$ 127,554.54

Benefit Report Type:

Area Benefit (Survey)

Responsible Organization	Grant Number	Activity Type	Project #	RLF	Activity #	Activity Title	PIA Name	Primary
Taylor Landing, City of	P-17-TX-48- HIM1	Construction/rec onstruction of streets	0006		INF_HMID_UN_20- 065-151- C916_TaylorLandin g_SI	Street		
Rose Hill Acres, City of	P-17-TX-48- HIM1	Construction/rec onstruction of streets	0006		INF_HMID_UN_20- 065-148- C903_RoseHillAcre s_SI	Street Improvements		



Responsible Organization	Grant Number	Activity Type	Project #	RLF	Activity #	Activity Title	PIA Name	Primary
Nome	P-17-TX-48- HIM1	Construction/rec onstruction of streets	0006		INF_HMID_UN_20- 065-027- C092_Nome	Street Improvements		
Liberty, County of	P-17-TX-48- HIM1	Construction/rec onstruction of streets	0006		INF_HMID_UN_20- 065-095- C264_LibertyCounty	Street Improvements		
Vidor	P-17-TX-48- HIM1	Construction/rec onstruction of streets	0006		INF_HMID_UN_20- 065-120- C407_Vidor_SI	Street Improvements		
Lumberton	P-17-TX-48- HIM1	Construction/rec onstruction of streets	0006		INF_HMID_UN_20- 065-069- C195_Lumberton	Street Improvements		
Refugio County	P-17-TX-48- HIM1	Construction/rec onstruction of streets	0006		INF_HMID_UN_20- 065-110- C306_RefugioCount y_SI	Street Improvements		
San Jacinto County	P-17-TX-48- HIM1	Construction/rec onstruction of streets	0006		INF_HMID_UN_20- 065-093- C261_SanJacintoC ounty	Street Improvements		
Bevil Oaks	P-17-TX-48- HIM1	Construction/rec onstruction of streets	0006		INF_HMID_UN_20- 065-147- C902_BevilOaks_SI	Street Improvements		
Jasper County	P-17-TX-48- HIM1	Construction/rec onstruction of streets	0006		INF_HMID_UN_20- 065-013- C049_JasperCounty	Street Improvements		
China	P-17-TX-48- HIM1	Construction/rec onstruction of streets	0006		INF_HMID_UN_20- 065-049- C156_China	Street Improvements		
Groves	P-17-TX-48- HIM1	Construction/rec onstruction of streets	0006		INF_HMID_UN_20- 065-039- C120_Groves_SI	Street Improvements		
Texas General Land Office	P-17-TX-48- HIM1	Construction/rec onstruction of streets	0006		INF_HMID_UN_Gra nteeSupport[H5b]_S I	Infrastructure Grantee Support for Subrecipient HMID UN Street Improvement Activities		Y

Projected BeneficiariesTotalLowModLow/Mod%# of Persons234397950.43

Proposed budgets for organizations carrying out Activity:

Responsible OrganizationOrganization TypeProposed BudgetMatagorda CountyUnknown\$ 127,554.54

Location Description:

Construction shall take place in Matagorda County in the City of Sargent at Carancahua Street Bridge.

Activity Description:

Matagorda County shall remove existing bridge pilings, install sheet piling for bridge abutments, install a concrete bridge, and complete all associated appurtenances. These activities will meet the urgent need national objective.



Environmental Assessment: UNDERWAY

Environmental Reviews: None

Activity Attributes: None

Activity Supporting Documents:

Document HP_SUR_C430_MatagordaCountyUN_SI.pdf



Grantee Activity Number: INF_HMID_UN_20-065-125-

C436 WoodbranchVillage

Activity Title: Water Facilities

Activity Type:

Construction/reconstruction of water/sewer lines or systems

Project Number:

0006

Projected Start Date:

06/09/2020

Project Draw Block by HUD:

Not Blocked

Activity Draw Block by HUD:

Not Blocked

Block Drawdown By Grantee:

Not Blocked

National Objective:

Urgent Need: A community development need having a particular urgency because existing conditions pose a serious and immediate

threat to the health and welfare of the community

Activity Status:

Under Way

Project Title:

Local Infrastructure Program

Projected End Date:

09/30/2024

Project Draw Block Date by HUD:

08/18/2026 by Steven Edwards

Activity Draw Block Date by HUD:

Total Budget:

Grant Number Total Budget Most Impacted and Distressed Budget

B-17-DM-48-0001 \$ 250,753.00 \$ 250,753.00

B-18-DP-48-0001 \$ 0.00 \$ 0.00

<u>Total:</u> **\$250,753.00 \$250,753.00**

Other Funds: \$ 0.00

Total: \$ 250,753.00

Benefit Report Type:

Area Benefit (Survey)

Ancillary Activities

None

Projected Beneficiaries Total Low Mod Low/Mod%

1

of Persons 1430 230 225 31.82

Projected Accomplishments Total

of public facilities



Proposed budgets for organizations carrying out Activity:

Responsible Organization

Organization Type

Proposed Budget

WOODBRANCH VILLAGE, CITY HALL

Local Government

\$ 250,753.00

Location Description:

Construction shall take place at the City of Woodbranch Village at Wood Branch Village Water Treatment Facility - 58 Well Branch Blvd. This project constitutes a city-wide benefit to the persons of City of Woodbranch Village.

Activity Description:

The City of Woodbranch Village shall install a new generator and shall complete all associated appurtenances. These activities will meet the urgent need national objective.

Environmental Assessment: UNDERWAY

Environmental Reviews: None

Activity Attributes: None

Activity Supporting Documents:

Document HP_LMISD_C436_WoodbranchVillageUN.pdf



Grantee Activity Number: INF_HMID_UN_20-065-126-C437_Dayton

Activity Title: Flood and Drainage Facilities

Activity Type:

Rehabilitation/reconstruction of a public improvement

Project Number:

0006

Projected Start Date:

06/05/2020

Project Draw Block by HUD:

Not Blocked

Activity Draw Block by HUD:

Not Blocked

Block Drawdown By Grantee:

Not Blocked

National Objective:

Urgent Need: A community development need having a particular urgency because existing conditions pose a serious and immediate

threat to the health and welfare of the community

Activity Status:

Under Way

Project Title:

Local Infrastructure Program

Projected End Date:

04/30/2025

Project Draw Block Date by HUD:

08/18/2026 by Steven Edwards

Activity Draw Block Date by HUD:

Total Budget:

Grant Number Total Budget Most Impacted and Distressed Budget

B-17-DM-48-0001 \$ 499,473.00 \$ 499,473.00

B-18-DP-48-0001 \$ 0.00 \$ 0.00

<u>Total:</u> **\$499,473.00 \$499,473.00**

Other Funds: \$ 0.00

Total: \$ 499,473.00

Benefit Report Type:

Area Benefit (Census)

Responsible Organization	Grant Number	Activity Type	Project #	RLF	Activity #	Activity Title	PIA Name	Primary
Nederland, City of	P-17-TX-48- HIM1	Rehabilitation/re construction of a public improvement			INF_HMID_UN_20- 065-149- C905_Nederland_F &D	Flood and Drainage		
PORTLAND, CITY OF	P-17-TX-48- HIM1	Rehabilitation/re construction of a public improvement			INF_HMID_UN_20- 065-129- C440_Portland	Flood and Drainage		



Responsible Organization	Grant Number	Activity Type	Project #	RLF	Activity #	Activity Title	PIA Name	Primary
CORPUS CHRISTI, CITY OF	P-17-TX-48- HIM1	Rehabilitation/re construction of a public improvement	0006		INF_HMID_UN_20- 065-133- C445_CorpusChristi	Flood and Drainage		
Orange, County of	P-17-TX-48- HIM1	Rehabilitation/re construction of a public improvement	0006		INF_HMID_UN_20- 065-150- C911_OrangeCount y_F&D	Flood and Drainage Facilities		
Simonton, City of	P-17-TX-48- HIM1	Rehabilitation/re construction of a public improvement	0006		INF_HMID_UN_20- 065-131- C442_Simonton	Flood and Drainage		
Colorado, County of	P-17-TX-48- HIM1	Rehabilitation/re construction of a public improvement	0006		INF_HMID_UN_20- 065-079- C231_ColoradoCou nty	Flood and Drainage Facilities		
Wharton, County of	P-17-TX-48- HIM1	Rehabilitation/re construction of a public improvement	0006		INF_HMID_UN_20- 065-107- C294_WhartonCoun ty_F&D	Flood and Drainage Facilities		
PEARLAND, CITY OF	P-17-TX-48- HIM1	Rehabilitation/re construction of a public improvement	0006		INF_HMID_UN_20- 065-106- C288_Pearland	Flood and Drainage Facilities		
Pine Forest	P-17-TX-48- HIM1	Rehabilitation/re construction of a public improvement	0006		INF_HMID_UN_20- 065-154- C933_PineForest_F &D	Flood and Drainage		
City of Friendswood	P-17-TX-48- HIM1	Rehabilitation/re construction of a public improvement	0006		INF_HMID_UN_20- 065-134- C451_Friendswood	Flood and Drainage		
Jefferson County	P-17-TX-48- HIM1	Rehabilitation/re construction of a public improvement	0006		INF_HMID_UN_20- 065-121- C408_JeffersonCou nty_F&D	Flood and Drainage		
League City	P-17-TX-48- HIM1	Rehabilitation/re construction of a public improvement	0006		INF_HMID_UN_20- 065-141- C780_LeagueCity_ F&D	Flood and Drainage		
Port Aransas	P-17-TX-48- HIM1	Rehabilitation/re construction of a public improvement	0006		INF_HMID_UN_20- 065-143- C811_PortAransas_ F&D	Flood and Drainage		
Rockport	P-17-TX-48- HIM1	Rehabilitation/re construction of a public improvement	0006		INF_HMID_UN_20- 065-090- C252_Rockport	Flood and Drainage Facilities		
Orange	P-17-TX-48- HIM1	Rehabilitation/re construction of a public improvement	0006		INF_HMID_UN_20- 065-140- C594_Orange_F&D	Flood and Drainage		
Victoria County	P-17-TX-48- HIM1	Rehabilitation/re construction of a public improvement	0006		INF_HMID_UN_20- 065-094- C262_VictoriaCount y_F&D	Flood and Drainage Facilities		
Dickinson	P-17-TX-48- HIM1	Rehabilitation/re construction of a public improvement	0006		INF_HMID_UN_20- 065-029- C096_Dickinson	Flood and Drainage Facilities		
Bridge City	P-17-TX-48- HIM1	Rehabilitation/re construction of a public improvement	0006		INF_HMID_UN_20- 065-153- C929_BridgeCity_F &D	Flood and Drainage Facilities		
Aransas Pass	P-17-TX-48- HIM1	Rehabilitation/re construction of a public improvement	0006		INF_HMID_UN_20- 065-109- C303_AransasPass _F&D	Flood and Drainage Facilities		
Texas General Land Office	P-17-TX-48- HIM1	Rehabilitation/re construction of a public	0006		INF_HMID_UN_Gra nteeSupport[H5b]_F &D			Y



Responsible Organization	Grant Number	Activity Type	Project #	RLF	Activity #	Activity Title	PIA Name	Primary
Texas General Land Office	P-17-TX-48- HIM1	improvement	0006		INF_HMID_UN_Gra nteeSupport[H5b]_F &D			Y

 Projected Beneficiaries
 Total
 Low
 Mod
 Low/Mod%

 # of Persons
 1360
 385
 235
 45.59

Projected Accomplishments Total

of Elevated Structures

of Linear feet of Public Improvement 200

LMI%: 45.59

Proposed budgets for organizations carrying out Activity:

Responsible OrganizationOrganization TypeProposed BudgetDaytonUnknown\$ 499,473.00

Location Description:

Construction shall take place in the City of Dayton at Luke Street.

Activity Description:

The City of Dayton shall replace a section of drainage outfall by reshaping the outfall, providing a concrete lining to prevent further erosion, installing an energy dissipation structure to mitigate the high velocity of runoff due to the steep natural grades to the receiving stream, and shall complete all associated appurtenances. These activities will meet the urgent need national objective.

Environmental Assessment: UNDERWAY

Environmental Reviews: None

Activity Attributes: None



Grantee Activity Number: INF HMID UN 20-065-127-C438 Danbury

Activity Title: Sewer Facilities

Activity Type:

Construction/reconstruction of water/sewer lines or systems

Project Number:

0006

Projected Start Date:

07/23/2020

Project Draw Block by HUD:

Not Blocked

Activity Draw Block by HUD:

Not Blocked

Block Drawdown By Grantee:

Not Blocked

National Objective:

Urgent Need: A community development need having a particular urgency because existing conditions pose a serious and immediate threat to the health and welfare of the community

Activity Status:

Under Way

Project Title:

Local Infrastructure Program

Projected End Date:

05/31/2024

Project Draw Block Date by HUD:

08/18/2026 by Steven Edwards

Activity Draw Block Date by HUD:

Total Budget:

Grant Number Total Budget Most Impacted and Distressed Budget

B-17-DM-48-0001 \$ 24,037.75 \$ 24,037.75

B-18-DP-48-0001 \$ 0.00 \$ 0.00

<u>Total:</u> **\$24,037.75 \$24,037.75**

Other Funds: \$ 0.00

Total: \$ 24,037.75

Benefit Report Type:

Area Benefit (Survey)

Ancillary Activities

None

Projected Beneficiaries Total Low Mod Low/Mod%

of Persons 7 2 28.57

Projected Accomplishments

of Linear feet of Public Improvement

260



Proposed budgets for organizations carrying out Activity:

Responsible Organization

Organization Type

Proposed Budget

DANBURY, CITY OF

Local Government

\$ 24,037.75

Location Description:

Construction shall take place in the City of Danbury at Alley between Ave A to Ave B.

Activity Description:

The City of Danbury shall rehabilitate sanitary sewer line, replace manholes and shall complete all associated appurtenances. These activities will meet the urgent need national objective.

Environmental Assessment: UNDERWAY

Environmental Reviews: None

Activity Attributes: None

Activity Supporting Documents:

Document HP_SUR_C418_DanburyUN.pdf



Grantee Activity Number: INF_HMID_UN_20-065-129-C440_Portland

Activity Title: Flood and Drainage

Activity Type:

Rehabilitation/reconstruction of a public improvement

Project Number:

0006

Projected Start Date:

07/06/2020

Project Draw Block by HUD:

Not Blocked

Activity Draw Block by HUD:

Not Blocked

Block Drawdown By Grantee:

Not Blocked

National Objective:

Urgent Need: A community development need having a particular urgency because existing conditions pose a serious and immediate threat to the health and welfare of the community

Activity Status:

Under Way

Project Title:

Local Infrastructure Program

Projected End Date:

06/30/2026

Project Draw Block Date by HUD:

08/18/2026 by Steven Edwards

Activity Draw Block Date by HUD:

Total Budget:

Grant Number Total Budget Most Impacted and Distressed Budget

B-17-DM-48-0001 \$ 2,540,072.00 \$ 2,540,072.00

B-18-DP-48-0001 \$ 0.00 \$ 0.00

<u>Total:</u> **\$ 2,540,072.00 \$ 2,540,072.00**

Other Funds: \$ 0.00

Total: \$ 2,540,072.00

Benefit Report Type:

Area Benefit (Census)

Responsible Organization	Grant Number	Activity Type	Project #	RLF	Activity #	Activity Title	PIA Name	Primary
Nederland, City of	P-17-TX-48- HIM1	Rehabilitation/re construction of a public improvement			INF_HMID_UN_20- 065-149- C905_Nederland_F &D	Flood and		
CORPUS CHRISTI, CITY OF	P-17-TX-48- HIM1	Rehabilitation/re construction of a public improvement			INF_HMID_UN_20- 065-133- C445_CorpusChristi	Flood and		



Responsible Organization	Grant Number	Activity Type	Project #	RLF	Activity #	Activity Title	PIA Name	Primary
Orange, County of	P-17-TX-48- HIM1	Rehabilitation/re construction of a public improvement	0006		INF_HMID_UN_20- 065-150- C911_OrangeCount y_F&D	Flood and Drainage Facilities		
Simonton, City of	P-17-TX-48- HIM1	Rehabilitation/re construction of a public improvement	0006		INF_HMID_UN_20- 065-131- C442_Simonton	Flood and Drainage		
Colorado, County of	P-17-TX-48- HIM1	Rehabilitation/re construction of a public improvement	0006		INF_HMID_UN_20- 065-079- C231_ColoradoCou nty	Flood and Drainage Facilities		
Wharton, County of	P-17-TX-48- HIM1	Rehabilitation/re construction of a public improvement	0006		INF_HMID_UN_20- 065-107- C294_WhartonCoun ty_F&D	Flood and Drainage Facilities		
PEARLAND, CITY OF	P-17-TX-48- HIM1	Rehabilitation/re construction of a public improvement	0006		INF_HMID_UN_20- 065-106- C288_Pearland	Flood and Drainage Facilities		
Pine Forest	P-17-TX-48- HIM1	Rehabilitation/re construction of a public improvement	0006		INF_HMID_UN_20- 065-154- C933_PineForest_F &D	Flood and Drainage		
City of Friendswood	P-17-TX-48- HIM1	Rehabilitation/re construction of a public improvement	0006		INF_HMID_UN_20- 065-134- C451_Friendswood	Flood and Drainage		
Jefferson County	P-17-TX-48- HIM1	Rehabilitation/re construction of a public improvement	0006		INF_HMID_UN_20- 065-121- C408_JeffersonCou nty_F&D	Flood and Drainage		
League City	P-17-TX-48- HIM1	Rehabilitation/re construction of a public improvement	0006		INF_HMID_UN_20- 065-141- C780_LeagueCity_ F&D	Flood and Drainage		
Port Aransas	P-17-TX-48- HIM1	Rehabilitation/re construction of a public improvement	0006		INF_HMID_UN_20- 065-143- C811_PortAransas_ F&D	Flood and Drainage		
Rockport	P-17-TX-48- HIM1	Rehabilitation/re construction of a public improvement	0006		INF_HMID_UN_20- 065-090- C252_Rockport	Flood and Drainage Facilities		
Orange	P-17-TX-48- HIM1	Rehabilitation/re construction of a public improvement	0006		INF_HMID_UN_20- 065-140- C594_Orange_F&D	Flood and Drainage		
Victoria County	P-17-TX-48- HIM1	Rehabilitation/re construction of a public improvement	0006		INF_HMID_UN_20- 065-094- C262_VictoriaCount y_F&D	Flood and Drainage Facilities		
Dickinson	P-17-TX-48- HIM1	Rehabilitation/re construction of a public improvement	0006		INF_HMID_UN_20- 065-029- C096_Dickinson	Flood and Drainage Facilities		
Dayton	P-17-TX-48- HIM1	Rehabilitation/re construction of a public improvement	0006		INF_HMID_UN_20- 065-126- C437_Dayton	Flood and Drainage Facilities		
Bridge City	P-17-TX-48- HIM1	Rehabilitation/re construction of a public improvement	0006		INF_HMID_UN_20- 065-153- C929_BridgeCity_F &D	Flood and Drainage Facilities		
Aransas Pass	P-17-TX-48- HIM1	Rehabilitation/re construction of a public improvement	0006		INF_HMID_UN_20- 065-109- C303_AransasPass _F&D	Flood and Drainage Facilities		
Texas General Land Office	P-17-TX-48- HIM1	Rehabilitation/re construction of a public	0006		INF_HMID_UN_Gra nteeSupport[H5b]_F &D			Y



Responsible Organization	Grant Number	Activity Type	Project #	RLF	Activity #	Activity Title	PIA Name	Primary
Texas General Land Office	P-17-TX-48- HIM1	improvement	0006		INF_HMID_UN_Gra nteeSupport[H5b]_F &D			Y

Projected BeneficiariesTotalLowModLow/Mod%# of Persons216020536026.16

Projected Accomplishments Total

of Elevated Structures

of Linear feet of Public Improvement 6200

LMI%: 26.16

Proposed budgets for organizations carrying out Activity:

Responsible Organization Organization Type Proposed Budget

PORTLAND, CITY OF Local Government \$ 2,540,072.00

Location Description:

Construction shall take place in the City of Portland at Hunt Airport Outfall.

Activity Description:

The City of Portland shall replace concrete box culverts and construct a ditch with associated pavement repair and shall complete all associated appurtenances. These activities will meet the urgent need national objective.

Environmental Assessment: UNDERWAY

Environmental Reviews: None

Activity Attributes: None



Grantee Activity Number: INF_HMID_UN_20-065-131-C442_Simonton

Activity Title: Flood and Drainage

Activity Type:

Rehabilitation/reconstruction of a public improvement

Project Number:

0006

Projected Start Date:

07/14/2020

Project Draw Block by HUD:

Not Blocked

Activity Draw Block by HUD:

Not Blocked

Block Drawdown By Grantee:

Not Blocked

National Objective:

Urgent Need: A community development need having a particular urgency because existing conditions pose a serious and immediate threat to the health and welfare of the community

Activity Status:

Completed

Project Title:

Local Infrastructure Program

Projected End Date:

02/28/2024

Project Draw Block Date by HUD:

08/18/2026 by Steven Edwards

Activity Draw Block Date by HUD:

Total Budget:

Grant Number Total Budget Most Impacted and Distressed Budget

B-17-DM-48-0001 \$ 505,440.90 \$ 505,440.90

B-18-DP-48-0001 \$ 0.00 \$ 0.00

<u>Total:</u> **\$505,440.90 \$505,440.90**

Other Funds: \$ 0.00

Total: \$ 505,440.90

Benefit Report Type:

Area Benefit (Census)

Responsible Organization	Grant Number	Activity Type	Project #	RLF	Activity #	Activity Title	PIA Name	Primary
Nederland, City of	P-17-TX-48- HIM1	Rehabilitation/re construction of a public improvement			INF_HMID_UN_20- 065-149- C905_Nederland_F &D	Flood and		
PORTLAND, CITY OF	P-17-TX-48- HIM1	Rehabilitation/re construction of a public improvement			INF_HMID_UN_20- 065-129- C440_Portland	Flood and Drainage		



Responsible Organization	Grant Number	Activity Type	Project #	RLF	Activity #	Activity Title	PIA Name	Primary
CORPUS CHRISTI, CITY OF	P-17-TX-48- HIM1	Rehabilitation/re construction of a public improvement	0006		INF_HMID_UN_20- 065-133- C445_CorpusChristi	Flood and Drainage		
Orange, County of	P-17-TX-48- HIM1	Rehabilitation/re construction of a public improvement	0006		INF_HMID_UN_20- 065-150- C911_OrangeCount y_F&D	Flood and Drainage Facilities		
Colorado, County of	P-17-TX-48- HIM1	Rehabilitation/re construction of a public improvement	0006		INF_HMID_UN_20- 065-079- C231_ColoradoCou nty	Flood and Drainage Facilities		
Wharton, County of	P-17-TX-48- HIM1	Rehabilitation/re construction of a public improvement	0006		INF_HMID_UN_20- 065-107- C294_WhartonCoun ty_F&D	Flood and Drainage Facilities		
PEARLAND, CITY OF	P-17-TX-48- HIM1	Rehabilitation/re construction of a public improvement	0006		INF_HMID_UN_20- 065-106- C288_Pearland	Flood and Drainage Facilities		
Pine Forest	P-17-TX-48- HIM1	Rehabilitation/re construction of a public improvement	0006		INF_HMID_UN_20- 065-154- C933_PineForest_F &D	Flood and Drainage		
City of Friendswood	P-17-TX-48- HIM1	Rehabilitation/re construction of a public improvement	0006		INF_HMID_UN_20- 065-134- C451_Friendswood	Flood and Drainage		
Jefferson County	P-17-TX-48- HIM1	Rehabilitation/re construction of a public improvement	0006		INF_HMID_UN_20- 065-121- C408_JeffersonCou nty_F&D	Flood and Drainage		
League City	P-17-TX-48- HIM1	Rehabilitation/re construction of a public improvement	0006		INF_HMID_UN_20- 065-141- C780_LeagueCity_ F&D	Flood and Drainage		
Port Aransas	P-17-TX-48- HIM1	Rehabilitation/re construction of a public improvement	0006		INF_HMID_UN_20- 065-143- C811_PortAransas_ F&D	Flood and Drainage		
Rockport	P-17-TX-48- HIM1	Rehabilitation/re construction of a public improvement	0006		INF_HMID_UN_20- 065-090- C252_Rockport	Flood and Drainage Facilities		
Orange	P-17-TX-48- HIM1	Rehabilitation/re construction of a public improvement	0006		INF_HMID_UN_20- 065-140- C594_Orange_F&D	Flood and Drainage		
Victoria County	P-17-TX-48- HIM1	Rehabilitation/re construction of a public improvement	0006		INF_HMID_UN_20- 065-094- C262_VictoriaCount y_F&D	Flood and Drainage Facilities		
Dickinson	P-17-TX-48- HIM1	Rehabilitation/re construction of a public improvement	0006		INF_HMID_UN_20- 065-029- C096_Dickinson	Flood and Drainage Facilities		
Dayton	P-17-TX-48- HIM1	Rehabilitation/re construction of a public improvement	0006		INF_HMID_UN_20- 065-126- C437_Dayton	Flood and Drainage Facilities		
Bridge City	P-17-TX-48- HIM1	Rehabilitation/re construction of a public improvement	0006		INF_HMID_UN_20- 065-153- C929_BridgeCity_F &D	Flood and Drainage Facilities		
Aransas Pass	P-17-TX-48- HIM1	Rehabilitation/re construction of a public improvement	0006		INF_HMID_UN_20- 065-109- C303_AransasPass _F&D	Flood and Drainage Facilities		
Texas General Land Office	P-17-TX-48- HIM1	Rehabilitation/re construction of a public	0006		INF_HMID_UN_Gra nteeSupport[H5b]_F &D			Y



Responsible Organization	Grant Number	Activity Type	Project #	RLF	Activity #	Activity Title	PIA Name	Primary
Texas General Land Office	P-17-TX-48- HIM1	improvement	0006		INF_HMID_UN_Gra nteeSupport[H5b]_F &D			Y

Projected BeneficiariesTotalLowModLow/Mod%# of Persons8803512017.61

Projected Accomplishments

Total

of Elevated Structures

of Linear feet of Public Improvement

15622

LMI%: 17.61

Proposed budgets for organizations carrying out Activity:

Responsible Organization Organization Type Proposed Budget

Simonton, City of Local Government \$ 505,440.90

Location Description:

Construction shall take place in the City of Simonton at Pony Lane, Maverick Rd, Lariat Rd, and Broncho Rd.

Activity Description:

The City of Simonton shall replace storm sewer culverts, regrade roadside ditches with associated pavement repair, and shall complete all associated appurtenances. These activities will meet the urgent need national objective.

Environmental Assessment: COMPLETED

Environmental Reviews: None

Activity Attributes: None



Grantee Activity Number: INF HMID UN 20-065-133-C445 CorpusChristi

Activity Title: Flood and Drainage

Activity Type:

Rehabilitation/reconstruction of a public improvement

Project Number:

0006

Projected Start Date:

06/16/2020

Project Draw Block by HUD:

Not Blocked

Activity Draw Block by HUD:

Not Blocked

Block Drawdown By Grantee:

Not Blocked

National Objective:

Urgent Need: A community development need having a particular urgency because existing conditions pose a serious and immediate

threat to the health and welfare of the community

Activity Status:

Under Way

Project Title:

Local Infrastructure Program

Projected End Date:

02/28/2027

Project Draw Block Date by HUD:

08/18/2026 by Steven Edwards

Activity Draw Block Date by HUD:

Total Budget:

Most Impacted and Distressed Budget Grant Number Total Budget

B-17-DM-48-0001 \$ 7,236,725.00 \$ 7,236,725.00

B-18-DP-48-0001 \$ 0.00 \$ 0.00

Total: \$ 7,236,725.00 \$ 7,236,725.00

Other Funds: \$ 0.00

Total: \$ 7,236,725.00

Benefit Report Type:

Area Benefit (Survey)

Responsible Organization	Grant Number	Activity Type	Project #	RLF	Activity #	Activity Title	PIA Name	Primary
Nederland, City of	P-17-TX-48- HIM1	Rehabilitation/re construction of a public improvement			INF_HMID_UN_20- 065-149- C905_Nederland_F &D	Flood and Drainage		
PORTLAND, CITY OF	P-17-TX-48- HIM1	Rehabilitation/re construction of a public improvement			INF_HMID_UN_20- 065-129- C440_Portland	Flood and Drainage		



Responsible Organization	Grant Number	Activity Type	Project #	RLF	Activity #	Activity Title	PIA Name	Primary
Orange, County of	P-17-TX-48- HIM1	Rehabilitation/re construction of a public improvement	0006		INF_HMID_UN_20- 065-150- C911_OrangeCount y_F&D	Flood and Drainage Facilities		
Simonton, City of	P-17-TX-48- HIM1	Rehabilitation/re construction of a public improvement	0006		INF_HMID_UN_20- 065-131- C442_Simonton	Flood and Drainage		
Colorado, County of	P-17-TX-48- HIM1	Rehabilitation/re construction of a public improvement	0006		INF_HMID_UN_20- 065-079- C231_ColoradoCou nty	Flood and Drainage Facilities		
Wharton, County of	P-17-TX-48- HIM1	Rehabilitation/re construction of a public improvement	0006		INF_HMID_UN_20- 065-107- C294_WhartonCoun ty_F&D	Flood and Drainage Facilities		
PEARLAND, CITY OF	P-17-TX-48- HIM1	Rehabilitation/re construction of a public improvement	0006		INF_HMID_UN_20- 065-106- C288_Pearland	Flood and Drainage Facilities		
Pine Forest	P-17-TX-48- HIM1	Rehabilitation/re construction of a public improvement	0006		INF_HMID_UN_20- 065-154- C933_PineForest_F &D	Flood and Drainage		
City of Friendswood	P-17-TX-48- HIM1	Rehabilitation/re construction of a public improvement	0006		INF_HMID_UN_20- 065-134- C451_Friendswood	Flood and Drainage		
Jefferson County	P-17-TX-48- HIM1	Rehabilitation/re construction of a public improvement	0006		INF_HMID_UN_20- 065-121- C408_JeffersonCou nty_F&D	Flood and Drainage		
League City	P-17-TX-48- HIM1	Rehabilitation/re construction of a public improvement	0006		INF_HMID_UN_20- 065-141- C780_LeagueCity_ F&D	Flood and Drainage		
Port Aransas	P-17-TX-48- HIM1	Rehabilitation/re construction of a public improvement	0006		INF_HMID_UN_20- 065-143- C811_PortAransas_ F&D	Flood and Drainage		
Rockport	P-17-TX-48- HIM1	Rehabilitation/re construction of a public improvement	0006		INF_HMID_UN_20- 065-090- C252_Rockport	Flood and Drainage Facilities		
Orange	P-17-TX-48- HIM1	Rehabilitation/re construction of a public improvement	0006		INF_HMID_UN_20- 065-140- C594_Orange_F&D	Flood and Drainage		
Victoria County	P-17-TX-48- HIM1	Rehabilitation/re construction of a public improvement	0006		INF_HMID_UN_20- 065-094- C262_VictoriaCount y_F&D	Flood and Drainage Facilities		
Dickinson	P-17-TX-48- HIM1	Rehabilitation/re construction of a public improvement	0006		INF_HMID_UN_20- 065-029- C096_Dickinson	Flood and Drainage Facilities		
Dayton	P-17-TX-48- HIM1	Rehabilitation/re construction of a public improvement	0006		INF_HMID_UN_20- 065-126- C437_Dayton	Flood and Drainage Facilities		
Bridge City	P-17-TX-48- HIM1	Rehabilitation/re construction of a public improvement	0006		INF_HMID_UN_20- 065-153- C929_BridgeCity_F &D	Flood and Drainage Facilities		
Aransas Pass	P-17-TX-48- HIM1	Rehabilitation/re construction of a public improvement	0006		INF_HMID_UN_20- 065-109- C303_AransasPass _F&D	Flood and Drainage Facilities		
Texas General Land Office	P-17-TX-48- HIM1	Rehabilitation/re construction of a public	0006		INF_HMID_UN_Gra nteeSupport[H5b]_F &D			Y



Responsible Organization	Grant Number	Activity Type	Project #	RLF	Activity #	Activity Title	PIA Name	Primary
Texas General Land Office	P-17-TX-48- HIM1	improvement	0006		INF_HMID_UN_Gra nteeSupport[H5b]_F &D			Y

Projected Beneficiaries

Total

Low

Mod

Low/Mod%

of Persons

309365

78535

52095

42.23

Projected Accomplishments

Total

of Elevated Structures

Proposed budgets for organizations carrying out Activity:

Responsible OrganizationCORPUS CHRISTI, CITY OF

Organization Type

Proposed Budget

Local Government

\$ 7,236,725.00

Location Description:

Construction shall take place in the City of Corpus Christi at the Airport Tributary Detention Pond. This project constitutes a city-wide benefit to the persons of City of Corpus Christi.

Activity Description:

The City of Corpus Christi shall construct a regional detention pond through the excavation of existing soils, create a control structure and a grade control structure and shall complete all associated appurtenances. These activities will meet the urgent need national objective.

Environmental Assessment: UNDERWAY

Environmental Reviews: None

Activity Attributes: None

Activity Supporting Documents:

Document HP_LMISD_C445_CorpusChristi.pdf



Grantee Activity Number: INF_HMID_UN_20-065-134-C451_Friendswood

Activity Title: Flood and Drainage

Activity Type:

Rehabilitation/reconstruction of a public improvement

Project Number:

0006

Projected Start Date:

06/23/2020

Project Draw Block by HUD:

Not Blocked

Activity Draw Block by HUD:

Not Blocked

Block Drawdown By Grantee:

Not Blocked

National Objective:

Urgent Need: A community development need having a particular urgency because existing conditions pose a serious and immediate threat to the health and welfare of the community

Activity Status:

Under Way

Project Title:

Local Infrastructure Program

Projected End Date:

07/31/2026

Project Draw Block Date by HUD:

08/18/2026 by Steven Edwards

Activity Draw Block Date by HUD:

Total Budget:

Grant Number Total Budget Most Impacted and Distressed Budget

B-17-DM-48-0001 \$ 2,691,517.00 \$ 2,691,517.00

B-18-DP-48-0001 \$ 0.00 \$ 0.00

<u>Total:</u> **\$ 2,691,517.00 \$ 2,691,517.00**

Other Funds: \$ 0.00

Total: \$ 2,691,517.00

Benefit Report Type:

Area Benefit (Census)

Responsible Organization	Grant Number	Activity Type	Project #	RLF	Activity #	Activity Title	PIA Name	Primary
Nederland, City of	P-17-TX-48- HIM1	Rehabilitation/re construction of a public improvement			INF_HMID_UN_20- 065-149- C905_Nederland_F &D	Flood and		
PORTLAND, CITY OF	P-17-TX-48- HIM1	Rehabilitation/re construction of a public improvement			INF_HMID_UN_20- 065-129- C440_Portland	Flood and Drainage		



Responsible Organization	Grant Number	Activity Type	Project #	RLF	Activity #	Activity Title	PIA Name	Primary
CORPUS CHRISTI, CITY OF	P-17-TX-48- HIM1	Rehabilitation/re construction of a public improvement	0006		INF_HMID_UN_20- 065-133- C445_CorpusChristi	Flood and Drainage		
Orange, County of	P-17-TX-48- HIM1	Rehabilitation/re construction of a public improvement	0006		INF_HMID_UN_20- 065-150- C911_OrangeCount y_F&D	Flood and Drainage Facilities		
Simonton, City of	P-17-TX-48- HIM1	Rehabilitation/re construction of a public improvement	0006		INF_HMID_UN_20- 065-131- C442_Simonton	Flood and Drainage		
Colorado, County of	P-17-TX-48- HIM1	Rehabilitation/re construction of a public improvement	0006		INF_HMID_UN_20- 065-079- C231_ColoradoCou nty	Flood and Drainage Facilities		
Wharton, County of	P-17-TX-48- HIM1	Rehabilitation/re construction of a public improvement	0006		INF_HMID_UN_20- 065-107- C294_WhartonCoun ty_F&D	Flood and Drainage Facilities		
PEARLAND, CITY OF	P-17-TX-48- HIM1	Rehabilitation/re construction of a public improvement	0006		INF_HMID_UN_20- 065-106- C288_Pearland	Flood and Drainage Facilities		
Pine Forest	P-17-TX-48- HIM1	Rehabilitation/re construction of a public improvement	0006		INF_HMID_UN_20- 065-154- C933_PineForest_F &D	Flood and Drainage		
Jefferson County	P-17-TX-48- HIM1	Rehabilitation/re construction of a public improvement	0006		INF_HMID_UN_20- 065-121- C408_JeffersonCou nty_F&D	Flood and Drainage		
League City	P-17-TX-48- HIM1	Rehabilitation/re construction of a public improvement	0006		INF_HMID_UN_20- 065-141- C780_LeagueCity_ F&D	Flood and Drainage		
Port Aransas	P-17-TX-48- HIM1	Rehabilitation/re construction of a public improvement	0006		INF_HMID_UN_20- 065-143- C811_PortAransas_ F&D	Flood and Drainage		
Rockport	P-17-TX-48- HIM1	Rehabilitation/re construction of a public improvement	0006		INF_HMID_UN_20- 065-090- C252_Rockport	Flood and Drainage Facilities		
Orange	P-17-TX-48- HIM1	Rehabilitation/re construction of a public improvement	0006		INF_HMID_UN_20- 065-140- C594_Orange_F&D	Flood and Drainage		
Victoria County	P-17-TX-48- HIM1	Rehabilitation/re construction of a public improvement	0006		INF_HMID_UN_20- 065-094- C262_VictoriaCount y_F&D	Flood and Drainage Facilities		
Dickinson	P-17-TX-48- HIM1	Rehabilitation/re construction of a public improvement	0006		INF_HMID_UN_20- 065-029- C096_Dickinson	Flood and Drainage Facilities		
Dayton	P-17-TX-48- HIM1	Rehabilitation/re construction of a public improvement	0006		INF_HMID_UN_20- 065-126- C437_Dayton	Flood and Drainage Facilities		
Bridge City	P-17-TX-48- HIM1	Rehabilitation/re construction of a public improvement	0006		INF_HMID_UN_20- 065-153- C929_BridgeCity_F &D	Flood and Drainage Facilities		
Aransas Pass	P-17-TX-48- HIM1	Rehabilitation/re construction of a public improvement	0006		INF_HMID_UN_20- 065-109- C303_AransasPass _F&D	Flood and Drainage Facilities		
Texas General Land Office	P-17-TX-48- HIM1	Rehabilitation/re construction of a public	0006		INF_HMID_UN_Gra nteeSupport[H5b]_F &D			Y



Responsil Organizati		Grant Number	Activity Type	Project #	RLF	Activity #	Activity Title	PIA Name	Primary
Texas General Office	Land	P-17-TX-48- HIM1	improvement	0006		INF_HMID_UN_Gra nteeSupport[H5b]_F &D			Y

Projected Beneficiaries Total Low Mod Low/Mod%

Total

of Persons 11740 0.00

Projected Accomplishments

of Elevated Structures

LMI%: 12.53

Proposed budgets for organizations carrying out Activity:

City of Friendswood Local Government \$ 2,691,517.00

Location Description:

Construction shall take place in the City of Friendswood at the Deepwood Flood Control Project and Utility Relocation.

Activity Description:

The City of Friendswood shall construct a flood control shelving project to add in-line detention capacity to the creek, including hydro-mulching, excavation and install three new pipelines to be buried under the creek and demolish existing pipe rack bridge and shall complete all associated appurtenances. These activities will meet the urgent need national objective.

Environmental Assessment: UNDERWAY

Environmental Reviews: None

Activity Attributes: None



Grantee Activity Number: INF_HMID_UN_20-065-140-C594_Orange_F&D

Activity Title: Flood and Drainage

Activity Type:

Rehabilitation/reconstruction of a public improvement

Project Number:

0006

Projected Start Date:

09/13/2020

Project Draw Block by HUD:

Not Blocked

Activity Draw Block by HUD:

Not Blocked

Block Drawdown By Grantee:

Not Blocked

National Objective:

Urgent Need: A community development need having a particular urgency because existing conditions pose a serious and immediate threat to the health and welfare of the community

Activity Status:

Under Way

Project Title:

Local Infrastructure Program

Projected End Date:

05/31/2026

Project Draw Block Date by HUD:

08/18/2026 by Steven Edwards

Activity Draw Block Date by HUD:

Total Budget:

Grant Number Total Budget Most Impacted and Distressed Budget

B-17-DM-48-0001 \$ 270,467.96 \$ 270,467.96

B-18-DP-48-0001 \$ 0.00 \$ 0.00

<u>Total:</u> **\$ 270,467.96 \$ 270,467.96**

Other Funds: \$ 0.00

Total: \$ 270,467.96

Benefit Report Type:

Area Benefit (Census)

Responsible Organization	Grant Number	Activity Type	Project #	RLF	Activity #	Activity Title	PIA Name	Primary
Nederland, City of	P-17-TX-48- HIM1	Rehabilitation/re construction of a public improvement			INF_HMID_UN_20- 065-149- C905_Nederland_F &D	Flood and		
PORTLAND, CITY OF	P-17-TX-48- HIM1	Rehabilitation/re construction of a public improvement			INF_HMID_UN_20- 065-129- C440_Portland	Flood and Drainage		



Responsible Organization	Grant Number	Activity Type	Project #	RLF	Activity #	Activity Title	PIA Name	Primary
CORPUS CHRISTI, CITY OF	P-17-TX-48- HIM1	Rehabilitation/re construction of a public improvement	0006		INF_HMID_UN_20- 065-133- C445_CorpusChristi	Flood and Drainage		
Orange, County of	P-17-TX-48- HIM1	Rehabilitation/re construction of a public improvement	0006		INF_HMID_UN_20- 065-150- C911_OrangeCount y_F&D	Flood and Drainage Facilities		
Simonton, City of	P-17-TX-48- HIM1	Rehabilitation/re construction of a public improvement	0006		INF_HMID_UN_20- 065-131- C442_Simonton	Flood and Drainage		
Colorado, County of	P-17-TX-48- HIM1	Rehabilitation/re construction of a public improvement	0006		INF_HMID_UN_20- 065-079- C231_ColoradoCou nty	Flood and Drainage Facilities		
Wharton, County of	P-17-TX-48- HIM1	Rehabilitation/re construction of a public improvement	0006		INF_HMID_UN_20- 065-107- C294_WhartonCoun ty_F&D	Flood and Drainage Facilities		
PEARLAND, CITY OF	P-17-TX-48- HIM1	Rehabilitation/re construction of a public improvement	0006		INF_HMID_UN_20- 065-106- C288_Pearland	Flood and Drainage Facilities		
Pine Forest	P-17-TX-48- HIM1	Rehabilitation/re construction of a public improvement	0006		INF_HMID_UN_20- 065-154- C933_PineForest_F &D	Flood and Drainage		
City of Friendswood	P-17-TX-48- HIM1	Rehabilitation/re construction of a public improvement	0006		INF_HMID_UN_20- 065-134- C451_Friendswood	Flood and Drainage		
Jefferson County	P-17-TX-48- HIM1	Rehabilitation/re construction of a public improvement	0006		INF_HMID_UN_20- 065-121- C408_JeffersonCou nty_F&D	Flood and Drainage		
League City	P-17-TX-48- HIM1	Rehabilitation/re construction of a public improvement	0006		INF_HMID_UN_20- 065-141- C780_LeagueCity_ F&D	Flood and Drainage		
Port Aransas	P-17-TX-48- HIM1	Rehabilitation/re construction of a public improvement	0006		INF_HMID_UN_20- 065-143- C811_PortAransas_ F&D	Flood and Drainage		
Rockport	P-17-TX-48- HIM1	Rehabilitation/re construction of a public improvement	0006		INF_HMID_UN_20- 065-090- C252_Rockport	Flood and Drainage Facilities		
Victoria County	P-17-TX-48- HIM1	Rehabilitation/re construction of a public improvement	0006		INF_HMID_UN_20- 065-094- C262_VictoriaCount y_F&D	Flood and Drainage Facilities		
Dickinson	P-17-TX-48- HIM1	Rehabilitation/re construction of a public improvement	0006		INF_HMID_UN_20- 065-029- C096_Dickinson	Flood and Drainage Facilities		
Dayton	P-17-TX-48- HIM1	Rehabilitation/re construction of a public improvement	0006		INF_HMID_UN_20- 065-126- C437_Dayton	Flood and Drainage Facilities		
Bridge City	P-17-TX-48- HIM1	Rehabilitation/re construction of a public improvement	0006		INF_HMID_UN_20- 065-153- C929_BridgeCity_F &D	Flood and Drainage Facilities		
Aransas Pass	P-17-TX-48- HIM1	Rehabilitation/re construction of a public improvement	0006		INF_HMID_UN_20- 065-109- C303_AransasPass _F&D	Flood and Drainage Facilities		
Texas General Land Office	P-17-TX-48- HIM1	Rehabilitation/re construction of a public	0006		INF_HMID_UN_Gra nteeSupport[H5b]_F &D			Y



Responsible Organization	Grant Number	Activity Type	Project #	RLF	Activity #	Activity Title	PIA Name	Primary
Texas General Land Office	P-17-TX-48- HIM1	improvement	0006		INF_HMID_UN_Gra nteeSupport[H5b]_F &D			Y

 Projected Beneficiaries
 Total
 Low
 Mod
 Low/Mod%

 # of Persons
 1015
 325
 145
 46.31

Projected Accomplishments Total

of Elevated Structures

LMI%: 46.31

Proposed budgets for organizations carrying out Activity:

Orange Unknown \$ 270,467.96

Location Description:

Construction shall take place in the City of Orange at Orangefield Road (FM 105).

Activity Description:

The City of Orange shall replace storm sewer culverts and shall complete all associated appurtenances. These activities meets the urgent need national objective.

Environmental Assessment: UNDERWAY

Environmental Reviews: None

Activity Attributes: None

Activity Supporting Documents: None



Grantee Activity Number: INF_HMID_UN_20-065-140-C594_Orange_PF

Activity Title: Public Facilities

Activity Type:

Rehabilitation/reconstruction of public facilities

Project Number:

0006

Projected Start Date:

09/15/2020

Project Draw Block by HUD:

Not Blocked

Activity Draw Block by HUD:

Not Blocked

Block Drawdown By Grantee:

Not Blocked

National Objective:

Urgent Need: A community development need having a particular urgency because existing conditions pose a serious and immediate threat to the health and welfare of the community

Activity Status:

Under Way

Project Title:

Local Infrastructure Program

Projected End Date:

05/31/2026

Project Draw Block Date by HUD:

08/18/2026 by Steven Edwards

Activity Draw Block Date by HUD:

Total Budget:

Grant Number Total Budget Most Impacted and Distressed Budget

B-17-DM-48-0001 \$ 914,266.89 \$ 914,266.89

B-18-DP-48-0001 \$ 0.00 \$ 0.00

<u>Total:</u> **\$ 914,266.89 \$ 914,266.89**

Other Funds: \$ 0.00

Total: \$ 914,266.89

Benefit Report Type:

Area Benefit (Survey)

Responsible Organization	Grant Number	Activity Type	Project #	RLF	Activity #	Activity Title	PIA Name	Primary
Aransas, County Of	P-17-TX-48- HIM1	Rehabilitation/re construction of public facilities	0006		INF_HMID_UN_20- 065-098- C270_AransasCoun ty_PF	Public Facilities		
Hardin, County of	P-17-TX-48- HIM1	Rehabilitation/re construction of public facilities	0006		INF_HMID_UN_20- 065-145- C857_HardinCounty _PF	Public Facilities		



Responsible Organization	Grant Number	Activity Type	Project #	RLF	Activity #	Activity Title	PIA Name	Primary
CALHOUN COUNTY	P-17-TX-48- HIM1	Rehabilitation/re construction of public facilities	0006		INF_HMID_UN_20- 065-064- C182_CalhounCoun ty_PF	Public Facilities		
Refugio County	P-17-TX-48- HIM1	Rehabilitation/re construction of public facilities	0006		INF_HMID_UN_20- 065-110- C306_RefugioCount y_PF	Public Facilities		
Texas General Land Office	P-17-TX-48- HIM1	Rehabilitation/re construction of public facilities	0006		,=	Infrastructure Grantee Support for Subrecipient HMID UN Public Facilities Activities		Y

 Projected Beneficiaries
 Total
 Low
 Mod
 Low/Mod%

 # of Persons
 82405
 17715
 13395
 37.75

Projected Accomplishments Total

of Elevated Structures

of public facilities 1

Proposed budgets for organizations carrying out Activity:

Responsible OrganizationOrganization TypeProposed BudgetOrangeUnknown\$ 913,371.89Orange CountyUnknown\$ 913,371.89

Location Description:

Construction shall take place in the City of Orange at Regional Emergency Radio Tower 4103 Meeks Dr. Orange, TX 77632. This project constitutes a county-wide benefit to the persons of Orange County.

Activity Description:

The City of Orange shall install foundation, construct a radio tower, relocate tower communications equipment, install cambium microwave, decommission old equipment and complete all associated appurtenances. These activities meets the urgent need national objective.

Environmental Assessment: UNDERWAY

Environmental Reviews: None

Activity Attributes: None

Activity Supporting Documents:



Environmental Reviews: None

Document HP_LMISD_C022_OrangeUN_PF.pdf



Grantee Activity Number: INF_HMID_UN_20-065-141-

C780_LeagueCity_F&D

Activity Title: Flood and Drainage

Activity Type:

Rehabilitation/reconstruction of a public improvement

Project Number:

0006

Projected Start Date:

02/24/2021

Project Draw Block by HUD:

Not Blocked

Activity Draw Block by HUD:

Not Blocked

Block Drawdown By Grantee:

Not Blocked

National Objective:

Urgent Need: A community development need having a particular urgency because existing conditions pose a serious and immediate

threat to the health and welfare of the community

Activity Status:

Under Way

Project Title:

Local Infrastructure Program

Projected End Date:

03/31/2027

Project Draw Block Date by HUD:

08/18/2026 by Steven Edwards

Activity Draw Block Date by HUD:

Total Budget:

Grant Number Total Budget Most Impacted and Distressed Budget

B-17-DM-48-0001 \$ 6,807,796.00 \$ 6,807,796.00

B-18-DP-48-0001 \$ 0.00 \$ 0.00

<u>Total:</u> \$ 6,807,796.00 \$ 6,807,796.00

Other Funds: \$ 0.00

Total: \$ 6,807,796.00

Benefit Report Type:

Area Benefit (Census)

Responsible Organization	Grant Number	Activity Type	Project #	RLF	Activity #	Activity Title	PIA Name	Primary
Nederland, City of	P-17-TX-48- HIM1	Rehabilitation/re construction of a public improvement			INF_HMID_UN_20- 065-149- C905_Nederland_F &D	Flood and		
PORTLAND, CITY OF	P-17-TX-48- HIM1	Rehabilitation/re construction of a public improvement			INF_HMID_UN_20- 065-129- C440_Portland	Flood and Drainage		



Responsible Organization	Grant Number	Activity Type	Project #	RLF	Activity #	Activity Title	PIA Name	Primary
CORPUS CHRISTI, CITY OF	P-17-TX-48- HIM1	Rehabilitation/re construction of a public improvement	0006		INF_HMID_UN_20- 065-133- C445_CorpusChristi	Flood and Drainage		
Orange, County of	P-17-TX-48- HIM1	Rehabilitation/re construction of a public improvement	0006		INF_HMID_UN_20- 065-150- C911_OrangeCount y_F&D	Flood and Drainage Facilities		
Simonton, City of	P-17-TX-48- HIM1	Rehabilitation/re construction of a public improvement	0006		INF_HMID_UN_20- 065-131- C442_Simonton	Flood and Drainage		
Colorado, County of	P-17-TX-48- HIM1	Rehabilitation/re construction of a public improvement	0006		INF_HMID_UN_20- 065-079- C231_ColoradoCou nty	Flood and Drainage Facilities		
Wharton, County of	P-17-TX-48- HIM1	Rehabilitation/re construction of a public improvement	0006		INF_HMID_UN_20- 065-107- C294_WhartonCoun ty_F&D	Flood and Drainage Facilities		
PEARLAND, CITY OF	P-17-TX-48- HIM1	Rehabilitation/re construction of a public improvement	0006		INF_HMID_UN_20- 065-106- C288_Pearland	Flood and Drainage Facilities		
Pine Forest	P-17-TX-48- HIM1	Rehabilitation/re construction of a public improvement	0006		INF_HMID_UN_20- 065-154- C933_PineForest_F &D	Flood and Drainage		
City of Friendswood	P-17-TX-48- HIM1	Rehabilitation/re construction of a public improvement	0006		INF_HMID_UN_20- 065-134- C451_Friendswood	Flood and Drainage		
Jefferson County	P-17-TX-48- HIM1	Rehabilitation/re construction of a public improvement	0006		INF_HMID_UN_20- 065-121- C408_JeffersonCou nty_F&D	Flood and Drainage		
Port Aransas	P-17-TX-48- HIM1	Rehabilitation/re construction of a public improvement	0006		INF_HMID_UN_20- 065-143- C811_PortAransas_ F&D	Flood and Drainage		
Rockport	P-17-TX-48- HIM1	Rehabilitation/re construction of a public improvement	0006		INF_HMID_UN_20- 065-090- C252_Rockport	Flood and Drainage Facilities		
Orange	P-17-TX-48- HIM1	Rehabilitation/re construction of a public improvement	0006		INF_HMID_UN_20- 065-140- C594_Orange_F&D	Flood and Drainage		
Victoria County	P-17-TX-48- HIM1	Rehabilitation/re construction of a public improvement	0006		INF_HMID_UN_20- 065-094- C262_VictoriaCount y_F&D	Flood and Drainage Facilities		
Dickinson	P-17-TX-48- HIM1	Rehabilitation/re construction of a public improvement	0006		INF_HMID_UN_20- 065-029- C096_Dickinson	Flood and Drainage Facilities		
Dayton	P-17-TX-48- HIM1	Rehabilitation/re construction of a public improvement	0006		INF_HMID_UN_20- 065-126- C437_Dayton	Flood and Drainage Facilities		
Bridge City	P-17-TX-48- HIM1	Rehabilitation/re construction of a public improvement	0006		INF_HMID_UN_20- 065-153- C929_BridgeCity_F &D	Flood and Drainage Facilities		
Aransas Pass	P-17-TX-48- HIM1	Rehabilitation/re construction of a public improvement	0006		INF_HMID_UN_20- 065-109- C303_AransasPass _F&D	Flood and Drainage Facilities		
Texas General Land Office	P-17-TX-48- HIM1	Rehabilitation/re construction of a public	0006		INF_HMID_UN_Gra nteeSupport[H5b]_F &D			Y



Responsib Organizatio		Grant Number	Activity Type	Project #	RLF	Activity #	Activity Title	PIA Name	Primary
Texas General Office	and P-	17-TX-48- HIM1	improvement	0006		INF_HMID_UN_Gra nteeSupport[H5b]_F &D			Y

	QD	Improvement		
Projected Beneficiaries	Total	Low	Mod	Low/Mod%
# of Persons	18767			0.00
Projected Accomplishments	To	tal		
# of Targeted Section 3 Labor Hours	1			
# of Section 3 Labor Hours	1			
# of Total Labor Hours	1			
# of Elevated Structures				
# of Linear feet of Public Improvement	336	60		
LMI%:				27

Proposed budgets for organizations carrying out Activity:

Responsible OrganizationOrganization TypeProposed BudgetLeague CityUnknown\$ 6,807,796.00

Location Description:

Construction shall take place in the City of League City at the North League City Drainage Improvements and Oaks of Clear Creek Detention Ponds.

Activity Description:

The City of League City shall install new storm sewer pipe; replace storm sewer culverts; regrade roadside ditches; install outfall ditches; provide fill and embankment work, topsoil, and associated pavement repair; sidewalk and manholes improvements; create detention ponds; and complete associated appurtenances. These activities meets the urgent need national objective.

Environmental Assessment: UNDERWAY

Environmental Reviews: None

Activity Attributes

Subject to Section 3 Requirements: Yes

Activity Supporting Documents: None



Grantee Activity Number: INF HMID UN 20-065-143-

C811 PortAransas F&D

Activity Title: Flood and Drainage

Activity Type:

Rehabilitation/reconstruction of a public improvement

Project Number:

0006

Projected Start Date:

02/01/2021

Project Draw Block by HUD:

Not Blocked

Activity Draw Block by HUD:

Not Blocked

Block Drawdown By Grantee:

Not Blocked

National Objective:

Urgent Need: A community development need having a particular urgency because existing conditions pose a serious and immediate

threat to the health and welfare of the community

Activity Status:

Under Way

Project Title:

Local Infrastructure Program

Projected End Date:

09/30/2026

Project Draw Block Date by HUD:

08/18/2026 by Steven Edwards

Activity Draw Block Date by HUD:

Total Budget:

Grant Number Total Budget Most Impacted and Distressed Budget

B-17-DM-48-0001 \$ 4,930,189.98 \$ 4,930,189.98

B-18-DP-48-0001 \$ 0.00 \$ 0.00

\$ 4,930,189.98 \$ 4,930,189.98 Total:

Other Funds: \$ 0.00

Total: \$ 4,930,189.98

Benefit Report Type:

Area Benefit (Survey)

Responsible Organization	Grant Number	Activity Type	Project #	RLF	Activity #	Activity Title	PIA Name	Primary
Nederland, City of	P-17-TX-48- HIM1	Rehabilitation/re construction of a public improvement			INF_HMID_UN_20- 065-149- C905_Nederland_F &D	Flood and		
PORTLAND, CITY OF	P-17-TX-48- HIM1	Rehabilitation/re construction of a public improvement			INF_HMID_UN_20- 065-129- C440_Portland	Flood and Drainage		



Responsible Organization	Grant Number	Activity Type	Project #	RLF	Activity #	Activity Title	PIA Name	Primary
CORPUS CHRISTI, CITY OF	P-17-TX-48- HIM1	Rehabilitation/re construction of a public improvement	0006		INF_HMID_UN_20- 065-133- C445_CorpusChristi	Flood and Drainage		
Orange, County of	P-17-TX-48- HIM1	Rehabilitation/re construction of a public improvement	0006		INF_HMID_UN_20- 065-150- C911_OrangeCount y_F&D	Flood and Drainage Facilities		
Simonton, City of	P-17-TX-48- HIM1	Rehabilitation/re construction of a public improvement	0006		INF_HMID_UN_20- 065-131- C442_Simonton	Flood and Drainage		
Colorado, County of	P-17-TX-48- HIM1	Rehabilitation/re construction of a public improvement	0006		INF_HMID_UN_20- 065-079- C231_ColoradoCou nty	Flood and Drainage Facilities		
Wharton, County of	P-17-TX-48- HIM1	Rehabilitation/re construction of a public improvement	0006		INF_HMID_UN_20- 065-107- C294_WhartonCoun ty_F&D	Flood and Drainage Facilities		
PEARLAND, CITY OF	P-17-TX-48- HIM1	Rehabilitation/re construction of a public improvement	0006		INF_HMID_UN_20- 065-106- C288_Pearland	Flood and Drainage Facilities		
Pine Forest	P-17-TX-48- HIM1	Rehabilitation/re construction of a public improvement	0006		INF_HMID_UN_20- 065-154- C933_PineForest_F &D	Flood and Drainage		
City of Friendswood	P-17-TX-48- HIM1	Rehabilitation/re construction of a public improvement	0006		INF_HMID_UN_20- 065-134- C451_Friendswood	Flood and Drainage		
Jefferson County	P-17-TX-48- HIM1	Rehabilitation/re construction of a public improvement	0006		INF_HMID_UN_20- 065-121- C408_JeffersonCou nty_F&D	Flood and Drainage		
League City	P-17-TX-48- HIM1	Rehabilitation/re construction of a public improvement	0006		INF_HMID_UN_20- 065-141- C780_LeagueCity_ F&D	Flood and Drainage		
Rockport	P-17-TX-48- HIM1	Rehabilitation/re construction of a public improvement	0006		INF_HMID_UN_20- 065-090- C252_Rockport	Flood and Drainage Facilities		
Orange	P-17-TX-48- HIM1	Rehabilitation/re construction of a public improvement	0006		INF_HMID_UN_20- 065-140- C594_Orange_F&D	Flood and Drainage		
Victoria County	P-17-TX-48- HIM1	Rehabilitation/re construction of a public improvement	0006		INF_HMID_UN_20- 065-094- C262_VictoriaCount y_F&D	Flood and Drainage Facilities		
Dickinson	P-17-TX-48- HIM1	Rehabilitation/re construction of a public improvement	0006		INF_HMID_UN_20- 065-029- C096_Dickinson	Flood and Drainage Facilities		
Dayton	P-17-TX-48- HIM1	Rehabilitation/re construction of a public improvement	0006		INF_HMID_UN_20- 065-126- C437_Dayton	Flood and Drainage Facilities		
Bridge City	P-17-TX-48- HIM1	Rehabilitation/re construction of a public improvement	0006		INF_HMID_UN_20- 065-153- C929_BridgeCity_F &D	Flood and Drainage Facilities		
Aransas Pass	P-17-TX-48- HIM1	Rehabilitation/re construction of a public improvement	0006		INF_HMID_UN_20- 065-109- C303_AransasPass _F&D	Flood and Drainage Facilities		
Texas General Land Office	P-17-TX-48- HIM1	Rehabilitation/re construction of a public	0006		INF_HMID_UN_Gra nteeSupport[H5b]_F &D			Y



Responsib Organizatio		Grant Number	Activity Type	Project #	RLF	Activity #	Activity Title	PIA Name	Primary
Texas General Office	and P-	17-TX-48- HIM1	improvement	0006		INF_HMID_UN_Gra nteeSupport[H5b]_F &D			Y

 Projected Beneficiaries
 Total
 Low
 Mod
 Low/Mod%

 # of Persons
 3770
 735
 750
 39.39

of Targeted Section 3 Labor Hours 1

of Section 3 Labor Hours 1

of Total Labor Hours 1

of Elevated Structures

Activity funds eligible for DREF (Ike Only)

of cable feet of public utility

of Linear miles of Public Improvement 5250

Proposed budgets for organizations carrying out Activity:

Responsible OrganizationOrganization TypeProposed BudgetPort AransasUnknown\$ 4,930,189.98

Location Description:

Construction shall take place in the City of Port Aransas at the Port Aransas Drainage System Improvements Site 1-Avenue E, Site 2-Avenue F, Site 3A-Twelfth and Summer Place, Site 3B-Dolphin Lane, Site 4B-Outfall 12B, and Site 5-Outfall 3. This project constitutes a city-wide benefit to the persons of City of Port Aransas.

Activity Description:

The City of Port Aransas shall install new storm sewer pipe; replace storm sewer culverts; regrade roadside ditches; install outfall ditches; and complete all associated appurtenances. These activities meets the urgent need national objective.

Environmental Assessment: UNDERWAY

Environmental Reviews: None

Activity Attributes

Subject to Section 3 Requirements: Yes

Activity Supporting Documents:



Environmental Reviews: None

Document HP_LMISD_C811_PortAransas.pdf



Grantee Activity Number: INF_HMID_UN_20-065-145-

C857 HardinCounty PF

Activity Title: Public Facilities

Activity Type:

Rehabilitation/reconstruction of public facilities

Project Number:

0006

Projected Start Date:

02/26/2021

Project Draw Block by HUD:

Not Blocked

Activity Draw Block by HUD:

Not Blocked

Block Drawdown By Grantee:

Not Blocked

National Objective:

Urgent Need: A community development need having a particular urgency because existing conditions pose a serious and immediate

threat to the health and welfare of the community

Activity Status:

Under Way

Project Title:

Local Infrastructure Program

Projected End Date:

06/30/2027

Project Draw Block Date by HUD:

08/18/2026 by Steven Edwards

Activity Draw Block Date by HUD:

Total Budget:

Grant Number Total Budget Most Impacted and Distressed Budget

B-17-DM-48-0001 \$ 870,370.51 \$ 870,370.51

B-18-DP-48-0001 \$ 0.00 \$ 0.00

<u>Total:</u> **\$870,370.51 \$870,370.51**

Other Funds: \$ 0.00

Total: \$870,370.51

Benefit Report Type:

Area Benefit (Survey)

Responsible Organization	Grant Number	Activity Type	Project #	RLF	Activity #	Activity Title	PIA Name	Primary
Aransas, County Of	P-17-TX-48- HIM1	Rehabilitation/re construction of public facilities	0006		INF_HMID_UN_20- 065-098- C270_AransasCoun ty_PF	Public Facilities		
CALHOUN COUNTY	P-17-TX-48- HIM1	Rehabilitation/re construction of public facilities	0006		INF_HMID_UN_20- 065-064- C182_CalhounCoun ty_PF	Public Facilities		



Responsible Organization	Grant Number	Activity Type	Project #	RLF	Activity #	Activity Title	PIA Name	Primary
Refugio County	P-17-TX-48- HIM1	Rehabilitation/re construction of public facilities	0006		INF_HMID_UN_20- 065-110- C306_RefugioCount y_PF	Public Facilities		
Orange	P-17-TX-48- HIM1	Rehabilitation/re construction of public facilities	0006		INF_HMID_UN_20- 065-140- C594_Orange_PF	Public Facilities		
Texas General Land Office	P-17-TX-48- HIM1	Rehabilitation/re construction of public facilities	0006		INF_HMID_UN_Gra nteeSupport[H5b]_P F	Infrastructure Grantee Support for Subrecipient HMID UN Public Facilities Activities		Y

 Projected Beneficiaries
 Total
 Low
 Mod
 Low/Mod%

 # of Persons
 54895
 9375
 8175
 31.97

Projected AccomplishmentsTotal# of Targeted Section 3 Labor Hours1# of Section 3 Labor Hours1# of Total Labor Hours1# of Elevated Structures81

Proposed budgets for organizations carrying out Activity:

Responsible OrganizationOrganization TypeProposed BudgetHardin, County ofLocal Government\$ 870,370.51

Location Description:

Improvements will take place in Hardin County at Silsbee Fire Department and Urgent Need Radios in Kountze. This project constitutes a county-wide benefit to the persons of Hardin County.

Activity Description:

Hardin County shall purchase 80 dual-band vehicle-mounted radio communication devices. This activity will meet the urgent need national objective.

Environmental Assessment: UNDERWAY

Environmental Reviews: None

Activity Attributes

Subject to Section 3 Requirements: Yes

Activity Supporting Documents:



Environmental Reviews: None

Document HP_LMISD_C857_HardinCountyUN_PF.pdf



Grantee Activity Number: INF_HMID_UN_20-065-147-C902_BevilOaks_SI

Activity Title: Street Improvements

Activity Type:

Construction/reconstruction of streets

Project Number:

0006

Projected Start Date:

03/26/2021

Project Draw Block by HUD:

Not Blocked

Activity Draw Block by HUD:

Not Blocked

Block Drawdown By Grantee:

Not Blocked

National Objective:

Urgent Need: A community development need having a particular urgency because existing conditions pose a serious and immediate threat to the health and welfare of the community

Activity Status:

Under Way

Project Title:

Local Infrastructure Program

Projected End Date:

10/31/2024

Project Draw Block Date by HUD:

08/18/2026 by Steven Edwards

Activity Draw Block Date by HUD:

Total Budget:

Grant Number Total Budget Most Impacted and Distressed Budget

B-17-DM-48-0001 \$ 2,000,895.00 \$ 2,000,895.00

B-18-DP-48-0001 \$ 0.00 \$ 0.00

Total: \$2,000,895.00 \$2,000,895.00

Other Funds: \$ 0.00

Total: \$ 2,000,895.00

Benefit Report Type:

Area Benefit (Census)

Responsible Organization	Grant Number	Activity Type	Project #	RLF	Activity #	Activity Title	PIA Name	Primary
Taylor Landing, City of	P-17-TX-48- HIM1	Construction/rec onstruction of streets	0006		INF_HMID_UN_20- 065-151- C916_TaylorLandin g_SI	Street		
Rose Hill Acres, City of	P-17-TX-48- HIM1	Construction/rec onstruction of streets	0006		INF_HMID_UN_20- 065-148- C903_RoseHillAcre s_SI	Street		



Responsible Organization	Grant Number	Activity Type	Project #	RLF	Activity #	Activity Title	PIA Name	Primary
Nome	P-17-TX-48- HIM1	Construction/rec onstruction of streets	0006		INF_HMID_UN_20- 065-027- C092_Nome	Street Improvements		
Liberty, County of	P-17-TX-48- HIM1	Construction/rec onstruction of streets	0006		INF_HMID_UN_20- 065-095- C264_LibertyCounty	Street Improvements		
Vidor	P-17-TX-48- HIM1	Construction/rec onstruction of streets	0006		INF_HMID_UN_20- 065-120- C407_Vidor_SI	Street Improvements		
Lumberton	P-17-TX-48- HIM1	Construction/rec onstruction of streets	0006		INF_HMID_UN_20- 065-069- C195_Lumberton	Street Improvements		
Refugio County	P-17-TX-48- HIM1	Construction/rec onstruction of streets	0006		INF_HMID_UN_20- 065-110- C306_RefugioCount y_SI	Street Improvements		
San Jacinto County	P-17-TX-48- HIM1	Construction/rec onstruction of streets	0006		INF_HMID_UN_20- 065-093- C261_SanJacintoC ounty	Street Improvements		
Jasper County	P-17-TX-48- HIM1	Construction/rec onstruction of streets	0006		INF_HMID_UN_20- 065-013- C049_JasperCounty	Street Improvements		
Matagorda County	P-17-TX-48- HIM1	Construction/rec onstruction of streets	0006		INF_HMID_UN_20- 065-123- C430_MatagordaCo unty_SI	Street Improvements		
China	P-17-TX-48- HIM1	Construction/rec onstruction of streets	0006		INF_HMID_UN_20- 065-049- C156_China	Street Improvements		
Groves	P-17-TX-48- HIM1	Construction/rec onstruction of streets	0006		INF_HMID_UN_20- 065-039- C120_Groves_SI	Street Improvements		
Texas General Land Office	P-17-TX-48- HIM1	Construction/rec onstruction of streets	0006		INF_HMID_UN_Gra nteeSupport[H5b]_S I	Infrastructure Grantee Support for Subrecipient HMID UN Street Improvement Activities		Y

Projected BeneficiariesTotalLowModLow/Mod%# of Persons14110.00

Projected Accomplishments

of Targeted Section 3 Labor Hours

of Section 3 Labor Hours

1

of Total Labor Hours

1

Activity funds eligible for DREF (Ike Only)

of Linear miles of Public Improvement

of Linear feet of Public Improvement

of Linear feet of Public Improvement

LMI%:

Proposed budgets for organizations carrying out Activity:

Responsible OrganizationOrganization TypeProposed BudgetBevil OaksLocal Government\$ 2,000,895.00



Location Description:

Construction shall take place in the City of Bevil Oaks at Alaskan Drive, Black Gum Ave, Capitol Drive, Carroll Lane, Craig Lane, Davida Drive, Inwood Drive, Leaning Oaks Dr., Moss Hill Drive, Natchez Drive, North Riverbend, River Road, River Oaks Blvd., Riverbend Drive, Rolling Hills Dr., Saddlewood, Shipley Drive, Sweetgum Drive, Thousand Oaks Dr., Village Lane, Wayside Drive, Yellowstone Drive and Chimney Rock Dr.

Activity Description:

The City of Bevil Oaks shall repair and reconstruct the driving surface, sub-grade, and road base by milling, reshaping, add limestone base, applying asphalt, prime coat and two course chip seal with incidental repairs to roadside ditches and shall complete all associated appurtenances. These activities will meet the urgent need national objective.

Activity Supporting Documents:	None
Activity Attributes Subject to Section 3 Requirements:	Yes
Environmental Reviews:	None
Environmental Assessment:	UNDERWAY



Grantee Activity Number: INF_HMID_UN_20-065-148-

C903_RoseHillAcres_SI

Activity Title: Street Improvements

Activity Type:

Construction/reconstruction of streets

Project Number:

0006

Projected Start Date:

03/31/2021

Project Draw Block by HUD:

Not Blocked

Activity Draw Block by HUD:

Not Blocked

Block Drawdown By Grantee:

Not Blocked

National Objective:

Urgent Need: A community development need having a particular urgency because existing conditions pose a serious and immediate

threat to the health and welfare of the community

Activity Status:

Under Way

Project Title:

Local Infrastructure Program

Projected End Date:

12/31/2026

Project Draw Block Date by HUD:

08/18/2026 by Steven Edwards

Activity Draw Block Date by HUD:

Total Budget:

Grant Number Total Budget Most Impacted and Distressed Budget

B-17-DM-48-0001 \$ 2,000,000.00 \$ 2,000,000.00

B-18-DP-48-0001 \$ 0.00 \$ 0.00

<u>Total:</u> <u>\$ 2,000,000.00</u> <u>\$ 2,000,000.00</u>

Other Funds: \$ 0.00

Total: \$ 2,000,000.00

Benefit Report Type:

Area Benefit (Survey)

Responsible Organization	Grant Number	Activity Type	Project #	RLF	Activity #	Activity Title	PIA Name	Primary
Taylor Landing, City of	P-17-TX-48- HIM1	Construction/rec onstruction of streets	0006		INF_HMID_UN_20- 065-151- C916_TaylorLandin g_SI	Street		
Nome	P-17-TX-48- HIM1	Construction/rec onstruction of streets	0006		INF_HMID_UN_20- 065-027- C092 Nome	Street Improvements		



Responsible Organization	Grant Number	Activity Type	Project #	RLF	Activity #	Activity Title	PIA Name	Primary
Liberty, County of	P-17-TX-48- HIM1	Construction/rec onstruction of streets	0006		INF_HMID_UN_20- 065-095- C264_LibertyCounty	Street Improvements		
Vidor	P-17-TX-48- HIM1	Construction/rec onstruction of streets	0006		INF_HMID_UN_20- 065-120- C407_Vidor_SI	Street Improvements		
Lumberton	P-17-TX-48- HIM1	Construction/rec onstruction of streets	0006		INF_HMID_UN_20- 065-069- C195_Lumberton	Street Improvements		
Refugio County	P-17-TX-48- HIM1	Construction/rec onstruction of streets	0006		INF_HMID_UN_20- 065-110- C306_RefugioCount y_SI	Street Improvements		
San Jacinto County	P-17-TX-48- HIM1	Construction/rec onstruction of streets	0006		INF_HMID_UN_20- 065-093- C261_SanJacintoC ounty	Street Improvements		
Bevil Oaks	P-17-TX-48- HIM1	Construction/rec onstruction of streets	0006		INF_HMID_UN_20- 065-147- C902_BevilOaks_SI	Street Improvements		
Jasper County	P-17-TX-48- HIM1	Construction/rec onstruction of streets	0006		INF_HMID_UN_20- 065-013- C049_JasperCounty	Street Improvements		
Matagorda County	P-17-TX-48- HIM1	Construction/rec onstruction of streets	0006		INF_HMID_UN_20- 065-123- C430_MatagordaCo unty_SI	Street Improvements		
China	P-17-TX-48- HIM1	Construction/rec onstruction of streets	0006		INF_HMID_UN_20- 065-049- C156_China	Street Improvements		
Groves	P-17-TX-48- HIM1	Construction/rec onstruction of streets	0006		INF_HMID_UN_20- 065-039- C120_Groves_SI	Street Improvements		
Texas General Land Office	P-17-TX-48- HIM1	Construction/rec onstruction of streets	0006		INF_HMID_UN_Gra nteeSupport[H5b]_S I	Infrastructure Grantee Support for Subrecipient HMID UN Street Improvement Activities		Y

Projected BeneficiariesTotalLowModLow/Mod%# of Persons28578428.77

Projected AccomplishmentsTotal# of Targeted Section 3 Labor Hours1# of Section 3 Labor Hours1# of Total Labor Hours1# of Linear feet of Public Improvement15502

Proposed budgets for organizations carrying out Activity:

Responsible OrganizationOrganization TypeProposed BudgetRose Hill Acres, City ofLocal Government\$ 2,000,000.00

Location Description:



Construction shall take place in the City of Rose Hill Acres at Jordan Road, Dorothy Drive, Masterson Drive, Edna Drive, Lena Drive, Ridge Road, Cunningham Ave., Neel Avenue, Bayou Drive, Oakcrest Street, Pine Avenue, Morris Drive (West), and Morris Drive (East).

Activity Description:

The City of Rose Hill Acres shall rehabilitate existing road sections by reworking the existing roadway base, including stabilization, installation of additional compacted base, and application of roadway surfacing, including driveway and street turnouts; regrading roadside drainage; and replacing driveway culverts and some culvert crossings and shall complete all associated appurtenances. These activities will meet the urgent need national objective.

Environmental Assessment: UNDERWAY

Environmental Reviews: None

Activity Attributes

Subject to Section 3 Requirements: Yes

Activity Supporting Documents:

Document HP_SUR_C903_RoseHillAcresUN.pdf



Grantee Activity Number: INF HMID UN 20-065-149-

C905 Nederland F&D

Activity Title: Flood and Drainage

Activity Type:

Rehabilitation/reconstruction of a public improvement

Project Number:

0006

Projected Start Date:

03/26/2021

Project Draw Block by HUD:

Not Blocked

Activity Draw Block by HUD:

Not Blocked

Block Drawdown By Grantee:

Not Blocked

National Objective:

Urgent Need: A community development need having a particular urgency because existing conditions pose a serious and immediate threat to the health and welfare of the community

Local Infrastructure Program

Activity Status:

Project Title:

Projected End Date:

05/31/2026

Under Way

Project Draw Block Date by HUD:

08/18/2026 by Steven Edwards

Activity Draw Block Date by HUD:

Total Budget:

Grant Number Total Budget Most Impacted and Distressed Budget

B-17-DM-48-0001 \$ 2,913,586.80 \$ 2,913,586.80

B-18-DP-48-0001 \$ 0.00 \$ 0.00

\$ 2,913,586.80 \$ 2,913,586.80 Total:

Other Funds: \$ 0.00

Total: \$ 2,913,586.80

Benefit Report Type:

Area Benefit (Census)

Responsible Organization	Grant Number	Activity Type	Project #	RLF	Activity #	Activity Title	PIA Name	Primary
PORTLAND, CITY OF	P-17-TX-48- HIM1	Rehabilitation/re construction of a public improvement			INF_HMID_UN_20- 065-129- C440_Portland	Flood and Drainage		
CORPUS CHRISTI, CITY OF	P-17-TX-48- HIM1	Rehabilitation/re construction of a public improvement			INF_HMID_UN_20- 065-133- C445_CorpusChristi	Flood and		



Responsible Organization	Grant Number	Activity Type	Project #	RLF	Activity #	Activity Title	PIA Name	Primary
Orange, County of	P-17-TX-48- HIM1	Rehabilitation/re construction of a public improvement	0006		INF_HMID_UN_20- 065-150- C911_OrangeCount y_F&D	Flood and Drainage Facilities		
Simonton, City of	P-17-TX-48- HIM1	Rehabilitation/re construction of a public improvement	0006		INF_HMID_UN_20- 065-131- C442_Simonton	Flood and Drainage		
Colorado, County of	P-17-TX-48- HIM1	Rehabilitation/re construction of a public improvement	0006		INF_HMID_UN_20- 065-079- C231_ColoradoCou nty	Flood and Drainage Facilities		
Wharton, County of	P-17-TX-48- HIM1	Rehabilitation/re construction of a public improvement	0006		INF_HMID_UN_20- 065-107- C294_WhartonCoun ty_F&D	Flood and Drainage Facilities		
PEARLAND, CITY OF	P-17-TX-48- HIM1	Rehabilitation/re construction of a public improvement	0006		INF_HMID_UN_20- 065-106- C288_Pearland	Flood and Drainage Facilities		
Pine Forest	P-17-TX-48- HIM1	Rehabilitation/re construction of a public improvement	0006		INF_HMID_UN_20- 065-154- C933_PineForest_F &D	Flood and Drainage		
City of Friendswood	P-17-TX-48- HIM1	Rehabilitation/re construction of a public improvement	0006		INF_HMID_UN_20- 065-134- C451_Friendswood	Flood and Drainage		
Jefferson County	P-17-TX-48- HIM1	Rehabilitation/re construction of a public improvement	0006		INF_HMID_UN_20- 065-121- C408_JeffersonCou nty_F&D	Flood and Drainage		
League City	P-17-TX-48- HIM1	Rehabilitation/re construction of a public improvement	0006		INF_HMID_UN_20- 065-141- C780_LeagueCity_ F&D	Flood and Drainage		
Port Aransas	P-17-TX-48- HIM1	Rehabilitation/re construction of a public improvement	0006		INF_HMID_UN_20- 065-143- C811_PortAransas_ F&D	Flood and Drainage		
Rockport	P-17-TX-48- HIM1	Rehabilitation/re construction of a public improvement	0006		INF_HMID_UN_20- 065-090- C252_Rockport	Flood and Drainage Facilities		
Orange	P-17-TX-48- HIM1	Rehabilitation/re construction of a public improvement	0006		INF_HMID_UN_20- 065-140- C594_Orange_F&D	Flood and Drainage		
Victoria County	P-17-TX-48- HIM1	Rehabilitation/re construction of a public improvement	0006		INF_HMID_UN_20- 065-094- C262_VictoriaCount y_F&D	Flood and Drainage Facilities		
Dickinson	P-17-TX-48- HIM1	Rehabilitation/re construction of a public improvement	0006		INF_HMID_UN_20- 065-029- C096_Dickinson	Flood and Drainage Facilities		
Dayton	P-17-TX-48- HIM1	Rehabilitation/re construction of a public improvement	0006		INF_HMID_UN_20- 065-126- C437_Dayton	Flood and Drainage Facilities		
Bridge City	P-17-TX-48- HIM1	Rehabilitation/re construction of a public improvement	0006		INF_HMID_UN_20- 065-153- C929_BridgeCity_F &D	Flood and Drainage Facilities		
Aransas Pass	P-17-TX-48- HIM1	Rehabilitation/re construction of a public improvement	0006		INF_HMID_UN_20- 065-109- C303_AransasPass _F&D	Flood and Drainage Facilities		
Texas General Land Office	P-17-TX-48- HIM1	Rehabilitation/re construction of a public	0006		INF_HMID_UN_Gra nteeSupport[H5b]_F &D			Y



Responsible Organization	Grant Number	Activity Type	Project #	RLF	Activity #	Activity Title	PIA Name	Primary
Texas General Land Office	P-17-TX-48- HIM1	improvement	0006	1	INF_HMID_UN_Gra nteeSupport[H5b]_F &D			Y

 Projected Beneficiaries
 Total
 Low
 Mod
 Low/Mod%

 # of Persons
 2065
 450
 125
 27.85

Projected AccomplishmentsTotal# of Targeted Section 3 Labor Hours1# of Section 3 Labor Hours1# of Total Labor Hours1

of Elevated Structures

Activity funds eligible for DREF (Ike Only)

of cable feet of public utility

of Linear miles of Public Improvement

of Linear feet of Public Improvement 7817

LMI%: 27.85

Proposed budgets for organizations carrying out Activity:

Responsible OrganizationOrganization TypeProposed BudgetNederland, City ofLocal Government\$ 2,913,586.80

Location Description:

Construction shall take place in the City of Nederland at the Hill Terrace/Hilldale Site 1 -2 and Nederland Site 1 - 5.

Activity Description:

The City of Nederland shall replace storm sewer culverts, regrade roadside ditches, install outfall ditches with associated pavement repair, and complete associated appurtenances. These activities meets the urgent need national objective.

Environmental Assessment: UNDERWAY

Environmental Reviews: None

Activity Attributes

Subject to Section 3 Requirements: Yes

Activity Supporting Documents: None



Grantee Activity Number: INF_HMID_UN_20-065-149-C905_Nederland_SI

Activity Title: Street Improvements

Activity Type:

Construction/reconstruction of streets

Project Number:

0006

Projected Start Date:

03/26/2021

Project Draw Block by HUD:

Not Blocked

Activity Draw Block by HUD:

Not Blocked

Block Drawdown By Grantee:

Not Blocked

National Objective:

Urgent Need: A community development need having a particular urgency because existing conditions pose a serious and immediate

threat to the health and welfare of the community

Activity Status:

Under Way

Project Title:

Local Infrastructure Program

Projected End Date:

05/31/2026

Project Draw Block Date by HUD:

08/18/2026 by Steven Edwards

Activity Draw Block Date by HUD:

08/18/2026 by Steven Edwards

Total Budget:

Grant Number Total Budget Most Impacted and Distressed Budget

B-17-DM-48-0001 \$ 1,346,967.20 \$ 1,346,967.20

B-18-DP-48-0001 \$ 0.00 \$ 0.00

<u>Total:</u> **\$ 1,346,967.20 \$ 1,346,967.20**

Other Funds: \$ 0.00

Total: \$ 1,346,967.20

Benefit Report Type:

Area Benefit (Census)

Ancillary Activities

None

Projected Beneficiaries Total Low Mod Low/Mod%

of Persons 2065 450 125 27.85

Projected Accomplishments

of Linear feet of Public Improvement

7817



LMI%:	20.64
-------	-------

Proposed budgets for organizations carrying out Activity:

Responsible Organization Organization Type Proposed Budget

Nederland, City of Local Government \$1,346,967.20

Location Description:

Construction shall take place in the City of Nederland at Hill Terrace/ Hilldale Site 1 and 2, and Nederland Site 1-5.

Activity Description:

The City of Nederland shall reqork existing base, add additional flexible base, install two-course surface treatment, adjust water valve boxes and manhole tops, and complete all associated appurtenances. This activity shall meet the Urgent Need national objective through the use of census track block group LMISD.

Environmental Assessment: UNDERWAY

Environmental Reviews: None

Activity Attributes: None

Activity Supporting Documents: None



Grantee Activity Number: INF_HMID_UN_20-065-150-

C911_OrangeCounty_F&D

Activity Title: Flood and Drainage Facilities

Activity Type:

Rehabilitation/reconstruction of a public improvement

Project Number:

0006

Projected Start Date:

03/26/2021

Project Draw Block by HUD:

Not Blocked

Activity Draw Block by HUD:

Not Blocked

Block Drawdown By Grantee:

Not Blocked

National Objective:

Urgent Need: A community development need having a particular urgency because existing conditions pose a serious and immediate

threat to the health and welfare of the community

Activity Status:

Under Way

Project Title:

Local Infrastructure Program

Projected End Date:

06/30/2026

Project Draw Block Date by HUD:

08/18/2026 by Steven Edwards

Activity Draw Block Date by HUD:

Total Budget:

Grant Number Total Budget Most Impacted and Distressed Budget

B-17-DM-48-0001 \$ 10,934,201.04 \$ 10,934,201.04

B-18-DP-48-0001 \$ 0.00 \$ 0.00

<u>Total:</u> **\$ 10,934,201.04 \$ 10,934,201.04**

Other Funds: \$ 0.00

Total: \$ 10,934,201.04

Benefit Report Type:

Area Benefit (Census)

Responsible Organization	Grant Number	Activity Type	Project #	RLF	Activity #	Activity Title	PIA Name	Primary
Nederland, City of	P-17-TX-48- HIM1	Rehabilitation/re construction of a public improvement			INF_HMID_UN_20- 065-149- C905_Nederland_F &D	Flood and		
PORTLAND, CITY OF	P-17-TX-48- HIM1	Rehabilitation/re construction of a public improvement			INF_HMID_UN_20- 065-129- C440_Portland	Flood and Drainage		



Responsible Organization	Grant Number	Activity Type	Project #	RLF	Activity #	Activity Title	PIA Name	Primary
CORPUS CHRISTI, CITY OF	P-17-TX-48- HIM1	Rehabilitation/re construction of a public improvement	0006		INF_HMID_UN_20- 065-133- C445_CorpusChristi	Flood and Drainage		
Simonton, City of	P-17-TX-48- HIM1	Rehabilitation/re construction of a public improvement	0006		INF_HMID_UN_20- 065-131- C442_Simonton	Flood and Drainage		
Colorado, County of	P-17-TX-48- HIM1	Rehabilitation/re construction of a public improvement	0006		INF_HMID_UN_20- 065-079- C231_ColoradoCou nty	Flood and Drainage Facilities		
Wharton, County of	P-17-TX-48- HIM1	Rehabilitation/re construction of a public improvement	0006		INF_HMID_UN_20- 065-107- C294_WhartonCoun ty_F&D	Flood and Drainage Facilities		
PEARLAND, CITY OF	P-17-TX-48- HIM1	Rehabilitation/re construction of a public improvement	0006		INF_HMID_UN_20- 065-106- C288_Pearland	Flood and Drainage Facilities		
Pine Forest	P-17-TX-48- HIM1	Rehabilitation/re construction of a public improvement	0006		INF_HMID_UN_20- 065-154- C933_PineForest_F &D	Flood and Drainage		
City of Friendswood	P-17-TX-48- HIM1	Rehabilitation/re construction of a public improvement	0006		INF_HMID_UN_20- 065-134- C451_Friendswood	Flood and Drainage		
Jefferson County	P-17-TX-48- HIM1	Rehabilitation/re construction of a public improvement	0006		INF_HMID_UN_20- 065-121- C408_JeffersonCou nty_F&D	Flood and Drainage		
League City	P-17-TX-48- HIM1	Rehabilitation/re construction of a public improvement	0006		INF_HMID_UN_20- 065-141- C780_LeagueCity_ F&D	Flood and Drainage		
Port Aransas	P-17-TX-48- HIM1	Rehabilitation/re construction of a public improvement	0006		INF_HMID_UN_20- 065-143- C811_PortAransas_ F&D	Flood and Drainage		
Rockport	P-17-TX-48- HIM1	Rehabilitation/re construction of a public improvement	0006		INF_HMID_UN_20- 065-090- C252_Rockport	Flood and Drainage Facilities		
Orange	P-17-TX-48- HIM1	Rehabilitation/re construction of a public improvement	0006		INF_HMID_UN_20- 065-140- C594_Orange_F&D	Flood and Drainage		
Victoria County	P-17-TX-48- HIM1	Rehabilitation/re construction of a public improvement	0006		INF_HMID_UN_20- 065-094- C262_VictoriaCount y_F&D	Flood and Drainage Facilities		
Dickinson	P-17-TX-48- HIM1	Rehabilitation/re construction of a public improvement	0006		INF_HMID_UN_20- 065-029- C096_Dickinson	Flood and Drainage Facilities		
Dayton	P-17-TX-48- HIM1	Rehabilitation/re construction of a public improvement	0006		INF_HMID_UN_20- 065-126- C437_Dayton	Flood and Drainage Facilities		
Bridge City	P-17-TX-48- HIM1	Rehabilitation/re construction of a public improvement	0006		INF_HMID_UN_20- 065-153- C929_BridgeCity_F &D	Flood and Drainage Facilities		
Aransas Pass	P-17-TX-48- HIM1	Rehabilitation/re construction of a public improvement	0006		INF_HMID_UN_20- 065-109- C303_AransasPass _F&D	Flood and Drainage Facilities		
Texas General Land Office	P-17-TX-48- HIM1	Rehabilitation/re construction of a public	0006		INF_HMID_UN_Gra nteeSupport[H5b]_F &D			Y



Responsible Organization	Grant Number	Activity Type	Project #	RLF	Activity #	Activity Title	PIA Name	Primary
Texas General Land Office	P-17-TX-48- HIM1	improvement	0006	1	INF_HMID_UN_Gra nteeSupport[H5b]_F &D			Y

Projected BeneficiariesTotalLowModLow/Mod%# of Persons278250.00

Projected AccomplishmentsTotal# of Targeted Section 3 Labor Hours1# of Section 3 Labor Hours1# of Total Labor Hours1

cubic feet of stormwater storage added

of Elevated Structures

Activity funds eligible for DREF (Ike Only)

of cable feet of public utility

of Linear miles of Public Improvement

of Linear feet of Public Improvement 140812

LMI%: 31.89

Proposed budgets for organizations carrying out Activity:

Responsible OrganizationOrganization TypeProposed BudgetOrange, County ofLocal Government\$ 10,934,201.04

Location Description:

Construction shall take place in Orange County at Saxon Circle, Dixie Drive, Linscomb Road, S. Teal Road, N. Teal Road, N. Bilbo Road, N. Linscomb Road, Stallion Road, Rebel Road, Earsel Lane, Honeybee Lane, Linscomb "South" Road, Tulane Road, Granger Lane, JB Arrington Road, Duncanwoods Lane, Cajun Way, and Lawn Oak Drive.

Activity Description:

Orange County shall replace storm sewer culverts, regrade roadside ditches, install outfall ditches with associated pavement repair, and complete associated appurtenances. These activities meets the urgent need national objective.

Environmental Assessment: UNDERWAY

Environmental Reviews: None

Activity Attributes

Subject to Section 3 Requirements: Yes



Environmental Reviews:	None		
Activity Supporting Documents:		None	



Grantee Activity Number: INF_HMID_UN_20-065-151-

C916 TaylorLanding SI

Activity Title: Street Improvements

Activity Type:

Construction/reconstruction of streets

Project Number:

0006

Projected Start Date:

03/30/2021

Project Draw Block by HUD:

Not Blocked

Activity Draw Block by HUD:

Not Blocked

Block Drawdown By Grantee:

Not Blocked

National Objective:

Urgent Need: A community development need having a particular urgency because existing conditions pose a serious and immediate

threat to the health and welfare of the community

Activity Status:

Under Way

Project Title:

Local Infrastructure Program

Projected End Date:

06/30/2024

Project Draw Block Date by HUD:

08/18/2026 by Steven Edwards

Activity Draw Block Date by HUD:

Total Budget:

Grant Number Total Budget Most Impacted and Distressed Budget

B-17-DM-48-0001 \$ 1,175,313.00 \$ 1,175,313.00

B-18-DP-48-0001 \$ 0.00 \$ 0.00

<u>Total:</u> **\$ 1,175,313.00 \$ 1,175,313.00**

Other Funds: \$ 0.00

Total: \$ 1,175,313.00

Benefit Report Type:

Area Benefit (Survey)

Responsible Organization	Grant Number	Activity Type	Project #	RLF	Activity #	Activity Title	PIA Name	Primary
Rose Hill Acres, City of	P-17-TX-48- HIM1	Construction/rec onstruction of streets	0006		INF_HMID_UN_20- 065-148- C903_RoseHillAcre s_SI	Street		
Nome	P-17-TX-48- HIM1	Construction/rec onstruction of streets	0006		INF_HMID_UN_20- 065-027- C092_Nome	Street Improvements		



Responsible Organization	Grant Number	Activity Type	Project #	RLF	Activity #	Activity Title	PIA Name	Primary
Liberty, County of	P-17-TX-48- HIM1	Construction/rec onstruction of streets	0006		INF_HMID_UN_20- 065-095- C264_LibertyCounty	Street Improvements		
Vidor	P-17-TX-48- HIM1	Construction/rec onstruction of streets	0006		INF_HMID_UN_20- 065-120- C407_Vidor_SI	Street Improvements		
Lumberton	P-17-TX-48- HIM1	Construction/rec onstruction of streets	0006		INF_HMID_UN_20- 065-069- C195_Lumberton	Street Improvements		
Refugio County	P-17-TX-48- HIM1	Construction/rec onstruction of streets	0006		INF_HMID_UN_20- 065-110- C306_RefugioCount y_SI	Street Improvements		
San Jacinto County	P-17-TX-48- HIM1	Construction/rec onstruction of streets	0006		INF_HMID_UN_20- 065-093- C261_SanJacintoC ounty	Street Improvements		
Bevil Oaks	P-17-TX-48- HIM1	Construction/rec onstruction of streets	0006		INF_HMID_UN_20- 065-147- C902_BevilOaks_SI	Street Improvements		
Jasper County	P-17-TX-48- HIM1	Construction/rec onstruction of streets	0006		INF_HMID_UN_20- 065-013- C049_JasperCounty	Street Improvements		
Matagorda County	P-17-TX-48- HIM1	Construction/rec onstruction of streets	0006		INF_HMID_UN_20- 065-123- C430_MatagordaCo unty_SI	Street Improvements		
China	P-17-TX-48- HIM1	Construction/rec onstruction of streets	0006		INF_HMID_UN_20- 065-049- C156_China	Street Improvements		
Groves	P-17-TX-48- HIM1	Construction/rec onstruction of streets	0006		INF_HMID_UN_20- 065-039- C120_Groves_SI	Street Improvements		
Texas General Land Office	P-17-TX-48- HIM1	Construction/rec onstruction of streets	0006		INF_HMID_UN_Gra nteeSupport[H5b]_S I	Infrastructure Grantee Support for Subrecipient HMID UN Street Improvement Activities		Y

Projected BeneficiariesTotalLowModLow/Mod%# of Persons225154024.44

Projected AccomplishmentsTotal# of Targeted Section 3 Labor Hours1# of Section 3 Labor Hours1# of Total Labor Hours1# of Linear feet of Public Improvement7620

Proposed budgets for organizations carrying out Activity:

Responsible OrganizationOrganization TypeProposed BudgetTaylor LandingUnknown\$ 0.00Taylor Landing, City ofLocal Government\$ 1,173,343.00



Location Description:

Construction shall take place in the City of Taylor Landing at Country Club Road. This project constitutes a city-wide benefit to the persons of City of Taylor Landing.

Activity Description:

The City of Taylor Landing shall repair and reconstruct the driving surface, sub-grade, and road base by milling, applying asphalt, and striping of several streets with incidental repairs to roadside ditches located city-wide and shall complete all associated appurtenances. These activities will meet the urgent need national objective.

Environmental Assessment: UNDERWAY

Environmental Reviews: None

Activity Attributes

Subject to Section 3 Requirements: Yes

Activity Supporting Documents:

Document HP_LMISD_C916_TaylorLandingUN_SI.pdf



Grantee Activity Number: INF HMID UN 20-065-153-

C929 BridgeCity F&D

Activity Status:

Local Infrastructure Program

Projected End Date:

08/18/2026 by Steven Edwards

Project Draw Block Date by HUD:

Activity Draw Block Date by HUD:

Project Title:

Under Way

12/31/2027

Activity Title: Flood and Drainage Facilities

Activity Type:

Rehabilitation/reconstruction of a public improvement

Project Number:

0006

Projected Start Date:

07/15/2021

Project Draw Block by HUD:

Not Blocked

Activity Draw Block by HUD:

Not Blocked

Block Drawdown By Grantee:

Not Blocked

National Objective:

Urgent Need: A community development need having a particular urgency because existing conditions pose a serious and immediate threat to the health and welfare of the community

Total Budget:

Grant Number Total Budget Most Impacted and Distressed Budget

B-17-DM-48-0001 \$ 344,537.00 \$ 344,537.00

B-18-DP-48-0001 \$ 0.00 \$ 0.00

\$ 344,537.00 \$ 344,537.00 Total:

Other Funds: \$ 0.00

Total: \$ 344,537.00

Benefit Report Type:

Area Benefit (Survey)

Responsible Organization	Grant Number	Activity Type	Project #	RLF	Activity #	Activity Title	PIA Name	Primary
Nederland, City of	P-17-TX-48- HIM1	Rehabilitation/re construction of a public improvement			INF_HMID_UN_20- 065-149- C905_Nederland_F &D	Flood and		
PORTLAND, CITY OF	P-17-TX-48- HIM1	Rehabilitation/re construction of a public improvement			INF_HMID_UN_20- 065-129- C440_Portland	Flood and Drainage		



Responsible Organization	Grant Number	Activity Type	Project #	RLF	Activity #	Activity Title	PIA Name	Primary
CORPUS CHRISTI, CITY OF	P-17-TX-48- HIM1	Rehabilitation/re construction of a public improvement	0006		INF_HMID_UN_20- 065-133- C445_CorpusChristi	Flood and Drainage		
Orange, County of	P-17-TX-48- HIM1	Rehabilitation/re construction of a public improvement	0006		INF_HMID_UN_20- 065-150- C911_OrangeCount y_F&D	Flood and Drainage Facilities		
Simonton, City of	P-17-TX-48- HIM1	Rehabilitation/re construction of a public improvement	0006		INF_HMID_UN_20- 065-131- C442_Simonton	Flood and Drainage		
Colorado, County of	P-17-TX-48- HIM1	Rehabilitation/re construction of a public improvement	0006		INF_HMID_UN_20- 065-079- C231_ColoradoCou nty	Flood and Drainage Facilities		
Wharton, County of	P-17-TX-48- HIM1	Rehabilitation/re construction of a public improvement	0006		INF_HMID_UN_20- 065-107- C294_WhartonCoun ty_F&D	Flood and Drainage Facilities		
PEARLAND, CITY OF	P-17-TX-48- HIM1	Rehabilitation/re construction of a public improvement	0006		INF_HMID_UN_20- 065-106- C288_Pearland	Flood and Drainage Facilities		
Pine Forest	P-17-TX-48- HIM1	Rehabilitation/re construction of a public improvement	0006		INF_HMID_UN_20- 065-154- C933_PineForest_F &D	Flood and Drainage		
City of Friendswood	P-17-TX-48- HIM1	Rehabilitation/re construction of a public improvement	0006		INF_HMID_UN_20- 065-134- C451_Friendswood	Flood and Drainage		
Jefferson County	P-17-TX-48- HIM1	Rehabilitation/re construction of a public improvement	0006		INF_HMID_UN_20- 065-121- C408_JeffersonCou nty_F&D	Flood and Drainage		
League City	P-17-TX-48- HIM1	Rehabilitation/re construction of a public improvement	0006		INF_HMID_UN_20- 065-141- C780_LeagueCity_ F&D	Flood and Drainage		
Port Aransas	P-17-TX-48- HIM1	Rehabilitation/re construction of a public improvement	0006		INF_HMID_UN_20- 065-143- C811_PortAransas_ F&D	Flood and Drainage		
Rockport	P-17-TX-48- HIM1	Rehabilitation/re construction of a public improvement	0006		INF_HMID_UN_20- 065-090- C252_Rockport	Flood and Drainage Facilities		
Orange	P-17-TX-48- HIM1	Rehabilitation/re construction of a public improvement	0006		INF_HMID_UN_20- 065-140- C594_Orange_F&D	Flood and Drainage		
Victoria County	P-17-TX-48- HIM1	Rehabilitation/re construction of a public improvement	0006		INF_HMID_UN_20- 065-094- C262_VictoriaCount y_F&D	Flood and Drainage Facilities		
Dickinson	P-17-TX-48- HIM1	Rehabilitation/re construction of a public improvement	0006		INF_HMID_UN_20- 065-029- C096_Dickinson	Flood and Drainage Facilities		
Dayton	P-17-TX-48- HIM1	Rehabilitation/re construction of a public improvement	0006		INF_HMID_UN_20- 065-126- C437_Dayton	Flood and Drainage Facilities		
Aransas Pass	P-17-TX-48- HIM1	Rehabilitation/re construction of a public improvement	0006		INF_HMID_UN_20- 065-109- C303_AransasPass _F&D	Flood and Drainage Facilities		
Texas General Land Office	P-17-TX-48- HIM1	Rehabilitation/re construction of a public	0006		INF_HMID_UN_Gra nteeSupport[H5b]_F &D			Y



Responsible Organization	Grant Number	Activity Type	Project #	RLF	Activity #	Activity Title	PIA Name	Primary
Texas General Land Office	P-17-TX-48- HIM1	improvement	0006	1	INF_HMID_UN_Gra nteeSupport[H5b]_F &D			Y

 Projected Beneficiaries
 Total
 Low
 Mod
 Low/Mod%

 # of Persons
 7905
 1330
 1205
 32.07

Projected AccomplishmentsTotal# of Targeted Section 3 Labor Hours1# of Section 3 Labor Hours1# of Total Labor Hours1

cubic feet of stormwater storage added

of Elevated Structures

Activity funds eligible for DREF (Ike Only)

of cable feet of public utility

of Linear miles of Public Improvement

of Linear feet of Public Improvement 16092

Proposed budgets for organizations carrying out Activity:

Responsible Organization Organization Type Proposed Budget

Bridge City Local Government \$ 344,537.00

Location Description:

Construction shall take place at the Bridge City Marsh.

Activity Description:

Bridge City will shall deepen, widen, and regrade ditches and complete all associated appurtenances. These activities will meet low to moderate income and urgent need national objective.

Environmental Assessment: UNDERWAY

Environmental Reviews: None

Activity Attributes

Subject to Section 3 Requirements: Yes

Activity Supporting Documents:



Environmental Reviews: None

Document HP_LMISD_C929_BridgeCity_FD.pdf



Grantee Activity Number: INF HMID UN 20-065-153-

C929 BridgeCity_WF

Activity Title: Water Facilities

Activity Type:

Construction/reconstruction of water/sewer lines or systems

Project Number:

0006

Projected Start Date:

07/15/2021

Project Draw Block by HUD:

Not Blocked

Activity Draw Block by HUD:

Not Blocked

Block Drawdown By Grantee:

Not Blocked

National Objective:

Urgent Need: A community development need having a particular urgency because existing conditions pose a serious and immediate

threat to the health and welfare of the community

Activity Status:

Under Way

Project Title:

Local Infrastructure Program

Projected End Date:

12/31/2027

Project Draw Block Date by HUD:

08/18/2026 by Steven Edwards

Activity Draw Block Date by HUD:

Total Budget:

Grant Number Total Budget Most Impacted and Distressed Budget

B-17-DM-48-0001 \$ 1,690,540.54 \$ 1,690,540.54

B-18-DP-48-0001 \$ 0.00 \$ 0.00

\$ 1,690,540.54 \$ 1,690,540.54 Total:

Other Funds: \$ 0.00

Total: \$ 1,690,540.54

Benefit Report Type:

Area Benefit (Census)

Ancillary Activities

None

Projected Beneficiaries Total Mod Low Low/Mod%

of Persons 2995 825 27.55

Projected Accomplishments

Total 1

of Targeted Section 3 Labor Hours



LMI%:	32.14
# of public facilities	1
# of Linear feet of Public Improvement	
# of Linear miles of Public Improvement	
Activity funds eligible for DREF (Ike Only)	
# of Total Labor Hours	1
# Of Section 3 Labor Hours	1

Responsible OrganizationOrganization TypeProposed BudgetBridge CityLocal Government\$ 1,690,540.54

Location Description:

of Cootion 2 Labor Hausa

Construction shall take place in the following locations. Sunnyside Water Well - Sunnyside Dr. and W.Roundbunch Rd. 30.033845, -93.841642.

Activity Description:

Bridge City shall reconstruct the water well, install a chlorination building and permanent gas generator, and complete all associated appurtenances. These activities will meet low to moderate income and urgent need national objective.

Environmental Assessment: UNDERWAY

Environmental Reviews: None

Activity Attributes

Subject to Section 3 Requirements: Yes

Activity Supporting Documents: None



Grantee Activity Number: INF_HMID_UN_20-065-154-

C933 PineForest F&D

Activity Title: Flood and Drainage

Activity Type:

Rehabilitation/reconstruction of a public improvement

Project Number:

0006

Projected Start Date:

04/09/2021

Project Draw Block by HUD:

Not Blocked

Activity Draw Block by HUD:

Not Blocked

Block Drawdown By Grantee:

Not Blocked

National Objective:

Urgent Need: A community development need having a particular urgency because existing conditions pose a serious and immediate

threat to the health and welfare of the community

Activity Status:

Under Way

Project Title:

Local Infrastructure Program

Projected End Date:

08/31/2025

Project Draw Block Date by HUD:

08/18/2026 by Steven Edwards

Activity Draw Block Date by HUD:

Total Budget:

Grant Number Total Budget Most Impacted and Distressed Budget

B-17-DM-48-0001 \$ 2,000,000.00 \$ 2,000,000.00

B-18-DP-48-0001 \$ 0.00 \$ 0.00

<u>Total:</u> **\$ 2,000,000.00 \$ 2,000,000.00**

Other Funds: \$ 0.00

Total: \$ 2,000,000.00

Benefit Report Type:

Area Benefit (Survey)

Ancillary Activities

Responsible Organization	Grant Number	Activity Type	Project #	RLF	Activity #	Activity Title	PIA Name	Primary
Nederland, City of	P-17-TX-48- HIM1	Rehabilitation/re construction of a public improvement			INF_HMID_UN_20- 065-149- C905_Nederland_F &D	Flood and		
PORTLAND, CITY OF	P-17-TX-48- HIM1	Rehabilitation/re construction of a public improvement			INF_HMID_UN_20- 065-129- C440_Portland	Flood and Drainage		



Responsible Organization	Grant Number	Activity Type	Project #	RLF	Activity #	Activity Title	PIA Name	Primary
CORPUS CHRISTI, CITY OF	P-17-TX-48- HIM1	Rehabilitation/re construction of a public improvement	0006		INF_HMID_UN_20- 065-133- C445_CorpusChristi	Flood and Drainage		
Orange, County of	P-17-TX-48- HIM1	Rehabilitation/re construction of a public improvement	0006		INF_HMID_UN_20- 065-150- C911_OrangeCount y_F&D	Flood and Drainage Facilities		
Simonton, City of	P-17-TX-48- HIM1	Rehabilitation/re construction of a public improvement	0006		INF_HMID_UN_20- 065-131- C442_Simonton	Flood and Drainage		
Colorado, County of	P-17-TX-48- HIM1	Rehabilitation/re construction of a public improvement	0006		INF_HMID_UN_20- 065-079- C231_ColoradoCou nty	Flood and Drainage Facilities		
Wharton, County of	P-17-TX-48- HIM1	Rehabilitation/re construction of a public improvement	0006		INF_HMID_UN_20- 065-107- C294_WhartonCoun ty_F&D	Flood and Drainage Facilities		
PEARLAND, CITY OF	P-17-TX-48- HIM1	Rehabilitation/re construction of a public improvement	0006		INF_HMID_UN_20- 065-106- C288_Pearland	Flood and Drainage Facilities		
City of Friendswood	P-17-TX-48- HIM1	Rehabilitation/re construction of a public improvement	0006		INF_HMID_UN_20- 065-134- C451_Friendswood	Flood and Drainage		
Jefferson County	P-17-TX-48- HIM1	Rehabilitation/re construction of a public improvement	0006		INF_HMID_UN_20- 065-121- C408_JeffersonCou nty_F&D	Flood and Drainage		
League City	P-17-TX-48- HIM1	Rehabilitation/re construction of a public improvement	0006		INF_HMID_UN_20- 065-141- C780_LeagueCity_ F&D	Flood and Drainage		
Port Aransas	P-17-TX-48- HIM1	Rehabilitation/re construction of a public improvement	0006		INF_HMID_UN_20- 065-143- C811_PortAransas_ F&D	Flood and Drainage		
Rockport	P-17-TX-48- HIM1	Rehabilitation/re construction of a public improvement	0006		INF_HMID_UN_20- 065-090- C252_Rockport	Flood and Drainage Facilities		
Orange	P-17-TX-48- HIM1	Rehabilitation/re construction of a public improvement	0006		INF_HMID_UN_20- 065-140- C594_Orange_F&D	Flood and Drainage		
Victoria County	P-17-TX-48- HIM1	Rehabilitation/re construction of a public improvement	0006		INF_HMID_UN_20- 065-094- C262_VictoriaCount y_F&D	Flood and Drainage Facilities		
Dickinson	P-17-TX-48- HIM1	Rehabilitation/re construction of a public improvement	0006		INF_HMID_UN_20- 065-029- C096_Dickinson	Flood and Drainage Facilities		
Dayton	P-17-TX-48- HIM1	Rehabilitation/re construction of a public improvement	0006		INF_HMID_UN_20- 065-126- C437_Dayton	Flood and Drainage Facilities		
Bridge City	P-17-TX-48- HIM1	Rehabilitation/re construction of a public improvement	0006		INF_HMID_UN_20- 065-153- C929_BridgeCity_F &D	Flood and Drainage Facilities		
Aransas Pass	P-17-TX-48- HIM1	Rehabilitation/re construction of a public improvement	0006		INF_HMID_UN_20- 065-109- C303_AransasPass _F&D	Flood and Drainage Facilities		
Texas General Land Office	P-17-TX-48- HIM1	Rehabilitation/re construction of a public	0006		INF_HMID_UN_Gra nteeSupport[H5b]_F &D			Y



Responsible Organization	Grant Number	Activity Type	Project #	RLF	Activity #	Activity Title	PIA Name	Primary
Texas General Land Office	P-17-TX-48- HIM1	improvement	0006	1	INF_HMID_UN_Gra nteeSupport[H5b]_F &D			Y

 Projected Beneficiaries
 Total
 Low
 Mod
 Low/Mod%

 # of Persons
 605
 65
 65
 21.49

Projected AccomplishmentsTotal# of Targeted Section 3 Labor Hours1# of Section 3 Labor Hours1# of Total Labor Hours1

cubic feet of stormwater storage added

of Elevated Structures

Activity funds eligible for DREF (Ike Only)

of cable feet of public utility

of Linear miles of Public Improvement

of Linear feet of Public Improvement 20955

Proposed budgets for organizations carrying out Activity:

Responsible OrganizationOrganization TypeProposed BudgetPine ForestUnknown\$ 2,000,000.00

Location Description:

Construction shall take place in the City of Pine Forest at the Lakeview Cutoff Road, LeeAnn St. Outfall, Clarence St. Outfall, Sugarmill Rd. Outfall, Crter Rd Culvert Replacement, and Montrose Rd Restoration. This project constitutes a city-wide benefit to the persons of City of Pine Forest.

Activity Description:

The City of Pine Forest shall provide clearing and grubbing work, channel excavation, replacement of storm sewer culverts, regrading of roadside ditches, installation of concrete lining in specific ditch locations, installation of outfall ditches with associated pavement repair, and related appurtenances. These activities meets the urgent need national objective.

Environmental Assessment: UNDERWAY

Environmental Reviews: None

Activity Attributes

Subject to Section 3 Requirements: Yes

Activity Supporting Documents:



Environmental Reviews:	None
------------------------	------

Document HP_LMISD_C933_PineForest.pdf



Grantee Activity Number: INF HMID UN GranteeSupport[H5b] F&D

Activity Title: Infrastructure Grantee Support for

Subrecipient HMID UN Reconstruction of a

Under Way

08/25/2026

Activity Status:

Local Infrastructure Program

Projected End Date:

08/18/2026 by Steven Edwards

Project Draw Block Date by HUD:

Activity Draw Block Date by HUD:

Project Title:

Public Improvement

Activity Type:

Rehabilitation/reconstruction of a public improvement

Project Number:

0006

Projected Start Date:

08/25/2018

Project Draw Block by HUD:

Not Blocked

Activity Draw Block by HUD:

Not Blocked

Block Drawdown By Grantee:

Not Blocked

National Objective:

Urgent Need: A community development need having a particular urgency because existing conditions pose a serious and immediate threat to the health and welfare of the community

Total Budget:

Grant Number Total Budget Most Impacted and Distressed Budget

B-17-DM-48-0001 \$ 1,579,773.23 \$ 1,579,773.23

B-18-DP-48-0001 \$ 0.00 \$ 0.00

Total: \$ 1,579,773.23 \$ 1,579,773.23

Other Funds: \$ 0.00

Total: \$ 1,579,773.23

Benefit Report Type:

NA

Ancillary Activities

Responsible Organization	Grant Number	Activity Type	Project #	RLF	Activity #	Activity Title	PIA Name	Primary
Nederland, City of	P-17-TX-48- HIM1	Rehabilitation/re construction of a public improvement			INF_HMID_UN_20- 065-149- C905_Nederland_F &D	Flood and Drainage		
PORTLAND, CITY OF	P-17-TX-48- HIM1	Rehabilitation/re construction	0006		INF_HMID_UN_20- 065-129-	Flood and Drainage		



Responsible Organization	Grant Number	Activity Type	Project #	RLF	Activity #	Activity Title	PIA Name	Primary
PORTLAND, CITY OF	P-17-TX-48- HIM1	of a public improvement	0006		C440_Portland	Flood and Drainage		
CORPUS CHRISTI, CITY OF	P-17-TX-48- HIM1	Rehabilitation/re construction of a public improvement	0006		INF_HMID_UN_20- 065-133- C445_CorpusChristi	Flood and		
Orange, County of	P-17-TX-48- HIM1	Rehabilitation/re construction of a public improvement	0006		INF_HMID_UN_20- 065-150- C911_OrangeCount y_F&D	Flood and Drainage Facilities		
Simonton, City of	P-17-TX-48- HIM1	Rehabilitation/re construction of a public improvement	0006		INF_HMID_UN_20- 065-131- C442_Simonton	Flood and Drainage		
Colorado, County of	P-17-TX-48- HIM1	Rehabilitation/re construction of a public improvement	0006		INF_HMID_UN_20- 065-079- C231_ColoradoCou nty	Flood and Drainage Facilities		
Wharton, County of	P-17-TX-48- HIM1	Rehabilitation/re construction of a public improvement	0006		INF_HMID_UN_20- 065-107- C294_WhartonCoun ty_F&D	Flood and Drainage Facilities		
PEARLAND, CITY OF	P-17-TX-48- HIM1	Rehabilitation/re construction of a public improvement	0006		INF_HMID_UN_20- 065-106- C288_Pearland	Flood and Drainage Facilities		
Pine Forest	P-17-TX-48- HIM1	Rehabilitation/re construction of a public improvement	0006		INF_HMID_UN_20- 065-154- C933_PineForest_F &D	Flood and Drainage		
City of Friendswood	P-17-TX-48- HIM1	Rehabilitation/re construction of a public improvement	0006		INF_HMID_UN_20- 065-134- C451_Friendswood	Flood and Drainage		
Jefferson County	P-17-TX-48- HIM1	Rehabilitation/re construction of a public improvement	0006		INF_HMID_UN_20- 065-121- C408_JeffersonCou nty_F&D	Flood and Drainage		
League City	P-17-TX-48- HIM1	Rehabilitation/re construction of a public improvement	0006		INF_HMID_UN_20- 065-141- C780_LeagueCity_ F&D	Flood and Drainage		
Port Aransas	P-17-TX-48- HIM1	Rehabilitation/re construction of a public improvement	0006		INF_HMID_UN_20- 065-143- C811_PortAransas_ F&D	Flood and Drainage		
Rockport	P-17-TX-48- HIM1	Rehabilitation/re construction of a public improvement	0006		INF_HMID_UN_20- 065-090- C252_Rockport	Flood and Drainage Facilities		
Orange	P-17-TX-48- HIM1	Rehabilitation/re construction of a public improvement	0006		INF_HMID_UN_20- 065-140- C594_Orange_F&D	Flood and Drainage		
Victoria County	P-17-TX-48- HIM1	Rehabilitation/re construction of a public improvement	0006		INF_HMID_UN_20- 065-094- C262_VictoriaCount y_F&D	Flood and Drainage Facilities		
Dickinson	P-17-TX-48- HIM1	Rehabilitation/re construction of a public improvement	0006		INF_HMID_UN_20- 065-029- C096_Dickinson	Flood and Drainage Facilities		
Dayton	P-17-TX-48- HIM1	Rehabilitation/re construction of a public improvement	0006		INF_HMID_UN_20- 065-126- C437_Dayton	Flood and Drainage Facilities		
Bridge City	P-17-TX-48- HIM1	Rehabilitation/re construction of a public improvement	0006		INF_HMID_UN_20- 065-153- C929_BridgeCity_F &D	Flood and Drainage Facilities		



Responsible Organization	Grant Number	Activity Type	Project #	RLF	Activity #	Activity Title	PIA Name	Primary
Aransas Pass	P-17-TX-48- HIM1	Rehabilitation/re construction of a public			INF_HMID_UN_20- 065-109- C303_AransasPass	Flood and Drainage		

Responsible OrganizationOrganization TypeProposed BudgetTexas General Land OfficeState Agency\$ 1,579,773.23

Location Description:

Activity Description:

Infrastructure Grantee Support for Subrecipient HMID Urgent Need Income Reconstruction of a public improvement - see "Associated Activities" for full list of activities, beneficiaries, and accomplishments.

Environmental Assessment: EXEMPT

Environmental Reviews: None

Activity Attributes: None

Activity Supporting Documents: None



Grantee Activity Number: INF HMID UN GranteeSupport[H5b] PF

Activity Title: Infrastructure Grantee Support for

Subrecipient HMID UN Public Facilities

Activities

Activity Type:

Rehabilitation/reconstruction of public facilities

Project Number:

0006

Projected Start Date:

08/25/2018

Project Draw Block by HUD:

Not Blocked

Activity Draw Block by HUD:

Not Blocked

Block Drawdown By Grantee:

Not Blocked

National Objective:

Urgent Need: A community development need having a particular urgency because existing conditions pose a serious and immediate

threat to the health and welfare of the community

Activity Status:

Under Way

Project Title:

Local Infrastructure Program

Projected End Date:

08/25/2026

Project Draw Block Date by HUD:

08/18/2026 by Steven Edwards

Activity Draw Block Date by HUD:

Total Budget:

Grant Number Total Budget Most Impacted and Distressed Budget

B-17-DM-48-0001 \$ 485,747.45 \$ 485,747.45

B-18-DP-48-0001 \$ 0.00 \$ 0.00

<u>Total:</u> **\$ 485,747.45 \$ 485,747.45**

Other Funds: \$ 0.00

Total: \$ 485,747.45

Benefit Report Type:

NA

Ancillary Activities

Responsible Organization	Grant Number	Activity Type	Project #	RLF	Activity #	Activity Title	PIA Name	Primary
Aransas, County Of	P-17-TX-48- HIM1	Rehabilitation/re construction of public facilities	0006		INF_HMID_UN_20- 065-098- C270_AransasCoun ty_PF	Public Facilities		
Hardin, County of	P-17-TX-48- HIM1	Rehabilitation/re construction	0006		INF_HMID_UN_20- 065-145-	Public Facilities		



Responsible Organization	Grant Number	Activity Type	Project #	RLF	Activity #	Activity Title	PIA Name	Primary
Hardin, County of	P-17-TX-48- HIM1	of public facilities	0006		C857_HardinCounty _PF	Public Facilities		
CALHOUN COUNTY	P-17-TX-48- HIM1	Rehabilitation/re construction of public facilities	0006		INF_HMID_UN_20- 065-064- C182_CalhounCoun ty_PF	Public Facilities		
Refugio County	P-17-TX-48- HIM1	Rehabilitation/re construction of public facilities	0006		INF_HMID_UN_20- 065-110- C306_RefugioCount y_PF	Public Facilities		
Orange	P-17-TX-48- HIM1	Rehabilitation/re construction of public facilities	0006		INF_HMID_UN_20- 065-140- C594_Orange_PF	Public Facilities		

Responsible OrganizationOrganization TypeProposed BudgetTexas General Land OfficeState Agency\$ 485,747.45

Location Description:

Activity Description:

Infrastructure Grantee Support for Subrecipient HMID UN Public Facilities activities- see "Associated Activities" for full list of activities, beneficiaries and accomplishments.

Environmental Assessment: EXEMPT

Environmental Reviews: None

Activity Attributes: None

Activity Supporting Documents: None



Grantee Activity Number: INF HMID UN GranteeSupport[H5b] SI

Activity Title: Infrastructure Grantee Support for

Subrecipient HMID UN Street Improvement

Activities

Activity Type:

Construction/reconstruction of streets

Project Number:

0006

Projected Start Date:

08/25/2018

Project Draw Block by HUD:

Not Blocked

Activity Draw Block by HUD:

Not Blocked

Block Drawdown By Grantee:

Not Blocked

National Objective:

Urgent Need: A community development need having a particular urgency because existing conditions pose a serious and immediate

threat to the health and welfare of the community

Activity Status:

Under Way

Project Title:

Local Infrastructure Program

Projected End Date:

08/25/2026

Project Draw Block Date by HUD:

08/18/2026 by Steven Edwards

Activity Draw Block Date by HUD:

Total Budget:

Grant Number Total Budget Most Impacted and Distressed Budget

B-17-DM-48-0001 \$ 1,032,760.34 \$ 1,032,760.34

B-18-DP-48-0001 \$ 0.00 \$ 0.00

\$ 1,032,760.34 Total: \$ 1,032,760.34

Other Funds: \$ 0.00

Total: \$ 1,032,760.34

Benefit Report Type:

NA

Ancillary Activities

Responsible Organization	Grant Number	Activity Type	Project #	RLF	Activity #	Activity Title	PIA Name	Primary
Taylor Landing, City of	P-17-TX-48- HIM1	Construction/rec onstruction of streets	0006		INF_HMID_UN_20- 065-151- C916_TaylorLandin g_SI	Street Improvements		
Rose Hill Acres, City of	P-17-TX-48- HIM1	Construction/rec onstruction	0006		INF_HMID_UN_20- 065-148-	Street Improvements		



Responsible Organization	Grant Number	Activity Type	Project #	RLF	Activity #	Activity Title	PIA Name	Primary
Rose Hill Acres, City of	P-17-TX-48- HIM1	of streets	0006		C903_RoseHillAcre s_SI	Street Improvements		
Nome	P-17-TX-48- HIM1	Construction/rec onstruction of streets	0006		INF_HMID_UN_20- 065-027- C092_Nome	Street Improvements		
Liberty, County of	P-17-TX-48- HIM1	Construction/rec onstruction of streets	0006		INF_HMID_UN_20- 065-095- C264_LibertyCounty	Street Improvements		
Vidor	P-17-TX-48- HIM1	Construction/rec onstruction of streets	0006		INF_HMID_UN_20- 065-120- C407_Vidor_SI	Street Improvements		
Lumberton	P-17-TX-48- HIM1	Construction/rec onstruction of streets	0006		INF_HMID_UN_20- 065-069- C195_Lumberton	Street Improvements		
Refugio County	P-17-TX-48- HIM1	Construction/rec onstruction of streets	0006		INF_HMID_UN_20- 065-110- C306_RefugioCount y_SI	Street Improvements		
San Jacinto County	P-17-TX-48- HIM1	Construction/rec onstruction of streets	0006		INF_HMID_UN_20- 065-093- C261_SanJacintoC ounty	Street Improvements		
Bevil Oaks	P-17-TX-48- HIM1	Construction/rec onstruction of streets	0006		INF_HMID_UN_20- 065-147- C902_BevilOaks_SI	Street Improvements		
Jasper County	P-17-TX-48- HIM1	Construction/rec onstruction of streets	0006		INF_HMID_UN_20- 065-013- C049_JasperCounty	Street Improvements		
Matagorda County	P-17-TX-48- HIM1	Construction/rec onstruction of streets	0006		INF_HMID_UN_20- 065-123- C430_MatagordaCo unty_SI	Street Improvements		
China	P-17-TX-48- HIM1	Construction/rec onstruction of streets	0006		INF_HMID_UN_20- 065-049- C156_China	Street Improvements		
Groves	P-17-TX-48- HIM1	Construction/rec onstruction of streets	0006		INF_HMID_UN_20- 065-039- C120_Groves_SI	Street Improvements		

Responsible OrganizationOrganization TypeProposed BudgetTexas General Land OfficeState Agency\$ 1,032,760.34

Location Description:

Activity Description:

Infrastructure Grantee Support for Subrecipient HMID Urgent Need Street Improvement activities - see "Associated Activities" for full list of activities, beneficiaries, and accomplishments.



Environmental Assessment	: EXEMPT		
Environmental Reviews:	None		
Activity Attributes:	None		
Activity Supporting Documents:		None	



Grantee Activity Number: INF_HMID_UN_GranteeSupport[H5b]_WSF

Activity Title: Infrastructure Grantee Support for

Subrecipient HMID UN Water or Sewer lines

or systems Activities

Activity Type:

Construction/reconstruction of water/sewer lines or systems

Project Number:

0006

Projected Start Date:

08/25/2018

Project Draw Block by HUD:

Not Blocked

Activity Draw Block by HUD:

Not Blocked

Block Drawdown By Grantee:

Not Blocked

National Objective:

Urgent Need: A community development need having a particular urgency because existing conditions pose a serious and immediate

threat to the health and welfare of the community

Activity Status:

Under Way

Project Title:

Local Infrastructure Program

Projected End Date:

08/25/2026

Project Draw Block Date by HUD:

08/18/2026 by Steven Edwards

Activity Draw Block Date by HUD:

Total Budget:

Grant Number Total Budget Most Impacted and Distressed Budget

B-17-DM-48-0001 \$ 547,012.89 \$ 547,012.89

B-18-DP-48-0001 \$ 0.00 \$ 0.00

<u>Total:</u> **\$ 547,012.89 \$ 547,012.89**

Other Funds: \$ 0.00

Total: \$ 547,012.89

Benefit Report Type:

NΑ

Ancillary Activities

None



Activity Supporting Documents:

Responsible Organization
Texas General Land Office
State Agency
State

None



Grantee Activity Number: INF_SMID_LMI_20-065-002-B964_Moulton

Activity Title: Flood and Drainage Facilities

Activity Type:

Rehabilitation/reconstruction of a public improvement

Project Number:

0006

Projected Start Date:

11/06/2019

Project Draw Block by HUD:

Not Blocked

Activity Draw Block by HUD:

Not Blocked

Block Drawdown By Grantee:

Not Blocked

National Objective:

Low/Mod: Benefit to low- and moderate-income persons/families

Activity Status:

Completed

Project Title:

Local Infrastructure Program

Projected End Date:

09/30/2023

Project Draw Block Date by HUD:

08/18/2026 by Steven Edwards

Activity Draw Block Date by HUD:

Total Budget:

Grant Number Total Budget Most Impacted and Distressed Budget

B-17-DM-48-0001 \$ 263,295.00 \$ 0.00 B-18-DP-48-0001 \$ 0.00 \$ 0.00

<u>Total:</u> **\$ 263,295.00 \$ 0.00**

Other Funds: \$ 0.00

Total: \$ 263,295.00

Benefit Report Type:

Area Benefit (Survey)

Ancillary Activities

None

Projected Beneficiaries Total Low Mod Low/Mod%

of Persons 869 453 52.13

Projected Accomplishments Total

of Elevated Structures

of Linear feet of Public Improvement 950



Responsible Organization

Organization Type

Proposed Budget

Moulton, City of

Local Government

\$ 263,295.00

Location Description:

Construction shall take place in the City of Moulton on Cockrill Street.

Activity Description:

The City of Moulton shall install concrete lining on existing bar ditches, add new culverts along the roadway and driveway intersections, add a surface course pavement topping on Cockrill Street to restore the street to pre-construction condition, and complete associated appurtenances. These activities will meet low to moderate income national objective.

Environmental Assessment: COMPLETED

Environmental Reviews: None

Activity Attributes: None

Activity Supporting Documents:

Document HP_SUR_B964_Moulton.pdf



Grantee Activity Number: INF_SMID_LMI_20-065-011-C032_EagleLake

Activity Title: Sewer Facilities

Activity Type:

Construction/reconstruction of water/sewer lines or systems

Project Number:

0006

Projected Start Date:

12/02/2019

Project Draw Block by HUD:

Not Blocked

Activity Draw Block by HUD:

Not Blocked

Block Drawdown By Grantee:

Not Blocked

National Objective:

Low/Mod: Benefit to low- and moderate-income persons/families

Activity Status:

Completed

Project Title:

Local Infrastructure Program

Projected End Date:

09/30/2023

Project Draw Block Date by HUD:

08/18/2026 by Steven Edwards

Activity Draw Block Date by HUD:

Total Budget:

Grant Number Total Budget Most Impacted and Distressed Budget

B-17-DM-48-0001 \$ 219,972.50 \$ 0.00 B-18-DP-48-0001 \$ 0.00 \$ 0.00

\$ 219,972.50 Total: \$ 0.00

Other Funds: \$ 0.00

Total: \$ 219,972.50

Benefit Report Type:

Area Benefit (Survey)

Ancillary Activities

None

Projected Beneficiaries Total Mod Low/Mod% Low # of Persons 3610 1245 720 54.43

Projected Accomplishments Total 38

of public facilities



Responsible Organization

Organization Type

Proposed Budget

Eagle Lake, City of

Local Government

\$ 219,972.50

Location Description:

Construction shall take place in the City of Eagle Lake at Site 1 - Approximately 200 feet SE from the corner of W. Main Street and Austin Road, Site 2 - Approximately 435 feet SE from the corner of W. Main Street and Austin Road, Site 3 - Approximately 590 feet SE from the corner of W. Main Street and Austin Road, Site 4 - Approximately 115 feet SW of W.A. Street, between 509 W.A. Street and 511 W.A. Street, Site 5 - Approximately 150 feet WSW of the corner of W.A. Street and Hubbards Ferry Road, Site 6 - At the end of 415 W.A. Street, Site 7 - At the end of 315 W.A. Street, Site 8 - 13 - This site is within the Eagle Lake Golf Course, Site 14 - Corner of Golf Course Road and Boothe Drive, Site 15 - At the end of 600 Partridge Lane, Site 16 - 601 S. McCarty Avenue, Site 17 - 20 - by Eagle Lake Park on an unnamed street, Site 21 - Intersection of S. Lake Avenue and E.D. Street, Site 22 - Corner of 1st Street and E.C. Street, Site 23 - Approximately 40 feet WSW of where S. Lake Avenue ends, Site 24 - Approximately 90 feet SSW of where S. Lake Avenue ends, Site 25 - Approximately 100 feet South of where S. Lake Avenue ends, Site 26 - Approximately 175 feet SSW of where S. Lake Avenue ends, Site 27 - Corner of 1st Street and E.D. Street, Site 28 - Located at the dead end of 1st Street, Site 29 - Corner of 2nd Street and E.D. Street, Site 30 - Approximately 35 feet WSW of where 2nd Street dead-ends, Site 31 - Approximately 40 feet north of the 3rd Street and E.D. Street intersection, Site 32 - Approximately 35 feet WNW of the 3rd Street and E.D. Street intersection, Site 34 - Corner of 4th Street and E.D. Street, Site 35 - Corner of 4th Street and East E Street intersection, Site 34 - Corner of 4th Street and E.D. Street, Site 35 - Corner of 4th Street and Est E Street and Est E Street approximately 65 feet NNW of 7th Street.

Activity Description:

The City of Eagle Lake shall rehabilitate or replace brick manholes to include cover, frame, chimney, and barrel rehabilitation and complete associated appurtenances through reconstruction techniques that shall depend on the severity of the damage. In addition, improvements may include raising manhole rim elevation, installing stormwater-exclusion devices, and completing associated appurtenances. These activities will provide a city-wide benefit to the persons of Eagle Lake and therefore meet the low to moderate income national objective.

Environmental Assessment: COMPLETED

Environmental Reviews: None

Activity Attributes: None

Activity Supporting Documents:

Document HP_LMISD_C032_EagleLake.pdf



Grantee Activity Number: INF_SMID_LMI_20-065-012-C039_Goliad

Activity Title: Street Improvements

Activity Type:

Construction/reconstruction of streets

Project Number:

0006

Projected Start Date:

11/04/2019

Project Draw Block by HUD:

Not Blocked

Activity Draw Block by HUD:

Not Blocked

Block Drawdown By Grantee:

Not Blocked

National Objective:

Low/Mod: Benefit to low- and moderate-income persons/families

Activity Status:

Completed

Project Title:

Local Infrastructure Program

Projected End Date:

09/30/2023

Project Draw Block Date by HUD:

08/18/2026 by Steven Edwards

Activity Draw Block Date by HUD:

Total Budget:

Grant Number Total Budget Most Impacted and Distressed Budget

B-17-DM-48-0001 \$ 461,488.50 \$ 0.00
B-18-DP-48-0001 \$ 0.00 \$ 0.00

Total: \$ 461,488.50 \$ 0.00

Other Funds: \$ 0.00

Total: \$ 461,488.50

Benefit Report Type:

Area Benefit (Survey)

Ancillary Activities

Responsible Organization	Grant Number	Activity Type	Project #	RLF	Activity #	Activity Title	PIA Name	Primary
Todd Mission, City of	P-17-TX-48- HIM1	Construction/rec onstruction of streets	0006		INF_SMID_LMI_20- 065-059- C171_ToddMission _SI	Street Improvements		
Goliad, County of	P-17-TX-48- HIM1	Construction/rec onstruction of streets	0006		INF_SMID_LMI_20- 065-099- C271_GoliadCounty _SI	Street		
Austin County	P-17-TX-48- HIM1	Construction/rec onstruction of streets	0006		INF_SMID_LMI_20- 065-065- C184_AustinCoun	Street Improvements		



Responsible Organization	Grant Number	Activity Type	Project #	RLF	Activity #	Activity Title	PIA Name	Primary
Austin County	P-17-TX-48- HIM1	Construction/rec onstruction of streets	0006		ty	Street Improvements		
Yorktown, City of	P-17-TX-48- HIM1	Construction/rec onstruction of streets	0006		INF_SMID_LMI_20- 065-074- C201_Yorktown	Street Improvements		
YOAKUM, CITY OF	P-17-TX-48- HIM1	Construction/rec onstruction of streets	0006		INF_SMID_LMI_20- 065-085- C246_Yoakum_SI	Street Improvements		
Cuero, City of	P-17-TX-48- HIM1	Construction/rec onstruction of streets	0006		INF_SMID_LMI_20- 065-063- C181_Cuero_SI	Street Improvements		
Jackson, County of	P-17-TX-48- HIM1	Construction/rec onstruction of streets	0006		INF_SMID_LMI_20- 065-096- C267_JacksonCoun ty	Street Improvements		
Point Comfort City Hall	P-17-TX-48- HIM1	Construction/rec onstruction of streets	0006		INF_SMID_LMI_20- 065-076- C218_PointComfort _SI	Street Improvements		
Smiley, City of	P-17-TX-48- HIM1	Construction/rec onstruction of streets	0006		INF_SMID_LMI_20- 065-044- C130_Smiley	Street Improvements		
Brookshire, City of	P-17-TX-48- HIM1	Construction/rec onstruction of streets	0006		INF_HMID_LMI_20- 065-038- C119_Brookshire_S I	Street Improvements		
Walker County	P-17-TX-48- HIM1	Construction/rec onstruction of streets	0006		INF_SMID_LMI_20- 065-104- C279_WalkerCount v	Street Improvements		
Palacios	P-17-TX-48- HIM1	Construction/rec onstruction of streets	0006		INF_SMIÓ_LMI_20- 065-108- C295_Palacios	Street Improvements		
Texas General Land Office	P-17-TX-48- HIM1	Construction/rec onstruction of streets	0006		INE SMID I MI Gra	Infrastructure Grantee Support for Subrecipient SMID LMI Street Improvement Activities		Y

Projected BeneficiariesTotalLowModLow/Mod%# of Persons52111957.69

Projected Accomplishments

of Linear feet of Public Improvement

1630

Proposed budgets for organizations carrying out Activity:

Responsible OrganizationOrganization TypeProposed BudgetGoliad, City OfLocal Government\$ 461,488.50

Location Description:

Construction shall take place in the City of Goliad at East Franklin Street and South Duvall Street.

Activity Description:

The City of Goliad shall reconstruct the driving surface, sub-grade, and road base by excavating, salvaging, and reclaiming materials and applying concrete stabilizer, base materials, HMAC, and seal coating along East Franklin Street and South Duvall Street; excavate, regrade, and reshape adjacent drainage channel



improvements and driveway approaches along South Franklin and Duvall Streets; reconstruct adjacent RCP drainage culverts; install concrete headwall, safety end treatment, and guard fencing on water crossing; and complete associated appurtenances. These activities will meet low to moderate income national objective.

Environmental Assessment: COMPLETED

Environmental Reviews: None

Activity Attributes: None

Activity Supporting Documents:

Document HP_SUR_C039_Goliad.pdf



Grantee Activity Number: INF_SMID_LMI_20-065-015-C054_NewWaverly

Activity Title: Flood and Drainage Facilities

Activity Type:

Rehabilitation/reconstruction of a public improvement

Project Number:

0006

Projected Start Date:

12/08/2019

Project Draw Block by HUD:

Not Blocked

Activity Draw Block by HUD:

Not Blocked

Block Drawdown By Grantee:

Not Blocked

National Objective:

Low/Mod: Benefit to low- and moderate-income persons/families

Activity Status:

Under Way

Project Title:

Local Infrastructure Program

Projected End Date:

02/29/2024

Project Draw Block Date by HUD:

08/18/2026 by Steven Edwards

Activity Draw Block Date by HUD:

Total Budget:

Grant Number Total Budget Most Impacted and Distressed Budget

B-17-DM-48-0001 \$ 170,908.00 \$ 0.00
B-18-DP-48-0001 \$ 0.00 \$ 0.00

Total: \$ 170,908.00 \$ 0.00

Other Funds: \$ 0.00

Total: \$ 170,908.00

Benefit Report Type:

Area Benefit (Survey)

Ancillary Activities

None

Projected Beneficiaries Total Low Mod Low/Mod%

of Persons 1335 695 180 65.54

Projected Accomplishments Total

of Elevated Structures

of Linear feet of Public Improvement 1750



Responsible Organization

Organization Type

Proposed Budget

New Waverly

Unknown

\$ 170,908.00

Location Description:

Construction shall take place in the City of New Waverly at Longstreet Road and North East of Longstreet Road. This project

Activity Description:

The City of New Waverly shall replace storm sewer culverts, regrade roadside ditches, install outfall ditches with associated pavement repair, and complete associated appurtenances. These activities will meet low to moderate income national objective.

Environmental Assessment: UNDERWAY

Environmental Reviews: None

Activity Attributes: None

Activity Supporting Documents:

Document HP_LMISD_C054_NewWaverly.pdf



Grantee Activity Number: INF_SMID_LMI_20-065-016-

C056_BeeCounty_SF

Activity Title: Sewer Facilities

Activity Type:

Construction/reconstruction of water/sewer lines or systems

Project Number:

0006

Projected Start Date:

12/10/2019

Project Draw Block by HUD:

Not Blocked

Activity Draw Block by HUD:

Not Blocked

Block Drawdown By Grantee:

Not Blocked

National Objective:

Low/Mod: Benefit to low- and moderate-income persons/families

Activity Status:

Under Way

Project Title:

Local Infrastructure Program

Projected End Date:

02/28/2025

Project Draw Block Date by HUD:

08/18/2026 by Steven Edwards

Activity Draw Block Date by HUD:

Total Budget:

Grant Number Total Budget Most Impacted and Distressed Budget

B-17-DM-48-0001 \$ 67,245.65 \$ 0.00
B-18-DP-48-0001 \$ 0.00 \$ 0.00

Total: \$ 67,245.65 \$ 0.00

Other Funds: \$ 0.00

Total: \$ 67,245.65

Benefit Report Type:

Area Benefit (Survey)

Ancillary Activities

None

Projected BeneficiariesTotalLowModLow/Mod%# of Persons46924652.45

Projected AccomplishmentsTotal# of Linear feet of Public Improvement920# of public facilities1



Responsible Organization

Organization Type

Proposed Budget

Bee, County of

Local Government

\$ 67,245.65

Location Description:

Construction shall take place at the Pettus MUD Wastewater Treatment Plant and Lift Station.

Activity Description:

Bee County shall install a new 80 KW generator with a manual transfer switch and disconnect panel, including installation of concrete padding and electrical installation of generator and transfer switch, and complete associated appurtenances. Bee County shall also install a switch and direct burial cable to tie into the Lift Station, including trenching and complete associated appurtenances.

Environmental Assessment: UNDERWAY

Environmental Reviews: None

Activity Attributes: None

Activity Supporting Documents:

Document HP_SUR_C056_BeeCounty.pdf



Grantee Activity Number: INF_SMID_LMI_20-065-016-

C056_BeeCounty_WF

Activity Title: Water Facilities

Activity Type:

Construction/reconstruction of water/sewer lines or systems

Project Number:

0006

Projected Start Date:

12/10/2019

Project Draw Block by HUD:

Not Blocked

Activity Draw Block by HUD:

Not Blocked

Block Drawdown By Grantee:

Not Blocked

National Objective:

Low/Mod: Benefit to low- and moderate-income persons/families

Activity Status:

Under Way

Project Title:

Local Infrastructure Program

Projected End Date:

02/28/2025

Project Draw Block Date by HUD:

08/18/2026 by Steven Edwards

Activity Draw Block Date by HUD:

Total Budget:

Grant Number Total Budget Most Impacted and Distressed Budget

B-17-DM-48-0001 \$ 34,919.35 \$ 0.00
B-18-DP-48-0001 \$ 0.00 \$ 0.00

Total: \$ 34,919.35 \$ 0.00

Other Funds: \$ 0.00

Total: \$ 34,919.35

Benefit Report Type:

Area Benefit (Survey)

Ancillary Activities

None

Projected BeneficiariesTotalLowModLow/Mod%# of Persons46924652.45

Projected Accomplishments

of public facilities

1



Responsible Organization

Organization Type

Proposed Budget

Bee, County of Local Government

\$ 34,919.35

Location Description:

Construction shall take place in Bee County at the Pettus MUD Water Treatment Plant.

Activity Description:

Bee County shall install new 60 KW generator including installation of concrete padding and electrical installation of generator and all other associated appurtenances. These activities will meet low to moderate income national objective.

Environmental Assessment: UNDERWAY

Environmental Reviews: None

Activity Attributes: None

Activity Supporting Documents:

Document HP_SUR_C056_BeeCounty.pdf



Grantee Activity Number: INF_SMID_LMI_20-065-019-C065_PrairieView

Activity Title: Sewer Facilities

Activity Type:

Construction/reconstruction of water/sewer lines or systems

Project Number:

0006

Projected Start Date:

11/14/2019

Project Draw Block by HUD:

Not Blocked

Activity Draw Block by HUD:

Not Blocked

Block Drawdown By Grantee:

Not Blocked

National Objective:

Low/Mod: Benefit to low- and moderate-income persons/families

Activity Status:

Under Way

Project Title:

Local Infrastructure Program

Projected End Date:

02/29/2024

Project Draw Block Date by HUD:

08/18/2026 by Steven Edwards

Activity Draw Block Date by HUD:

Total Budget:

Total:

Grant Number Total Budget Most Impacted and Distressed Budget

\$ 0.00

B-17-DM-48-0001 \$ 743,141.00 \$ 0.00 B-18-DP-48-0001 \$ 0.00 \$ 0.00

\$ 743,141.00

Other Funds: \$ 0.00

Total: \$ 743,141.00

Benefit Report Type:

Area Benefit (Survey)

Ancillary Activities

None

Projected Beneficiaries Total Low Mod Low/Mod%

of Persons 1790 1130 230 75.98

Projected Accomplishments

of Linear feet of Public Improvement

of public facilities

31



Responsible Organization

Organization Type

Proposed Budget

City of Prairie View Local Government \$743,141.00

Location Description:

Construction shall take place in the City of Prairie View at Site 1 - Old Houston Hwy from Rosewood Dr. to east, Site 2 - Rosewood Drive from Old Houston Hwy to Blossom Road, Site 3 - East property line from Old Houston Hwy to Blossom Road, Site 4 - Alleyway from Rosewood Drive to the dead end, Site 5 - Lily Street from Rosewood Drive to dead end, Site 6 - Ezkiel Smith Street from dead end to dead end, Site 7 - Sharon Street from dead end to dead end, Site 8 - Fernwood Street from dead end to dead end, Site 9 - Azalea Street from dead end, Manholes - Old Houston Street 4 manholes, Rosewood Drive 6 manholes, East Property Line 5 manholes, Alleyway 1 manhole, Lily Street 2 manholes, Ezkiel Smith Street 3 manholes, Sharon Street 3 manholes, Fernwood Street 3 manholes, Azalea Street 4 manholes. This project constitutes a city-wide benefit to the persons of City of Prairie View.

Activity Description:

The City of Prairie View shall rehabilitate the existing sewer system by removing and replacing existing sewage lines, installing new manholes, providing service reconnections, and completing associated appurtenances. These activities will meet low to moderate income national objective.

Environmental Assessment: UNDERWAY

Environmental Reviews: None

Activity Attributes: None

Activity Supporting Documents:

Document HP_LMISD_C065_PrairieView.pdf



Grantee Activity Number: INF_SMID_LMI_20-065-020-

C066 CaldwellCounty

Activity Title: Flood and Drainage Facilities

Activity Type:

Rehabilitation/reconstruction of a public improvement

Project Number:

0006

Projected Start Date:

11/22/2019

Project Draw Block by HUD:

Not Blocked

Activity Draw Block by HUD:

Not Blocked

Block Drawdown By Grantee:

Not Blocked

National Objective:

Low/Mod: Benefit to low- and moderate-income persons/families

Activity Status:

Under Way

Project Title:

Local Infrastructure Program

Projected End Date:

12/31/2024

Project Draw Block Date by HUD:

08/18/2026 by Steven Edwards

Activity Draw Block Date by HUD:

Total Budget:

Grant Number Total Budget Most Impacted and Distressed Budget

B-17-DM-48-0001 \$ 1,459,404.69 \$ 0.00
B-18-DP-48-0001 \$ 0.00 \$ 0.00

Total: \$ 1,459,404.69 \$ 0.00

Other Funds: \$ 0.00

Total: \$ 1,459,404.69

Benefit Report Type:

Area Benefit (Census)

Ancillary Activities

None

 Projected Beneficiaries
 Total
 Low
 Mod
 Low/Mod%

 # of Persons
 26405
 9385
 6635
 60.67

Projected Accomplishments Total

of Elevated Structures

of Linear feet of Public Improvement 1200



Responsible Organization Organization Type Proposed Budget

Caldwell, County of Local Government \$ 1,459,404.69

Location Description:

Construction shall take place in Caldwell County at the San Marcos River Watershed and Plum Creek Watershed, Black Ankle Road, Biggs Road, Political Road and Witter Road.

Activity Description:

Caldwell County shall replace culverts and headwalls; conduct channel improvements, roadway reconstruction, and guardrail reconstruction; and complete associated appurtenances. These activities will meet low to moderate income national objective.

Environmental Assessment: UNDERWAY

Environmental Reviews: None

Activity Attributes: None

Activity Supporting Documents: None



Grantee Activity Number: INF_SMID_LMI_20-065-023-C082_Ganado

Activity Title: Sewer Facilities

Activity Type:

Construction/reconstruction of water/sewer lines or systems

Project Number:

0006

Projected Start Date:

12/11/2019

Project Draw Block by HUD:

Not Blocked

Activity Draw Block by HUD:

Not Blocked

Block Drawdown By Grantee:

Not Blocked

National Objective:

Low/Mod: Benefit to low- and moderate-income persons/families

Activity Status:

Completed

Project Title:

Local Infrastructure Program

Projected End Date:

02/28/2024

Project Draw Block Date by HUD:

08/18/2026 by Steven Edwards

Activity Draw Block Date by HUD:

Total Budget:

Grant Number Total Budget Most Impacted and Distressed Budget

B-17-DM-48-0001 \$ 420,013.00 \$ 0.00 B-18-DP-48-0001 \$ 0.00 \$ 0.00

<u>Total:</u> **\$ 420,013.00 \$ 0.00**

Other Funds: \$ 0.00

Total: \$ 420,013.00

Benefit Report Type:

Area Benefit (Survey)

Ancillary Activities

None

 Projected Beneficiaries
 Total
 Low
 Mod
 Low/Mod%

 # of Persons
 1755
 595
 370
 54.99

Projected Accomplishments Total

of Targeted Section 3 Labor Hours

of Section 3 Labor Hours

of Total Labor Hours



Activity funds eligible for DREF (Ike Only)

of Linear miles of Public Improvement

of Linear feet of Public Improvement

of public facilities 3

Proposed budgets for organizations carrying out Activity:

Responsible Organization Organization Proposed Budget

City of Ganado Inc Local Government \$420,013.00

Location Description:

Construction shall take place in the City of Ganado at City Wastewater Treatment Plant, Ash Drive Lift Station, and 3rd Street Lift Station. This project constitutes a city-wide benefit to the persons of City of Ganado.

Activity Description:

The City of Ganado shall rehabilitate existing lift stations, install permanently mounted power generators, and complete associated appurtenances. These activities will meet low to moderate income national objective.

Environmental Assessment: COMPLETED

Environmental Reviews: None

Activity Attributes: None

Activity Supporting Documents:

Document HP_LMISD_C082_Ganado.pdf



Grantee Activity Number: INF SMID LMI 20-065-032-C109 Edna

Activity Title: Sewer Facilities

Activity Type:

Construction/reconstruction of water/sewer lines or systems

Project Number:

0006

Projected Start Date:

01/06/2020

Project Draw Block by HUD:

Not Blocked

Activity Draw Block by HUD:

Not Blocked

Block Drawdown By Grantee:

Not Blocked

National Objective:

Low/Mod: Benefit to low- and moderate-income persons/families

Activity Status:

Under Way

Project Title:

Local Infrastructure Program

Projected End Date:

07/31/2024

Project Draw Block Date by HUD:

08/18/2026 by Steven Edwards

Activity Draw Block Date by HUD:

Total Budget:

Grant Number Total Budget Most Impacted and Distressed Budget

B-17-DM-48-0001 \$ 710,678.39 \$ 0.00 B-18-DP-48-0001 \$ 0.00 \$ 0.00

<u>Total:</u> **\$710,678.39 \$0.00**

Other Funds: \$ 0.00

Total: \$ 710,678.39

Benefit Report Type:

Area Benefit (Survey)

Ancillary Activities

None

Projected BeneficiariesTotalLowModLow/Mod%# of Persons2214212475.11

Projected Accomplishments Total

of Targeted Section 3 Labor Hours

of Section 3 Labor Hours

of Total Labor Hours



Activity funds eligible for DREF (Ike Only)

of Linear miles of Public Improvement

of Linear feet of Public Improvement 5784

of public facilities 20

Proposed budgets for organizations carrying out Activity:

Responsible Organization Organization Type Proposed Budget

Edna, City of Local Government \$710,678.39

Location Description:

Construction shall take place in the City of Edna at Roosevelt Street, Roosevelt Street Manhole Rehabilitation, Peabody Street, Peabody Street Manhole Rehabilitation, Williams Street, Williams Street Manhole Rehabilitation, Sample Street, Sample Street Manhole Rehabilitation, Navidad Street (FM 822), Navidad Street (FM 822) Manhole Rehabilitation, S. Bryan Street, S. Bryan Street Manhole Rehabilitation, Alley (between Kleas & N. East), Ash Street, and Ash Street Manhole Rehabilitation.

Activity Description:

The City of Edna shall replace approximately 5,784 linear feet of PVC sewer line and 20 manholes and complete associated appurtenances as needed. These activities will meet low to moderate income national objective.

Environmental Assessment: UNDERWAY

Environmental Reviews: None

Activity Attributes: None

Activity Supporting Documents:

Document SUR_C109_Edna.pdf



Grantee Activity Number: INF_SMID_LMI_20-065-033-C111_LaWard_SF

Activity Title: Sewer Facilities

Activity Type:

Construction/reconstruction of water/sewer lines or systems

Project Number:

0006

Projected Start Date:

12/08/2019

Project Draw Block by HUD:

Not Blocked

Activity Draw Block by HUD:

Not Blocked

Block Drawdown By Grantee:

Not Blocked

National Objective:

Low/Mod: Benefit to low- and moderate-income persons/families

Activity Status:

Under Way

Project Title:

Local Infrastructure Program

Projected End Date:

12/31/2024

Project Draw Block Date by HUD:

08/18/2026 by Steven Edwards

Activity Draw Block Date by HUD:

Total Budget:

Grant Number Total Budget Most Impacted and Distressed Budget

B-17-DM-48-0001 \$ 234,646.93 \$ 0.00 B-18-DP-48-0001 \$ 0.00 \$ 0.00

<u>Total:</u> **\$ 234,646.93 \$ 0.00**

Other Funds: \$ 0.00

Total: \$ 234,646.93

Benefit Report Type:

Area Benefit (Survey)

Ancillary Activities

None

Projected BeneficiariesTotalLowModLow/Mod%# of Persons190357055.26

Projected Accomplishments

of public facilities

4



Responsible Organization

Organization Type

Proposed Budget

Laward, City of

Local Government

\$ 234,646.93

Location Description:

Construction shall take place in the City of La Ward at City Wastewater Treatment Plant Sam Houston Street, Sewer Lift Station #1, Intersection of Rio Grande and Palacios Street, Sewer Lift Station #2 Intersection of SH 172 and W. Galveston Street and Sewer Lift Station #3, Intersection of SH 172 and FM 616. This project constitutes a city-wide benefit to the persons of City of La Ward.

Activity Description:

The City of La Ward shall furnish and install one 30KW permanent generator and three 35KW permanent generators, including all necessary components, and complete associated appurtenances. These activities will meet low to moderate income national objective.

Environmental Assessment: UNDERWAY

Environmental Reviews: None

Activity Attributes: None

Activity Supporting Documents:

Document HP_LMISD_C111_LaWardLMI_SF.pdf



Grantee Activity Number: INF_SMID_LMI_20-065-033-C111_LaWard_WF

Activity Title: Water Facilities

Activity Type:

Construction/reconstruction of water/sewer lines or systems

Project Number:

0006

Projected Start Date:

12/08/2019

Project Draw Block by HUD:

Not Blocked

Activity Draw Block by HUD:

Not Blocked

Block Drawdown By Grantee:

Not Blocked

National Objective:

Low/Mod: Benefit to low- and moderate-income persons/families

Activity Status:

Under Way

Project Title:

Local Infrastructure Program

Projected End Date:

12/31/2024

Project Draw Block Date by HUD:

08/18/2026 by Steven Edwards

Activity Draw Block Date by HUD:

Total Budget:

Grant Number Total Budget Most Impacted and Distressed Budget

B-17-DM-48-0001 \$ 65,150.07 \$ 0.00 B-18-DP-48-0001 \$ 0.00 \$ 0.00

<u>Total:</u> **\$ 65,150.07 \$ 0.00**

Other Funds: \$ 0.00

Total: \$ 65,150.07

Benefit Report Type:

Area Benefit (Survey)

Ancillary Activities

None

Projected Beneficiaries Total Low Mod Low/Mod%

of Persons 190 35 70 55.26

Projected Accomplishments Total

of public facilities 1



Responsible Organization

Organization Type

Proposed Budget

Laward, City of

Local Government

\$65,150.07

Location Description:

Construction shall take place in the City of La Ward at City Water Treatment Plant Intersection of SH 172 and Rio Grande Street. This project constitutes a city-wide benefit to the persons of City of La Ward.

Activity Description:

The City of La Ward shall furnish and install one 60KW permanent generator, including all necessary components, and complete associated appurtenances. These activities will meet low to moderate income national objective.

Environmental Assessment: UNDERWAY

Environmental Reviews: None

Activity Attributes: None

Activity Supporting Documents:

Document HP_LMISD_C111_LaWardLMI_WF.pdf



Grantee Activity Number: INF_SMID_LMI_20-065-035-C115_Wallis_PF

Activity Title: Public Facilities

Activity Type:

Rehabilitation/reconstruction of public facilities

Project Number:

0006

Projected Start Date:

12/09/2019

Project Draw Block by HUD:

Not Blocked

Activity Draw Block by HUD:

Not Blocked

Block Drawdown By Grantee:

Not Blocked

National Objective:

Low/Mod: Benefit to low- and moderate-income persons/families

Activity Status:

Under Way

Project Title:

Local Infrastructure Program

Projected End Date:

07/31/2024

Project Draw Block Date by HUD:

08/18/2026 by Steven Edwards

Activity Draw Block Date by HUD:

Total Budget:

Grant Number Total Budget Most Impacted and Distressed Budget

B-17-DM-48-0001 \$ 83,883.00 \$ 0.00
B-18-DP-48-0001 \$ 0.00 \$ 0.00

Total: \$ 83,883.00 \$ 0.00

Other Funds: \$ 0.00

Total: \$83,883.00

Benefit Report Type:

Area Benefit (Survey)

Ancillary Activities

Responsible Organization	Grant Number	Activity Type	Project #	RLF	Activity #	Activity Title	PIA Name	Primary
Gonzales County	P-17-TX-48- HIM1	Rehabilitation/re construction of public facilities	0006		INF_SMID_LMI_20- 065-047- C139_Gonzales	Public Facilities		
YOAKUM, CITY OF	P-17-TX-48- HIM1	Rehabilitation/re construction of public facilities	0006		INF_SMID_LMI_20- 065-085- C246_Yoakum_PF	Public Facilities		
Seadrift	P-17-TX-48- HIM1	Rehabilitation/re construction of public	0006		INF_SMID_LMI_20- 065-103- C278_Seadrift_PF	Public Facilities		



Responsible Organization	Grant Number	Activity Type	Project #	RLF	Activity #	Activity Title	PIA Name	Primary
Seadrift	P-17-TX-48- HIM1	facilities	0006		INF_SMID_LMI_20- 065-103- C278_Seadrift_PF	Public Facilities		
Texas General Land Office	P-17-TX-48- HIM1	Rehabilitation/re construction of public facilities	0006			Infrastructure Grantee Support for Subrecipient SMID LMI Public Facilities Activities		Y

 Projected Beneficiaries
 Total
 Low
 Mod
 Low/Mod%

 # of Persons
 1290
 338
 459
 61.78

Projected Accomplishments Total

of Elevated Structures

of public facilities

Proposed budgets for organizations carrying out Activity:

Wallis Unknown \$83,883.00

Location Description:

Construction will take place at City of Wallis Fire Station,6409 Guyler Street.

Activity Description:

The City of Wallis shall install a permanently mounted power generator at the City of Wallis Fire Station and complete associated appurtenances. These activities will meet low to moderate income national objective.

Environmental Assessment: UNDERWAY

Environmental Reviews: None

Activity Attributes: None

Activity Supporting Documents:



Environmental Reviews: None

Document HP_SUR_C115_WallisLMI_PF.pdf



Grantee Activity Number: INF_SMID_LMI_20-065-035-C115_Wallis_SF

Activity Title: Sewer Facilities

Activity Type:

Construction/reconstruction of water/sewer lines or systems

Project Number:

0006

Projected Start Date:

12/09/2019

Project Draw Block by HUD:

Not Blocked

Activity Draw Block by HUD:

Not Blocked

Block Drawdown By Grantee:

Not Blocked

National Objective:

Low/Mod: Benefit to low- and moderate-income persons/families

Activity Status:

Under Way

Project Title:

Local Infrastructure Program

Projected End Date:

07/31/2024

Project Draw Block Date by HUD:

08/18/2026 by Steven Edwards

Activity Draw Block Date by HUD:

Total Budget:

Grant Number Total Budget Most Impacted and Distressed Budget

B-17-DM-48-0001 \$ 344,844.00 \$ 0.00 B-18-DP-48-0001 \$ 0.00 \$ 0.00

<u>Total:</u> **\$ 344,844.00 \$ 0.00**

Other Funds: \$ 0.00

Total: \$ 344,844.00

Benefit Report Type:

Area Benefit (Survey)

Ancillary Activities

None

Projected Beneficiaries Total Low Mod Low/Mod%

of Persons 1290 338 459 61.78

Projected Accomplishments Total

of public facilities 3



Responsible Organization

Organization Type

Proposed Budget

Wallis Unknown

\$ 344,844.00

Location Description:

Construction will take place in the City of Wallis at Marek Street Lift Station - 7019 Marek Street, Janicek Street Lift Station - Janicek Street and Westfront Street and City Wastewater Treatment Plant - 7222 Railroad Street.

Activity Description:

The City of Wallis shall install permanently mounted power generators at the City Wastewater Treatment Plant and at two lift station locations and complete associated appurtenances. These activities will meet low to moderate income national objective.

Environmental Assessment: UNDERWAY

Environmental Reviews: None

Activity Attributes: None

Activity Supporting Documents:

Document HP_SUR_C115_WallisLMI_SF.pdf



Grantee Activity Number: INF_SMID_LMI_20-065-036-C116_Hallettsville

Activity Title: Flood and Drainage Facilities

Activity Type:

Rehabilitation/reconstruction of a public improvement

Project Number:

0006

Projected Start Date:

02/10/2020

Project Draw Block by HUD:

Not Blocked

Activity Draw Block by HUD:

Not Blocked

Block Drawdown By Grantee:

Not Blocked

National Objective:

Low/Mod: Benefit to low- and moderate-income persons/families

Activity Status:

Completed

Project Title:

Local Infrastructure Program

Projected End Date:

01/31/2024

Project Draw Block Date by HUD:

08/18/2026 by Steven Edwards

Activity Draw Block Date by HUD:

Total Budget:

Grant Number Total Budget Most Impacted and Distressed Budget

B-17-DM-48-0001 \$ 256,714.04 \$ 0.00 B-18-DP-48-0001 \$ 0.00 \$ 0.00

<u>Total:</u> **\$ 256,714.04 \$ 0.00**

Other Funds: \$ 0.00

Total: \$ 256,714.04

Benefit Report Type:

Area Benefit (Survey)

Ancillary Activities

None

Projected BeneficiariesTotalLowModLow/Mod%# of Persons694463.77

Total

of Elevated Structures

Projected Accomplishments

of Linear feet of Public Improvement 1668



Responsible Organization

Organization Type

Proposed Budget

Hallettsville, City of

Local Government

\$ 256,714.04

Location Description:

Construction shall take place in the City of Hattettsville at Dowling Street.

Activity Description:

The City of Hallettsville shall regrade 1,668 LF of roadside ditches, install 6 culvert crossings, and complete associated appurtenances. These activities will meet low to moderate income national objective.

Environmental Assessment: COMPLETED

Environmental Reviews: None

Activity Attributes: None

Activity Supporting Documents:

Document HP_SUR_C116_HallettsvilleLMI.pdf



Grantee Activity Number: INF SMID LMI 20-065-041-

C122 KarnesCounty

Activity Title: Flood and Drainage Facilities

Activity Type:

Rehabilitation/reconstruction of a public improvement

Project Number:

0006

Projected Start Date:

12/11/2019

Project Draw Block by HUD:

Not Blocked

Activity Draw Block by HUD:

Not Blocked

Block Drawdown By Grantee:

Not Blocked

National Objective:

Low/Mod: Benefit to low- and moderate-income persons/families

Activity Status:

Under Way

Project Title:

Local Infrastructure Program

Projected End Date:

02/29/2024

Project Draw Block Date by HUD:

08/18/2026 by Steven Edwards

Activity Draw Block Date by HUD:

Total Budget:

Grant Number Total Budget Most Impacted and Distressed Budget

B-17-DM-48-0001 \$ 158,775.00 \$ 0.00
B-18-DP-48-0001 \$ 0.00 \$ 0.00

Total: \$ 158,775.00 \$ 0.00

Other Funds: \$ 0.00

Total: \$ 158,775.00

Benefit Report Type:

Area Benefit (Survey)

Ancillary Activities

None

Projected Beneficiaries Total Low Mod Low/Mod%

of Persons 194 145 74.74

Projected Accomplishments Total

of Elevated Structures

of Linear feet of Public Improvement 90



Responsible Organization

Organization Type

Proposed Budget

Karnes, County of

Local Government

\$ 158,775.00

Location Description:

Construction shall take place in Karnes County at East Guadalupe Street and Andrews Street Intersection.

Activity Description:

Karnes County shall demolish and rebuild existing culvert, reinforce the road and area surrounding the culvert, and complete associated appurtenances. These activities will meet low to moderate income national objective.

Environmental Assessment: UNDERWAY

Environmental Reviews: None

Activity Attributes: None

Activity Supporting Documents:

Document HP_SUR_C122_KarnesCountyLMI.pdf



Grantee Activity Number: INF_SMID_LMI_20-065-044-C130_Smiley

Activity Title: Street Improvements

Activity Type:

Construction/reconstruction of streets

Project Number:

0006

Projected Start Date:

12/30/2019

Project Draw Block by HUD:

Not Blocked

Activity Draw Block by HUD:

Not Blocked

Block Drawdown By Grantee:

Not Blocked

National Objective:

Low/Mod: Benefit to low- and moderate-income persons/families

Activity Status:

Under Way

Project Title:

Local Infrastructure Program

Projected End Date:

02/29/2024

Project Draw Block Date by HUD:

08/18/2026 by Steven Edwards

Activity Draw Block Date by HUD:

Total Budget:

Grant Number Total Budget Most Impacted and Distressed Budget

B-17-DM-48-0001 \$ 585,837.20 \$ 0.00
B-18-DP-48-0001 \$ 0.00 \$ 0.00

Total: \$ 585,837.20 \$ 0.00

Other Funds: \$ 0.00

Total: \$ 585,837.20

Benefit Report Type:

Area Benefit (Survey)

Ancillary Activities

Responsible Organization	Grant Number	Activity Type	Project #	RLF	Activity #	Activity Title	PIA Name	Primary
Todd Mission, City of	P-17-TX-48- HIM1	Construction/rec onstruction of streets	0006		INF_SMID_LMI_20- 065-059- C171_ToddMission _SI	Street		
Goliad, County of	P-17-TX-48- HIM1	Construction/rec onstruction of streets	0006		INF_SMID_LMI_20- 065-099- C271_GoliadCounty _SI	Street		
Goliad, City Of	P-17-TX-48- HIM1	Construction/rec onstruction of streets	0006		INF_SMID_LMI_20- 065-012- C039_Goliad	Street Improvements		



Responsible Organization	Number Number	Activity Type	Project #	RLF	Activity #	Activity little	PIA Name	Primary
Austin County	P-17-TX-48- HIM1	Construction/rec onstruction of streets	0006		INF_SMID_LMI_20- 065-065- C184_AustinCounty	Street		
Yorktown, City of	P-17-TX-48- HIM1	Construction/rec onstruction of streets	0006		INF_SMID_LMI_20- 065-074- C201_Yorktown	Street Improvements		
YOAKUM, CITY OF	P-17-TX-48- HIM1	Construction/rec onstruction of streets	0006		INF_SMID_LMI_20- 065-085- C246_Yoakum_SI	Street Improvements		
Cuero, City of	P-17-TX-48- HIM1	Construction/rec onstruction of streets	0006		INF_SMID_LMI_20- 065-063- C181_Cuero_SI	Improvements		
Jackson, County of	P-17-TX-48- HIM1	Construction/rec onstruction of streets	0006		INF_SMID_LMI_20- 065-096- C267_JacksonCoun ty	Street		
Point Comfort City Hall	P-17-TX-48- HIM1	Construction/rec onstruction of streets	0006		INF_SMID_LMI_20- 065-076- C218_PointComfort _SI	Street Improvements		
Brookshire, City of	P-17-TX-48- HIM1	Construction/rec onstruction of streets	0006		INF_HMID_LMI_20- 065-038- C119_Brookshire_S I	Street Improvements		
Walker County	P-17-TX-48- HIM1	Construction/rec onstruction of streets	0006		INF_SMID_LMI_20- 065-104- C279_WalkerCount v	·		
Palacios	P-17-TX-48- HIM1	Construction/rec onstruction of streets	0006		INF_SMID_LMI_20- 065-108- C295_Palacios	Improvements		
Texas General Land Office	P-17-TX-48- HIM1	Construction/rec onstruction of streets	0006		INF_SMID_LMI_Gra nteeSupport[H5b]_S I	Infrastructure Grantee Support for Subrecipient SMID LMI Street Improvement Activities		Y
Projected Beneficia	ries			1	Total	Low	Mod	Low/Mod

Projected BeneficiariesTotalLowModLow/Mod?# of Persons58016015554.31

Projected Accomplishments

Responsible

Grant

Activity Type

Total

of Linear feet of Public Improvement

3910

Proposed budgets for organizations carrying out Activity:

Responsible Organization

Organization Type

Activity Title

Primary

Proposed Budget

Smiley, City of

Local Government

\$ 585,837.20

Location Description:

Construction shall take place in the City of Smiley at Beverly Street, Ellis Street, Bundick Street, Commerce Street and Steel Street. This project constitutes a city-wide benefit to the persons of City of Smiley.

Activity Description:

The City of Smiley shall repair, reconstruct, and improve the driving surface by paving and extending streets, regrading ditches, and installing driveway culverts and all associated appurtenances. These activities will meet low to moderate income national objective.



Environmental Assessment: UNDERWAY

Environmental Reviews: None

Activity Attributes: None

Activity Supporting Documents:

Document HP_LMISD_C130_SmileyLMI.pdf



Grantee Activity Number: INF_SMID_LMI_20-065-047-C139_Gonzales

Activity Title: Public Facilities

Activity Type:

Rehabilitation/reconstruction of public facilities

Project Number:

0006

Projected Start Date:

01/24/2020

Project Draw Block by HUD:

Not Blocked

Activity Draw Block by HUD:

Not Blocked

Block Drawdown By Grantee:

Not Blocked

National Objective:

Low/Mod: Benefit to low- and moderate-income persons/families

Activity Status:

Under Way

Project Title:

Local Infrastructure Program

Projected End Date:

09/30/2024

Project Draw Block Date by HUD:

08/18/2026 by Steven Edwards

Activity Draw Block Date by HUD:

Total Budget:

Grant Number Total Budget Most Impacted and Distressed Budget

B-17-DM-48-0001 \$ 737,200.25 \$ 0.00
B-18-DP-48-0001 \$ 0.00 \$ 0.00

Total: \$ 737,200.25 \$ 0.00

Other Funds: \$ 0.00

Total: \$ 737,200.25

Benefit Report Type:

Area Benefit (Survey)

Ancillary Activities

Responsible Organization	Grant Number	Activity Type	Project #	RLF	Activity #	Activity Title	PIA Name	Primary
YOAKUM, CITY OF	P-17-TX-48- HIM1	Rehabilitation/re construction of public facilities	0006		INF_SMID_LMI_20- 065-085- C246_Yoakum_PF	Public Facilities		
Wallis	P-17-TX-48- HIM1	Rehabilitation/re construction of public facilities	0006		INF_SMID_LMI_20- 065-035- C115_Wallis_PF	Public Facilities		
Seadrift	P-17-TX-48- HIM1	Rehabilitation/re construction of public	0006		INF_SMID_LMI_20- 065-103- C278_Seadrift_PF	Public Facilities		



Responsible Organization	Grant Number	Activity Type	Project #	RLF	Activity #	Activity Title	PIA Name	Primary
Seadrift	P-17-TX-48- HIM1	facilities	0006		INF_SMID_LMI_20- 065-103- C278_Seadrift_PF	Public Facilities		
Texas General Land Office	P-17-TX-48- HIM1	Rehabilitation/re construction of public facilities	0006		INF_SMID_LMI_Gra nteeSupport[H5b]_P F	Infrastructure Grantee Support for Subrecipient SMID LMI Public Facilities Activities		Y

 Projected Beneficiaries
 Total
 Low
 Mod
 Low/Mod%

 # of Persons
 3110
 1010
 630
 52.73

Projected Accomplishments Total

of Elevated Structures

of public facilities

Proposed budgets for organizations carrying out Activity:

Responsible Organization Organization Type Proposed Budget

Gonzales County Local Government \$ 737,200.25

Location Description:

Construction shall take place in Gonzales County at City of Smiley Wastewater Treatment Plant.

Activity Description:

Gonzales County shall install a radio communications tower and signal-boosting equipment at the City of Smiley Wastewater Treatment Plant (or Fire Station) and complete associated appurtenances. These activities will meet low to moderate income national objective by providing a city-wide benefit to Smiley and Nixon City.

Environmental Assessment: UNDERWAY

Environmental Reviews: None

Activity Attributes: None

Activity Supporting Documents:



Environmental Reviews: None

Document HP_LMISD_C139_PF.pdf



Grantee Activity Number: INF_SMID_LMI_20-065-051-C160_Nixon

Activity Title: Flood and Drainage Facilities

Activity Type:

Rehabilitation/reconstruction of a public improvement

Project Number:

0006

Projected Start Date:

02/05/2020

Project Draw Block by HUD:

Not Blocked

Activity Draw Block by HUD:

Not Blocked

Block Drawdown By Grantee:

Not Blocked

National Objective:

Low/Mod: Benefit to low- and moderate-income persons/families

Activity Status:

Under Way

Project Title:

Local Infrastructure Program

Projected End Date:

08/31/2026

Project Draw Block Date by HUD:

08/18/2026 by Steven Edwards

Activity Draw Block Date by HUD:

Total Budget:

Grant Number Total Budget Most Impacted and Distressed Budget

B-17-DM-48-0001 \$ 772,798.00 \$ 0.00 B-18-DP-48-0001 \$ 0.00 \$ 0.00

<u>Total:</u> **\$ 772,798.00 \$ 0.00**

Other Funds: \$ 0.00

Total: \$ 772,798.00

Benefit Report Type:

Area Benefit (Survey)

Ancillary Activities

None

Projected Beneficiaries Total Low Mod Low/Mod%

of Persons 2530 850 475 52.37

Projected Accomplishments Total

of Elevated Structures

of Linear feet of Public Improvement 2400



Responsible Organization

Organization Type

Proposed Budget

Nixon, City of

Local Government

\$ 772,798.00

Location Description:

Construction shall take place in the City of Nixon at Lee Avenue and Alleyway Between N. Nixon Avenue and N. Washington Avenue. This project constitutes a city-wide benefit to the persons of City of Nixon.

Activity Description:

The City of Nixon shall replace storm sewer culverts, increase the depth and width of a 130-acre drainage channel, reshape a 480-foot drainage channel, and complete associated appurtenances. These activities will meet low to moderate income national objective.

Environmental Assessment: UNDERWAY

Environmental Reviews: None

Activity Attributes: None

Activity Supporting Documents:

Document HP_LMISD_C160_Nixon.pdf



Grantee Activity Number: INF SMID LMI 20-065-052-C162 Iola

Activity Title: Flood and Drainage Facilities

Activity Type:

Rehabilitation/reconstruction of a public improvement

Project Number:

0006

Projected Start Date:

01/16/2020

Project Draw Block by HUD:

Not Blocked

Activity Draw Block by HUD:

Not Blocked

Block Drawdown By Grantee:

Not Blocked

National Objective:

Low/Mod: Benefit to low- and moderate-income persons/families

Activity Status:

Under Way

Project Title:

Local Infrastructure Program

Projected End Date:

06/30/2024

Project Draw Block Date by HUD:

08/18/2026 by Steven Edwards

Activity Draw Block Date by HUD:

Total Budget:

Grant Number Total Budget Most Impacted and Distressed Budget

B-17-DM-48-0001 \$ 167,996.00 \$ 0.00 B-18-DP-48-0001 \$ 0.00 \$ 0.00

<u>Total:</u> **\$ 167,996.00 \$ 0.00**

Other Funds: \$ 0.00

Total: \$ 167,996.00

Benefit Report Type:

Area Benefit (Survey)

Ancillary Activities

None

Projected Beneficiaries Total Low Mod Low/Mod%

of Persons 82 15 37 63.41

Projected Accomplishments Total

of Elevated Structures

of Linear feet of Public Improvement 7715



Responsible Organization

Organization Type

Proposed Budget

Iola, City Of

Local Government \$ 167,996.00

Location Description:

Construction shall take place in the City of Iola at Brazos Avenue, Dallas Street, Drainage area east of FM 39, Colorado Avenue, Fort Worth Street, Houston Street and Bulldog Lane.

Activity Description:

The City of Iola shall replace storm sewer culverts, regrade roadside ditches, install outfall ditches with associated pavement repair, and complete associated appurtenances. These activities will meet low to moderate income national objective.

Environmental Assessment: UNDERWAY

Environmental Reviews: None

Activity Attributes: None

Activity Supporting Documents:

Document HP_SUR_C162_lola.pdf



Grantee Activity Number: INF_SMID_LMI_20-065-053-C163_Shiner

Activity Title: Flood and Drainage Facilities

Activity Type:

Rehabilitation/reconstruction of a public improvement

Project Number:

0006

Projected Start Date:

02/10/2020

Project Draw Block by HUD:

Not Blocked

Activity Draw Block by HUD:

Not Blocked

Block Drawdown By Grantee:

Not Blocked

National Objective:

Low/Mod: Benefit to low- and moderate-income persons/families

Activity Status:

Completed

Project Title:

Local Infrastructure Program

Projected End Date:

02/29/2024

Project Draw Block Date by HUD:

08/18/2026 by Steven Edwards

Activity Draw Block Date by HUD:

Total Budget:

Total:

Grant Number Total Budget Most Impacted and Distressed Budget

\$ 0.00

B-17-DM-48-0001 \$ 273,818.00 \$ 0.00 B-18-DP-48-0001 \$ 0.00 \$ 0.00

\$ 273,818.00

Other Funds: \$ 0.00

Total: \$ 273,818.00

Benefit Report Type:

Area Benefit (Survey)

Ancillary Activities

None

Projected BeneficiariesTotalLowModLow/Mod%# of Persons221359.09

Projected Accomplishments Total

of Elevated Structures

of Linear feet of Public Improvement 850



Responsible Organization

Organization Type

Proposed Budget

Shiner, City of Local Government \$ 273,818.00

Location Description:

Construction shall take place in the City of Shiner at S. Mary Street.

Activity Description:

The City of Shiner shall remove and replace existing concrete; install storm sewer lines, inlets, and junctions; and complete associated appurtenances. These activities will meet low to moderate income national objective.

Environmental Assessment: COMPLETED

Environmental Reviews: None

Activity Attributes: None

Activity Supporting Documents:

Document HP_SUR_C163_ShinerLMI.pdf



Grantee Activity Number: INF SMID LMI 20-065-056-C167 Bedias

Activity Title: Flood and Drainage Facilities

Activity Type:

Rehabilitation/reconstruction of a public improvement

Project Number:

0006

Projected Start Date:

01/21/2020

Project Draw Block by HUD:

Not Blocked

Activity Draw Block by HUD:

Not Blocked

Block Drawdown By Grantee:

Not Blocked

National Objective:

Low/Mod: Benefit to low- and moderate-income persons/families

Activity Status:

Completed

Project Title:

Local Infrastructure Program

Projected End Date:

06/30/2024

Project Draw Block Date by HUD:

08/18/2026 by Steven Edwards

Activity Draw Block Date by HUD:

Total Budget:

Grant Number Total Budget Most Impacted and Distressed Budget

B-17-DM-48-0001 \$ 134,312.56 \$ 0.00 B-18-DP-48-0001 \$ 0.00 \$ 0.00

<u>Total:</u> **\$ 134,312.56 \$ 0.00**

Other Funds: \$ 0.00

Total: \$ 134,312.56

Benefit Report Type:

Area Benefit (Survey)

Ancillary Activities

None

Projected BeneficiariesTotalLowModLow/Mod%# of Persons62173380.65

Projected Accomplishments Total

of Elevated Structures

of Linear feet of Public Improvement 750



Responsible Organization

Organization Type

Proposed Budget

Bedias, City of

Local Government

\$ 134,312.56

Location Description:

Construction shall take place in the City of Bedias at West Main Loop.

Activity Description:

The City of Bedias shall replace storm sewer culverts, regrade roadside ditches, install outfall ditches with associated pavement repair, and complete associated appurtenances. These activities will meet low to moderate income national objective.

Environmental Assessment: UNDERWAY

Environmental Reviews: None

Activity Attributes: None

Activity Supporting Documents:

Document HP_SUR_C167_Bedias.pdf



Grantee Activity Number: INF SMID LMI 20-065-058-C170 Somerville

Activity Title: Flood and Drainage Facilities

Activity Type:

Rehabilitation/reconstruction of a public improvement

Project Number:

0006

Projected Start Date:

01/23/2020

Project Draw Block by HUD:

Not Blocked

Activity Draw Block by HUD:

Not Blocked

Block Drawdown By Grantee:

Not Blocked

National Objective:

Low/Mod: Benefit to low- and moderate-income persons/families

Activity Status:

Completed

Project Title:

Local Infrastructure Program

Projected End Date:

06/30/2024

Project Draw Block Date by HUD:

08/18/2026 by Steven Edwards

Activity Draw Block Date by HUD:

Total Budget:

Grant Number Total Budget Most Impacted and Distressed Budget

B-17-DM-48-0001 \$ 169,069.00 \$ 0.00 B-18-DP-48-0001 \$ 0.00 \$ 0.00

\$ 169,069.00 Total: \$ 0.00

Other Funds: \$ 0.00

Total: \$ 169,069.00

Benefit Report Type:

Area Benefit (Survey)

Ancillary Activities

None

Projected Beneficiaries Total Mod Low/Mod% Low # of Persons 237 40 97

Projected Accomplishments

of Targeted Section 3 Labor Hours

of Section 3 Labor Hours

of Total Labor Hours

Total

57.81



of Elevated Structures

Activity funds eligible for DREF (Ike Only)

of cable feet of public utility

of Linear miles of Public Improvement

of Linear feet of Public Improvement

2532

Proposed budgets for organizations carrying out Activity:

Responsible OrganizationOrganization TypeProposed BudgetSomervilleLocal Government\$ 169,069.00

Location Description:

Construction shall take place in the City of Somerville at 4th Street - Between Ave. F & EC, Between Ave. C & E to TX-36 and TX-36 to Tributary.

Activity Description:

The City of Somerville shall replace storm sewer culverts, regrade roadside ditches, install outfall ditches with associated pavement repair, and complete associated appurtenances. These activities will meet low to moderate income national objective.

Environmental Assessment: COMPLETED

Environmental Reviews: None

Activity Attributes: None

Activity Supporting Documents:

Document HP_SUR_C170_SomervilleLMI.pdf



Grantee Activity Number: INF_SMID_LMI_20-065-059-

C171 ToddMission F&D

Activity Title: Flood and Drainage Facilities

Activity Type:

Rehabilitation/reconstruction of a public improvement

Project Number:

0006

Projected Start Date:

01/24/2020

Project Draw Block by HUD:

Not Blocked

Activity Draw Block by HUD:

Not Blocked

Block Drawdown By Grantee:

Not Blocked

National Objective:

Low/Mod: Benefit to low- and moderate-income persons/families

Activity Status:

Under Way

Project Title:

Local Infrastructure Program

Projected End Date:

02/29/2024

Project Draw Block Date by HUD:

08/18/2026 by Steven Edwards

Activity Draw Block Date by HUD:

Total Budget:

Grant Number Total Budget Most Impacted and Distressed Budget

B-17-DM-48-0001 \$ 39,380.00 \$ 0.00 B-18-DP-48-0001 \$ 0.00 \$ 0.00 Total: \$ 39,380.00 \$ 0.00

Other Funds: \$ 0.00

Total: \$ 39,380.00

Benefit Report Type:

Area Benefit (Survey)

Ancillary Activities

None

Projected BeneficiariesTotalLowModLow/Mod%# of Persons1951289.47

Projected Accomplishments Total

of Elevated Structures

of Linear feet of Public Improvement 100



Responsible Organization

Organization Type

Proposed Budget

Todd Mission, City of

Local Government

\$ 39,380.00

Location Description:

Construction shall take place in the City of Todd Mission at Wildwood Lane.

Activity Description:

The City of Todd Mission shall replace storm sewer culverts, regrade roadside ditches, install outfall ditches with associated pavement repair, and complete associated appurtenances. These activities will meet low to moderate income national objective.

Environmental Assessment: UNDERWAY

Environmental Reviews: None

Activity Attributes: None

Activity Supporting Documents:

Document HP_SUR_C171_ToddMission_FD.pdf



Grantee Activity Number: INF SMID LMI 20-065-059-

C171_ToddMission_SI

Activity Title: Street Improvements

Activity Type:

Construction/reconstruction of streets

Project Number:

0006

Projected Start Date:

01/24/2020

Project Draw Block by HUD:

Not Blocked

Activity Draw Block by HUD:

Not Blocked

Block Drawdown By Grantee:

Not Blocked

National Objective:

Low/Mod: Benefit to low- and moderate-income persons/families

Activity Status:

Under Way

Project Title:

Local Infrastructure Program

Projected End Date:

02/29/2024

Project Draw Block Date by HUD:

08/18/2026 by Steven Edwards

Activity Draw Block Date by HUD:

Total Budget:

Grant Number Total Budget Most Impacted and Distressed Budget

B-17-DM-48-0001 \$ 129,691.00 \$ 0.00
B-18-DP-48-0001 \$ 0.00 \$ 0.00

Total: \$ 129,691.00 \$ 0.00

Other Funds: \$ 0.00

Total: \$ 129,691.00

Benefit Report Type:

Area Benefit (Survey)

Ancillary Activities

	ponsible anization	Grant Number	Activity Type	Project #	RLF	Activity #	Activity Title	PIA Name	Primary
Goliad	l, County of	P-17-TX-48- HIM1	Construction/rec onstruction of streets	0006		INF_SMID_LMI_20- 065-099- C271_GoliadCounty _SI	Street Improvements		
Golia	d, City Of	P-17-TX-48- HIM1	Construction/rec onstruction of streets	0006		INF_SMID_LMI_20- 065-012- C039_Goliad	Street Improvements		
Austi	in County	P-17-TX-48- HIM1	Construction/rec onstruction of streets	0006		INF_SMID_LMI_20- 065-065- C184_AustinCoun	Street Improvements		



Responsible Organization	Grant Number	Activity Type	Project #	RLF	Activity #	Activity Title	PIA Name	Primary
Austin County	P-17-TX-48- HIM1	Construction/rec onstruction of streets	0006		ty	Street Improvements		
Yorktown, City of	P-17-TX-48- HIM1	Construction/rec onstruction of streets	0006		INF_SMID_LMI_20- 065-074- C201_Yorktown	Street Improvements		
YOAKUM, CITY OF	P-17-TX-48- HIM1	Construction/rec onstruction of streets	0006		INF_SMID_LMI_20- 065-085- C246_Yoakum_SI	Street Improvements		
Cuero, City of	P-17-TX-48- HIM1	Construction/rec onstruction of streets	0006		INF_SMID_LMI_20- 065-063- C181_Cuero_SI	Street Improvements		
Jackson, County of	P-17-TX-48- HIM1	Construction/rec onstruction of streets	0006		INF_SMID_LMI_20- 065-096- C267_JacksonCoun ty	Street Improvements		
Point Comfort City Hall	P-17-TX-48- HIM1	Construction/rec onstruction of streets	0006		INF_SMID_LMI_20- 065-076- C218_PointComfort SI	Street Improvements		
Smiley, City of	P-17-TX-48- HIM1	Construction/rec onstruction of streets	0006		INF_SMID_LMI_20- 065-044- C130_Smiley	Street Improvements		
Brookshire, City of	P-17-TX-48- HIM1	Construction/rec onstruction of streets	0006		INF_HMID_LMI_20- 065-038- C119_Brookshire_S I	Street Improvements		
Walker County	P-17-TX-48- HIM1	Construction/rec onstruction of streets	0006		INF_SMID_LMI_20- 065-104- C279_WalkerCount v	Street Improvements		
Palacios	P-17-TX-48- HIM1	Construction/rec onstruction of streets	0006		INF_SMID_LMI_20- 065-108- C295_Palacios	Street Improvements		
Texas General Land Office	P-17-TX-48- HIM1	Construction/rec onstruction of streets	0006		INF_SMID_LMI_Gra nteeSupport[H5b]_S I	Infrastructure Grantee Support for Subrecipient SMID LMI Street Improvement Activities		Y

Projected BeneficiariesTotalLowModLow/Mod%# of Persons47241685.11

Projected Accomplishments
of Linear feet of Public Improvement

Total

610

Proposed budgets for organizations carrying out Activity:

Responsible Organization

Organization Type

Proposed Budget

Todd Mission, City of Local Government \$129,691.00

Location Description:

Construction shall take place in the City of Todd Mission at Renfaire Drive.

Activity Description:

The City of Todd Mission shall repair and reconstruct the driving surface, sub-grade, and road base by milling and applying asphalt with incidental repairs to roadside ditches and shall complete associated appurtenances. These activities will meet low to moderate income national objective.



Environmental Assessment: UNDERWAY

Environmental Reviews: None

Activity Attributes: None

Activity Supporting Documents:

Document HP_SUR_C171_ToddMission_SI.pdf



Grantee Activity Number: INF_SMID_LMI_20-065-063-C181_Cuero_F&D

Activity Title: Flood and Drainage Facilities

Activity Type:

Rehabilitation/reconstruction of a public improvement

Project Number:

0006

Projected Start Date:

02/14/2020

Project Draw Block by HUD:

Not Blocked

Activity Draw Block by HUD:

Not Blocked

Block Drawdown By Grantee:

Not Blocked

National Objective:

Low/Mod: Benefit to low- and moderate-income persons/families

Activity Status:

Under Way

Project Title:

Local Infrastructure Program

Projected End Date:

02/29/2024

Project Draw Block Date by HUD:

08/18/2026 by Steven Edwards

Activity Draw Block Date by HUD:

Total Budget:

Grant Number Total Budget Most Impacted and Distressed Budget

B-17-DM-48-0001 \$ 258,312.31 \$ 0.00 B-18-DP-48-0001 \$ 0.00 \$ 0.00

Total: \$ 258,312.31 \$ 0.00

Other Funds: \$ 0.00

Total: \$ 258,312.31

Benefit Report Type:

Area Benefit (Census)

Ancillary Activities

None

Projected BeneficiariesTotalLowModLow/Mod%# of Persons83043010063.86

Projected Accomplishments Total

of Targeted Section 3 Labor Hours

of Section 3 Labor Hours

of Total Labor Hours

No.

of Elevated Structures

Activity funds eligible for DREF (Ike Only)

of cable feet of public utility

of Linear miles of Public Improvement

of Linear feet of Public Improvement 2422

LMI%: 63.86

Proposed budgets for organizations carrying out Activity:

Cuero, City of Local Government \$ 258,312.31

Location Description:

Construction shall take place in the City of Cuero at Alonzo Street, Josephine Street, and Joseph Street.

Activity Description:

The City of Cuero shall install storm sewer line and inlets and complete associated appurtenances. These activities will meet low to moderate income national objective.

Environmental Assessment: UNDERWAY

Environmental Reviews: None

Activity Attributes: None

Activity Supporting Documents: None



Grantee Activity Number: INF_SMID_LMI_20-065-063-C181_Cuero_SF

Activity Title: Sewer Facilities

Activity Type:

Construction/reconstruction of water/sewer lines or systems

Project Number:

0006

Projected Start Date:

02/14/2020

Project Draw Block by HUD:

Not Blocked

Activity Draw Block by HUD:

Not Blocked

Block Drawdown By Grantee:

Not Blocked

National Objective:

Low/Mod: Benefit to low- and moderate-income persons/families

Activity Status:

Under Way

Project Title:

Local Infrastructure Program

Projected End Date:

02/29/2024

Project Draw Block Date by HUD:

08/18/2026 by Steven Edwards

Activity Draw Block Date by HUD:

Total Budget:

Grant Number Total Budget Most Impacted and Distressed Budget

B-17-DM-48-0001 \$ 454,852.73 \$ 0.00 B-18-DP-48-0001 \$ 0.00 \$ 0.00

<u>Total:</u> **\$ 454,852.73 \$ 0.00**

Other Funds: \$ 0.00

Total: \$ 454,852.73

Benefit Report Type:

Area Benefit (Census)

Ancillary Activities

None

Projected BeneficiariesTotalLowModLow/Mod%# of Persons83043010063.86

Projected Accomplishments Total

of Targeted Section 3 Labor Hours

of Section 3 Labor Hours

of Total Labor Hours



Activity funds eligible for DREF (Ike Only)

of Linear miles of Public Improvement

of Linear feet of Public Improvement

4320

of public facilities

LMI%: 63.86

Proposed budgets for organizations carrying out Activity:

Responsible Organization

Organization Type

Proposed Budget

Cuero, City of

Local Government

\$ 454,852.73

Location Description:

Construction shall take place in the City of Cuero at Alonzo Street, Alonzo Street, Josephine Street, Clarence Street, Kathryn Street, Carolyn Street and Joseph Street.

Activity Description:

The City of Cuero shall replace sanitary sewer main lines and manholes and complete associated appurtenances. These activities will meet low to moderate income national objective.

Environmental Assessment: UNDERWAY

Environmental Reviews: None

Activity Attributes: None

Activity Supporting Documents: None



Grantee Activity Number: INF_SMID_LMI_20-065-063-C181_Cuero_SI

Activity Title: Street Improvements

Activity Type:

Construction/reconstruction of streets

Project Number:

0006

Projected Start Date:

02/14/2020

Project Draw Block by HUD:

Not Blocked

Activity Draw Block by HUD:

Not Blocked

Block Drawdown By Grantee:

Not Blocked

National Objective:

Low/Mod: Benefit to low- and moderate-income persons/families

Activity Status:

Under Way

Project Title:

Local Infrastructure Program

Projected End Date:

02/29/2024

Project Draw Block Date by HUD:

08/18/2026 by Steven Edwards

Activity Draw Block Date by HUD:

Total Budget:

Grant Number Total Budget Most Impacted and Distressed Budget

B-17-DM-48-0001 \$ 432,728.38 \$ 0.00
B-18-DP-48-0001 \$ 0.00 \$ 0.00

Total: \$ 432,728.38 \$ 0.00

Other Funds: \$ 0.00

Total: \$ 432,728.38

Benefit Report Type:

Area Benefit (Census)

Ancillary Activities

Responsible Organization	Grant Number	Activity Type	Project #	RLF	Activity #	Activity Title	PIA Name	Primary
Todd Mission, City of	P-17-TX-48- HIM1	Construction/rec onstruction of streets	0006		INF_SMID_LMI_20- 065-059- C171_ToddMission _SI	Street Improvements		
Goliad, County of	P-17-TX-48- HIM1	Construction/rec onstruction of streets	0006		INF_SMID_LMI_20- 065-099- C271_GoliadCounty _SI	Street		
Goliad, City Of	P-17-TX-48- HIM1	Construction/rec onstruction of streets	0006		INF_SMID_LMI_20- 065-012- C039_Goliad	Street Improvements		



Responsible Organization	Grant Number	Activity Type	Project #	RLF	Activity #	Activity Title	PIA Name	Primary
Austin County	P-17-TX-48- HIM1	Construction/rec onstruction of streets	0006		INF_SMID_LMI_20- 065-065- C184_AustinCounty	Street Improvements		
Yorktown, City of	P-17-TX-48- HIM1	Construction/rec onstruction of streets	0006		INF_SMID_LMI_20- 065-074- C201_Yorktown	Street Improvements		
YOAKUM, CITY OF	P-17-TX-48- HIM1	Construction/rec onstruction of streets	0006		INF_SMID_LMI_20- 065-085- C246_Yoakum_SI	Street Improvements		
Jackson, County of	P-17-TX-48- HIM1	Construction/rec onstruction of streets	0006		INF_SMID_LMI_20- 065-096- C267_JacksonCoun ty	Street Improvements		
Point Comfort City Hall	P-17-TX-48- HIM1	Construction/rec onstruction of streets	0006		INF_SMID_LMI_20- 065-076- C218_PointComfort _SI	Street Improvements		
Smiley, City of	P-17-TX-48- HIM1	Construction/rec onstruction of streets	0006		INF_SMID_LMI_20- 065-044- C130_Smiley	Street Improvements		
Brookshire, City of	P-17-TX-48- HIM1	Construction/rec onstruction of streets	0006		INF_HMID_LMI_20- 065-038- C119_Brookshire_S I	Street Improvements		
Walker County	P-17-TX-48- HIM1	Construction/rec onstruction of streets	0006		INF_SMID_LMI_20- 065-104- C279_WalkerCount y	Street Improvements		
Palacios	P-17-TX-48- HIM1	Construction/rec onstruction of streets	0006		INF_SMID_LMI_20- 065-108- C295_Palacios	Street Improvements		
Texas General Land Office	P-17-TX-48- HIM1	Construction/rec onstruction of streets	0006		INF_SMID_LMI_Gra nteeSupport[H5b]_S I	Infrastructure Grantee Support for Subrecipient SMID LMI Street Improvement Activities		Y

Projected BeneficiariesTotalLowModLow/Mod%# of Persons83043010063.86

Total

Projected Accomplishments

of Targeted Section 3 Labor Hours

of Section 3 Labor Hours

of Total Labor Hours

Activity funds eligible for DREF (Ike Only)

of Linear miles of Public Improvement

of Linear feet of Public Improvement 4375

LMI%: 63.86

Proposed budgets for organizations carrying out Activity:

Responsible Organization Organization Type Proposed Budget

Cuero, City of Local Government \$432,728.38

Location Description:



Construction shall take place in the City of Cuero at Alonzo Street, Josephine Street, Kathryn Street, Carolyn Street, Joseph Street, and Clarence Street.

Activity Description:

The City of Cuero shall reclaim and stabilize existing roadways with prime coat, two-course seal coat, and concrete curb and shall complete associated appurtenances. These activities will meet low to moderate income national objective.

Environmental Assessment	: UNDERWAY		
Environmental Reviews:	None		
Activity Attributes:	None		
Activity Supporting Documents:		None	



Grantee Activity Number: INF_SMID_LMI_20-065-063-C181_Cuero_WF

Activity Title: Water Facilities

Activity Type:

Construction/reconstruction of water/sewer lines or systems

Project Number:

0006

Projected Start Date:

02/14/2020

Project Draw Block by HUD:

Not Blocked

Activity Draw Block by HUD:

Not Blocked

Block Drawdown By Grantee:

Not Blocked

National Objective:

Low/Mod: Benefit to low- and moderate-income persons/families

Activity Status:

Under Way

Project Title:

Local Infrastructure Program

Projected End Date:

02/29/2024

Project Draw Block Date by HUD:

08/18/2026 by Steven Edwards

Activity Draw Block Date by HUD:

Total Budget:

Grant Number Total Budget Most Impacted and Distressed Budget

B-17-DM-48-0001 \$ 277,889.00 \$ 0.00 B-18-DP-48-0001 \$ 0.00 \$ 0.00

<u>Total:</u> **\$ 277,889.00 \$ 0.00**

Other Funds: \$ 0.00

Total: \$ 277,889.00

Benefit Report Type:

Area Benefit (Census)

Ancillary Activities

None

Projected Beneficiaries Total Low Mod Low/Mod%

of Persons 830 430 100 63.86

763

Projected Accomplishments Total

of Targeted Section 3 Labor Hours

of Section 3 Labor Hours

of Total Labor Hours

Activity funds eligible for DREF (Ike Only)
of Linear miles of Public Improvement

of Linear feet of Public Improvement

3585

of public facilities

LMI%: 63.86

Proposed budgets for organizations carrying out Activity:

Responsible Organization

Organization Type

Proposed Budget

Cuero, City of

Local Government

\$ 277,889.00

Location Description:

Construction shall take place in the City of Cuero at Joseph Street, Kathryn Street, Carolyn Street, Alonzo Street, and Josephine Street.

Activity Description:

The City of Cuero shall replace a water main line, add a fire hydrant and water service, and complete associated appurtenances. These activities will meet low to moderate income national objective.

Environmental Assessment: UNDERWAY

Environmental Reviews: None

Activity Attributes: None

Activity Supporting Documents: None



Grantee Activity Number: INF_SMID_LMI_20-065-064-

C182_CalhounCounty_F&D

Activity Title: Flood and Drainage

Activity Type:

Rehabilitation/reconstruction of a public improvement

Project Number:

0006

Projected Start Date:

01/19/2020

Project Draw Block by HUD:

Not Blocked

Activity Draw Block by HUD:

Not Blocked

Block Drawdown By Grantee:

Not Blocked

National Objective:

Low/Mod: Benefit to low- and moderate-income persons/families

Activity Status:

Under Way

Project Title:

Local Infrastructure Program

Projected End Date:

10/30/2027

Project Draw Block Date by HUD:

08/18/2026 by Steven Edwards

Activity Draw Block Date by HUD:

Total Budget:

Grant Number Total Budget Most Impacted and Distressed Budget

B-17-DM-48-0001 \$ 1,255,490.58 \$ 0.00
B-18-DP-48-0001 \$ 0.00 \$ 0.00

Total: \$ 1,255,490.58 \$ 0.00

Other Funds: \$ 0.00

Total: \$ 1,255,490.58

Benefit Report Type:

Area Benefit (Survey)

Ancillary Activities

None

Projected BeneficiariesTotalLowModLow/Mod%# of Persons18011563.89

Projected Accomplishments Total

of Elevated Structures

of Linear feet of Public Improvement 21000



Proposed budgets for organizations carrying out Activity:

Responsible Organization

Organization Type

Proposed Budget

CALHOUN COUNTY

Local Government

\$ 1,255,490.58

Location Description:

Construction shall take place in Calhoun County at the Drainage Ditch Channel 1.5 Miles west of Lane Road, and Drainage Basin at the intersection of Wittnebert Rd and Carabajal Rd. Surveys were conducted for the persons benefitting from the projects in Calhoun County near the project area.

Activity Description:

Calhoun County shall install culverts and end treatments, excavate ditches, replace drainage pipes, and complete associated appurtenances. These activities will meet the low to moderate income national objective.

Environmental Assessment: UNDERWAY

Environmental Reviews: None

Activity Attributes: None

Activity Supporting Documents:

Document HP_SUR_C182_CalhounCountyLMI_FD_SMID.pdf



Grantee Activity Number: INF_SMID_LMI_20-065-065-

C184_AustinCounty

Activity Title: Street Improvements

Activity Type: Activity Status:

Construction/reconstruction of streets Under Way

Project Number: Project Title:

0006 Local Infrastructure Program

Projected Start Date: Projected End Date:

01/13/2020 10/31/2026

Project Draw Block by HUD: Project Draw Block Date by HUD:

Not Blocked 08/18/2026 by Steven Edwards

Activity Draw Block by HUD: Activity Draw Block Date by HUD:

Not Blocked

Block Drawdown By Grantee:Not Blocked

National Objective:

Low/Mod: Benefit to low- and moderate-income persons/families

Total Budget:

Grant Number Total Budget Most Impacted and Distressed Budget

B-17-DM-48-0001 \$ 3,207,453.50 \$ 0.00
B-18-DP-48-0001 \$ 0.00 \$ 0.00

Total: \$ 3,207,453.50 \$ 0.00

Other Funds: \$ 0.00

Total: \$ 3,207,453.50

Benefit Report Type:

Area Benefit (Survey)

Ancillary Activities

Responsible Organization	Grant Number	Activity Type	Project #	RLF	Activity #	Activity Title	PIA Name	Primary
Todd Mission, City of	P-17-TX-48- HIM1	Construction/rec onstruction of streets	0006		INF_SMID_LMI_20- 065-059- C171_ToddMission _SI	Street Improvements		
Goliad, County of	P-17-TX-48- HIM1	Construction/rec onstruction of streets	0006		INF_SMID_LMI_20- 065-099- C271_GoliadCounty _SI	Street		
Goliad, City Of	P-17-TX-48- HIM1	Construction/rec onstruction	0006		INF_SMID_LMI_20- 065-012-	Street Improvements		



Responsible Organization	Grant Number	Activity Type	Project #	RLF	Activity #	Activity Title	PIA Name	Primary
Goliad, City Of	P-17-TX-48- HIM1	of streets	0006		C039_Goliad	Street Improvements		
Yorktown, City of	P-17-TX-48- HIM1	Construction/rec onstruction of streets	0006		INF_SMID_LMI_20- 065-074- C201_Yorktown	Street Improvements		
YOAKUM, CITY OF	P-17-TX-48- HIM1	Construction/rec onstruction of streets	0006		INF_SMID_LMI_20- 065-085- C246_Yoakum_SI	Street Improvements		
Cuero, City of	P-17-TX-48- HIM1	Construction/rec onstruction of streets	0006		INF_SMID_LMI_20- 065-063- C181_Cuero_SI	Street Improvements		
Jackson, County of	P-17-TX-48- HIM1	Construction/rec onstruction of streets	0006		INF_SMID_LMI_20- 065-096- C267_JacksonCoun ty	Street Improvements		
Point Comfort City Hall	P-17-TX-48- HIM1	Construction/rec onstruction of streets	0006		INF_SMID_LMI_20- 065-076- C218_PointComfort SI	Street Improvements		
Smiley, City of	P-17-TX-48- HIM1	Construction/rec onstruction of streets	0006		INF_SMID_LMI_20- 065-044- C130_Smiley	Street Improvements		
Brookshire, City of	P-17-TX-48- HIM1	Construction/rec onstruction of streets	0006		INF_HMID_LMI_20- 065-038- C119_Brookshire_S I	Street Improvements		
Walker County	P-17-TX-48- HIM1	Construction/rec onstruction of streets	0006		INF_SMID_LMI_20- 065-104- C279_WalkerCount y	Street Improvements		
Palacios	P-17-TX-48- HIM1	Construction/rec onstruction of streets	0006		INF_SMID_LMI_20- 065-108- C295_Palacios	Street Improvements		
Texas General Land Office	P-17-TX-48- HIM1	Construction/rec onstruction of streets	0006		INF_SMID_LMI_Gra nteeSupport[H5b]_S I	Infrastructure Grantee Support for Subrecipient SMID LMI Street Improvement Activities		Y

 Projected Beneficiaries
 Total
 Low
 Mod
 Low/Mod%

 # of Persons
 859
 279
 175
 52.85

Projected Accomplishments

Total

of Linear feet of Public Improvement

360

Proposed budgets for organizations carrying out Activity:

Responsible OrganizationOrganization TypeProposed BudgetAustin CountyLocal Government\$ 3,207,453.50

Location Description:

Construction shall take place in Austin County at Wolchik Bridge, Korthauer Bridge, New Bremen Bridge, Yellow Rose Bridge, Peters San Felipe Road and Stockold Road. This project constitutes a city-wide benefit to the persons of City of San Felipe, as well as surveys of persons of the areas outside of the City of San Felipe.

Activity Description:

Austin County shall conduct roadway improvements by reconstructing the driving surface, subgrade, and road base by milling, applying asphalt, and striping of several streets and shall complete associated appurtenances.



Subrecipient shall also replace and install concrete bridges with slope paving and rip rap and complete associated appurtenances. These activities will meet low to moderate income national objective.

Environmental Assessment: UNDERWAY

Environmental Reviews: None

Activity Attributes: None

Activity Supporting Documents:

Document HP_SUR_C184_AustinCountyLMI.pdf



Grantee Activity Number: INF_SMID_LMI_20-065-067-

C193 Hempstead SF

Activity Title: Sewer Facilities

Activity Type:

Construction/reconstruction of water/sewer lines or systems

Project Number:

0006

Projected Start Date:

02/13/2020

Project Draw Block by HUD:

Not Blocked

Activity Draw Block by HUD:

Not Blocked

Block Drawdown By Grantee:

Not Blocked

National Objective:

Low/Mod: Benefit to low- and moderate-income persons/families

Activity Status:

Under Way

Project Title:

Local Infrastructure Program

Projected End Date:

02/29/2024

Project Draw Block Date by HUD:

08/18/2026 by Steven Edwards

Activity Draw Block Date by HUD:

Total Budget:

Grant Number Total Budget Most Impacted and Distressed Budget

B-17-DM-48-0001 \$ 230,287.34 \$ 0.00
B-18-DP-48-0001 \$ 0.00 \$ 0.00

Total: \$ 230,287.34 \$ 0.00

Other Funds: \$ 0.00

Total: \$ 230,287.34

Benefit Report Type:

Area Benefit (Survey)

Ancillary Activities

None

Projected BeneficiariesTotalLowModLow/Mod%# of Persons2791025896.06

Projected Accomplishments

of public facilities

1



Proposed budgets for organizations carrying out Activity:

Responsible Organization

Organization Type

Proposed Budget

Hempstead Unknown \$230,287.34

Location Description:

Construction shall take place in the City of Hempstead at RSVP Lift Station - North of Business HWY 290 at 600 Business Hwy 290 B.

Activity Description:

The City of Hempstead shall install a permanently mounted power generator at the City lift station and complete associated appurtenances. These activities will meet low to moderate income national objective.

Environmental Assessment: UNDERWAY

Environmental Reviews: None

Activity Attributes: None

Activity Supporting Documents:

Document HP_SUR_C193_HempsteadLMI_SF.pdf



Grantee Activity Number: INF_SMID_LMI_20-065-067-

C193 Hempstead WF

Activity Title: Water Facilities

Activity Type:

Construction/reconstruction of water/sewer lines or systems

Project Number:

0006

Projected Start Date:

02/13/2020

Project Draw Block by HUD:

Not Blocked

Activity Draw Block by HUD:

Not Blocked

Block Drawdown By Grantee:

Not Blocked

National Objective:

Low/Mod: Benefit to low- and moderate-income persons/families

Activity Status:

Under Way

Project Title:

Local Infrastructure Program

Projected End Date:

02/29/2024

Project Draw Block Date by HUD:

08/18/2026 by Steven Edwards

Activity Draw Block Date by HUD:

Total Budget:

Grant Number Total Budget Most Impacted and Distressed Budget

B-17-DM-48-0001 \$ 191,026.66 \$ 0.00
B-18-DP-48-0001 \$ 0.00 \$ 0.00

Total: \$ 191,026.66 \$ 0.00

Other Funds: \$ 0.00

Total: \$ 191,026.66

Benefit Report Type:

Area Benefit (Survey)

Ancillary Activities

None

Projected BeneficiariesTotalLowModLow/Mod%# of Persons63053235129071.77

Projected Accomplishments

of public facilities

1



Proposed budgets for organizations carrying out Activity:

Responsible Organization

Organization Type

Proposed Budget

Hempstead Unknown \$191,026.66

Location Description:

Construction shall take place in the City of Hempstead Blasingame Water Treatment Plant - 21898 Blasingame Road. This project constitutes a city-wide benefit to the persons of City of Hempstead.

Activity Description:

The City of Hempstead shall install a permanently mounted power generator at the City water treatment plant and complete associated appurtenances. These activities will meet low to moderate income national objective.

Environmental Assessment: UNDERWAY

Environmental Reviews: None

Activity Attributes: None

Activity Supporting Documents:

Document HP_LMISD_C193_HempsteadLMI_WF.pdf



Grantee Activity Number: INF_SMID_LMI_20-065-074-C201_Yorktown

Activity Title: Street Improvements

Activity Type:

Construction/reconstruction of streets

Project Number:

0006

Projected Start Date:

02/03/2020

Project Draw Block by HUD:

Not Blocked

Activity Draw Block by HUD:

Not Blocked

Block Drawdown By Grantee:

Not Blocked

National Objective:

Low/Mod: Benefit to low- and moderate-income persons/families

Activity Status:

Completed

Project Title:

Local Infrastructure Program

Projected End Date:

10/31/2023

Project Draw Block Date by HUD:

08/18/2026 by Steven Edwards

Activity Draw Block Date by HUD:

08/18/2026 by Steven Edwards

Total Budget:

Grant Number Total Budget Most Impacted and Distressed Budget

B-17-DM-48-0001 \$ 793,105.00 \$ 0.00
B-18-DP-48-0001 \$ 0.00 \$ 0.00

Total: \$ 793,105.00 \$ 0.00

Other Funds: \$ 0.00

Total: \$ 793,105.00

Benefit Report Type:

Area Benefit (Survey)

Ancillary Activities

Responsible Organization	Grant Number	Activity Type	Project #	RLF	Activity #	Activity Title	PIA Name	Primary
Todd Mission, City of	P-17-TX-48- HIM1	Construction/rec onstruction of streets	0006		INF_SMID_LMI_20- 065-059- C171_ToddMission _SI	Street		
Goliad, County of	P-17-TX-48- HIM1	Construction/rec onstruction of streets	0006		INF_SMID_LMI_20- 065-099- C271_GoliadCounty _SI	Street		
Goliad, City Of	P-17-TX-48- HIM1	Construction/rec onstruction of streets	0006		INF_SMID_LMI_20- 065-012- C039_Goliad	Street Improvements		



Responsible Organization	Grant Number	Activity Type	Project #	RLF	Activity #	Activity Title	PIA Name	Primary
Austin County	P-17-TX-48- HIM1	Construction/rec onstruction of streets	0006		INF_SMID_LMI_20- 065-065- C184_AustinCounty	Street Improvements		
YOAKUM, CITY OF	P-17-TX-48- HIM1	Construction/rec onstruction of streets	0006		INF_SMID_LMI_20- 065-085- C246_Yoakum_SI	Street Improvements		
Cuero, City of	P-17-TX-48- HIM1	Construction/rec onstruction of streets	0006		INF_SMID_LMI_20- 065-063- C181_Cuero_SI	Street Improvements		
Jackson, County of	P-17-TX-48- HIM1	Construction/rec onstruction of streets	0006		INF_SMID_LMI_20- 065-096- C267_JacksonCoun ty	Street Improvements		
Point Comfort City Hall	P-17-TX-48- HIM1	Construction/rec onstruction of streets	0006		INF_SMID_LMI_20- 065-076- C218_PointComfort SI	Street Improvements		
Smiley, City of	P-17-TX-48- HIM1	Construction/rec onstruction of streets	0006		INF_SMID_LMI_20- 065-044- C130_Smiley	Street Improvements		
Brookshire, City of	P-17-TX-48- HIM1	Construction/rec onstruction of streets	0006		INF_HMID_LMI_20- 065-038- C119_Brookshire_S	Street Improvements		
Walker County	P-17-TX-48- HIM1	Construction/rec onstruction of streets	0006		INF_SMID_LMI_20- 065-104- C279_WalkerCount v	Street Improvements		
Palacios	P-17-TX-48- HIM1	Construction/rec onstruction of streets	0006		INF_SMID_LMI_20- 065-108- C295_Palacios	Street Improvements		
Texas General Land Office	P-17-TX-48- HIM1	Construction/rec onstruction of streets	0006		INF_SMID_LMI_GranteeSupport[H5b]_S	Infrastructure Grantee Support for Subrecipient SMID LMI Street Improvement Activities		Y
Projected Beneficiar	ries			1	Total	Low	Mod	Low/Mod ⁹

Projected Accomplishments

Total

5

21

45

of Linear feet of Public Improvement

2500

Proposed budgets for organizations carrying out Activity:

Responsible Organization

Organization Type

Proposed Budget

57.78

Yorktown, City of

of Persons

Local Government

\$ 793,105.00

Location Description:

Construction shall take place in the City of Yorktown at West 6th Street.

Activity Description:

The City of Yorktown shall repair and reconstruct the driving surface, sub-grade, and road base by milling, applying asphalt, and striping of the street with incidental repairs to roadside ditches and shall complete associated appurtenances. These activities will meet low to moderate income national objective.



Environmental Assessment: COMPLETED

Environmental Reviews: None

Activity Attributes: None

Activity Supporting Documents:

Document HP_SUR_C201_YorktownLMI.pdf



Grantee Activity Number: INF_SMID_LMI_20-065-075-C203_Gonzales_SF

Activity Title: Sewer Facilities

Activity Type:

Construction/reconstruction of water/sewer lines or systems

Project Number:

0006

Projected Start Date:

02/10/2020

Project Draw Block by HUD:

Not Blocked

Activity Draw Block by HUD:

Not Blocked

Block Drawdown By Grantee:

Not Blocked

National Objective:

Low/Mod: Benefit to low- and moderate-income persons/families

Activity Status:

Under Way

Project Title:

Local Infrastructure Program

Projected End Date:

02/28/2024

Project Draw Block Date by HUD:

08/18/2026 by Steven Edwards

Activity Draw Block Date by HUD:

Total Budget:

Grant Number Total Budget Most Impacted and Distressed Budget

B-17-DM-48-0001 \$ 854,270.00 \$ 0.00
B-18-DP-48-0001 \$ 0.00 \$ 0.00

Total: \$ 854,270.00 \$ 0.00

Other Funds: \$ 0.00

Total: \$ 854,270.00

Benefit Report Type:

Area Benefit (Census)

Ancillary Activities

None

Projected Beneficiaries Total Low Mod Low/Mod%

of Persons 3600 1605 430 56.53

Projected Accomplishments

of Linear feet of Public Improvement

2345

LMI%: 56.53



Proposed budgets for organizations carrying out Activity:

Responsible Organization

Organization Type

Proposed Budget

Gonzales, City Of

Local Government

\$ 854,270.00

Location Description:

Construction shall take place in the City of Gonzales at St. Francis Street - St. Joseph Street to North College Street, North College Street - St. Francis Street to Cuero Street, Cuero Street - North College Street to Church Street, Church Street - Cuero Street to Fischer Street, Fischer Street - Church Street to Tinsley Creek, North College Street - Cuero Street to 270 LF south of Cuero Street and Church Street - Fischer Street to 100 LF south of Fischer Street.

Activity Description:

The City of Gonzales shall install new wastewater lines and connections, relocate waterline and a subsequent portion of the wastewater line, install new manholes and backfill trenches with limestone and hot mix asphaltic concrete, and complete associated appurtenances. These activities will meet low to moderate income national objective.

associated appurtenances. These acti	vities will meet low to mo	oderate income national objective.
Environmental Assessment	: UNDERWAY	
Environmental Reviews:	None	
Activity Attributes:	None	
Activity Supporting Documents:		None



Grantee Activity Number: INF_SMID_LMI_20-065-076-

C218_PointComfort_F&D

Activity Title: Flood and Drainage Facilities

Activity Type:

Rehabilitation/reconstruction of a public improvement

Project Number:

0006

Projected Start Date:

02/05/2020

Project Draw Block by HUD:

Not Blocked

Activity Draw Block by HUD:

Not Blocked

Block Drawdown By Grantee:

Not Blocked

National Objective:

Low/Mod: Benefit to low- and moderate-income persons/families

Activity Status:

Under Way

Project Title:

Local Infrastructure Program

Projected End Date:

08/31/2025

Project Draw Block Date by HUD:

08/18/2026 by Steven Edwards

Activity Draw Block Date by HUD:

Total Budget:

Grant Number Total Budget Most Impacted and Distressed Budget

B-17-DM-48-0001 \$ 394,028.35 \$ 0.00
B-18-DP-48-0001 \$ 0.00 \$ 0.00

Total: \$ 394,028.35 \$ 0.00

Other Funds: \$ 0.00

Total: \$ 394,028.35

Benefit Report Type:

Area Benefit (Survey)

Ancillary Activities

None

Projected BeneficiariesTotalLowModLow/Mod%# of Persons41915415974.70

Projected Accomplishments

of Targeted Section 3 Labor Hours

of Section 3 Labor Hours

Total



of Total Labor Hours

of Elevated Structures

Activity funds eligible for DREF (Ike Only)

of cable feet of public utility

of Linear miles of Public Improvement

of Linear feet of Public Improvement

1353

Proposed budgets for organizations carrying out Activity:

Point Comfort City Hall Local Government \$ 394,028.35

Location Description:

Construction shall take place in the City of Point Comfort at Pease Street Drainage Channel.

Activity Description:

City of Point Comfort shall conduct drainage improvements consisting of ditch regrading, ditch erosion control, and construction of a concrete rip rap drainage and outfall structure and shall complete associated appurtenances. These activities will meet low to moderate income national objective.

Environmental Assessment: UNDERWAY

Environmental Reviews: None

Activity Attributes: None

Activity Supporting Documents:

Document HP_SUR_C218_PointComfortLMI_FD.pdf



Grantee Activity Number: INF_SMID_LMI_20-065-076-

C218_PointComfort_SI

Activity Title: Street Improvements

Activity Type:

Construction/reconstruction of streets

Project Number:

0006

Projected Start Date:

02/05/2020

Project Draw Block by HUD:

Not Blocked

Activity Draw Block by HUD:

Not Blocked

Block Drawdown By Grantee:

Not Blocked

National Objective:

Low/Mod: Benefit to low- and moderate-income persons/families

Activity Status:

Under Way

Project Title:

Local Infrastructure Program

Projected End Date:

08/31/2025

Project Draw Block Date by HUD:

08/18/2026 by Steven Edwards

Activity Draw Block Date by HUD:

Total Budget:

Grant Number Total Budget Most Impacted and Distressed Budget

B-17-DM-48-0001 \$ 191,799.86 \$ 0.00
B-18-DP-48-0001 \$ 0.00 \$ 0.00

Total: \$ 191,799.86 \$ 0.00

Other Funds: \$ 0.00

Total: \$ 191,799.86

Benefit Report Type:

Area Benefit (Survey)

Ancillary Activities

Responsible Organization	Grant Number	Activity Type	Project #	RLF	Activity #	Activity Title	PIA Name	Primary
Todd Mission, City of	P-17-TX-48- HIM1	Construction/rec onstruction of streets	0006		INF_SMID_LMI_20- 065-059- C171_ToddMission _SI	Street		
Goliad, County of	P-17-TX-48- HIM1	Construction/rec onstruction of streets	0006		INF_SMID_LMI_20- 065-099- C271_GoliadCounty _SI	Street		
Goliad, City Of	P-17-TX-48- HIM1	Construction/rec onstruction	0006		INF_SMID_LMI_20- 065-012-	Street Improvements		



Responsible Organization	Grant Number	Activity Type	Project #	RLF	Activity #	Activity Title	PIA Name	Primary
Goliad, City Of	P-17-TX-48- HIM1	of streets	0006		C039_Goliad	Street Improvements		
Austin County	P-17-TX-48- HIM1	Construction/rec onstruction of streets	0006		INF_SMID_LMI_20- 065-065- C184_AustinCounty	Street Improvements		
Yorktown, City of	P-17-TX-48- HIM1	Construction/rec onstruction of streets	0006		INF_SMID_LMI_20- 065-074- C201_Yorktown	Street Improvements		
YOAKUM, CITY OF	P-17-TX-48- HIM1	Construction/rec onstruction of streets	0006		INF_SMID_LMI_20- 065-085- C246_Yoakum_SI	Street Improvements		
Cuero, City of	P-17-TX-48- HIM1	Construction/rec onstruction of streets	0006		INF_SMID_LMI_20- 065-063- C181_Cuero_SI	Street Improvements		
Jackson, County of	P-17-TX-48- HIM1	Construction/rec onstruction of streets	0006		INF_SMID_LMI_20- 065-096- C267_JacksonCoun tv	Street Improvements		
Smiley, City of	P-17-TX-48- HIM1	Construction/rec onstruction of streets	0006		INF_SMID_LMI_20- 065-044- C130_Smiley	Street Improvements		
Brookshire, City of	P-17-TX-48- HIM1	Construction/rec onstruction of streets	0006		INF_HMID_LMI_20- 065-038- C119_Brookshire_S I	Street Improvements		
Walker County	P-17-TX-48- HIM1	Construction/rec onstruction of streets	0006		INF_SMID_LMI_20- 065-104- C279_WalkerCount y	Street Improvements		
Palacios	P-17-TX-48- HIM1	Construction/rec onstruction of streets	0006		INF_SMID_LMI_20- 065-108- C295_Palacios	Street Improvements		
Texas General Land Office	P-17-TX-48- HIM1	Construction/rec onstruction of streets	0006		INF_SMID_LMI_Gra nteeSupport[H5b]_S I	Infrastructure Grantee Support for Subrecipient SMID LMI Street Improvement Activities		Y

Projected BeneficiariesTotalLowModLow/Mod%# of Persons41915415974.70

Projected Accomplishments

Total

of Linear feet of Public Improvement

500

Proposed budgets for organizations carrying out Activity:

Responsible OrganizationOrganization TypeProposed BudgetPoint Comfort City HallLocal Government\$ 191,799.86

Location Description:

Construction shall take place in the City of Point Comfort at Murrah Street.

Activity Description:

The City of Point Comfort shall repair and reconstruct several streets by installing geogrid, limestone base, and HMACP and shall complete associated appurtenances. These activities will meet low to moderate income national objective.



Environmental Assessment: UNDERWAY

Environmental Reviews: None

Activity Attributes: None

Activity Supporting Documents:

Document HP_SUR_C218_PointComfortLMI_SI.pdf



Grantee Activity Number: INF_SMID_LMI_20-065-076-

C218 PointComfort WF

Activity Title: Water Facilities

Activity Type:

Construction/reconstruction of water/sewer lines or systems

Project Number:

0006

Projected Start Date:

02/05/2020

Project Draw Block by HUD:

Not Blocked

Activity Draw Block by HUD:

Not Blocked

Block Drawdown By Grantee:

Not Blocked

National Objective:

Low/Mod: Benefit to low- and moderate-income persons/families

Activity Status:

Under Way

Project Title:

Local Infrastructure Program

Projected End Date:

08/31/2025

Project Draw Block Date by HUD:

08/18/2026 by Steven Edwards

Activity Draw Block Date by HUD:

Total Budget:

Grant Number Total Budget Most Impacted and Distressed Budget

B-17-DM-48-0001 \$ 453,255.54 \$ 0.00
B-18-DP-48-0001 \$ 0.00 \$ 0.00

Total: \$ 453,255.54 \$ 0.00

Other Funds: \$ 0.00

Total: \$ 453,255.54

Benefit Report Type:

Area Benefit (Survey)

Ancillary Activities

None

Projected BeneficiariesTotalLowModLow/Mod%# of Persons67820222062.24

Projected Accomplishments

of public facilities

1



Proposed budgets for organizations carrying out Activity:

Responsible Organization

Organization Type

Proposed Budget

Point Comfort City Hall

Local Government

\$ 453,255.54

Location Description:

Construction shall take place in the City of Point Comfort at Elevated Water Storage Tank.

Activity Description:

The City of Point Comfortshall repair the elevated water storage tank, including making structural repairs, preparing the interior and exterior surface, replacing the perimeter fencing, paving the driveway and painting, and will complete associated appurtenances. These activities will meet low to moderate income national objective.

Environmental Assessment: UNDERWAY

Environmental Reviews: None

Activity Attributes: None

Activity Supporting Documents:

Document HP_SUR_C218_PointComfortLMI_WF.pdf



Grantee Activity Number: INF SMID LMI 20-065-079-

C231 ColoradoCounty

Activity Title: Flood and Drainage Facilities

Activity Type:

Rehabilitation/reconstruction of a public improvement

Project Number:

0006

Projected Start Date:

02/25/2020

Project Draw Block by HUD:

Not Blocked

Activity Draw Block by HUD:

Not Blocked

Block Drawdown By Grantee:

Not Blocked

National Objective:

Low/Mod: Benefit to low- and moderate-income persons/families

Activity Status:

Completed

Project Title:

Local Infrastructure Program

Projected End Date:

02/29/2024

Project Draw Block Date by HUD:

08/18/2026 by Steven Edwards

Activity Draw Block Date by HUD:

Total Budget:

Grant Number Total Budget Most Impacted and Distressed Budget

B-17-DM-48-0001 \$ 1,306,202.00 \$ 0.00
B-18-DP-48-0001 \$ 0.00 \$ 0.00

Total: \$ 1,306,202.00 \$ 0.00

Other Funds: \$ 0.00

Total: \$ 1,306,202.00

Benefit Report Type:

Area Benefit (Survey)

Ancillary Activities

None

Projected BeneficiariesTotalLowModLow/Mod%# of Persons31810610867.30

Projected Accomplishments Total

of Elevated Structures

of Linear feet of Public Improvement 1760



Proposed budgets for organizations carrying out Activity:

Responsible Organization

Organization Type

Proposed Budget

Colorado, County of

Local Government

\$ 1,306,202.00

Location Description:

Construction shall take place in Colorado County in the City of Alleyton at Camp Street, Old Alleyton Road, Evans Street, Taylor Street, CR 114 Low Water Crossing, CR 16 and Loose Cow Road.

Activity Description:

Colorado County shall remove existing culverts, install new larger culverts and wingwalls with associated ancillary road work, and complete associated appurtenances. These activities will meet low to moderate income national objective.

Environmental Assessment: COMPLETED

Environmental Reviews: None

Activity Attributes: None

Activity Supporting Documents:

Document HP_SUR_C231_ColoradoCountyLMI.pdf



Grantee Activity Number: INF_SMID_LMI_20-065-085-C246_Yoakum_F&D

Activity Title: Flood and Drainage Facilities

Activity Type:

Rehabilitation/reconstruction of a public improvement

Project Number:

0006

Projected Start Date:

05/04/2020

Project Draw Block by HUD:

Not Blocked

Activity Draw Block by HUD:

Not Blocked

Block Drawdown By Grantee:

Not Blocked

National Objective:

Low/Mod: Benefit to low- and moderate-income persons/families

Activity Status:

Under Way

Project Title:

Local Infrastructure Program

Projected End Date:

03/31/2025

Project Draw Block Date by HUD:

08/18/2026 by Steven Edwards

Activity Draw Block Date by HUD:

Total Budget:

Grant Number Total Budget Most Impacted and Distressed Budget

B-17-DM-48-0001 \$ 273,962.31 \$ 0.00 B-18-DP-48-0001 \$ 0.00 \$ 0.00

<u>Total:</u> **\$ 273,962.31 \$ 0.00**

Other Funds: \$ 0.00

Total: \$ 273,962.31

Benefit Report Type:

Area Benefit (Survey)

Ancillary Activities

None

Projected Beneficiaries Total Low Mod Low/Mod%

of Persons 5300 1545 1280 53.30

Projected Accomplishments Total

of Elevated Structures

of Linear feet of Public Improvement 500



Proposed budgets for organizations carrying out Activity:

Responsible Organization

Organization Type

Proposed Budget

YOAKUM, CITY OF

Local Government

\$ 273,962.31

Location Description:

Construction shall take place in the City of Yoakum at Unnamed Tributary to Big Brushy Creek. This project constitutes a city-wide benefit to the persons of City of Yoakum.

Activity Description:

The City of Yoakum shall install a concrete-lined ditch and rip rap, realign the current ditch, provide erosion control, clear vegetation, and complete associated appurtenances. These activities will meet low to moderate income national objective.

Environmental Assessment: UNDERWAY

Environmental Reviews: None

Activity Attributes: None

Activity Supporting Documents:

Document HP_LMISD_C246_Yoakum.pdf



Grantee Activity Number: INF_SMID_LMI_20-065-085-C246_Yoakum_PF

Activity Title: Public Facilities

Activity Type:

Rehabilitation/reconstruction of public facilities

Project Number:

0006

Projected Start Date:

05/03/2020

Project Draw Block by HUD:

Not Blocked

Activity Draw Block by HUD:

Not Blocked

Block Drawdown By Grantee:

Not Blocked

National Objective:

Low/Mod: Benefit to low- and moderate-income persons/families

Activity Status:

Under Way

Project Title:

Local Infrastructure Program

Projected End Date:

03/31/2025

Project Draw Block Date by HUD:

08/18/2026 by Steven Edwards

Activity Draw Block Date by HUD:

Total Budget:

Grant Number Total Budget Most Impacted and Distressed Budget

B-17-DM-48-0001 \$ 401,218.26 \$ 0.00
B-18-DP-48-0001 \$ 0.00 \$ 0.00

Total: \$ 401,218.26 \$ 0.00

Other Funds: \$ 0.00

Total: \$ 401,218.26

Benefit Report Type:

Area Benefit (Survey)

Ancillary Activities

Responsible Organization	Grant Number	Activity Type	Project #	RLF	Activity #	Activity Title	PIA Name	Primary
Gonzales County	P-17-TX-48- HIM1	Rehabilitation/re construction of public facilities	0006		INF_SMID_LMI_20- 065-047- C139_Gonzales	Public Facilities		
Wallis	P-17-TX-48- HIM1	Rehabilitation/re construction of public facilities	0006		INF_SMID_LMI_20- 065-035- C115_Wallis_PF	Public Facilities		
Seadrift	P-17-TX-48- HIM1	Rehabilitation/re construction of public	0006		INF_SMID_LMI_20- 065-103- C278_Seadrift_PF	Public Facilities		



Responsible Organization	Grant Number	Activity Type	Project #	RLF	Activity #	Activity Title	PIA Name	Primary
Seadrift	P-17-TX-48- HIM1	facilities	0006		INF_SMID_LMI_20- 065-103- C278_Seadrift_PF	Public Facilities		
Texas General Land Office	P-17-TX-48- HIM1	Rehabilitation/re construction of public facilities	0006			Infrastructure Grantee Support for Subrecipient SMID LMI Public Facilities Activities		Y

 Projected Beneficiaries
 Total
 Low
 Mod
 Low/Mod%

 # of Persons
 5300
 1545
 1280
 53.30

Projected Accomplishments Total

of Elevated Structures

of public facilities 23

Proposed budgets for organizations carrying out Activity:

YOAKUM, CITY OF Local Government \$401,218.26

Location Description:

Construction shall take place in the City of Yoakum at Yoakum Fire Station, South Street, Electrical Substation, Circuit 130, Circuit 180 and Circuit 170. This project constitutes a city-wide benefit to the persons of City of Yoakum.

Activity Description:

The City of Yoakum shall install a permanently mounted power generator and transfer switch at the City Fire Station and complete associated appurtenances. Subrecipient shall install a SCADA system, replace power poles, and complete associated appurtenances. These activities will meet low to moderate income national objective.

Environmental Assessment: UNDERWAY

Environmental Reviews: None

Activity Attributes: None

Activity Supporting Documents:



Environmental Reviews:	None
------------------------	------

Document HP_LMISD_C246_Yoakum.pdf



Grantee Activity Number: INF_SMID_LMI_20-065-085-C246_Yoakum_SF

Activity Title: Sewer Facilities

Activity Type:

Construction/reconstruction of water/sewer lines or systems

Project Number:

0006

Projected Start Date:

05/03/2020

Project Draw Block by HUD:

Not Blocked

Activity Draw Block by HUD:

Not Blocked

Block Drawdown By Grantee:

Not Blocked

National Objective:

Low/Mod: Benefit to low- and moderate-income persons/families

Activity Status:

Under Way

Project Title:

Local Infrastructure Program

Projected End Date:

03/31/2025

Project Draw Block Date by HUD:

08/18/2026 by Steven Edwards

Activity Draw Block Date by HUD:

Total Budget:

Grant Number Total Budget Most Impacted and Distressed Budget

B-17-DM-48-0001 \$ 106,895.70 \$ 0.00 B-18-DP-48-0001 \$ 0.00 \$ 0.00

<u>Total:</u> **\$ 106,895.70 \$ 0.00**

Other Funds: \$ 0.00

Total: \$ 106,895.70

Benefit Report Type:

Area Benefit (Survey)

Ancillary Activities

None

 Projected Beneficiaries
 Total
 Low
 Mod
 Low/Mod%

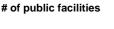
 # of Persons
 5300
 1545
 1280
 53.30

Projected Accomplishments

Total

of public facilities

4





Responsible Organization

Organization Type

Proposed Budget

YOAKUM, CITY OF

Local Government

\$ 106,895.70

Location Description:

Construction shall take place in the City of Yoakum at Hickey Street Lift Station , Yoakum Waste Water Treatment Plant, HWY 111 Lift Station FM 318 Lift Station. This project constitutes a city-wide benefit to the persons of City of Yoakum.

Activity Description:

The City of Yoakum shall install a SCADA system and complete associated appurtenances. These activities will meet low to moderate income national objective.

Environmental Assessment: UNDERWAY

Environmental Reviews: None

Activity Attributes: None

Activity Supporting Documents:

Document HP_LMISD_C246_Yoakum.pdf



Grantee Activity Number: INF_SMID_LMI_20-065-085-C246_Yoakum_SI

Activity Title: Street Improvements

Activity Type:

Construction/reconstruction of streets

Project Number:

0006

Projected Start Date:

05/03/2020

Project Draw Block by HUD:

Not Blocked

Activity Draw Block by HUD:

Not Blocked

Block Drawdown By Grantee:

Not Blocked

National Objective:

Low/Mod: Benefit to low- and moderate-income persons/families

Activity Status:

Under Way

Project Title:

Local Infrastructure Program

Projected End Date:

03/31/2025

Project Draw Block Date by HUD:

08/18/2026 by Steven Edwards

Activity Draw Block Date by HUD:

Total Budget:

Grant Number Total Budget Most Impacted and Distressed Budget

B-17-DM-48-0001 \$ 481,555.86 \$ 0.00
B-18-DP-48-0001 \$ 0.00 \$ 0.00

Total: \$ 481,555.86 \$ 0.00

Other Funds: \$ 0.00

Total: \$ 481,555.86

Benefit Report Type:

Area Benefit (Survey)

Ancillary Activities

Responsible Organization	Grant Number	Activity Type	Project #	RLF	Activity #	Activity Title	PIA Name	Primary
Todd Mission, City of	P-17-TX-48- HIM1	Construction/rec onstruction of streets	0006		INF_SMID_LMI_20- 065-059- C171_ToddMission _SI	Street		
Goliad, County of	P-17-TX-48- HIM1	Construction/rec onstruction of streets	0006		INF_SMID_LMI_20- 065-099- C271_GoliadCounty _SI	Street		
Goliad, City Of	P-17-TX-48- HIM1	Construction/rec onstruction of streets	0006		INF_SMID_LMI_20- 065-012- C039_Goliad	Street Improvements		



Responsible Organization	Grant Number	Activity Type	Project #	RLF	Activity #	Activity Title	PIA Name	Primary
Austin County	P-17-TX-48- HIM1	Construction/rec onstruction of streets	0006		INF_SMID_LMI_20- 065-065- C184_AustinCounty	Street Improvements		
Yorktown, City of	P-17-TX-48- HIM1	Construction/rec onstruction of streets	0006		INF_SMID_LMI_20- 065-074- C201_Yorktown	Street Improvements		
Cuero, City of	P-17-TX-48- HIM1	Construction/rec onstruction of streets	0006		INF_SMID_LMI_20- 065-063- C181_Cuero_SI	Street Improvements		
Jackson, County of	P-17-TX-48- HIM1	Construction/rec onstruction of streets	0006		INF_SMID_LMI_20- 065-096- C267_JacksonCoun ty	Street Improvements		
Point Comfort City Hall	P-17-TX-48- HIM1	Construction/rec onstruction of streets	0006		INF_SMID_LMI_20- 065-076- C218_PointComfort _SI	Street Improvements		
Smiley, City of	P-17-TX-48- HIM1	Construction/rec onstruction of streets	0006		INF_SMID_LMI_20- 065-044- C130_Smiley	Street Improvements		
Brookshire, City of	P-17-TX-48- HIM1	Construction/rec onstruction of streets	0006		INF_HMID_LMI_20- 065-038- C119_Brookshire_S I	Street Improvements		
Walker County	P-17-TX-48- HIM1	Construction/rec onstruction of streets	0006		INF_SMID_LMI_20- 065-104- C279_WalkerCount	Street Improvements		
Palacios	P-17-TX-48- HIM1	Construction/rec onstruction of streets	0006		INF_SMID_LMI_20- 065-108- C295_Palacios	Street Improvements		
Texas General Land Office	P-17-TX-48- HIM1	Construction/rec onstruction of streets	0006		INF_SMID_LMI_Gra nteeSupport[H5b]_S I	Infrastructure Grantee Suppor for Subrecipient SMID LMI Stree Improvement Activities		Y
Projected Repolicies				<u> </u>	Total	Low	Mod	L out/Mod

Projected BeneficiariesTotalLowModLow/Mod%# of Persons53001545128053.30

Projected Accomplishments

Total

of Linear feet of Public Improvement

765

Proposed budgets for organizations carrying out Activity:

Responsible Organization

Organization Type

Proposed Budget

YOAKUM, CITY OF

Local Government

\$ 481,555.86

Location Description:

Construction shall take place in the City of Yoakum at Dunn Street and Unnamed Road within the Wastewater Treatment Plant Site. This project constitutes a city-wide benefit to the persons of City of Yoakum.

Activity Description:

The City of Yoakum shall repair and reconstruct the driving surface, sub-grade, and road base of several streets by milling, applying asphalt, and regrading earthen and concrete swale, with incidental repairs to roadside ditches and storm sewer pipes, and shall complete associated appurtenances. These activities will meet low to moderate income national objective.



Environmental Assessment: UNDERWAY

Environmental Reviews: None

Activity Attributes: None

Activity Supporting Documents:

Document HP_LMISD_C246_Yoakum.pdf



Grantee Activity Number: INF_SMID_LMI_20-065-085-C246_Yoakum_WF

Activity Title: Water Facilities

Activity Type:

Construction/reconstruction of water/sewer lines or systems

Project Number:

0006

Projected Start Date:

05/03/2020

Project Draw Block by HUD:

Not Blocked

Activity Draw Block by HUD:

Not Blocked

Block Drawdown By Grantee:

Not Blocked

National Objective:

Low/Mod: Benefit to low- and moderate-income persons/families

Activity Status:

Under Way

Project Title:

Local Infrastructure Program

Projected End Date:

03/31/2025

Project Draw Block Date by HUD:

08/18/2026 by Steven Edwards

Activity Draw Block Date by HUD:

Total Budget:

Grant Number Total Budget Most Impacted and Distressed Budget

B-17-DM-48-0001 \$ 159,405.87 \$ 0.00 B-18-DP-48-0001 \$ 0.00 \$ 0.00

<u>Total:</u> **\$ 159,405.87 \$ 0.00**

Other Funds: \$ 0.00

Total: \$ 159,405.87

Benefit Report Type:

Area Benefit (Survey)

Ancillary Activities

None

 Projected Beneficiaries
 Total
 Low
 Mod
 Low/Mod%

 # of Persons
 5300
 1545
 1280
 53.30

Projected Accomplishments

of public facilities

9



Responsible Organization

Organization Type

Proposed Budget

YOAKUM, CITY OF

Local Government

\$ 159,405.87

Location Description:

Construction shall take place in the City of Yoakum at Yoakum City Hall, Yoakum Street Elevated Tank, Airport Road Pressure Monitor, Water Well #5, Park Water Plant, Laredo Street Elevated Tank, Carroll Drive Pressure Monitor, Brushy Creek Water Treatment Plant and Water Well #7. This project constitutes a city-wide benefit to the persons of City of Yoakum.

Activity Description:

The City of Yoakum shall install a SCADA system and complete associated appurtenances. These activities will meet low to moderate income national objective.

Environmental Assessment: UNDERWAY

Environmental Reviews: None

Activity Attributes: None

Activity Supporting Documents:

Document HP_LMISD_C246_Yoakum.pdf



Grantee Activity Number: INF SMID LMI 20-065-096-

C267_JacksonCounty

Activity Title: Street Improvements

Activity Type:

Construction/reconstruction of streets

Project Number:

0006

Projected Start Date:

03/04/2020

Project Draw Block by HUD:

Not Blocked

Activity Draw Block by HUD:

Not Blocked

Block Drawdown By Grantee:

Not Blocked

National Objective:

Low/Mod: Benefit to low- and moderate-income persons/families

Activity Status:

Under Way

Project Title:

Local Infrastructure Program

Projected End Date:

04/30/2024

Project Draw Block Date by HUD:

08/18/2026 by Steven Edwards

Activity Draw Block Date by HUD:

Total Budget:

Grant Number Total Budget Most Impacted and Distressed Budget

B-17-DM-48-0001 \$ 805,341.98 \$ 0.00
B-18-DP-48-0001 \$ 0.00 \$ 0.00

Total: \$ 805,341.98 \$ 0.00

Other Funds: \$ 0.00

Total: \$805,341.98

Benefit Report Type:

Area Benefit (Survey)

Ancillary Activities

Responsible Organization	Grant Number	Activity Type	Project #	RLF	Activity #	Activity Title	PIA Name	Primary
Todd Mission, City of	P-17-TX-48- HIM1	Construction/rec onstruction of streets	0006		INF_SMID_LMI_20- 065-059- C171_ToddMission _SI	Street		
Goliad, County of	P-17-TX-48- HIM1	Construction/rec onstruction of streets	0006		INF_SMID_LMI_20- 065-099- C271_GoliadCounty _SI	Street		
Goliad, City Of	P-17-TX-48- HIM1	Construction/rec onstruction	0006		INF_SMID_LMI_20- 065-012-	Street Improvements		



Responsible Organization	Grant Number	Activity Type	Project #	RLF	Activity #	Activity Title	PIA Name	Primary
Goliad, City Of	P-17-TX-48- HIM1	of streets	0006		C039_Goliad	Street Improvements		
Austin County	P-17-TX-48- HIM1	Construction/rec onstruction of streets	0006		INF_SMID_LMI_20- 065-065- C184_AustinCounty	Street Improvements		
Yorktown, City of	P-17-TX-48- HIM1	Construction/rec onstruction of streets	0006		INF_SMID_LMI_20- 065-074- C201_Yorktown	Street Improvements		
YOAKUM, CITY OF	P-17-TX-48- HIM1	Construction/rec onstruction of streets	0006		INF_SMID_LMI_20- 065-085- C246_Yoakum_SI	Street Improvements		
Cuero, City of	P-17-TX-48- HIM1	Construction/rec onstruction of streets	0006		INF_SMID_LMI_20- 065-063- C181_Cuero_SI	Street Improvements		
Point Comfort City Hall	P-17-TX-48- HIM1	Construction/rec onstruction of streets	0006		INF_SMID_LMI_20- 065-076- C218_PointComfort SI	Street Improvements		
Smiley, City of	P-17-TX-48- HIM1	Construction/rec onstruction of streets	0006		INF_SMID_LMI_20- 065-044- C130_Smiley	Street Improvements		
Brookshire, City of	P-17-TX-48- HIM1	Construction/rec onstruction of streets	0006		INF_HMID_LMI_20- 065-038- C119_Brookshire_S I	Street Improvements		
Walker County	P-17-TX-48- HIM1	Construction/rec onstruction of streets	0006		INF_SMID_LMI_20- 065-104- C279_WalkerCount y	Street Improvements		
Palacios	P-17-TX-48- HIM1	Construction/rec onstruction of streets	0006		INF_SMID_LMI_20- 065-108- C295_Palacios	Street Improvements		
Texas General Land Office	P-17-TX-48- HIM1	Construction/rec onstruction of streets	0006		INF_SMID_LMI_Gra nteeSupport[H5b]_S I	Infrastructure Grantee Support for Subrecipient SMID LMI Street Improvement Activities		Y

Projected BeneficiariesTotalLowModLow/Mod%# of Persons3657912455.62

Projected Accomplishments

Total

of Linear feet of Public Improvement

15585

Proposed budgets for organizations carrying out Activity:

Responsible Organization

Organization Type

Proposed Budget

Jackson, County of

Local Government

\$ 805,341.98

Location Description:

Construction shall take place in Jackson County at CR 273 Road Improvement, Park Street, 4th Street, Lavaca Street and Navidad Street.

Activity Description:

Jackson County shall repair and reconstruct the driving surface, sub-grade, and road base; conduct ditch excavation and grading; install culverts; and complete all associated appurtenances. Improvements inclue 16,480 linear feet. These activities will meet low to moderate income national objective.



Environmental Assessment: UNDERWAY

Environmental Reviews: None

Activity Attributes: None

Activity Supporting Documents:

Document HP_SUR_C267_JacksonCounty.pdf



Grantee Activity Number: INF SMID LMI 20-065-099-

C271_GoliadCounty_SI

Activity Title: Street Improvements

Activity Type:

Construction/reconstruction of streets

Project Number:

0006

Projected Start Date:

03/04/2020

Project Draw Block by HUD:

Not Blocked

Activity Draw Block by HUD:

Not Blocked

Block Drawdown By Grantee:

Not Blocked

National Objective:

Low/Mod: Benefit to low- and moderate-income persons/families

Activity Status:

Under Way

Project Title:

Local Infrastructure Program

Projected End Date:

01/31/2024

Project Draw Block Date by HUD:

08/18/2026 by Steven Edwards

Activity Draw Block Date by HUD:

Total Budget:

Grant Number Total Budget Most Impacted and Distressed Budget

B-17-DM-48-0001 \$ 325,032.75 \$ 0.00
B-18-DP-48-0001 \$ 0.00 \$ 0.00

Total: \$ 325,032.75 \$ 0.00

Other Funds: \$ 0.00

Total: \$ 325,032.75

Benefit Report Type:

Area Benefit (Census)

Ancillary Activities

Responsible Organization	Grant Number	Activity Type	Project #	RLF	Activity #	Activity Title	PIA Name	Primary
Todd Mission, City of	P-17-TX-48- HIM1	Construction/rec onstruction of streets	0006		INF_SMID_LMI_20- 065-059- C171_ToddMission _SI	Street Improvements		
Goliad, City Of	P-17-TX-48- HIM1	Construction/rec onstruction of streets	0006		INF_SMID_LMI_20- 065-012- C039_Goliad	Street Improvements		
Austin County	P-17-TX-48- HIM1	Construction/rec onstruction of streets	0006		INF_SMID_LMI_20- 065-065- C184_AustinCoun	Street Improvements		



Responsible Organization	Grant Number	Activity Type	Project #	RLF	Activity #	Activity Title	PIA Name	Primary
Austin County	P-17-TX-48- HIM1	Construction/rec onstruction of streets	0006		ty	Street Improvements		
Yorktown, City of	P-17-TX-48- HIM1	Construction/rec onstruction of streets	0006		INF_SMID_LMI_20- 065-074- C201_Yorktown	Street Improvements		
YOAKUM, CITY OF	P-17-TX-48- HIM1	Construction/rec onstruction of streets	0006		INF_SMID_LMI_20- 065-085- C246_Yoakum_SI	Street Improvements		
Cuero, City of	P-17-TX-48- HIM1	Construction/rec onstruction of streets	0006		INF_SMID_LMI_20- 065-063- C181_Cuero_SI	Street Improvements		
Jackson, County of	P-17-TX-48- HIM1	Construction/rec onstruction of streets	0006		INF_SMID_LMI_20- 065-096- C267_JacksonCoun ty	Street Improvements		
Point Comfort City Hall	P-17-TX-48- HIM1	Construction/rec onstruction of streets	0006		INF_SMID_LMI_20- 065-076- C218_PointComfort SI	Street Improvements		
Smiley, City of	P-17-TX-48- HIM1	Construction/rec onstruction of streets	0006		INF_SMID_LMI_20- 065-044- C130_Smiley	Street Improvements		
Brookshire, City of	P-17-TX-48- HIM1	Construction/rec onstruction of streets	0006		INF_HMID_LMI_20- 065-038- C119_Brookshire_S I	Street Improvements		
Walker County	P-17-TX-48- HIM1	Construction/rec onstruction of streets	0006		INF_SMID_LMI_20- 065-104- C279_WalkerCount v	Street Improvements		
Palacios	P-17-TX-48- HIM1	Construction/rec onstruction of streets	0006		INF_SMID_LMI_20- 065-108- C295_Palacios	Street Improvements		
Texas General Land Office	P-17-TX-48- HIM1	Construction/rec onstruction of streets	0006		INF_SMID_LMI_Gra nteeSupport[H5b]_S I	Infrastructure Grantee Support for Subrecipient SMID LMI Street Improvement Activities		Y
Projected Beneficia	ries	1			Total	Low	Mod	Low/Mod

1015 57.14 # of Persons 340 240

Projected Accomplishments

of Linear feet of Public Improvement

Total

7281

LMI%: 57.14

Proposed budgets for organizations carrying out Activity:

Responsible Organization

Organization Type

Proposed Budget

Goliad, County of

Local Government

\$ 325,032.75

Location Description:

Construction will take place in Goliad County at Pepe Road, Ramirez Road, Barnard Road, Camino La Bahia, San Fernando Road, Cortines Road, Perez Road and Hernandez Road.

Activity Description:

Goliad County shall remove existing asphalt pavement, scarify and reshape base material, install new hot mix asphalt concrete pavement with incidental repairs to roadside ditches, and complete associated appurtenances.



These activities will meet low to moderate income national objective.

Environmental Assessment: UNDERWAY

Environmental Reviews: None

Activity Attributes: None

Activity Supporting Documents: None



Grantee Activity Number: INF_SMID_LMI_20-065-099-

C271 GoliadCounty WF

Activity Title: Water Facilities

Activity Type:

Construction/reconstruction of water/sewer lines or systems

Project Number:

0006

Projected Start Date:

03/04/2020

Project Draw Block by HUD:

Not Blocked

Activity Draw Block by HUD:

Not Blocked

Block Drawdown By Grantee:

Not Blocked

National Objective:

Low/Mod: Benefit to low- and moderate-income persons/families

Activity Status:

Under Way

Project Title:

Local Infrastructure Program

Projected End Date:

01/31/2024

Project Draw Block Date by HUD:

08/18/2026 by Steven Edwards

Activity Draw Block Date by HUD:

Total Budget:

Grant Number Total Budget Most Impacted and Distressed Budget

B-17-DM-48-0001 \$ 190,025.34 \$ 0.00
B-18-DP-48-0001 \$ 0.00 \$ 0.00

Total: \$ 190,025.34 \$ 0.00

Other Funds: \$ 0.00

Total: \$ 190,025.34

Benefit Report Type:

Area Benefit (Census)

Ancillary Activities

None

Projected BeneficiariesTotalLowModLow/Mod%# of Persons26717665.92

Projected Accomplishments

of public facilities

2

LMI%: 24.62



Responsible Organization Organization Type Proposed Budget

Goliad, County of Local Government \$ 190,025.34

Location Description:

Construction will take place in Goliad County at La Bahia Water Well and Berclair Water Well.

Activity Description:

Goliad County shall install new permanent generators and complete associated appurtenances. These activities will meet low to moderate income national objective.

Environmental Assessment: UNDERWAY

Environmental Reviews: None

Activity Attributes: None

Activity Supporting Documents: None



Grantee Activity Number: INF SMID LMI 20-065-100-

C273 GrimesCounty

Activity Title: Flood and Drainage Facilities

Activity Type:

Rehabilitation/reconstruction of a public improvement

Project Number:

0006

Projected Start Date:

02/20/2020

Project Draw Block by HUD:

Not Blocked

Activity Draw Block by HUD:

Not Blocked

Block Drawdown By Grantee:

Not Blocked

National Objective:

Low/Mod: Benefit to low- and moderate-income persons/families

Activity Status:

Under Way

Project Title:

Local Infrastructure Program

Projected End Date:

02/29/2024

Project Draw Block Date by HUD:

08/18/2026 by Steven Edwards

Activity Draw Block Date by HUD:

Total Budget:

Grant Number Total Budget Most Impacted and Distressed Budget

B-17-DM-48-0001 \$ 335,097.78 \$ 0.00
B-18-DP-48-0001 \$ 0.00 \$ 0.00

Total: \$ 335,097.78 \$ 0.00

Other Funds: \$ 0.00

Total: \$ 335,097.78

Benefit Report Type:

Area Benefit (Survey)

Ancillary Activities

None

Projected BeneficiariesTotalLowModLow/Mod%# of Persons3145213960.83

Projected Accomplishments Total

of Elevated Structures

of Linear feet of Public Improvement 4800



Responsible Organization

Organization Type

Proposed Budget

Grimes County Local Government \$335,097.78

Location Description:

Construction shall take place in Grimes County at Magan Road, Northwest Passage, CR 180, Pine Lane and CR 351.

Activity Description:

Grimes County shall replace storm sewer culverts, regrade roadside ditches, install outfall ditches with associated pavement repair, and complete associated appurtenances. These activities will meet low to moderate income national objective.

Environmental Assessment: UNDERWAY

Environmental Reviews: None

Activity Attributes: None

Activity Supporting Documents:

Document HP_SUR_C273_GrimesCountyLMI.pdf



Grantee Activity Number: INF_SMID_LMI_20-065-103-C278_Seadrift_PF

Activity Title: Public Facilities

Activity Type:

Rehabilitation/reconstruction of public facilities

Project Number:

0006

Projected Start Date:

03/09/2020

Project Draw Block by HUD:

Not Blocked

Activity Draw Block by HUD:

Not Blocked

Block Drawdown By Grantee:

Not Blocked

National Objective:

Low/Mod: Benefit to low- and moderate-income persons/families

Activity Status:

Under Way

Project Title:

Local Infrastructure Program

Projected End Date:

02/28/2028

Project Draw Block Date by HUD:

08/18/2026 by Steven Edwards

Activity Draw Block Date by HUD:

Total Budget:

Grant Number Total Budget Most Impacted and Distressed Budget

B-17-DM-48-0001 \$ 385,028.24 \$ 0.00 B-18-DP-48-0001 \$ 0.00 \$ 0.00 Total: **\$ 385,028.24 \$ 0.00**

Other Funds: \$ 0.00

Total: \$ 385,028.24

Benefit Report Type:

Area Benefit (Survey)

Ancillary Activities

Responsible Organization	Grant Number	Activity Type	Project #	RLF	Activity #	Activity Title	PIA Name	Primary
Gonzales County	P-17-TX-48- HIM1	Rehabilitation/re construction of public facilities	0006		INF_SMID_LMI_20- 065-047- C139_Gonzales	Public Facilities		
YOAKUM, CITY OF	P-17-TX-48- HIM1	Rehabilitation/re construction of public facilities	0006		INF_SMID_LMI_20- 065-085- C246_Yoakum_PF	Public Facilities		
Wallis	P-17-TX-48- HIM1	Rehabilitation/re construction of public	0006		INF_SMID_LMI_20- 065-035- C115_Wallis_PF	Public Facilities		



Responsible Organization	Grant Number	Activity Type	Project #	RLF	Activity #	Activity Title	PIA Name	Primary
Wallis	P-17-TX-48- HIM1	facilities	0006		INF_SMID_LMI_20- 065-035- C115_Wallis_PF	Public Facilities		
Texas General Land Office	P-17-TX-48- HIM1	Rehabilitation/re construction of public facilities	0006			Infrastructure Grantee Support for Subrecipient SMID LMI Public Facilities Activities		Y

 Projected Beneficiaries
 Total
 Low
 Mod
 Low/Mod%

 # of Persons
 1535
 690
 180
 56.68

Projected Accomplishments Total

of Elevated Structures

of public facilities 6

Proposed budgets for organizations carrying out Activity:

Responsible Organization Organization Type Proposed Budget

Seadrift Unknown \$385,028.24

Location Description:

Construction shall take place in the City of Seadrift at Bayfront Park Seawall, Bayfront Park Pier, Bayfront Park Restroom, Bayfront Park Shoreline, Municipal Harbor Mooring and Jetty, Seadrift Community Center and Seadrift Visitors Center. Fire Protection Facilities and Equipment - Seadrift Fire Station - 102 E. Dallas Avenue. This project constitutes a city-wide benefit to the persons of City of Seadrift.

Activity Description:

The City of Seadrift shall reconstruct a damaged seawall by installing reinforced concrete panels, reinforced dead man and tiebacks, reinforced concrete cap, a reinforced concrete sidewalk, and a storm drainage system with associated street repair; reconstruct a pier by removing and replacing wooden light poles, supports, and pier pilings; reconstruct a park restroom by installing a foundation subgrade, pre-fab two-stall restroom facility, reinforced concrete ADA parking, sodding, pile foundation, and a retaining wall; install limestone rip-rap at the jetty and shoreline; install a turnaround; replace pilings and moorings; repair and backfill a bulkhead; install backfill and rip-rap; remove and replace wooden footbridge rail; install sodding and concrete erosion matt; install hurricane storm shutters; and complete associated appurtenances. Subrecipient shall install a generator and hurricane shutters and shall complete associated appurtenances. These activities will meet low to moderate income national objective.

Environmental Assessment: UNDERWAY

Environmental Reviews: None

Activity Attributes: None

Activity Supporting Documents:



Environmental Reviews: None

Document HP_LMISD_C278_SeadriftLMI_.pdf



Grantee Activity Number: INF SMID LMI 20-065-103-C278 Seadrift SF

Activity Title: Sewer Facilities

Activity Type:

Construction/reconstruction of water/sewer lines or systems

Project Number:

0006

Projected Start Date:

03/09/2020

Project Draw Block by HUD:

Not Blocked

Activity Draw Block by HUD:

Not Blocked

Block Drawdown By Grantee:

Not Blocked

National Objective:

Low/Mod: Benefit to low- and moderate-income persons/families

Activity Status:

Under Way

Project Title:

Local Infrastructure Program

Projected End Date:

02/28/2028

Project Draw Block Date by HUD:

08/18/2026 by Steven Edwards

Activity Draw Block Date by HUD:

Total Budget:

Grant Number Total Budget Most Impacted and Distressed Budget

B-17-DM-48-0001 \$ 6,798.01 \$ 0.00 B-18-DP-48-0001 \$ 0.00 \$ 0.00 Total: **\$ 6,798.01** \$ 0.00

Other Funds: \$ 0.00 Total: \$6,798.01

Benefit Report Type:

Area Benefit (Survey)

Ancillary Activities

None

Projected Beneficiaries Total Mod Low/Mod% Low # of Persons 1535 690 180 56.68

Projected Accomplishments Total 6

of public facilities



Responsible Organization

Organization Type

Proposed Budget

Seadrift Unknown \$6,798.01

Location Description:

Construction shall take place in the City of Seadrift at Quick Connect #1 - Approx. 900 LF west of HWY 185, Quick Connect #2 - 203 Rose Street, Quick Connect #3 - 102 Grape Street, Quick Connect #4 - 301 Orange Street, Quick Connect #5 - 703 2nd Street, and Quick Connect #7 - 211-101 Bay Avenue. This project constitutes a city-wide benefit to the persons of City of Seadrift.

Activity Description:

The City of Seadrift shall install generator quick-connect transfer switches, raise the control panel and rack above the base flood elevation, and complete associated appurtenances. These activities will meet low to moderate income national objective.

Environmental Assessment: UNDERWAY

Environmental Reviews: None

Activity Attributes: None

Activity Supporting Documents:

Document HP_LMISD_C278_SeadriftLMI_.pdf



Grantee Activity Number: INF_SMID_LMI_20-065-103-C278_Seadrift_WF

Activity Title: Water Facilities

Activity Type:

Construction/reconstruction of water/sewer lines or systems

Project Number:

0006

Projected Start Date:

03/09/2020

Project Draw Block by HUD:

Not Blocked

Activity Draw Block by HUD:

Not Blocked

Block Drawdown By Grantee:

Not Blocked

National Objective:

Low/Mod: Benefit to low- and moderate-income persons/families

Activity Status:

Under Way

Project Title:

Local Infrastructure Program

Projected End Date:

02/28/2028

Project Draw Block Date by HUD:

08/18/2026 by Steven Edwards

Activity Draw Block Date by HUD:

Total Budget:

Grant Number Total Budget Most Impacted and Distressed Budget

B-17-DM-48-0001 \$ 1,246,444.75 \$ 0.00 B-18-DP-48-0001 \$ 0.00 \$ 0.00

Total: \$ 1,246,444.75 \$ 0.00

Other Funds: \$ 0.00

Total: \$ 1,246,444.75

Benefit Report Type:

Area Benefit (Survey)

Ancillary Activities

None

 Projected Beneficiaries
 Total
 Low
 Mod
 Low/Mod%

 # of Persons
 1535
 690
 180
 56.68

Projected Accomplishments Total

of Targeted Section 3 Labor Hours

of Section 3 Labor Hours

of Total Labor Hours



Activity funds eligible for DREF (Ike Only)

of Linear miles of Public Improvement

of Linear feet of Public Improvement

of public facilities 3

Proposed budgets for organizations carrying out Activity:

Responsible Organization Organization Type Proposed Budget

Seadrift Unknown \$ 1,246,444.75

Location Description:

Construction shall take place in the City of Seadrift at Water Storage Tanks - 104 E. Dallas Avenue. This project constitutes a city-wide benefit to the persons of City of Seadrift.

Activity Description:

The City of Seadrift shall install two ground storage tanks, each with a capacity of 80,000 gallons of water and one ground storage tank with a capacity of 75,000 gallons of water, with ancillary piping and connections and shall complete associated appurtenances. These activities will meet low to moderate income national objective.

Environmental Assessment: UNDERWAY

Environmental Reviews: None

Activity Attributes: None

Activity Supporting Documents:

Document HP_LMISD_C278_SeadriftLMI_.pdf



Grantee Activity Number: INF SMID LMI 20-065-104-

C279_WalkerCounty

Activity Title: Street Improvements

Activity Type: Activity Status:

Construction/reconstruction of streets Under Way

Project Number: Project Title:

0006 Local Infrastructure Program

Projected Start Date: Projected End Date: 03/23/2020 09/30/2025

Project Draw Block by HUD: Project Draw Block Date by HUD:

Not Blocked 08/18/2026 by Steven Edwards

Activity Draw Block by HUD: Activity Draw Block Date by HUD:

Block Drawdown By Grantee:

Not Blocked

Not Blocked

National Objective:

Low/Mod: Benefit to low- and moderate-income persons/families

Total Budget:

Grant Number Total Budget Most Impacted and Distressed Budget

B-17-DM-48-0001 \$ 4,459,384.72 \$ 0.00
B-18-DP-48-0001 \$ 0.00 \$ 0.00

Total: \$ 4,459,384.72 \$ 0.00

Other Funds: \$ 0.00

Total: \$ 4,459,384.72

Benefit Report Type:

Area Benefit (Survey)

Ancillary Activities

Responsible Organization	Grant Number	Activity Type	Project #	RLF	Activity #	Activity Title	PIA Name	Primary
Todd Mission, City of	P-17-TX-48- HIM1	Construction/rec onstruction of streets	0006		INF_SMID_LMI_20- 065-059- C171_ToddMission _SI	Street		
Goliad, County of	P-17-TX-48- HIM1	Construction/rec onstruction of streets	0006		INF_SMID_LMI_20- 065-099- C271_GoliadCounty _SI	Street		
Goliad, City Of	P-17-TX-48- HIM1	Construction/rec onstruction	0006		INF_SMID_LMI_20- 065-012-	Street Improvements		



Responsible Organization	Grant Number	Activity Type	Project #	RLF	Activity #	Activity Title	PIA Name	Primary
Goliad, City Of	P-17-TX-48- HIM1	of streets	0006		C039_Goliad	Street Improvements		
Austin County	P-17-TX-48- HIM1	Construction/rec onstruction of streets	0006		INF_SMID_LMI_20- 065-065- C184_AustinCounty	Street Improvements		
Yorktown, City of	P-17-TX-48- HIM1	Construction/rec onstruction of streets	0006		INF_SMID_LMI_20- 065-074- C201_Yorktown	Street Improvements		
YOAKUM, CITY OF	P-17-TX-48- HIM1	Construction/rec onstruction of streets	0006		INF_SMID_LMI_20- 065-085- C246_Yoakum_SI	Street Improvements		
Cuero, City of	P-17-TX-48- HIM1	Construction/rec onstruction of streets	0006		INF_SMID_LMI_20- 065-063- C181_Cuero_SI	Street Improvements		
Jackson, County of	P-17-TX-48- HIM1	Construction/rec onstruction of streets	0006		INF_SMID_LMI_20- 065-096- C267_JacksonCoun ty	Street Improvements		
Point Comfort City Hall	P-17-TX-48- HIM1	Construction/rec onstruction of streets	0006		INF_SMID_LMI_20- 065-076- C218_PointComfort SI	Street Improvements		
Smiley, City of	P-17-TX-48- HIM1	Construction/rec onstruction of streets	0006		INF_SMID_LMI_20- 065-044- C130_Smiley	Street Improvements		
Brookshire, City of	P-17-TX-48- HIM1	Construction/rec onstruction of streets	0006		INF_HMID_LMI_20- 065-038- C119_Brookshire_S I	Street Improvements		
Palacios	P-17-TX-48- HIM1	Construction/rec onstruction of streets	0006		INF_SMID_LMI_20- 065-108- C295_Palacios	Street Improvements		
Texas General Land Office	P-17-TX-48- HIM1	Construction/rec onstruction of streets	0006		INF_SMID_LMI_Gra nteeSupport[H5b]_S I	Infrastructure Grantee Support for Subrecipient SMID LMI Street Improvement Activities		Y

Projected BeneficiariesTotalLowModLow/Mod%# of Persons56111126066.13

Projected Accomplishments
of Linear feet of Public Improvement

Total 45700

Proposed budgets for organizations carrying out Activity:

Responsible OrganizationOrganization TypeProposed BudgetWalker CountyUnknown\$ 4,459,384.72

Location Description:

Construction shall take place in Walker County at Oak Trail Road, Raintree Street, Roark Road, Whippoorwill Street, M. Williams Road, Williams Road, Wire Road Loop, Koonce Road, Plantation Road, Phelps Creek Drive, Phelps Slab Road, Harding Street and Southwood Drive.

Activity Description:

Walker County shall repair and reconstruct the driving surface, sub-grade, and road base by milling, applying asphalt, and striping of several streets with incidental repairs to roadside ditches and shall complete associated



appurtenances. These activities will meet low to moderate income national objective.

Environmental Assessment: UNDERWAY

Environmental Reviews: None

Activity Attributes: None

Activity Supporting Documents:

Document HP_SUR_C279_WalkerCountyLMI.pdf



Grantee Activity Number: INF_SMID_LMI_20-065-108-C295_Palacios

Activity Title: Street Improvements

Activity Type:

Construction/reconstruction of streets

Project Number:

0006

Projected Start Date:

04/09/2020

Project Draw Block by HUD:

Not Blocked

Activity Draw Block by HUD:

Not Blocked

Block Drawdown By Grantee:

Not Blocked

National Objective:

Low/Mod: Benefit to low- and moderate-income persons/families

Activity Status:

Under Way

Project Title:

Local Infrastructure Program

Projected End Date:

02/29/2024

Project Draw Block Date by HUD:

08/18/2026 by Steven Edwards

Activity Draw Block Date by HUD:

Total Budget:

Grant Number Total Budget Most Impacted and Distressed Budget

B-17-DM-48-0001 \$ 1,415,655.00 \$ 0.00 B-18-DP-48-0001 \$ 0.00 \$ 0.00

<u>Total:</u> **\$ 1,415,655.00 \$ 0.00**

Other Funds: \$ 0.00

Total: \$ 1,415,655.00

Benefit Report Type:

Area Benefit (Survey)

Ancillary Activities

Responsible Organization	Grant Number	Activity Type	Project #	RLF	Activity #	Activity Title	PIA Name	Primary
Todd Mission, City of	P-17-TX-48- HIM1	Construction/rec onstruction of streets	0006		INF_SMID_LMI_20- 065-059- C171_ToddMission _SI	Street Improvements		
Goliad, County of	P-17-TX-48- HIM1	Construction/rec onstruction of streets	0006		INF_SMID_LMI_20- 065-099- C271_GoliadCounty _SI	Street		
Goliad, City Of	P-17-TX-48- HIM1	Construction/rec onstruction of streets	0006		INF_SMID_LMI_20- 065-012- C039_Goliad	Street Improvements		



Responsible Organization	Grant Number	Activity Type	Project #	RLF	Activity #	Activity Title	PIA Name	Primary
Austin County	P-17-TX-48- HIM1	Construction/rec onstruction of streets	0006		INF_SMID_LMI_20- 065-065- C184_AustinCounty	Street Improvements		
Yorktown, City of	P-17-TX-48- HIM1	Construction/rec onstruction of streets	0006		INF_SMID_LMI_20- 065-074- C201_Yorktown	Street Improvements		
YOAKUM, CITY OF	P-17-TX-48- HIM1	Construction/rec onstruction of streets	0006		INF_SMID_LMI_20- 065-085- C246_Yoakum_SI	Street Improvements		
Cuero, City of	P-17-TX-48- HIM1	Construction/rec onstruction of streets	0006		INF_SMID_LMI_20- 065-063- C181_Cuero_SI	Street Improvements		
Jackson, County of	P-17-TX-48- HIM1	Construction/rec onstruction of streets	0006		INF_SMID_LMI_20- 065-096- C267_JacksonCoun ty	Street Improvements		
Point Comfort City Hall	P-17-TX-48- HIM1	Construction/rec onstruction of streets	0006		INF_SMID_LMI_20- 065-076- C218_PointComfort _SI	Street Improvements		
Smiley, City of	P-17-TX-48- HIM1	Construction/rec onstruction of streets	0006		INF_SMID_LMI_20- 065-044- C130_Smiley	Street Improvements		
Brookshire, City of	P-17-TX-48- HIM1	Construction/rec onstruction of streets	0006		INF_HMID_LMI_20- 065-038- C119_Brookshire_S	Street Improvements		
Walker County	P-17-TX-48- HIM1	Construction/rec onstruction of streets	0006		INF_SMID_LMI_20- 065-104- C279_WalkerCount y	Street Improvements		
Texas General Land Office	P-17-TX-48- HIM1	Construction/rec onstruction of streets	0006		INF_SMID_LMI_GranteeSupport[H5b]_S	Infrastructure Grantee Support for Subrecipient SMID LMI Street Improvement Activities		Y
Projected Beneficia	ies			I	Total	Low	Mod	Low/Mod9

of Persons 184 36 68

Projected Accomplishments

Total

of Linear feet of Public Improvement

9820

Proposed budgets for organizations carrying out Activity:

Responsible OrganizationOrganization TypeProposed BudgetPalaciosUnknown\$ 1,415,655.00

Location Description:

Construction shall take place in the Clty of Palacios at Gray St., Elizabeth Ave., Beecher Ave., E. Texas Ave., Harrison Street, State Hwy 35, and East Austin Avenue.

Activity Description:

The City of Palacios shall repair and reconstruct the driving surface, sub-grade, and road base by applying prime coat seal and asphalt; replace and install culverts, including driveway culverts and inlets; adjust manhole rings and covers; regrade roadside ditches; and complete associated appurtenances. These activities will meet low to moderate income national objective.



56.52

Environmental Assessment: UNDERWAY

Environmental Reviews: None

Activity Attributes: None

Activity Supporting Documents:

Document HP_SUR_C295_PalaciosLMI.pdf



Grantee Activity Number: INF_SMID_LMI_20-065-111-C308_MilamCounty

Activity Title: Flood and Drainage Facilities

Activity Type:

Rehabilitation/reconstruction of a public improvement

Project Number:

0006

Projected Start Date:

04/08/2020

Project Draw Block by HUD:

Not Blocked

Activity Draw Block by HUD:

Not Blocked

Block Drawdown By Grantee:

Not Blocked

National Objective:

Low/Mod: Benefit to low- and moderate-income persons/families

Activity Status:

Under Way

Project Title:

Local Infrastructure Program

Projected End Date:

04/30/2026

Project Draw Block Date by HUD:

08/18/2026 by Steven Edwards

Activity Draw Block Date by HUD:

Total Budget:

Grant Number Total Budget Most Impacted and Distressed Budget

B-17-DM-48-0001 \$ 357,000.00 \$ 0.00 B-18-DP-48-0001 \$ 0.00 \$ 0.00

<u>Total:</u> **\$ 357,000.00 \$ 0.00**

Other Funds: \$ 0.00

Total: \$ 357,000.00

Benefit Report Type:

Area Benefit (Survey)

Ancillary Activities

None

Projected Beneficiaries Total Low Mod Low/Mod%

of Persons 82 31 35 80.49

Projected Accomplishments Total

of Elevated Structures

of Linear feet of Public Improvement 750



Responsible Organization

Organization Type

Proposed Budget

\$ 357,000.00

Milam County Unknown

Location Description:

Construction shall take place in Milam County at W. Bell Avenue and W. Davilla Avenue.

Activity Description:

Milam County shall replace current drainage culverts with new box culverts, concrete pipes, wingwalls, riprap, rock filter dams, and concrete paving and shall complete associated appurtenances. These activities will meet low to moderate income national objective.

Environmental Assessment: UNDERWAY

Environmental Reviews: None

Activity Attributes: None

Activity Supporting Documents:

Document HP_SUR_C308_Milam.pdf



Grantee Activity Number: INF_SMID_LMI_20-065-112-

C309 Waelder F&D

Activity Title: Flood and Drainage Facilities

Activity Type:

Rehabilitation/reconstruction of a public improvement

Project Number:

0006

Projected Start Date:

03/25/2020

Project Draw Block by HUD:

Not Blocked

Activity Draw Block by HUD:

Not Blocked

Block Drawdown By Grantee:

Not Blocked

National Objective:

Low/Mod: Benefit to low- and moderate-income persons/families

Activity Status:

Under Way

Project Title:

Local Infrastructure Program

Projected End Date:

04/28/2026

Project Draw Block Date by HUD:

08/18/2026 by Steven Edwards

Activity Draw Block Date by HUD:

Total Budget:

Grant Number Total Budget Most Impacted and Distressed Budget

B-17-DM-48-0001 \$ 387,000.00 \$ 0.00
B-18-DP-48-0001 \$ 0.00 \$ 0.00

Total: \$ 387,000.00 \$ 0.00

Other Funds: \$ 0.00

Total: \$ 387,000.00

Benefit Report Type:

Area Benefit (Survey)

Ancillary Activities

None

Projected Beneficiaries Total Low Mod Low/Mod%

of Persons 827 732 88.51

Projected Accomplishments Total

of Elevated Structures

of Linear feet of Public Improvement 13940



Responsible Organization

Organization Type

Proposed Budget

Waelder, City of Local Government \$387,000.00

Location Description:

Construction shall take place in the City of Waelder at N 5th St, N Ave. C, N 4th St, N Ave. C, N 4th St, NW 3rd St, Avenue B, NW 2nd St, N Ave. D, North Side of NW 1st St, South Side of NW 1st St, S Railroad St, S. Ave B, Avenue C, South Side of S 1st St, North Side of S 1st St, South Side of Eleanor Roosevelt St, North Side of Eleanor Roosevelt St, Ralph Bunch St, N Ave. H, NE 2nd St, N 3rd St, East Side of Ave. G, West Side of Ave. G, South Side of N 4th St, North Side of N 4th St, Concrete Valley Drain 1 - 9, S 1st St Intersection, East Side of Ave. C, East Side of N. Ave. D, Avenue G Intersection, South Side of S Railroad St, East Side of NW 2nd St, North Side of N 5th St, South Side of N 5th St, East Side of Ave. G, North Side of N 3rd St.

Activity Description:

The City of Waelder shall enlarge, reshape, and regrade ditches throughout the city; install concrete valley drains and drainage piping; and complete associated appurtenances. These activities will meet low to moderate income national objective.

Environmental Assessment: UNDERWAY

Environmental Reviews: None

Activity Attributes: None

Activity Supporting Documents:

Document HP_SUR_C309_WaelderLMI_FD.pdf



Grantee Activity Number: INF_SMID_LMI_20-065-112-C309_Waelder_SF

Activity Title: Sewer Facilities

Activity Type:

Construction/reconstruction of water/sewer lines or systems

Project Number:

0006

Projected Start Date:

03/25/2020

Project Draw Block by HUD:

Not Blocked

Activity Draw Block by HUD:

Not Blocked

Block Drawdown By Grantee:

Not Blocked

National Objective:

Low/Mod: Benefit to low- and moderate-income persons/families

Activity Status:

Under Way

Project Title:

Local Infrastructure Program

Projected End Date:

04/28/2026

Project Draw Block Date by HUD:

08/18/2026 by Steven Edwards

Activity Draw Block Date by HUD:

Total Budget:

Grant Number Total Budget Most Impacted and Distressed Budget

B-17-DM-48-0001 \$ 236,785.00 \$ 0.00 B-18-DP-48-0001 \$ 0.00 \$ 0.00

<u>Total:</u> **\$ 236,785.00 \$ 0.00**

Other Funds: \$ 0.00

Total: \$ 236,785.00

Benefit Report Type:

Area Benefit (Survey)

Ancillary Activities

None

Projected Beneficiaries Total Low Mod Low/Mod%

827

of Persons 827 732 88.51

Projected Accomplishments

of public facilities

7



Responsible Organization

Organization Type

Proposed Budget

Waelder, City of

Local Government

\$ 236,785.00

Location Description:

Construction shall take place in the City of Waedler at Wastewater Treatment Plant, Ralph Bunch Lift Station, Hwy 90 East Lift Station, FM 1680 Lift Station, Park Lift Station, Government Housing Lift Station and CR 141 Lift Station.

Activity Description:

The City of Waelder shall install a permanent generator at the wastewater treatment plant, install manual transfer switches at lift stations throughout the city, and complete associated appurtenances. These activities will meet low to moderate income national objective.

Environmental Assessment: UNDERWAY

Environmental Reviews: None

Activity Attributes: None

Activity Supporting Documents:

Document HP_SUR_C309_WaelderLMI_SF.pdf



Grantee Activity Number: INF_SMID_LMI_20-065-123-

C430_MatagordaCounty_F&D

Activity Title: Flood and Drainage Facilities

Activity Type:

Rehabilitation/reconstruction of a public improvement

Project Number:

0006

Projected Start Date:

06/10/2020

Project Draw Block by HUD:

Not Blocked

Activity Draw Block by HUD:

Not Blocked

Block Drawdown By Grantee:

Not Blocked

National Objective:

Low/Mod: Benefit to low- and moderate-income persons/families

Activity Status:

Under Way

Project Title:

Local Infrastructure Program

Projected End Date:

02/28/2027

Project Draw Block Date by HUD:

08/18/2026 by Steven Edwards

Activity Draw Block Date by HUD:

Total Budget:

Total:

Grant Number Total Budget Most Impacted and Distressed Budget

\$ 0.00

B-17-DM-48-0001 \$ 2,757,852.57 \$ 0.00 B-18-DP-48-0001 \$ 0.00 \$ 0.00

\$ 2,757,852.57

Other Funds: \$ 0.00

Total: \$ 2,757,852.57

Benefit Report Type:

Area Benefit (Census)

Ancillary Activities

None

Projected Beneficiaries Total Low Mod Low/Mod%

of Persons 791 448 56.64

Projected Accomplishments Total

of Targeted Section 3 Labor Hours

of Section 3 Labor Hours



# of	Total	Labor	Hour

cubic feet of stormwater storage added

of Elevated Structures

Activity funds eligible for DREF (Ike Only)

of cable feet of public utility

of Linear miles of Public Improvement

of Linear feet of Public Improvement 33641

LMI%: 41.48

Proposed budgets for organizations carrying out Activity:

Responsible OrganizationOrganization TypeProposed BudgetMatagorda CountyUnknown\$ 2,757,852.57

Location Description:

Construction shall take place in Matagorda county in the City of Van Vleck at MLK Avenue, 2nd Street, 3rd Street, 4th Street, 5th Street, 6th Street, 7th Street, 8th Street, Avenue A, Avenue B, Avenue C, Avenue D, Avenue E, Avenue F and the City of Matagorda at Pumping Station #1 and #3.

Activity Description:

Matagorda County shall regrade ditches, install concrete culverts, pre-cast concrete inlet, stabilize roadway, reclaim asphalt roadway, and complete all associated appurtenances. And install ductile iron pipe, ductile iron discharge pipe, fill, concrete pads and a concrete structure for 2 pumping stations and shall complete all associated appurtenances. These activities will meet low to moderate income national objective.

Environmental Asses	sment: UNDERWAY
---------------------	-----------------

Environmental Reviews: None

Activity Attributes: None



Grantee Activity Number: INF_SMID_LMI_20-065-123-

C430_MatagordaCounty_SF

Activity Title: Sewer Facilities

Activity Type:

Construction/reconstruction of water/sewer lines or systems

Project Number:

0006

Projected Start Date:

06/10/2020

Project Draw Block by HUD:

Not Blocked

Activity Draw Block by HUD:

Not Blocked

Block Drawdown By Grantee:

Not Blocked

National Objective:

Low/Mod: Benefit to low- and moderate-income persons/families

Activity Status:

Under Way

Project Title:

Local Infrastructure Program

Projected End Date:

02/28/2027

Project Draw Block Date by HUD:

08/18/2026 by Steven Edwards

Activity Draw Block Date by HUD:

Total Budget:

Grant Number Total Budget Most Impacted and Distressed Budget

B-17-DM-48-0001 \$ 1,760,272.62 \$ 0.00
B-18-DP-48-0001 \$ 0.00 \$ 0.00

Total: \$ 1,760,272.62 \$ 0.00

Other Funds: \$ 0.00

Total: \$ 1,760,272.62

Benefit Report Type:

Area Benefit (Census)

Ancillary Activities

None

Projected BeneficiariesTotalLowModLow/Mod%# of Persons1697119370.30

Projected Accomplishments Total

of Targeted Section 3 Labor Hours

of Section 3 Labor Hours



of Total Labor Hours

Activity funds eligible for DREF (Ike Only)

of Linear miles of Public Improvement

of Linear feet of Public Improvement

13799

of public facilities

3

LMI%:

45.9

Proposed budgets for organizations carrying out Activity:

Responsible Organization

Organization Type

Proposed Budget

Matagorda County

Unknown

\$ 1,760,272.62

Location Description:

Construction shall take place in Matagorda County at the City of Markham at Sewer Main Avenue E and Sewer Main 2nd Street, the City of Blessing at Blessing WWTP, 9th Street Lift Station, 6th Street, Mulberry Street, Hickory Street, 11th Street, Live Oak Street, Avenue C, Cottonwood Street, 9th Street, Cypress Street, Elm Street, 9th Street, and in the City of Midfield at WWTP Generator.

Activity Description:

Matagorda County shall rehabilitate existing sewer main lines, manholes, and service connections and shall complete all associated appurtenances. Matagorda County shall rehabilitate a berm by reshaping and installing off-site borrowed material, concrete anti-erosion blocks, and by-pass pumping and performing required site work; shall install a generator and concrete slab at a pump station; and shall complete all associated appurtenances. Matagorda County shall rehabilitate existing sewer lines, manholes, and service connections and shall complete all associated appurtenances. Matagorda County shall install a generator and concrete slab and shall complete all associated appurtenances. These activities will meet low to moderate income national objective.

Environmental Assessment:	UNDERWAY
----------------------------------	-----------------

Environmental Reviews: None

Activity Attributes: None



Grantee Activity Number: INF_SMID_LMI_20-065-123-

C430_MatagordaCounty_WF

Activity Title: Water Facilities

Activity Type:

Construction/reconstruction of water/sewer lines or systems

Project Number:

0006

Projected Start Date:

06/10/2020

Project Draw Block by HUD:

Not Blocked

Activity Draw Block by HUD:

Not Blocked

Block Drawdown By Grantee:

Not Blocked

National Objective:

Low/Mod: Benefit to low- and moderate-income persons/families

Activity Status:

Under Way

Project Title:

Local Infrastructure Program

Projected End Date:

02/28/2027

Project Draw Block Date by HUD:

08/18/2026 by Steven Edwards

Activity Draw Block Date by HUD:

Total Budget:

Grant Number Total Budget Most Impacted and Distressed Budget

B-17-DM-48-0001 \$ 586,672.67 \$ 0.00
B-18-DP-48-0001 \$ 0.00 \$ 0.00

Total: \$ 586,672.67 \$ 0.00

Other Funds: \$ 0.00

Total: \$ 586,672.67

Benefit Report Type:

Area Benefit (Survey)

Ancillary Activities

None

Projected BeneficiariesTotalLowModLow/Mod%# of Persons129262029871.05

Projected Accomplishments Total

of Targeted Section 3 Labor Hours

of Section 3 Labor Hours

A.

of Total Labor Hours

Activity funds eligible for DREF (Ike Only)

of Linear miles of Public Improvement

of Linear feet of Public Improvement

of public facilities

Proposed budgets for organizations carrying out Activity:

Responsible Organization Organization Type Proposed Budget

4

Matagorda County Unknown \$586,672.67

Location Description:

Construction shall take place in Matagorda County at the City of Blessing at Water Plant #1 and #2, and the City of Matagorda at Water Plant #1 and #2. The City of Blessing Water Plant #1 and #2 project constitutes a city-wide benefit to the persons of City of Blessing. A survey was conducted for the persons benefitting from the projects at the City of Matagorda.

Activity Description:

Matagorda County shall install generators and concrete pads and shall complete all associated appurtenances. These activities will meet low to moderate income national objective.

Environmental Assessment: UNDERWAY

Environmental Reviews: None

Activity Attributes: None

Activity Supporting Documents:

Document HP_LMISD_SUR_C430_MatagordaCounty_WF.pdf



Grantee Activity Number: INF_SMID_LMI_20-065-139-

C527 BastropCounty F&D

Activity Title: Flood and Drainage

Activity Type:

Rehabilitation/reconstruction of a public improvement

Project Number:

0006

Projected Start Date:

06/29/2020

Project Draw Block by HUD:

Not Blocked

Activity Draw Block by HUD:

Not Blocked

Block Drawdown By Grantee:

Not Blocked

National Objective:

Low/Mod: Benefit to low- and moderate-income persons/families

Activity Status:

Under Way

Project Title:

Local Infrastructure Program

Projected End Date:

09/30/2024

Project Draw Block Date by HUD:

08/18/2026 by Steven Edwards

Activity Draw Block Date by HUD:

Total Budget:

Grant Number Total Budget Most Impacted and Distressed Budget

B-17-DM-48-0001 \$ 236,610.74 \$ 0.00
B-18-DP-48-0001 \$ 0.00 \$ 0.00

Total: \$ 236,610.74 \$ 0.00

Other Funds: \$ 0.00

Total: \$ 236,610.74

Benefit Report Type:

Area Benefit (Census)

Ancillary Activities

None

Projected BeneficiariesTotalLowModLow/Mod%# of Persons8420509560.51

Projected Accomplishments Total

of Elevated Structures

of Linear feet of Public Improvement 1223



LMI%: 54.79

Proposed budgets for organizations carrying out Activity:

Bastrop County Local Government \$ 236,610.74

Location Description:

Construction shall take place in Bastrop County at Cardinal Loop (FEMA PW 5188), Saegert Road (FEMA PW 5190), and Green Valley Road.

Activity Description:

Bastrop County shall install new storm sewer pipe; replace storm sewer culverts; regrade roadside ditches; install outfall ditches and inlet boxes; install a bridge structure; provide fill and embankment work, topsoil, and associated pavement repair; and complete associated appurtenances. These activities will meet low to moderate income national objective.

Environmental Assessment: UNDERWAY

Environmental Reviews: None

Activity Attributes: None



Grantee Activity Number: INF_SMID_LMI_24-074-001-

E284 Somerville F&D

Activity Title: Flood and Drainage

Activity Type:

Rehabilitation/reconstruction of a public improvement

Project Number:

0006

Projected Start Date:

05/13/2024

Project Draw Block by HUD:

Not Blocked

Activity Draw Block by HUD:

Not Blocked

Block Drawdown By Grantee:

Not Blocked

National Objective:

Low/Mod: Benefit to low- and moderate-income persons/families

Activity Status:

Under Way

Project Title:

Local Infrastructure Program

Projected End Date:

05/31/2026

Project Draw Block Date by HUD:

08/18/2026 by Steven Edwards

Activity Draw Block Date by HUD:

Total Budget:

Grant Number Total Budget Most Impacted and Distressed Budget

B-17-DM-48-0001 \$ 310,200.00 \$ 0.00
B-18-DP-48-0001 \$ 0.00 \$ 0.00

Total: \$ 310,200.00 \$ 0.00

Other Funds: \$ 0.00

Total: \$ 310,200.00

Benefit Report Type:

Area Benefit (Survey)

Ancillary Activities

None

Projected Beneficiaries

Total Low Mod Low/Mod%
of Persons

145

87

60.00

Projected AccomplishmentsTotal# of Targeted Section 3 Labor Hours1# of Section 3 Labor Hours1



of Total Labor Hours 1

of Elevated Structures

Activity funds eligible for DREF (Ike Only)

of cable feet of public utility

of Linear miles of Public Improvement

of Linear feet of Public Improvement 1214

Proposed budgets for organizations carrying out Activity:

Responsible Organization Organization Proposed Budget

Somerville Local Government \$310,200.00

Location Description:

Construction shall take place in the City of Somerville along 6th Street from Avenue H to Avenue J; Avenue J from 6th Street to 5th Street; 5th Street from Avenue J to Avenue I; Avenue I extending 161 feet southeast and 171 feet northwest of 5th Street; and Avenue H extending 138 feet southeast of 4th Street.

Activity Description:

The City of Somerville shall replace storm sewer culverts, regrade roadside ditches, install outfall ditches with associated pavement repair, and complete associated appurtenances. These activities meet the low- and moderate-income national objective through the use of surveys.

Environmental Assessment: UNDERWAY

Environmental Reviews: None

Activity Attributes

Subject to Section 3 Requirements: Yes

Activity Supporting Documents:

Document H5b_SUR_E284_Somervile_LMI_FD.pdf



Grantee Activity Number: INF_SMID_LMI_24-074-004-E287_Iola_F&D

Activity Title: Flood and Drainage

Activity Type:

Rehabilitation/reconstruction of a public improvement

Project Number:

0006

Projected Start Date:

03/15/2025

Project Draw Block by HUD:

Not Blocked

Activity Draw Block by HUD:

Not Blocked

Block Drawdown By Grantee:

Not Blocked

National Objective:

Low/Mod: Benefit to low- and moderate-income persons/families

Activity Status:

Under Way

Project Title:

Local Infrastructure Program

Projected End Date:

09/30/2027

Project Draw Block Date by HUD:

08/18/2026 by Steven Edwards

Activity Draw Block Date by HUD:

Total Budget:

Grant Number Total Budget Most Impacted and Distressed Budget

B-17-DM-48-0001 \$ 202,200.00 \$ 0.00
B-18-DP-48-0001 \$ 0.00 \$ 0.00

Total: \$ 202,200.00 \$ 0.00

Other Funds: \$ 0.00

Total: \$ 202,200.00

Benefit Report Type:

Area Benefit (Survey)

Ancillary Activities

None

Projected Beneficiaries	Total	Low	Mod	Low/Mod%
# of Persons	15		11	73.33

Projected AccomplishmentsTotal# of Targeted Section 3 Labor Hours1# of Section 3 Labor Hours1# of Total Labor Hours1



cubic feet of stormwater storage added

of Elevated Structures

Activity funds eligible for DREF (Ike Only)

of cable feet of public utility

of Linear miles of Public Improvement

of Linear feet of Public Improvement 1360

Proposed budgets for organizations carrying out Activity:

Responsible Organization Organization Proposed Budget

Iola, City Of Local Government \$ 202,200.00

Location Description:

Construction shall take place in the City of Iola at FM 244/Dallas.

Activity Description:

The City of Iola shall replace storm sewer culverts, regrade roadside ditches, and complete associated appurtenances. This activity meets the low- and moderate-income national objective using surveys for the Iola Culvert Replacements project. Please see the documents tab for the source data of the service area.

Environmental Assessment: UNDERWAY

Environmental Reviews: None

Activity Attributes

Subject to Section 3 Requirements: Yes

Activity Supporting Documents:

Document HP_SUR_E287_lola.pdf



Grantee Activity Number: INF_SMID_LMI_24-074-005-E288_Bedias_SI

Activity Title: Street Improvements

Activity Type:

Construction/reconstruction of streets

Project Number:

0006

Projected Start Date:

03/10/2025

Project Draw Block by HUD:

Not Blocked

Activity Draw Block by HUD:

Not Blocked

Block Drawdown By Grantee:

Not Blocked

National Objective:

Not Applicable (for Planning/Administration or Unprogrammed Funds only)

Activity Status:

Under Way

Project Title:

Local Infrastructure Program

Projected End Date:

11/27/2026

Project Draw Block Date by HUD:

08/18/2026 by Steven Edwards

Activity Draw Block Date by HUD:

Total Budget:

Grant Number Total Budget Most Impacted and Distressed Budget

B-17-DM-48-0001 \$ 402,058.44 \$ 0.00
B-18-DP-48-0001 \$ 0.00 \$ 0.00

Total: \$ 402,058.44 \$ 0.00

Other Funds: \$ 0.00

Total: \$ 402,058.44

Benefit Report Type:

Area Benefit (Survey)

Ancillary Activities

None

Projected Beneficiaries	Total	Low	Mod	Low/Mod%
# of Persons	52		42	80.77

Projected AccomplishmentsTotal# of Targeted Section 3 Labor Hours1# of Section 3 Labor Hours1

of Total Labor Hours



Activity funds eligible for DREF (Ike Only)

of Linear miles of Public Improvement

of Linear feet of Public Improvement

3256

Proposed budgets for organizations carrying out Activity:

Responsible Organization Organization Type Proposed Budget

Bedias, City of Local Government \$402,058.44

Location Description:

Construction shall take place in the City of Bedias at West Main Loop from Main Street to West Main Loop.

Activity Description:

The City of Bedias shall rehabilitate existing street by reshaping the solid surface and complete associate appurtenances for the West Main Street Improvements project. This activity meets the low- and moderate-income national objective using surveys.

Environmental Assessment: UNDERWAY

Environmental Reviews: None

Activity Attributes

Subject to Section 3 Requirements: Yes

Activity Supporting Documents:

Document HP_SUR_E288_Bedias.pdf



Grantee Activity Number: INF_SMID_LMI_GranteeSupport[H5b]_F&D

Activity Title: Infrastructure Grantee Support for

Subrecipient SMID LMI Reconstruction of a

Public Improvement

Activity Type:

Rehabilitation/reconstruction of a public improvement

Project Number:

0006

Projected Start Date:

08/25/2018

Project Draw Block by HUD:

Not Blocked

Activity Draw Block by HUD:

Not Blocked

Block Drawdown By Grantee:

Not Blocked

National Objective:

Low/Mod: Benefit to low- and moderate-income persons/families

Activity Status:

Under Way

Project Title:

Local Infrastructure Program

Projected End Date:

08/25/2026

Project Draw Block Date by HUD:

08/18/2026 by Steven Edwards

Activity Draw Block Date by HUD:

Total Budget:

Grant Number Total Budget Most Impacted and Distressed Budget

B-17-DM-48-0001 \$ 1,579,773.23 \$ 0.00 B-18-DP-48-0001 \$ 0.00 \$ 0.00

Total: \$ 1,579,773.23 \$ 0.00

Other Funds: \$ 0.00

Total: \$ 1,579,773.23

Benefit Report Type:

NA

Ancillary Activities

None

Projected Accomplishments

of Targeted Section 3 Labor Hours

of Section 3 Labor Hours

of Total Labor Hours

Total



of Elevated Structures

Activity funds eligible for DREF (Ike Only)

of cable feet of public utility

of Linear miles of Public Improvement

of Linear feet of Public Improvement

Proposed budgets for organizations carrying out Activity:

Responsible OrganizationOrganization TypeProposed BudgetTexas General Land OfficeState Agency\$ 1,579,773.23

Location Description:

Activity Description:

Infrastructure Grantee Support for Subrecipient SMID Low/Moderate Income Reconstruction of a public improvement - see "Associated Activities" for full list of activities, beneficiaries, and accomplishments.

Environmental Assessment: EXEMPT

Environmental Reviews: None

Activity Attributes: None



Grantee Activity Number: INF_SMID_LMI_GranteeSupport[H5b]_PF

Activity Title: Infrastructure Grantee Support for

Subrecipient SMID LMI Public Facilities

Activities

Activity Type:

Rehabilitation/reconstruction of public facilities

Project Number:

0006

Projected Start Date:

08/25/2018

Project Draw Block by HUD:

Not Blocked

Activity Draw Block by HUD:

Not Blocked

Block Drawdown By Grantee:

Not Blocked

National Objective:

Low/Mod: Benefit to low- and moderate-income persons/families

Activity Status:

Under Way

Project Title:

Local Infrastructure Program

Projected End Date:

08/25/2026

Project Draw Block Date by HUD:

08/18/2026 by Steven Edwards

Activity Draw Block Date by HUD:

Total Budget:

Grant Number Total Budget Most Impacted and Distressed Budget

B-17-DM-48-0001 \$ 789,886.61 \$ 0.00
B-18-DP-48-0001 \$ 0.00 \$ 0.00

Total: \$ 789,886.61 \$ 0.00

Other Funds: \$ 0.00

Total: \$ 789,886.61

Benefit Report Type:

NA

Responsible Organization	Grant Number	Activity Type	Project #	RLF	Activity #	Activity Title	PIA Name	Primary
Gonzales County	P-17-TX-48- HIM1	Rehabilitation/re construction of public facilities	0006		INF_SMID_LMI_20- 065-047- C139_Gonzales	Public Facilities		
YOAKUM, CITY OF	P-17-TX-48- HIM1	Rehabilitation/re construction of public facilities	0006		INF_SMID_LMI_20- 065-085- C246_Yoakum_PF	Public Facilities		



Responsible Organization	Grant Number	Activity Type	Project #	RLF	Activity #	Activity Title	PIA Name	Primary
Wallis	P-17-TX-48- HIM1	Rehabilitation/re construction of public facilities	0006		INF_SMID_LMI_20- 065-035- C115_Wallis_PF	Public Facilities		
Seadrift	P-17-TX-48- HIM1	Rehabilitation/re construction of public facilities	0006		INF_SMID_LMI_20- 065-103- C278_Seadrift_PF	Public Facilities		

Proposed budgets for organizations carrying out Activity:

Responsible OrganizationOrganization TypeProposed BudgetTexas General Land OfficeState Agency\$ 789,886.61

Location Description:

Activity Description:

Infrastructure Grantee Support for Subrecipient SMID LMI Public Facilities activities - see "Associated Activities" for full list of activities, beneficiaries and accomplishments.

Environmental Assessment: EXEMPT

Environmental Reviews: None

Activity Attributes: None



Grantee Activity Number: INF_SMID_LMI_GranteeSupport[H5b]_SI

Activity Title: Infrastructure Grantee Support for

Subrecipient SMID LMI Street Improvement

Activities

Activity Type:

Construction/reconstruction of streets

Project Number:

0006

Projected Start Date:

08/25/2018

Project Draw Block by HUD:

Not Blocked

Activity Draw Block by HUD:

Not Blocked

Block Drawdown By Grantee:

Not Blocked

National Objective:

Low/Mod: Benefit to low- and moderate-income persons/families

Activity Status:

Under Way

Project Title:

Local Infrastructure Program

Projected End Date:

08/25/2026

Project Draw Block Date by HUD:

08/18/2026 by Steven Edwards

Activity Draw Block Date by HUD:

Total Budget:

Grant Number Total Budget Most Impacted and Distressed Budget

B-17-DM-48-0001 \$ 1,518,507.79 \$ 0.00
B-18-DP-48-0001 \$ 0.00 \$ 0.00

Total: \$ 1,518,507.79 \$ 0.00

Other Funds: \$ 0.00

Total: \$ 1,518,507.79

Benefit Report Type:

NA

Responsible Organization	Grant Number	Activity Type	Project #	RLF	Activity #	Activity Title	PIA Name	Primary
Todd Mission, City of	P-17-TX-48- HIM1	Construction/rec onstruction of streets	0006		INF_SMID_LMI_20- 065-059- C171_ToddMission _SI	Street		
Goliad, County of	P-17-TX-48- HIM1	Construction/rec onstruction of streets	0006		INF_SMID_LMI_20- 065-099- C271_GoliadCounty _SI	Street		



Responsible Organization	Grant Number	Activity Type	Project #	RLF	Activity #	Activity Title	PIA Name	Primary
Goliad, City Of	P-17-TX-48- HIM1	Construction/rec onstruction of streets	0006		INF_SMID_LMI_20- 065-012- C039_Goliad	Street Improvements		
Austin County	P-17-TX-48- HIM1	Construction/rec onstruction of streets	0006		INF_SMID_LMI_20- 065-065- C184_AustinCounty	Street Improvements		
Yorktown, City of	P-17-TX-48- HIM1	Construction/rec onstruction of streets	0006		INF_SMID_LMI_20- 065-074- C201_Yorktown	Street Improvements		
YOAKUM, CITY OF	P-17-TX-48- HIM1	Construction/rec onstruction of streets	0006		INF_SMID_LMI_20- 065-085- C246_Yoakum_SI	Street Improvements		
Cuero, City of	P-17-TX-48- HIM1	Construction/rec onstruction of streets	0006		INF_SMID_LMI_20- 065-063- C181_Cuero_SI	Street Improvements		
Jackson, County of	P-17-TX-48- HIM1	Construction/rec onstruction of streets	0006		INF_SMID_LMI_20- 065-096- C267_JacksonCoun ty	Street Improvements		
Point Comfort City Hall	P-17-TX-48- HIM1	Construction/rec onstruction of streets	0006		INF_SMID_LMI_20- 065-076- C218_PointComfort _SI	Street Improvements		
Smiley, City of	P-17-TX-48- HIM1	Construction/rec onstruction of streets	0006		INF_SMID_LMI_20- 065-044- C130_Smiley	Street Improvements		
Brookshire, City of	P-17-TX-48- HIM1	Construction/rec onstruction of streets	0006		INF_HMID_LMI_20- 065-038- C119_Brookshire_S	Street Improvements		
Walker County	P-17-TX-48- HIM1	Construction/rec onstruction of streets	0006		INF_SMID_LMI_20- 065-104- C279_WalkerCount y	Street Improvements		
Palacios	P-17-TX-48- HIM1	Construction/rec onstruction of streets	0006		INF_SMID_LMI_20- 065-108- C295_Palacios	Street Improvements		

Proposed budgets for organizations carrying out Activity:

Responsible OrganizationOrganization TypeProposed BudgetTexas General Land OfficeState Agency\$ 1,518,507.79

Location Description:

Activity Description:

Infrastructure Grantee Support for Subrecipient SMID Low/Moderate Income Street Improvement activities - see "Associated Activities" for full list of activities, beneficiaries, and accomplishments.

Environmental Assessment: EXEMPT

Environmental Reviews: None

Activity Attributes: None



Environmental Reviews:	None		
Activity Supporting Documents:		None	



Grantee Activity Number: INF_SMID_LMI_GranteeSupport[H5b]_WSF

Activity Title: Infrastructure Grantee Support for

Subrecipient SMID LMI Water or Sewer lines

or systems Activities

Activity Type:

Construction/reconstruction of water/sewer lines or systems

Project Number:

0006

Projected Start Date:

08/25/2018

Project Draw Block by HUD:

Not Blocked

Activity Draw Block by HUD:

Not Blocked

Block Drawdown By Grantee:

Not Blocked

National Objective:

Low/Mod: Benefit to low- and moderate-income persons/families

Activity Status:

Under Way

Project Title:

Local Infrastructure Program

Projected End Date:

08/25/2026

Project Draw Block Date by HUD:

08/18/2026 by Steven Edwards

Activity Draw Block Date by HUD:

Total Budget:

Grant Number Total Budget Most Impacted and Distressed Budget

\$ 0.00

B-17-DM-48-0001 \$ 1,822,646.95 \$ 0.00 B-18-DP-48-0001 \$ 0.00 \$ 0.00

<u>Total:</u> **\$ 1,822,646.95**

Other Funds: \$ 0.00

Total: \$ 1,822,646.95

Benefit Report Type:

NA

Ancillary Activities

None



Proposed budgets for organizations carrying out Activity:

Responsible OrganizationOrganization TypeProposed BudgetTexas General Land OfficeState Agency\$ 1,822,646.95

Location Description:

Activity Description:

Infrastructure Grantee Support for Subrecipient SMID LMI Water or Sewer lines or systems Activities - see "Associated Activities" for full list of activities, beneficiaries and accomplishments.

Environmental Assessment: EXEMPT

Environmental Reviews: None

Activity Attributes: None



Grantee Activity Number: INF SMID NA 20-065-021-

C076 SabineCounty

Activity Title: Infrastructure Planning Study

Activity Type: Activity Status:

Planning Under Way

Project Number: Project Title:

0006 Local Infrastructure Program

Projected Start Date: Projected End Date:

12/19/2019 02/29/2024

Project Draw Block by HUD: Project Draw Block Date by HUD:

Not Blocked 08/18/2026 by Steven Edwards

Activity Draw Block by HUD: Activity Draw Block Date by HUD:

Not Blocked

Block Drawdown By Grantee:

Not Blocked

National Objective:

Not Applicable (for Planning/Administration or Unprogrammed Funds only)

Total Budget:

Grant Number Total Budget Most Impacted and Distressed Budget

B-17-DM-48-0001 \$ 161,904.00 \$ 0.00
B-18-DP-48-0001 \$ 0.00 \$ 0.00

Total: \$ 161,904.00 \$ 0.00

Other Funds: \$ 0.00

Total: \$ 161,904.00

Benefit Report Type:

Area Benefit (Census)

Responsible Organization	Grant Number	Activity Type	Project #	RLF	Activity #	Activity Title	PIA Name	Primary
Bastrop County	P-17-TX-48- HIM1	Planning	0006		INF_SMID_NA_20- 065-139- C527_BastropCount y_PLAN	Planning Study		
Texas General Land Office	P-17-TX-48- HIM1	Planning	0006		IINE SIVIII) NA GIA	Infrastructure Grantee Support for Subrecipient SMID Planning Activities		Y



Projected Beneficiaries
Total Low Mod Low/Mod%
of Persons

0.0

Projected Accomplishments Total

of community engagement meetings/events

of Plans or Planning Products

Activity funds eligible for DREF (Ike Only)

LMI%: 41.54

Proposed budgets for organizations carrying out Activity:

Responsible Organization Organization Type Proposed Budget

Sabine County Unknown \$161,904.00

Location Description:

Activities shall take place throughout Sabine County. Zip Codes 75930, 75931, 75947, 75948, 75959 and 75968.

Activity Description:

Sabine County will conduct an Infrastructure Hydrologic and Hydraulic evaluation of crossings that frequently flood throughout the county to address future flood and drainage issues and help reduce the impact of future flooding. The study will include data collection, determination of peak discharges at the identified crossings, development of hydraulic models, and determination of proposed improvements at designated locations.

Environmental Assessment: EXEMPT

Environmental Reviews: None

Activity Attributes: None



Grantee Activity Number: INF_SMID_NA_20-065-139-

C527_BastropCounty_PLAN

Activity Status:

Local Infrastructure Program **Projected End Date:**

08/18/2026 by Steven Edwards

Project Draw Block Date by HUD:

Activity Draw Block Date by HUD:

Project Title:

Under Way

09/30/2024

Activity Title: Planning Study

Activity Type:

Planning

Project Number:

0006

Projected Start Date:

06/29/2020

Project Draw Block by HUD:

Not Blocked

Activity Draw Block by HUD:

Not Blocked

Block Drawdown By Grantee:

Not Blocked

National Objective:

Not Applicable (for Planning/Administration or Unprogrammed Funds only)

Nat Dia dia d

Total Budget:

Grant Number Total Budget Most Impacted and Distressed Budget

B-17-DM-48-0001 \$ 96,291.83 \$ 0.00
B-18-DP-48-0001 \$ 0.00 \$ 0.00

Total: \$ 96,291.83 \$ 0.00

Other Funds: \$ 0.00

Total: \$ 96,291.83

Benefit Report Type:

Area Benefit (Census)

Responsible Organization	Grant Number	Activity Type	Project #	RLF	Activity #	Activity Title	PIA Name	Primary
Sabine County	P-17-TX-48- HIM1	Planning	0006		INF_SMID_NA_20- 065-021- C076_SabineCount y	Infrastructure Planning Study		
Texas General Land Office	P-17-TX-48- HIM1	Planning	0006		IINE SIVIII) NA GIA	Infrastructure Grantee Support for Subrecipient SMID Planning Activities		Y



of Persons

Total Low Mod Low/Mod%

0.0

LMI%: 47.3

Proposed budgets for organizations carrying out Activity:

Bastrop County Local Government \$ 96,291.83

Location Description:

Activities shall take place at Alum Creek Study - Watershed Between City of Bastrop and City of Smithville.

Activity Description:

Bastrop County will conduct a Planning Study of an inundated area affected by Hurricane Harvey. The County will utilize the information gained to construct improvements to reduce risk and loss.

Environmental Assessment: EXEMPT

Environmental Reviews: None

Activity Attributes: None



Grantee Activity Number: INF SMID NA GranteeSupport[H5b] PLAN

Activity Title: Infrastructure Grantee Support for Subrecipient SMID Planning Activities

Activity Type: Activity Status:

Planning Under Way

Project Number: Project Title:

0006 Local Infrastructure Program

Projected Start Date: Projected End Date:

08/25/2018 08/25/2026

Project Draw Block by HUD: Project Draw Block Date by HUD:

Not Blocked 08/18/2026 by Steven Edwards

Activity Draw Block by HUD: Activity Draw Block Date by HUD:

Block Drawdown By Grantee:

Not Blocked

Not Blocked

National Objective:

Not Applicable (for Planning/Administration or Unprogrammed Funds only)

Total Budget:

Grant Number Total Budget Most Impacted and Distressed Budget

B-17-DM-48-0001 \$ 122,530.89 \$ 0.00
B-18-DP-48-0001 \$ 0.00 \$ 0.00

Total: \$ 122,530.89 \$ 0.00

Other Funds: \$ 0.00

Total: \$ 122,530.89

Benefit Report Type:

NΑ

Responsible Organization	Grant Number	Activity Type	Project #	RLF	Activity #	Activity Title	PIA Name	Primary
Bastrop County	P-17-TX-48- HIM1	Planning	0006		INF_SMID_NA_20- 065-139- C527_BastropCount y_PLAN	Planning Study		
Sabine County	P-17-TX-48- HIM1	Planning	0006		INF_SMID_NA_20- 065-021- C076_SabineCount v	Planning Study		



Proposed budgets for organizations carrying out Activity:

Activity Supporting Documents:

Responsible Organization
Texas General Land Office
State Agency
State Agency
\$ 122,530.89

Location Description:
Infrastructure Grantee Support for Subrecipient SMID Planning - see "Associated Activities" for full list of activities, beneficiaries, and accomplishments.

Environmental Assessment: EXEMPT

Environmental Reviews: None

Activity Attributes: None

None



Grantee Activity Number: INF SMID UN 20-065-047-C139 Gonzales

Activity Title: Water Facilities

Activity Type:

Construction/reconstruction of water/sewer lines or systems

Project Number:

0006

Projected Start Date:

01/24/2020

Project Draw Block by HUD:

Not Blocked

Activity Draw Block by HUD:

Not Blocked

Block Drawdown By Grantee:

Not Blocked

National Objective:

Urgent Need: A community development need having a particular urgency because existing conditions pose a serious and immediate threat to the health and welfare of the community

Under Way

Project Title:

Activity Status:

Local Infrastructure Program

Projected End Date:

09/30/2024

Project Draw Block Date by HUD:

08/18/2026 by Steven Edwards

Activity Draw Block Date by HUD:

08/18/2026 by Steven Edwards

Total Budget:

Grant Number Total Budget Most Impacted and Distressed Budget

B-17-DM-48-0001 \$ 168,055.75 \$ 0.00 B-18-DP-48-0001 \$ 0.00 \$ 0.00 Total: \$ 168,055.75 \$ 0.00

Other Funds: \$ 0.00

Total: \$ 168,055.75

Benefit Report Type:

Area Benefit (Census)

Ancillary Activities

None

Projected Beneficiaries Total Mod Low/Mod% Low

of Persons 3420 0.00

Projected Accomplishments Total # of public facilities



LMI%: 47.51

Proposed budgets for organizations carrying out Activity:

Responsible Organization Organization Type Proposed Budget

Gonzales County Local Government \$ 168,055.75

Location Description:

Construction shall take place in Gonzales County at Gonzales, Texas 8523 State Hwy 97 E and Bebe, Texas 9459 State Hwy 97 E.

Activity Description:

Gonzales County shall install a permanently mounted back-up power generator and complete associated appurtenances. These activities will meet the urgent need national objective.

Environmental Assessment: UNDERWAY

Environmental Reviews: None

Activity Attributes: None



Grantee Activity Number: INF_SMID_UN_20-065-065-C184_AustinCounty

Activity Title: Street Improvements

Activity Type:

Construction/reconstruction of streets

Project Number:

0006

Projected Start Date:

01/13/2020

Project Draw Block by HUD:

Not Blocked

Activity Draw Block by HUD:

Not Blocked

Block Drawdown By Grantee:

Not Blocked

National Objective:

Urgent Need: A community development need having a particular urgency because existing conditions pose a serious and immediate threat to the health and welfare of the community

Activity Status:

Under Way

Project Title:

Local Infrastructure Program

Projected End Date:

10/31/2026

Project Draw Block Date by HUD:

08/18/2026 by Steven Edwards

Activity Draw Block Date by HUD:

Total Budget:

Grant Number Total Budget Most Impacted and Distressed Budget

B-17-DM-48-0001 \$ 1,095,691.50 \$ 0.00
B-18-DP-48-0001 \$ 0.00 \$ 0.00

Total: \$ 1,095,691.50 \$ 0.00

Other Funds: \$ 0.00

Total: \$ 1,095,691.50

Benefit Report Type:

Area Benefit (Survey)

Responsible Organization	Grant Number	Activity Type	Project #	RLF	Activity #	Activity Title	PIA Name	Primary
Lee, County of	P-17-TX-48- HIM1	Construction/rec onstruction of streets	0006		INF_SMID_UN_20- 065-124- C435_LeeCounty	Street Improvements		
Jackson, County of	P-17-TX-48- HIM1	Construction/rec onstruction of streets	0006		INF_SMID_UN_20- 065-096- C267_JacksonCoun ty	Street		
Bastrop County	P-17-TX-48- HIM1	Construction/rec onstruction	0006		INF_SMID_UN_20- 065-139-	Street Improvements		



Responsible Organization	Grant Number	Activity Type	Project #	RLF	Activity #	Activity Title	PIA Name	Primary
Bastrop County	P-17-TX-48- HIM1	of streets	0006		C527_BastropCount y_SI	Street Improvements		
Milam County	P-17-TX-48- HIM1	Construction/rec onstruction of streets	0006		INF_SMID_UN_20- 065-111- C308_MilamCounty	Street Improvements		
Walker County	P-17-TX-48- HIM1	Construction/rec onstruction of streets	0006		INF_SMID_UN_20- 065-104- C279_WalkerCount y	Street Improvements		
Huntsville	P-17-TX-48- HIM1	Construction/rec onstruction of streets	0006		INF_SMID_UN_20- 065-128- C439_Huntsville_SI	Street Improvements		
Texas General Land Office	P-17-TX-48- HIM1	Construction/rec onstruction of streets	0006			Infrastructure Grantee Support for Subrecipient SMID UN Street Improvement Activities		Y

Projected BeneficiariesTotalLowModLow/Mod%# of Persons284532.14

Proposed budgets for organizations carrying out Activity:

Austin County Local Government \$ 1,095,691.50

Location Description:

Construction shall take place in Austin County at Svoboda Bridge and Ives Creek Bridge.

Activity Description:

Austin County shall conduct roadway improvements by reconstructing the driving surface, subgrade, and road base by milling, applying asphalt, and striping of several streets and shall complete associated appurtenances. Subrecipient shall also replace and install concrete bridges with slope paving and rip rap and complete associated appurtenances. These activities will meet the urgent need national objective.

Environmental Assessment: UNDERWAY

Environmental Reviews: None

Activity Attributes: None



Environmental Reviews:	None
------------------------	------

Document HP_SUR_C184_AustinCountyUN.pdf



Grantee Activity Number: INF SMID UN 20-065-096-

C267 JacksonCounty

Activity Title: Street Improvements

Activity Type:

Construction/reconstruction of streets

Project Number:

0006

Projected Start Date:

03/04/2020

Project Draw Block by HUD:

Not Blocked

Activity Draw Block by HUD:

Not Blocked

Block Drawdown By Grantee:

Not Blocked

National Objective:

Urgent Need: A community development need having a particular urgency because existing conditions pose a serious and immediate

threat to the health and welfare of the community

Activity Status:

Under Way

Project Title:

Local Infrastructure Program

Projected End Date:

04/30/2024

Project Draw Block Date by HUD:

08/18/2026 by Steven Edwards

Activity Draw Block Date by HUD:

Total Budget:

Grant Number Total Budget Most Impacted and Distressed Budget

B-17-DM-48-0001 \$ 35,823.02 \$ 0.00 B-18-DP-48-0001 \$ 0.00 \$ 0.00 \$ 35,823.02 Total: \$ 0.00

Other Funds: \$ 0.00

Total: \$ 35,823.02

Benefit Report Type:

Area Benefit (Survey)

Responsible Organization	Grant Number	Activity Type	Project #	RLF	Activity #	Activity Title	PIA Name	Primary
Lee, County of	P-17-TX-48- HIM1	Construction/rec onstruction of streets	0006		INF_SMID_UN_20- 065-124- C435_LeeCounty	Street Improvements		
Austin County	P-17-TX-48- HIM1	Construction/rec onstruction of streets	0006		INF_SMID_UN_20- 065-065- C184_AustinCounty	Street		



Responsible Organization	Grant Number	Activity Type	Project #	RLF	Activity #	Activity Title	PIA Name	Primary
Bastrop County	P-17-TX-48- HIM1	Construction/rec onstruction of streets	0006		INF_SMID_UN_20- 065-139- C527_BastropCount y_SI	Street Improvements		
Milam County	P-17-TX-48- HIM1	Construction/rec onstruction of streets	0006		INF_SMID_UN_20- 065-111- C308_MilamCounty	Street Improvements		
Walker County	P-17-TX-48- HIM1	Construction/rec onstruction of streets	0006		INF_SMID_UN_20- 065-104- C279_WalkerCount y	Street Improvements		
Huntsville	P-17-TX-48- HIM1	Construction/rec onstruction of streets	0006		INF_SMID_UN_20- 065-128- C439_Huntsville_SI	Street Improvements		
Texas General Land Office	P-17-TX-48- HIM1	Construction/rec onstruction of streets	0006		INF_SMID_UN_Gra nteeSupport[H5b]_S I	Infrastructure Grantee Support for Subrecipient SMID UN Street Improvement Activities		Y

Projected BeneficiariesTotalLowModLow/Mod%# of Persons10.00

Projected Accomplishments

of Targeted Section 3 Labor Hours

of Section 3 Labor Hours

of Total Labor Hours

Activity funds eligible for DREF (Ike Only)

of Linear miles of Public Improvement

of Linear feet of Public Improvement

Proposed budgets for organizations carrying out Activity:

Responsible Organization

Organization Type

Total

Proposed Budget

\$ 35,823.02

Jackson, County of Local Government

Location Description:

Construction shall take place in Jackson County at CR 307 Road Improvement and CR 311 Road Improvement.

Activity Description:

Jackson County shall repair and reconstruct the driving surface, sub-grade, and road base; conduct ditch excavation and grading; install culverts; and complete all associated appurtenances. These activities will meet the urgent need national objective.



Environmental Assessment	: UNDERWAY		
Environmental Reviews:	None		
Activity Attributes:	None		
Activity Supporting Documents	:	None	



Grantee Activity Number: INF_SMID_UN_20-065-099-

C271_GoliadCounty_PF

Activity Title: Public Facilities

Activity Type:

Rehabilitation/reconstruction of public facilities

Project Number:

0006

Projected Start Date:

03/04/2020

Project Draw Block by HUD:

Not Blocked

Activity Draw Block by HUD:

Not Blocked

Block Drawdown By Grantee:

Not Blocked

National Objective:

Urgent Need: A community development need having a particular urgency because existing conditions pose a serious and immediate

threat to the health and welfare of the community

Activity Status:

Under Way

Project Title:

Local Infrastructure Program

Projected End Date:

01/31/2024

Project Draw Block Date by HUD:

08/18/2026 by Steven Edwards

Activity Draw Block Date by HUD:

Total Budget:

Grant Number Total Budget Most Impacted and Distressed Budget

B-17-DM-48-0001 \$ 210,356.91 \$ 0.00
B-18-DP-48-0001 \$ 0.00 \$ 0.00

Total: \$ 210,356.91 \$ 0.00

Other Funds: \$ 0.00

Total: \$ 210,356.91

Benefit Report Type:

Area Benefit (Census)

onsible nization	Grant Number	Activity Type	Project #	RLF	Activity #	Activity Title	PIA Name	Primary
 eneral Land Iffice	P-17-TX-48- HIM1	Rehabilitation/re construction of public facilities	0006			Infrastructure Grantee Support for Subrecipient SMID UN Public Facilities Activities		Y



Projected Beneficiaries Total Low Mod Low/Mod% # of Persons 7305 1660 945 35.66 **Projected Accomplishments Total** # of Elevated Structures # of public facilities LMI%: 35.66

Proposed budgets for organizations carrying out Activity:

Responsible OrganizationOrganization TypeProposed BudgetGoliad, County ofLocal Government\$ 210,356.91

Location Description:

Construction will take place in Goliad County at Goliad County Emergency Shelter.

None

None

Activity Description:

Environmental Reviews:

Activity Attributes:

Goliad County shall replace damaged flooring, upgrade bathrooms to be ADA compliant, install new plumbing and fixtures, install a new generator, and complete associated appurtenances. These activities will meet the urgent need national objective.

Environmental Assessment: UNDERWAY



Grantee Activity Number: INF SMID UN 20-065-104-

C279_WalkerCounty

Activity Title: Street Improvements

Activity Type:

Construction/reconstruction of streets

Project Number:

0006

Projected Start Date:

03/24/2020

Project Draw Block by HUD:

Not Blocked

Activity Draw Block by HUD:

Not Blocked

Block Drawdown By Grantee:

Not Blocked

National Objective:

Urgent Need: A community development need having a particular urgency because existing conditions pose a serious and immediate

threat to the health and welfare of the community

Activity Status:

Under Way

Project Title:

Local Infrastructure Program

Projected End Date:

09/30/2025

Project Draw Block Date by HUD:

08/18/2026 by Steven Edwards

Activity Draw Block Date by HUD:

Total Budget:

Grant Number Total Budget Most Impacted and Distressed Budget

B-17-DM-48-0001 \$ 82,506.20 \$ 0.00
B-18-DP-48-0001 \$ 0.00 \$ 0.00

Total: \$ 82,506.20 \$ 0.00

Other Funds: \$ 0.00

Total: \$ 82,506.20

Benefit Report Type:

Area Benefit (Survey)

Responsible Organization	Grant Number	Activity Type	Project #	RLF	Activity #	Activity Title	PIA Name	Primary
Lee, County of	P-17-TX-48- HIM1	Construction/rec onstruction of streets	0006		INF_SMID_UN_20- 065-124- C435_LeeCounty	Street Improvements		
Austin County	P-17-TX-48- HIM1	Construction/rec onstruction of streets	0006		INF_SMID_UN_20- 065-065- C184_AustinCounty	Street		



Responsible Organization	Grant Number	Activity Type	Project #	RLF	Activity #	Activity Title	PIA Name	Primary
Jackson, County of	P-17-TX-48- HIM1	Construction/rec onstruction of streets	0006		INF_SMID_UN_20- 065-096- C267_JacksonCoun ty	Street Improvements		
Bastrop County	P-17-TX-48- HIM1	Construction/rec onstruction of streets	0006		INF_SMID_UN_20- 065-139- C527_BastropCount y_SI	Street Improvements		
Milam County	P-17-TX-48- HIM1	Construction/rec onstruction of streets	0006		INF_SMID_UN_20- 065-111- C308_MilamCounty	Street Improvements		
Huntsville	P-17-TX-48- HIM1	Construction/rec onstruction of streets	0006		INF_SMID_UN_20- 065-128- C439_Huntsville_SI	Street Improvements		
Texas General Land Office	P-17-TX-48- HIM1	Construction/rec onstruction of streets	0006		INF_SMID_UN_Gra nteeSupport[H5b]_S I	Infrastructure Grantee Support for Subrecipient SMID UN Street Improvement Activities		Y

Projected BeneficiariesTotalLowModLow/Mod%# of Persons71242.86

Projected Accomplishments

Total

of Linear feet of Public Improvement

1600

Proposed budgets for organizations carrying out Activity:

Responsible Organization

Organization Type

Proposed Budget

Walker County Unknown \$82,506.20

Location Description:

Construction shall take place in Walker County at Mike Slott Road.

Activity Description:

Walker County shall repair and reconstruct the driving surface, sub-grade, and road base by milling, applying asphalt, and striping of several streets with incidental repairs to roadside ditches and shall complete associated appurtenances. These activities will meet the urgent need national objective.

Environmental Assessment: UNDERWAY

Environmental Reviews: None

Activity Attributes: None



Environmental Reviews: None

Document HP_SUR_C279_WalkerCountyUN.pdf



Grantee Activity Number: INF SMID UN 20-065-104-

C279 WalkerCounty F&D

Activity Title: Flood and Drainage Facilities

Activity Type:

Rehabilitation/reconstruction of a public improvement

Project Number:

0006

Projected Start Date:

03/24/2020

Project Draw Block by HUD:

Not Blocked

Activity Draw Block by HUD:

Not Blocked

Block Drawdown By Grantee:

Not Blocked

National Objective:

Urgent Need: A community development need having a particular urgency because existing conditions pose a serious and immediate

threat to the health and welfare of the community

Activity Status:

Under Way

Project Title:

Local Infrastructure Program

Projected End Date:

09/30/2025

Project Draw Block Date by HUD:

08/18/2026 by Steven Edwards

Activity Draw Block Date by HUD:

Total Budget:

Grant Number Total Budget Most Impacted and Distressed Budget

B-17-DM-48-0001 \$ 12,605.08 \$ 0.00 B-18-DP-48-0001 \$ 0.00 \$ 0.00 \$ 12,605.08 Total: \$ 0.00

Other Funds: \$ 0.00

Total: \$ 12,605.08

Benefit Report Type:

Area Benefit (Census)

Responsible Organization	Grant Number	Activity Type	Project #	RLF	Activity #	Activity Title	PIA Name	Primary
Anderson, City Of	P-17-TX-48- HIM1	Rehabilitation/re construction of a public improvement			INF_SMID_UN_20- 065-116- C377_Anderson	Flood and Drainage Facilities		
Katy, City of	P-17-TX-48- HIM1	Rehabilitation/re construction of a public improvement			INF_SMID_UN_20- 065-137-C503_Katy			



Responsible Organization	Grant Number	Activity Type	Project #	RLF	Activity #	Activity Title	PIA Name	Primary
Bastrop County	P-17-TX-48- HIM1	Rehabilitation/re construction of a public improvement			INF_SMID_UN_20- 065-139- C527_BastropCount y_F&D	Flood and Drainage		
Huntsville	P-17-TX-48- HIM1	Rehabilitation/re construction of a public improvement			INF_SMID_UN_20- 065-128- C439_Huntsville_F& D	Flood and Drainage		
Texas General Land Office	P-17-TX-48- HIM1	Rehabilitation/re construction of a public improvement			INF_SMID_UN_Gra nteeSupport[H5b]_F &D	Infrastructure Grantee Support for Subrecipient SMID UN Reconstruction of a Public Improvement		Y

Projected BeneficiariesTotalLowModLow/Mod%# of Persons44180.00

Total

Projected Accomplishments

of Elevated Structures

LMI%: 54.71

Proposed budgets for organizations carrying out Activity:

Responsible Organization Organization Type Proposed Budget

Walker County Unknown \$12,605.08

Location Description:

Construction shall take place in Walker County at Bedias Flood Gauge.

Activity Description:

Walker County shall install 1 flood gauge at the FM 247 Bridge for flood awareness. These activities will meet the urgent need national objective.

Environmental Assessment: UNDERWAY

Environmental Reviews: None

Activity Attributes: None



Grantee Activity Number: INF_SMID_UN_20-065-111-C308_MilamCounty

Activity Title: Street Improvements

Activity Type:

Construction/reconstruction of streets

Project Number:

0006

Projected Start Date:

04/08/2020

Project Draw Block by HUD:

Not Blocked

Activity Draw Block by HUD:

Not Blocked

Block Drawdown By Grantee:

Not Blocked

National Objective:

Urgent Need: A community development need having a particular urgency because existing conditions pose a serious and immediate threat to the health and welfare of the community

Activity Status:

Under Way

Project Title:

Local Infrastructure Program

Projected End Date:

04/30/2026

Project Draw Block Date by HUD:

08/18/2026 by Steven Edwards

Activity Draw Block Date by HUD:

Total Budget:

Grant Number Total Budget Most Impacted and Distressed Budget

B-17-DM-48-0001 \$ 153,795.00 \$ 0.00
B-18-DP-48-0001 \$ 0.00 \$ 0.00

Total: \$ 153,795.00 \$ 0.00

Other Funds: \$ 0.00

Total: \$ 153,795.00

Benefit Report Type:

Area Benefit (Census)

Responsible Organization	Grant Number	Activity Type	Project #	RLF	Activity #	Activity Title	PIA Name	Primary
Lee, County of	P-17-TX-48- HIM1	Construction/rec onstruction of streets	0006		INF_SMID_UN_20- 065-124- C435_LeeCounty	Street Improvements		
Austin County	P-17-TX-48- HIM1	Construction/rec onstruction of streets	0006		INF_SMID_UN_20- 065-065- C184_AustinCounty	Street Improvements		
Jackson, County of	P-17-TX-48- HIM1	Construction/rec onstruction	0006		INF_SMID_UN_20- 065-096-	Street Improvements		



Responsible Organization	Grant Number	Activity Type	Project #	RLF	Activity #	Activity Title	PIA Name	Primary
Jackson, County of	P-17-TX-48- HIM1	of streets	0006		C267_JacksonCoun ty	Street Improvements		
Bastrop County	P-17-TX-48- HIM1	Construction/rec onstruction of streets	0006		INF_SMID_UN_20- 065-139- C527_BastropCount y_SI	Street Improvements		
Walker County	P-17-TX-48- HIM1	Construction/rec onstruction of streets	0006		INF_SMID_UN_20- 065-104- C279_WalkerCount y	Street Improvements		
Huntsville	P-17-TX-48- HIM1	Construction/rec onstruction of streets	0006		INF_SMID_UN_20- 065-128- C439_Huntsville_SI	Street Improvements		
Texas General Land Office	P-17-TX-48- HIM1	Construction/rec onstruction of streets	0006		INE SMID LIN Gra			Y

Projected BeneficiariesTotalLowModLow/Mod%# of Persons181528526030.03

Projected Accomplishments

Total

of Linear feet of Public Improvement

1500

LMI%: 30.03

Proposed budgets for organizations carrying out Activity:

Responsible OrganizationOrganization TypeProposed BudgetMilam CountyUnknown\$ 153,795.00

Location Description:

Construction shall take place in Milam County at Brushy Slough Bridge.

Activity Description:

Milam County shall remove damaged bridge, relocate and reconstruct a new bridge with associated road improvements, and complete associated appurtenances. These activities will meet the urgent need national objective.

Environmental Assessment: UNDERWAY

Environmental Reviews: None

Activity Attributes: None



Grantee Activity Number: INF_SMID_UN_20-065-116-C377_Anderson

Activity Title: Flood and Drainage Facilities

Activity Type:

Rehabilitation/reconstruction of a public improvement

Project Number:

0006

Projected Start Date:

06/17/2020

Project Draw Block by HUD:

Not Blocked

Activity Draw Block by HUD:

Not Blocked

Block Drawdown By Grantee:

Not Blocked

National Objective:

Urgent Need: A community development need having a particular urgency because existing conditions pose a serious and immediate threat to the health and welfare of the community

Activity Status:

Under Way

Project Title:

Local Infrastructure Program

Projected End Date:

02/28/2024

Project Draw Block Date by HUD:

08/18/2026 by Steven Edwards

Activity Draw Block Date by HUD:

Total Budget:

Grant Number Total Budget Most Impacted and Distressed Budget

B-17-DM-48-0001 \$ 167,996.39 \$ 0.00
B-18-DP-48-0001 \$ 0.00 \$ 0.00

Total: \$ 167,996.39 \$ 0.00

Other Funds: \$ 0.00

Total: \$ 167,996.39

Benefit Report Type:

Area Benefit (Survey)

Responsible Organization	Grant Number	Activity Type	Project #	RLF	Activity #	Activity Title	PIA Name	Primary
Katy, City of	P-17-TX-48- HIM1	Rehabilitation/re construction of a public improvement			INF_SMID_UN_20- 065-137-C503_Katy			
Bastrop County	P-17-TX-48- HIM1	Rehabilitation/re construction of a public improvement			INF_SMID_UN_20- 065-139- C527_BastropCount y_F&D	Flood and Drainage		



Responsible Organization	Grant Number	Activity Type	Project #	RLF	Activity #	Activity Title	PIA Name	Primary
Walker County	P-17-TX-48- HIM1	Rehabilitation/re construction of a public improvement	0006		INF_SMID_UN_20- 065-104- C279_WalkerCount y_F&D	Flood and Drainage Facilities		
Huntsville	P-17-TX-48- HIM1	Rehabilitation/re construction of a public improvement	0006		INF_SMID_UN_20- 065-128- C439_Huntsville_F& D	Flood and Drainage		
Texas General Land Office	P-17-TX-48- HIM1	Rehabilitation/re construction of a public improvement	0006		INF_SMID_UN_Gra nteeSupport[H5b]_F &D	Infrastructure Grantee Support for Subrecipient SMID UN Reconstruction of a Public Improvement		Y

Projected BeneficiariesTotalLowModLow/Mod%# of Persons302701628.48

Total

500

Projected Accomplishments

of Elevated Structures

of Linear feet of Public Improvement

Proposed budgets for organizations carrying out Activity:

Responsible Organization Organization Type Proposed Budget

Anderson, City Of Local Government \$ 167,996.39

Location Description:

Construction shall take place in the City of Anderson at West Johnson Street, Cedar Lane and Fanthrop Street. This project constitutes a city-wide benefit to the persons of City of Anderson, as well as persons surveyed outside of the city limits.

Activity Description:

The City of Anderson shall install concrete headwalls and culverts and regrade ditches and channel, with associated pavement repair, and complete associated appurtenances. These activities will meet the urgent need national objective.

Environmental Assessment: UNDERWAY

Environmental Reviews: None

Activity Attributes: None



Environmental Reviews: None

Document HP_LMISD_SUR_B947_Anderson.pdf



Grantee Activity Number: INF SMID UN 20-065-123-

C430 MatagordaCounty SF

Activity Title: Sewer Facilities

Activity Type:

Construction/reconstruction of water/sewer lines or systems

Project Number:

0006

Projected Start Date:

06/10/2020

Project Draw Block by HUD:

Not Blocked

Activity Draw Block by HUD:

Not Blocked

Block Drawdown By Grantee:

Not Blocked

National Objective:

Urgent Need: A community development need having a particular urgency because existing conditions pose a serious and immediate threat to the health and welfare of the community

Under Way

Project Title:

Activity Status:

Local Infrastructure Program

Projected End Date:

02/28/2027

Project Draw Block Date by HUD:

08/18/2026 by Steven Edwards

Activity Draw Block Date by HUD:

Total Budget:

Grant Number Total Budget Most Impacted and Distressed Budget

B-17-DM-48-0001 \$871,409.25 \$ 0.00 B-18-DP-48-0001 \$ 0.00 \$ 0.00 \$871,409.25 Total: \$ 0.00

Other Funds: \$ 0.00

Total: \$871,409.25

Benefit Report Type:

Area Benefit (Survey)

Ancillary Activities

None

Projected Beneficiaries Total Mod Low Low/Mod%

of Persons 2049 0.00

Projected Accomplishments Total

of Singlefamily Units



of Multifamily Units

of Housing Units

of Targeted Section 3 Labor Hours

of Section 3 Labor Hours

of Total Labor Hours

Activity funds eligible for DREF (Ike Only)

of Linear miles of Public Improvement

of Linear feet of Public Improvement 870

of public facilities 2

Proposed budgets for organizations carrying out Activity:

Responsible OrganizationOrganization TypeProposed BudgetMatagorda CountyUnknown\$ 871,409.25

Location Description:

Construction shall take place in Matagorda County the City of Markham at Sewer Main Avenue B, and the City of Van Vleck at Holly Street Lift Station and Ave K Lift Station.

Activity Description:

Matagorda County shall rehabilitate existing sewer main lines, manholes, and service connections and shall complete all associated appurtenances. Subrecipient shall rehabilitate existing lift station areas with access road, fencing, and electrical and mechanical upgrades and shall complete all associated appurtenances. These activities will meet the urgent need national objective.

Environmental Assessment: UNDERWAY

Environmental Reviews: None

Activity Attributes: None

Activity Supporting Documents:

Document HP_LMISD_C430_MatagordaCounty_SFUN.pdf

Document HP_SUR_C430_MatagordaCounty_SFUN.pdf



Grantee Activity Number: INF_SMID_UN_20-065-124-C435_LeeCounty

Activity Title: Street Improvements

Activity Type:

Construction/reconstruction of streets

Project Number:

0006

Projected Start Date:

06/25/2020

Project Draw Block by HUD:

Not Blocked

Activity Draw Block by HUD:

Not Blocked

Block Drawdown By Grantee:

Not Blocked

National Objective:

Urgent Need: A community development need having a particular urgency because existing conditions pose a serious and immediate threat to the health and welfare of the community

Activity Status:

Under Way

Project Title:

Local Infrastructure Program

Projected End Date:

10/31/2026

Project Draw Block Date by HUD:

08/18/2026 by Steven Edwards

Activity Draw Block Date by HUD:

08/18/2026 by Steven Edwards

Total Budget:

Grant Number Total Budget Most Impacted and Distressed Budget

B-17-DM-48-0001 \$ 286,915.11 \$ 0.00
B-18-DP-48-0001 \$ 0.00 \$ 0.00

Total: \$ 286,915.11 \$ 0.00

Other Funds: \$ 0.00

Total: \$ 286,915.11

Benefit Report Type:

Area Benefit (Census)

Responsible Organization	Grant Number	Activity Type	Project #	RLF	Activity #	Activity Title	PIA Name	Primary
Austin County	P-17-TX-48- HIM1	Construction/rec onstruction of streets	0006		INF_SMID_UN_20- 065-065- C184_AustinCounty	Street Improvements		
Jackson, County of	P-17-TX-48- HIM1	Construction/rec onstruction of streets	0006		INF_SMID_UN_20- 065-096- C267_JacksonCoun ty	Street		



Responsible Organization	Grant Number	Activity Type	Project #	RLF	Activity #	Activity Title	PIA Name	Primary
Bastrop County	P-17-TX-48- HIM1	Construction/rec onstruction of streets	0006		INF_SMID_UN_20- 065-139- C527_BastropCount y_SI	Street Improvements		
Milam County	P-17-TX-48- HIM1	Construction/rec onstruction of streets	0006		INF_SMID_UN_20- 065-111- C308_MilamCounty	Street Improvements		
Walker County	P-17-TX-48- HIM1	Construction/rec onstruction of streets	0006		INF_SMID_UN_20- 065-104- C279_WalkerCount y	Street Improvements		
Huntsville	P-17-TX-48- HIM1	Construction/rec onstruction of streets	0006		INF_SMID_UN_20- 065-128- C439_Huntsville_SI	Street Improvements		
Texas General Land Office	P-17-TX-48- HIM1	Construction/rec onstruction of streets	0006					Y

Projected BeneficiariesTotalLowModLow/Mod%# of Persons26850.00

Total

1468

Projected Accomplishments
of Linear feet of Public Improvement

LMI%: 36.94

Proposed budgets for organizations carrying out Activity:

Responsible Organization Organization Type Proposed Budget

Lee, County of Local Government \$ 286,915.11

Location Description:

Construction shall take place in Lee County at County Road 226.

Activity Description:

Lee County shall repair and reconstruct bridge approaches and raise elevation of roadway surface, perform road base excavation, apply base material and asphalt, and incidental repairs to roadside ditches and shall complete all associated appurtenances. These activities will meet the urgent need national objective.

Environmental Assessment: UNDERWAY

Environmental Reviews: None

Activity Attributes: None



Grantee Activity Number: INF SMID UN 20-065-128-

C439 Huntsville F&D

Activity Title: Flood and Drainage

Activity Type:

Rehabilitation/reconstruction of a public improvement

Project Number:

0006

Projected Start Date:

06/30/2020

Project Draw Block by HUD:

Not Blocked

Activity Draw Block by HUD:

Not Blocked

Block Drawdown By Grantee:

Not Blocked

National Objective:

Urgent Need: A community development need having a particular urgency because existing conditions pose a serious and immediate threat to the health and welfare of the community

Local Infrastructure Program

Projected End Date:

Activity Status:

Project Title:

07/31/2025

Under Way

Project Draw Block Date by HUD:

08/18/2026 by Steven Edwards

Activity Draw Block Date by HUD:

Total Budget:

Grant Number Total Budget Most Impacted and Distressed Budget

B-17-DM-48-0001 \$ 1,195,518.19 \$ 0.00 B-18-DP-48-0001 \$ 0.00 \$ 0.00 \$ 1,195,518.19 Total: \$ 0.00

Other Funds: \$ 0.00

Total: \$ 1,195,518.19

Benefit Report Type:

Area Benefit (Census)

Responsible Organization	Grant Number	Activity Type	Project #	RLF	Activity #	Activity Title	PIA Name	Primary
Anderson, City Of	P-17-TX-48- HIM1	Rehabilitation/re construction of a public improvement			INF_SMID_UN_20- 065-116- C377_Anderson	Flood and Drainage Facilities		
Katy, City of	P-17-TX-48- HIM1	Rehabilitation/re construction of a public improvement			INF_SMID_UN_20- 065-137-C503_Katy			



Responsible Organization	Grant Number	Activity Type	Project #	RLF	Activity #	Activity Title	PIA Name	Primary
Bastrop County	P-17-TX-48- HIM1	Rehabilitation/re construction of a public improvement			INF_SMID_UN_20- 065-139- C527_BastropCount y_F&D	Flood and Drainage		
Walker County	P-17-TX-48- HIM1	Rehabilitation/re construction of a public improvement			INF_SMID_UN_20- 065-104- C279_WalkerCount y_F&D	Flood and Drainage Facilities		
Texas General Land Office	P-17-TX-48- HIM1	Rehabilitation/re construction of a public improvement			INF_SMID_UN_Gra nteeSupport[H5b]_F &D	Infrastructure Grantee Support for Subrecipient SMID UN Reconstruction of a Public Improvement		Y

Projected BeneficiariesTotalLowModLow/Mod%# of Persons22751707.47

Total

Projected Accomplishments

of Targeted Section 3 Labor Hours

of Section 3 Labor Hours

of Total Labor Hours

of Elevated Structures

Activity funds eligible for DREF (Ike Only)

of cable feet of public utility

of Linear miles of Public Improvement

of Linear feet of Public Improvement 1258

LMI%: 7.47

Proposed budgets for organizations carrying out Activity:

Responsible OrganizationOrganization TypeProposed BudgetHuntsvilleUnknown\$ 1,195,518.19

Location Description:

Construction shall take place in the City of Huntsville at Channel off West Greenbriar Dr. and River Oaks Drive ¿ Within Prairie Branch Watershed.

Activity Description:

The City of Huntsville shall excavate, clear and grub existing channels, install erosion control measures, install reinforced concrete box culverts, headwalls, wingwalls and concrete aprons, install sodding at channel banks and bench areas, and shall complete all associated appurtenances. These activities meet the urgent need national objective.

Environmental Assessment: UNDERWAY

Environmental Reviews: None

Activity Attributes: None



Environmental Reviews:	None		
Activity Supporting Documents:		None	



Grantee Activity Number: INF_SMID_UN_20-065-128-C439_Huntsville_SI

Activity Title: Street Improvements

Activity Type:

Construction/reconstruction of streets

Project Number:

0006

Projected Start Date:

06/30/2020

Project Draw Block by HUD:

Not Blocked

Activity Draw Block by HUD:

Not Blocked

Block Drawdown By Grantee:

Not Blocked

National Objective:

Urgent Need: A community development need having a particular urgency because existing conditions pose a serious and immediate threat to the health and welfare of the community

Activity Status:

Under Way

Project Title:

Local Infrastructure Program

Projected End Date:

07/31/2025

Project Draw Block Date by HUD:

08/18/2026 by Steven Edwards

Activity Draw Block Date by HUD:

Total Budget:

Grant Number Total Budget Most Impacted and Distressed Budget

B-17-DM-48-0001 \$ 655,201.81 \$ 0.00
B-18-DP-48-0001 \$ 0.00 \$ 0.00

Total: \$ 655,201.81 \$ 0.00

Other Funds: \$ 0.00

Total: \$ 655,201.81

Benefit Report Type:

Area Benefit (Census)

Responsible Organization	Grant Number	Activity Type	Project #	RLF	Activity #	Activity Title	PIA Name	Primary
Lee, County of	P-17-TX-48- HIM1	Construction/rec onstruction of streets	0006		INF_SMID_UN_20- 065-124- C435_LeeCounty	Street Improvements		
Austin County	P-17-TX-48- HIM1	Construction/rec onstruction of streets	0006		INF_SMID_UN_20- 065-065- C184_AustinCounty	Street Improvements		
Jackson, County of	P-17-TX-48- HIM1	Construction/rec onstruction	0006		INF_SMID_UN_20- 065-096-	Street Improvements		



Responsible Organization	Grant Number	Activity Type	Project #	RLF	Activity #	Activity Title	PIA Name	Primary
Jackson, County of	P-17-TX-48- HIM1	of streets	0006		C267_JacksonCoun ty	Street Improvements		
Bastrop County	P-17-TX-48- HIM1	Construction/rec onstruction of streets	0006		INF_SMID_UN_20- 065-139- C527_BastropCount y_SI	Street Improvements		
Milam County	P-17-TX-48- HIM1	Construction/rec onstruction of streets	0006		INF_SMID_UN_20- 065-111- C308_MilamCounty	Street Improvements		
Walker County	P-17-TX-48- HIM1	Construction/rec onstruction of streets	0006		INF_SMID_UN_20- 065-104- C279_WalkerCount y	Street Improvements		
Texas General Land Office	P-17-TX-48- HIM1	Construction/rec onstruction of streets	0006		INF_SMID_UN_Gra nteeSupport[H5b]_S I			Y

Projected BeneficiariesTotalLowModLow/Mod%# of Persons22751707.47

Total

639

Projected Accomplishments

of Targeted Section 3 Labor Hours

of Section 3 Labor Hours

of Total Labor Hours

Activity funds eligible for DREF (Ike Only)

of Linear miles of Public Improvement

of Linear feet of Public Improvement

LMI%: 7.47

Proposed budgets for organizations carrying out Activity:

Responsible Organization Organization Type Proposed Budget

Huntsville Unknown \$655,201.81

Location Description:

Construction shall take place in the City of Huntsville at West Green Briar Drive, River Oaks Drive at Greenbriar Drive and River Oaks Drive at East Lake Drive.

Activity Description:

The City of Huntsville shall remove existing pavement and associated storm structures, install new storm sewer inlets, install new roadway with associated water and sewer line adjustments and complete all associated appurtenances. These activities will meet the urgent need national objective.



Environmental Assessment	: UNDERWAY		
Environmental Reviews:	None		
Activity Attributes:	None		
Activity Supporting Documents	:	None	



Grantee Activity Number: INF_SMID_UN_20-065-132-C443_Sealy

Activity Title: Water Facilities

Activity Type:

Construction/reconstruction of water/sewer lines or systems

Project Number:

0006

Projected Start Date:

07/06/2020

Project Draw Block by HUD:

Not Blocked

Activity Draw Block by HUD:

Not Blocked

Block Drawdown By Grantee:

Not Blocked

National Objective:

Urgent Need: A community development need having a particular urgency because existing conditions pose a serious and immediate

threat to the health and welfare of the community

Activity Status:

Completed

Project Title:

Local Infrastructure Program

Projected End Date:

02/28/2024

Project Draw Block Date by HUD:

08/18/2026 by Steven Edwards

Activity Draw Block Date by HUD:

Total Budget:

Grant Number Total Budget Most Impacted and Distressed Budget

B-17-DM-48-0001 \$ 183,709.25 \$ 0.00
B-18-DP-48-0001 \$ 0.00 \$ 0.00

Total: \$ 183,709.25 \$ 0.00

Other Funds: \$ 0.00

Total: \$ 183,709.25

Benefit Report Type:

Area Benefit (Census)

Ancillary Activities

None

 Projected Beneficiaries
 Total
 Low
 Mod
 Low/Mod%

 # of Persons
 2235
 960
 175
 50.78

Projected Accomplishments Total

of public facilities



LMI%:	50.78
-------	-------

Proposed budgets for organizations carrying out Activity:

Sealy Local Government \$ 183,709.25

Location Description:

Construction shall take place in the City of Sealy at Silliman Water Pump Station - Well Site #7 on Silliman Street.

Activity Description:

The City of Sealy shall install new generator and shall complete all associated appurtenances. These activities will meet the urgent need national objective.

Environmental Assessment: COMPLETED

Environmental Reviews: None

Activity Attributes: None



Grantee Activity Number: INF_SMID_UN_20-065-137-C503_Katy

Activity Title: Flood and Drainage

Activity Type:

Rehabilitation/reconstruction of a public improvement

Project Number:

0006

Projected Start Date:

07/27/2020

Project Draw Block by HUD:

Not Blocked

Activity Draw Block by HUD:

Not Blocked

Block Drawdown By Grantee:

Not Blocked

National Objective:

Urgent Need: A community development need having a particular urgency because existing conditions pose a serious and immediate threat to the health and welfare of the community

Activity Status:

Under Way

Project Title:

Local Infrastructure Program

Projected End Date:

08/31/2026

Project Draw Block Date by HUD:

08/18/2026 by Steven Edwards

Activity Draw Block Date by HUD:

08/18/2026 by Steven Edwards

Total Budget:

Grant Number Total Budget Most Impacted and Distressed Budget

B-17-DM-48-0001 \$ 5,049,478.70 \$ 0.00
B-18-DP-48-0001 \$ 0.00 \$ 0.00

Total: \$ 5,049,478.70 \$ 0.00

Other Funds: \$ 0.00

Total: \$ 5,049,478.70

Benefit Report Type:

Area Benefit (Census)

Responsible Organization	Grant Number	Activity Type	Project #	RLF	Activity #	Activity Title	PIA Name	Primary
Anderson, City Of	P-17-TX-48- HIM1	Rehabilitation/re construction of a public improvement			INF_SMID_UN_20- 065-116- C377_Anderson	Flood and Drainage Facilities		
Bastrop County	P-17-TX-48- HIM1	Rehabilitation/re construction of a public improvement			INF_SMID_UN_20- 065-139- C527_BastropCount y_F&D	Flood and		



Responsible Organization	Grant Number	Activity Type	Project #	RLF	Activity #	Activity Title	PIA Name	Primary
Walker County	P-17-TX-48- HIM1	Rehabilitation/re construction of a public improvement			INF_SMID_UN_20- 065-104- C279_WalkerCount y_F&D	Flood and Drainage Facilities		
Huntsville	P-17-TX-48- HIM1	Rehabilitation/re construction of a public improvement	0006		INF_SMID_UN_20- 065-128- C439_Huntsville_F& D	Flood and		
Texas General Land Office	P-17-TX-48- HIM1	Rehabilitation/re construction of a public improvement	0006					Y

 Projected Beneficiaries
 Total
 Low
 Mod
 Low/Mod%

 # of Persons
 12810
 1305
 1545
 22.25

Projected Accomplishments

Total

of Elevated Structures

of Linear feet of Public Improvement

2700

LMI%: 22.25

Proposed budgets for organizations carrying out Activity:

Responsible OrganizationOrganization TypeProposed BudgetKaty, City ofLocal Government\$ 5,049,478.70

Location Description:

Construction shall take place in the City of Katy at the Pitts Road Detention Pond and 10th Street.

Activity Description:

The City of Katy shall replace storm sewer culverts, regrade roadside ditches, install outfall ditches with associated pavement repair, create a detention pond, replace and elevate an existing bridge, and shall complete all associated appurtenances. These activities meet the urgent need national objective.

Environmental Assessment: UNDERWAY

Environmental Reviews: None

Activity Attributes: None



Grantee Activity Number: INF SMID UN 20-065-139-

C527 BastropCounty F&D

Activity Title: Flood and Drainage

Activity Type:

Rehabilitation/reconstruction of a public improvement

Project Number:

0006

Projected Start Date:

06/29/2020

Project Draw Block by HUD:

Not Blocked

Activity Draw Block by HUD:

Not Blocked

Block Drawdown By Grantee:

Not Blocked

National Objective:

Urgent Need: A community development need having a particular urgency because existing conditions pose a serious and immediate

threat to the health and welfare of the community

Activity Status:

Under Way

Project Title:

Local Infrastructure Program

Projected End Date:

09/30/2024

Project Draw Block Date by HUD:

08/18/2026 by Steven Edwards

Activity Draw Block Date by HUD:

Total Budget:

Grant Number Total Budget Most Impacted and Distressed Budget

B-17-DM-48-0001 \$ 1,094,210.81 \$ 0.00 B-18-DP-48-0001 \$ 0.00 \$ 0.00 \$ 1,094,210.81 Total: \$ 0.00

Other Funds: \$ 0.00

Total: \$ 1,094,210.81

Benefit Report Type:

Area Benefit (Census)

Responsible Organization	Grant Number	Activity Type	Project #	RLF	Activity #	Activity Title	PIA Name	Primary
Anderson, City Of	P-17-TX-48- HIM1	Rehabilitation/re construction of a public improvement			INF_SMID_UN_20- 065-116- C377_Anderson	Flood and Drainage Facilities		
Katy, City of	P-17-TX-48- HIM1	Rehabilitation/re construction of a public improvement			INF_SMID_UN_20- 065-137-C503_Katy			



Responsible Organization	Grant Number	Activity Type	Project #	RLF	Activity #	Activity Title	PIA Name	Primary
Walker County	P-17-TX-48- HIM1	Rehabilitation/re construction of a public improvement			INF_SMID_UN_20- 065-104- C279_WalkerCount y_F&D	Flood and Drainage Facilities		
Huntsville	P-17-TX-48- HIM1	Rehabilitation/re construction of a public improvement			INF_SMID_UN_20- 065-128- C439_Huntsville_F& D	Flood and Drainage		
Texas General Land Office	P-17-TX-48- HIM1	Rehabilitation/re construction of a public improvement			INF_SMID_UN_Gra nteeSupport[H5b]_F &D	Infrastructure Grantee Support for Subrecipient SMID UN Reconstruction of a Public Improvement		Y

Projected Beneficiaries Total Mod Low/Mod% Low 23091

Projected Accomplishments Total

of Elevated Structures

of Persons

5542 # of Linear feet of Public Improvement

LMI%: 46.67

Proposed budgets for organizations carrying out Activity:

Responsible Organization Organization Type Proposed Budget

Bastrop County Local Government \$1,094,210.81

Location Description:

Construction shall take place in Bastrop County at Indian Lake Spillway, Shiloh Road, O'Grady Road, Smithville 2nd Street Drainage, Bateman Road (FEMA PW 4294), Orts Lane (FEMA PW 4317), Gotier Trace Road (FEMA PW 4546), Alum Creek Road (FEMA PW 4574), Lakeside Drive FEMA (PW 5190), Country Club Drive (FEMA PW 5268), Ponderosa Road (FEMA PW 5821), Pondarosa Road (FEMA PW 5821), Lakewood Drive (FEMA PW 5821), Vyvjala Road (FEMA PW 4425), Long Trail (FEMA PW 4546), Karisch Road (FEMA PW 4574), Hidden Bluff Road (FEMA PW 5821), Powell Road (FEMA PW 5821), Keller Road (FEMA PW 5821), Powell Road (FEMA PW 5821), Pine Canyon Drive (FEMA PW 4483), Pine Valley Loop (FEMA PW 5146), Pine Valley Loop (FEMA PW 5789), John's Road (FEMA PW 5789), Wrangler Ln (FEMA PW 5190), La Reata Trail (FEMA PW 5475), Round Up Ridge (FEMA PW 5475), Pony Express Drive (FEMA PW 5475), Young School House Road (FEMA PW 5789), Farris Lane (FEMA PW 5789), Copeland Hill Drive (FEMA PW 5789), Pine Canyon Drive (FEMA PW 5789), S. Shore Road (FEMA PW 5190) and Lisa Lane (FEMA PW 5821).

Activity Description:

Bastrop County shall install new storm sewer pipe; replace storm sewer culverts; regrade roadside ditches; install outfall ditches and inlet boxes; install a bridge structure; provide fill and embankment work, topsoil, and associated pavement repair; and complete associated appurtenances. These activities will meet the urgent need national objective.

Environmental Assessment: UNDERWAY

Environmental Reviews: None

Activity Attributes: None



0.00

Environmental Reviews:	None		
Activity Supporting Documents:		None	



Grantee Activity Number: INF SMID UN 20-065-139-

C527 BastropCounty SI

Activity Title: Street Improvements

Activity Type:

Construction/reconstruction of streets

Project Number:

0006

Projected Start Date:

06/29/2020

Project Draw Block by HUD:

Not Blocked

Activity Draw Block by HUD:

Not Blocked

Block Drawdown By Grantee:

Not Blocked

National Objective:

Urgent Need: A community development need having a particular urgency because existing conditions pose a serious and immediate

threat to the health and welfare of the community

Activity Status:

Under Way

Project Title:

Local Infrastructure Program

Projected End Date:

09/30/2024

Project Draw Block Date by HUD:

08/18/2026 by Steven Edwards

Activity Draw Block Date by HUD:

Total Budget:

Grant Number Total Budget Most Impacted and Distressed Budget

B-17-DM-48-0001 \$ 110,084.90 \$ 0.00 B-18-DP-48-0001 \$ 0.00 \$ 0.00 \$ 110,084.90 Total: \$ 0.00

Other Funds: \$ 0.00

Total: \$ 110,084.90

Benefit Report Type:

Area Benefit (Census)

Responsible Organization	Grant Number	Activity Type	Project #	RLF	Activity #	Activity Title	PIA Name	Primary
Lee, County of	P-17-TX-48- HIM1	Construction/rec onstruction of streets	0006		INF_SMID_UN_20- 065-124- C435_LeeCounty	Street Improvements		
Austin County	P-17-TX-48- HIM1	Construction/rec onstruction of streets	0006		INF_SMID_UN_20- 065-065- C184_AustinCounty	Street		



Responsible Organization	Grant Number	Activity Type	Project #	RLF	Activity #	Activity Title	PIA Name	Primary
Jackson, County of	P-17-TX-48- HIM1	Construction/rec onstruction of streets	0006		INF_SMID_UN_20- 065-096- C267_JacksonCoun ty	Street		
Milam County	P-17-TX-48- HIM1	Construction/rec onstruction of streets	0006		INF_SMID_UN_20- 065-111- C308_MilamCounty	Street Improvements		
Walker County	P-17-TX-48- HIM1	Construction/rec onstruction of streets	0006		INF_SMID_UN_20- 065-104- C279_WalkerCount y	Street Improvements		
Huntsville	P-17-TX-48- HIM1	Construction/rec onstruction of streets	0006		INF_SMID_UN_20- 065-128- C439_Huntsville_SI	Street		
Texas General Land Office	P-17-TX-48- HIM1	Construction/rec onstruction of streets	0006		INF_SMID_UN_Gra nteeSupport[H5b]_S I	Infrastructure Grantee Support for Subrecipient SMID UN Street Improvement Activities		Y

 Projected Beneficiaries
 Total
 Low
 Mod
 Low/Mod%

 # of Persons
 13715
 3405
 2295
 41.56

Projected Accomplishments

Total

of Linear feet of Public Improvement

53620

LMI%: 41.56

Proposed budgets for organizations carrying out Activity:

Responsible Organization

Organization Type

Proposed Budget

Bastrop County Local Government \$110,084.90

Location Description:

Construction shall take place in Bastrop County at Big Bow (FEMA PW 4029), McReynolds Rd. (FEMA PW 4043), Cedar Street (FEMA PW 4131), John Craft Rd. (FEMA PW 4294), Mueth Cemetery Road (FEMA PW 4294), Klaus Lane (FEMA PW 4294), Walter Hoffman Road (FEMA PW 4294), Mt. Olive Road (FEMA PW 4294), Blue Flame Rd. (FEMA PW 4294), Mt. Pleasant Rd. (FEMA PW 4294), Porter Road (FEMA PW 4317), Quarter Horse Loop (FEMA PW 4317), KC Drive (FEMA PW 4317), Cassel Way (FEMA PW 4317), High Timbers Rd. (FEMA PW 4317), Nugget Lane (FEMA PW 4317), S. Bob White Dr. (FEMA PW 4317), Cattlemens Drive (FEMA PW 4317), Cardinal Drive (FEMA PW 4317), Martin Lane (FEMA PW 4317), Cardinal Loop (FEMA PW 4317), N. Mockingbird Lane (FEMA PW 4317), Charolais Dr. (FEMA PW 4317), Barton Oaks Dr. (FEMA PW 4425), Winfield Thicket Rd. (FEMA PW 4425), Green Acres Loop (FEMA PW 4425), Young Road (FEMA PW 4425), Loop Road (FEMA PW 4425), Jim Bowie Dr. (FEMA PW 4425), Crafts Prairie Rd. (FEMA PW 4425), Easley Rd. (FEMA PW 4425), O'Grady Rd. (FEMA PW 4425), Ott Rd. (FEMA PW 4425), Marina Rd. (FEMA PW 4425), Farris Lane (FEMA PW 4425). Gotier Trace Road (FEMA PW 4546), Beck Road (FEMA PW 4546), Circle Road (FEMA PW 4546), Cricket Hallow Lane (FEMA PW 4546), Antioch Road (FEMA PW 4546), O'Grady Road (FEMA PW 4546), Center Union Road (FEMA PW 4574), Gotier Trace (FEMA PW 4574), Paffen Rd. (FEMA PW 4574), Pathfinders Way (FEMA PW 4574), Saegert Road (FEMA PW 4574), St. Delight Road (FEMA PW 4574), Willis Lane (FEMA PW 4574), Young Road (FEMA PW 4574), Lakewood Dr. (FEMA PW 4831), Woodland Court (FEMA PW 4831), Gotier Trace (FEMA PW 4831), Long Trail (FEMA PW 4831), O'Grady Road (FEMA PW 4831), Tejas Street (FEMA PW 4831), Center Union Road 2 (FEMA PW 4831), Karisch Road (FEMA PW 4831), Krchnak Road (FEMA PW 4831), Melissa Street (FEMA PW 4897), Pine Valley Loop (FEMA PW 5789), Young School House Road (FEMA PW 5789), Patterson Road (FEMA PW 5789), Pine Canyon Drive (FEMA PW 5789), Young School House Road (FEMA PW 5789), Pine Valley Loop (FEMA PW 5789), Patterson Road (FEMA PW 5789), Joe Cole Lane (FEMA PW 5789), Hidden Shores Road (FEMA PW 5789), John's Road (FEMA PW 5789), Easley Rd. (FEMA PW 5789), St. Mary Rd. (FEMA PW 5789), St. Mary Rd. (FEMA PW 5789), Community Center



Road (FEMA PW 5789), Gotier Trace Road (FEMA PW 5821), Harmon Road (FEMA PW 5821), Ponderosa Road (FEMA PW 5821), Lakeside Road (FEMA PW 5821) and Pony Express Drive (FEMA PW 6512).

Activity Description:

Bastrop County shall conduct roadway improvements by reconstructing the driving surface, subgrade, road base milling, applying asphalt, and striping of several streets and complete associated appurtenances, and repair of a bridge. These activities will meet the urgent need national objective.

Environmental Assessment	: UNDERWAY		
Environmental Reviews:	None		
Activity Attributes:	None		
Activity Supporting Documents:		None	



Grantee Activity Number: INF_SMID_UN_GranteeSupport[H5b]_F&D

Activity Title: Infrastructure Grantee Support for

Subrecipient SMID UN Reconstruction of a

Public Improvement

Activity Type:

Rehabilitation/reconstruction of a public improvement

Project Number:

0006

Projected Start Date:

08/25/2018

Project Draw Block by HUD:

Not Blocked

Activity Draw Block by HUD:

Not Blocked

Block Drawdown By Grantee:

Not Blocked

National Objective:

Urgent Need: A community development need having a particular urgency because existing conditions pose a serious and immediate

threat to the health and welfare of the community

Activity Status:

Under Way

Project Title:

Local Infrastructure Program

Projected End Date:

08/25/2026

Project Draw Block Date by HUD:

08/18/2026 by Steven Edwards

Activity Draw Block Date by HUD:

Total Budget:

Grant Number Total Budget Most Impacted and Distressed Budget

\$ 0.00

B-17-DM-48-0001 \$ 789,886.61 \$ 0.00 B-18-DP-48-0001 \$ 0.00 \$ 0.00

\$ 789,886.61

Other Funds: \$ 0.00

Total: \$ 789,886.61

Benefit Report Type:

NA

Total:

Responsible Organization	Grant Number	Activity Type	Project #	RLF	Activity #	Activity Title	PIA Name	Primary
Anderson, City Of	P-17-TX-48- HIM1	Rehabilitation/re construction of a public improvement			INF_SMID_UN_20- 065-116- C377_Anderson	Flood and Drainage Facilities		
Katy, City of	P-17-TX-48- HIM1	Rehabilitation/re construction	0006		INF_SMID_UN_20- 065-137-	Flood and Drainage		



Responsible Organization	Grant Number	Activity Type	Project #	RLF	Activity #	Activity Title	PIA Name	Primary
Katy, City of	P-17-TX-48- HIM1	of a public improvement	0006		C503_Katy	Flood and Drainage		
Bastrop County	P-17-TX-48- HIM1	Rehabilitation/re construction of a public improvement			INF_SMID_UN_20- 065-139- C527_BastropCount y_F&D	Flood and Drainage		
Walker County	P-17-TX-48- HIM1	Rehabilitation/re construction of a public improvement			INF_SMID_UN_20- 065-104- C279_WalkerCount y_F&D	Flood and Drainage Facilities		
Huntsville	P-17-TX-48- HIM1	Rehabilitation/re construction of a public improvement			INF_SMID_UN_20- 065-128- C439_Huntsville_F& D	Flood and Drainage		

Proposed budgets for organizations carrying out Activity:

Responsible OrganizationOrganization TypeProposed BudgetTexas General Land OfficeState Agency\$ 789,886.61

Location Description:

Activity Description:

Infrastructure Grantee Support for Subrecipient SMID Urgent Need Income Reconstruction of a public improvement - see "Associated Activities" for full list of activities, beneficiaries, and accomplishments.

Environmental Assessment: EXEMPT

Environmental Reviews: None

Activity Attributes: None



Grantee Activity Number: INF SMID UN GranteeSupport[H5b] PF

Activity Title: Infrastructure Grantee Support for

Subrecipient SMID UN Public Facilities

Activities

Activity Type:

Rehabilitation/reconstruction of public facilities

Project Number:

0006

Projected Start Date:

08/25/2018

Project Draw Block by HUD:

Not Blocked

Activity Draw Block by HUD:

Not Blocked

Block Drawdown By Grantee:

Not Blocked

National Objective:

Urgent Need: A community development need having a particular urgency because existing conditions pose a serious and immediate

threat to the health and welfare of the community

Activity Status:

Under Way

Project Title:

Local Infrastructure Program

Projected End Date:

08/25/2026

Project Draw Block Date by HUD:

08/18/2026 by Steven Edwards

Activity Draw Block Date by HUD:

Total Budget:

Grant Number Total Budget Most Impacted and Distressed Budget

B-17-DM-48-0001 \$ 61,265.44 \$ 0.00 B-18-DP-48-0001 \$ 0.00 \$ 0.00

<u>Total:</u> <u>\$ 61,265.44</u> <u>\$ 0.00</u>

Other Funds: \$ 0.00

Total: \$ 61,265.44

Benefit Report Type:

NA

Responsible Organization	Grant Number	Activity Type	Project #	RLF	Activity #	Activity Title	PIA Name	Primary
Goliad, County of	P-17-TX-48- HIM1	Rehabilitation/re construction of public facilities	0006		INF_SMID_UN_20- 065-099- C271_GoliadCounty _PF	Public Facilities		



Proposed budgets for organizations carrying out Activity:

Activity Supporting Documents:

Responsible Organization
Texas General Land Office
State Agency
\$ 61,265.44

Location Description:

Activity Description:
Infrastructure Grantee Support for Subrecipient SMID UN Public Facilities - see "Associated Activities" for full list of activities, beneficiaries, and accomplishments.

Environmental Assessment: EXEMPT

Environmental Reviews: None

Activity Attributes: None



Grantee Activity Number: INF SMID UN GranteeSupport[H5b] SI

Activity Title: Infrastructure Grantee Support for

Subrecipient SMID UN Street Improvement

Activities

Activity Type:

Construction/reconstruction of streets

Project Number:

0006

Projected Start Date:

08/25/2018

Project Draw Block by HUD:

Not Blocked

Activity Draw Block by HUD:

Not Blocked

Block Drawdown By Grantee:

Not Blocked

National Objective:

Urgent Need: A community development need having a particular urgency because existing conditions pose a serious and immediate

threat to the health and welfare of the community

Activity Status:

Under Way

Project Title:

Local Infrastructure Program

Projected End Date:

08/25/2026

Project Draw Block Date by HUD:

08/18/2026 by Steven Edwards

Activity Draw Block Date by HUD:

Total Budget:

Grant Number Total Budget Most Impacted and Distressed Budget

B-17-DM-48-0001 \$ 547,012.89 \$ 0.00 B-18-DP-48-0001 \$ 0.00 \$ 0.00 Total: \$ 547,012.89 \$ 0.00

Other Funds: \$ 0.00

Total: \$ 547,012.89

Benefit Report Type:

NA

Ancillary Activities

Responsible Organization	Grant Number	Activity Type	Project #	RLF	Activity #	Activity Title	PIA Name	Primary
Lee, County of	P-17-TX-48- HIM1	Construction/rec onstruction of streets	0006		INF_SMID_UN_20- 065-124- C435_LeeCounty	Street Improvements		
Austin County	P-17-TX-48- HIM1	Construction/rec onstruction of streets	0006		INF_SMID_UN_20- 065-065- C184_AustinCoun	Street Improvements		



Responsible Organization	Grant Number	Activity Type	Project #	RLF	Activity #	Activity Title	PIA Name	Primary
Austin County	P-17-TX-48- HIM1	Construction/rec onstruction of streets	0006		ty	Street Improvements		
Jackson, County of	P-17-TX-48- HIM1	Construction/rec onstruction of streets	0006		INF_SMID_UN_20- 065-096- C267_JacksonCoun ty	Street Improvements		
Bastrop County	P-17-TX-48- HIM1	Construction/rec onstruction of streets	0006		INF_SMID_UN_20- 065-139- C527_BastropCount y_SI	Street Improvements		
Milam County	P-17-TX-48- HIM1	Construction/rec onstruction of streets	0006		INF_SMID_UN_20- 065-111- C308_MilamCounty	Street Improvements		
Walker County	P-17-TX-48- HIM1	Construction/rec onstruction of streets	0006		INF_SMID_UN_20- 065-104- C279_WalkerCount y	Street Improvements		
Huntsville	P-17-TX-48- HIM1	Construction/rec onstruction of streets	0006		INF_SMID_UN_20- 065-128- C439_Huntsville_SI	Street Improvements		

Proposed budgets for organizations carrying out Activity:

Responsible OrganizationOrganization TypeProposed BudgetTexas General Land OfficeState Agency\$ 547,012.89

Location Description:

Activity Description:

Infrastructure Grantee Support for Subrecipient SMID Urgent Need Street Improvement activities - see "Associated Activities" for full list of activities, beneficiaries, and accomplishments.

Environmental Assessment: EXEMPT

Environmental Reviews: None

Activity Attributes: None



Grantee Activity Number: INF SMID UN GranteeSupport[H5b] WSF

Activity Title: Infrastructure Grantee Support for

Subrecipient SMID UN Water or Sewer lines

or systems Activities

Activity Type:

Construction/reconstruction of water/sewer lines or systems

Project Number:

0006

Projected Start Date:

08/25/2018

Project Draw Block by HUD:

Not Blocked

Activity Draw Block by HUD:

Not Blocked

Block Drawdown By Grantee:

Not Blocked

National Objective:

Urgent Need: A community development need having a particular urgency because existing conditions pose a serious and immediate

threat to the health and welfare of the community

Activity Status:

Under Way

Project Title:

Local Infrastructure Program

Projected End Date:

08/25/2026

Project Draw Block Date by HUD:

08/18/2026 by Steven Edwards

Activity Draw Block Date by HUD:

Total Budget:

Grant Number Total Budget Most Impacted and Distressed Budget

B-17-DM-48-0001 \$ 242,873.72 \$ 0.00 B-18-DP-48-0001 \$ 0.00 \$ 0.00

\$ 0.00 Total: \$ 242,873.72

Other Funds: \$ 0.00

Total: \$ 242,873.72

Benefit Report Type:

NA

Ancillary Activities



Proposed budgets for organizations carrying out Activity:

Texas General Land Office State Agency \$ 242,873.72

Location Description:

Activity Description:

Infrastructure Grantee Support for Subrecipient SMID UN Water or Sewer lines or systems Activities - see "Associated Activities" for full list of activities, beneficiaries and accomplishments.

Environmental Assessment: EXEMPT

Environmental Reviews: None

Activity Attributes: None

Activity Supporting Documents: None

Project # / 0007 / Local Buyout/Acquisition Program



Grantee Activity Number: LBAP_HMID_LMA_20-066-001-

B956 MontgomeryCounty

Activity Title: Buyout Program

Activity Type:

Acquisition - buyout of residential properties

Project Number:

0007

Projected Start Date:

11/24/2019

Project Draw Block by HUD:

Not Blocked

Activity Draw Block by HUD:

Not Blocked

Block Drawdown By Grantee:

Not Blocked

National Objective:

Low/Mod: Benefit to low- and moderate-income persons/families

Activity Status:

Under Way

Project Title:

Local Buyout/Acquisition Program

Projected End Date:

12/31/2026

Project Draw Block Date by HUD:

08/18/2026 by Steven Edwards

Activity Draw Block Date by HUD:

Total Budget:

Grant Number Total Budget Most Impacted and Distressed Budget

B-17-DM-48-0001 \$ 1,572,503.58 \$ 1,572,503.58

B-18-DP-48-0001 \$ 0.00 \$ 0.00

<u>Total:</u> **\$ 1,572,503.58 \$ 1,572,503.58**

Other Funds: \$ 0.00

Total: \$ 1,572,503.58

Benefit Report Type:

Area Benefit (Survey)

Ancillary Activities

None

Projected BeneficiariesTotalLowModLow/Mod%# of Persons122041035062.30

Projected Accomplishments

of Singlefamily Units

7

of Multifamily Units



of Housing Units 7

Activity funds eligible for DREF (Ike Only)

Total acquisition compensation to owners

of Parcels acquired voluntarily

of Parcels acquired by admin settlement

of Parcels acquired by condemnation

of Properties

Proposed budgets for organizations carrying out Activity:

Montgomery County Local Government \$ 1,572,503.58

Location Description:

Activities shall take place in Montgomery County, and provide a city-wide benefit to the City of Patton Village. Zip Codes 77301 - 77306, 77316, 77318, 77328, 77333, 77339, 77535 - 77538, 77362, 77365, 77372, 77378, 77380 - 77382, 77384 - 77386, 77387 and 77447.

Activity Description:

Montgomery County will provide a buyout program for residential dwellings affected by Hurricane Harvey. Assistance will be provided to homeowners who are located in a floodplain or reside in a repetitive flood area and who agree to relocate to outside the floodplain or a location of reduced flood risk. Once these households have completed the acquisition process, all properties will be returned to greenspace and maintained in perpetuity by the County, benefitting the persons of the City of Patton Village. These activities will meet low to moderate income area benefit national objective.

Environmental Assessment: UNDERWAY

Environmental Reviews: None

Activity Attributes: None

Activity Supporting Documents:

Document PattonVillageLMISD.pdf



Grantee Activity Number: LBAP_HMID_LMA_20-066-022-C166_RoseCity

Activity Title: Acquisition - general

Activity Type:

Acquisition - general

Project Number:

0007

Projected Start Date:

02/10/2020

Project Draw Block by HUD:

Not Blocked

Activity Draw Block by HUD:

Not Blocked

Block Drawdown By Grantee:

Not Blocked

National Objective:

Urgent Need: A community development need having a particular urgency because existing conditions pose a serious and immediate

threat to the health and welfare of the community

Activity Status:

Completed

Project Title:

Local Buyout/Acquisition Program

Projected End Date:

04/30/2024

Project Draw Block Date by HUD:

08/18/2026 by Steven Edwards

Activity Draw Block Date by HUD:

Total Budget:

Grant Number Total Budget Most Impacted and Distressed Budget

B-17-DM-48-0001 \$ 36,895.00 \$ 36,895.00

B-18-DP-48-0001 \$ 0.00 \$ 0.00

Total: \$ 36,895.00 \$ 36,895.00

Other Funds: \$ 0.00

Total: \$ 36,895.00

Benefit Report Type:

Direct (Households)

Ancillary Activities

None

Projected Beneficiaries

Total

Low Mod

Low/Mod%

Owner Households

of Households 0.0

of Permanent Jobs Created 0.0

Projected Accomplishments Total



of Singlefamily Units
of Housing Units
Total acquisition comp
of Parcels acquired v

pensation to owners

of Parcels acquired voluntarily

of Parcels acquired by admin settlement

of Parcels acquired by condemnation

of buildings (non-residential)

of Properties

Proposed budgets for organizations carrying out Activity:

Responsible Organization Organization Type Proposed Budget Rose City Unknown \$ 36,895.00

Location Description:

Activities shall take place in the City of Rose City. Zip Code 77662.

Activity Description:

The City of Rose City will provide an acquisition program for residential dwellings affected by Hurricane Harvey. Due to a multitude of factors, this program was not completed. All expenses are related to activity delivery costs for reaching the Housing Guidelines Approval milestone and environmental costs.

Environmental Assessment: COMPLETED

Environmental Reviews: None

Activity Attributes: None



Grantee Activity Number: LBAP_HMID_LMA_20-066-023-C168_Vidor

Activity Title: Buyout Program

Activity Type:

Acquisition - buyout of residential properties

Project Number:

0007

Projected Start Date:

01/20/2020

Project Draw Block by HUD:

Not Blocked

Activity Draw Block by HUD:

Not Blocked

Block Drawdown By Grantee:

Not Blocked

National Objective:

Low/Mod: Benefit to low- and moderate-income persons/families

Activity Status:

Under Way

Project Title:

Local Buyout/Acquisition Program

Projected End Date:

08/31/2026

Project Draw Block Date by HUD:

08/18/2026 by Steven Edwards

Activity Draw Block Date by HUD:

08/18/2026 by Steven Edwards

Total Budget:

Grant Number Total Budget Most Impacted and Distressed Budget

B-17-DM-48-0001 \$ 164,700.00 \$ 164,700.00

B-18-DP-48-0001 \$ 0.00 \$ 0.00

<u>Total:</u> **\$ 164,700.00 \$ 164,700.00**

Other Funds: \$ 0.00

Total: \$ 164,700.00

Benefit Report Type:

Area Benefit (Census)

Ancillary Activities

None

Projected Beneficiaries Total Low Mod Low/Mod%

of Persons 865 495 95 68.21

Projected Accomplishments Total

of Singlefamily Units 1

of Multifamily Units

of Housing Units



Proposed budgets for organizations carrying out Activity:

Vidor Unknown \$164,700.00

Location Description:

Activities shall take place in the City of Vidor. Zip Code 77662.

Activity Description:

The City of Vidor will provide a buyout program for residential dwellings affected by Hurricane Harvey. Assistance will be provided to homeowners who are located in a floodplain or reside in a repetitive flood area and who agree to relocate to outside the floodplain or a location of reduced flood risk. These activities will meet low to moderate income national objective.

Environmental Assessment: UNDERWAY

Environmental Reviews: None

Activity Attributes: None



Grantee Activity Number: LBAP_HMID_LMA_20-066-025-

C202 BridgeCity

Activity Title: Buyout Program - Acquisition

Activity Type:

Acquisition - buyout of residential properties

Project Number:

0007

Projected Start Date:

01/27/2020

Project Draw Block by HUD:

Not Blocked

Activity Draw Block by HUD:

Not Blocked

Block Drawdown By Grantee:

Not Blocked

National Objective:

Low/Mod: Benefit to low- and moderate-income persons/families

Activity Status:

Under Way

Project Title:

Local Buyout/Acquisition Program

Projected End Date:

06/30/2025

Project Draw Block Date by HUD:

08/18/2026 by Steven Edwards

Activity Draw Block Date by HUD:

Total Budget:

Grant Number Total Budget Most Impacted and Distressed Budget

B-17-DM-48-0001 \$ 359,865.99 \$ 359,865.99

B-18-DP-48-0001 \$ 0.00 \$ 0.00

<u>Total:</u> **\$ 359,865.99 \$ 359,865.99**

Other Funds: \$ 0.00

Total: \$ 359,865.99

Benefit Report Type:

Area Benefit (Census)

Ancillary Activities

None

Projected BeneficiariesTotalLowModLow/Mod%# of Persons194082529557.73

Projected Accomplishments

of Singlefamily Units

1

of Housing Units



Activity funds eligible for DREF (Ike Only)

Total acquisition compensation to owners

of Parcels acquired voluntarily

of Parcels acquired by admin settlement

of Parcels acquired by condemnation

of Properties

LMI%: 57.73

Proposed budgets for organizations carrying out Activity:

Responsible Organization Organization Type Proposed Budget

Bridge City Local Government \$359,865.99

Location Description:

Activities shall take place in the City of Bridge City. Zip Code 77611.

Activity Description:

The City of Bridge City will provide an acquisition and buyout program for residential dwellings affected by Hurricane Harvey. Assistance will be provided to homeowners who are located in a floodplain or reside in a repetitive flood area and who agree to relocate to outside the floodplain or a location of reduced flood risk. Properties will be converted to greenspace, recreational space, dog park, community garden, or other HUD-eligible use to benefit LMI residents of the community. These activities will meet low to moderate income area benefit national objective.

Environmental Assessment: UNDERWAY

Environmental Reviews: None

Activity Attributes: None



Grantee Activity Number: LBAP HMID LMA 20-066-029-

C223 WestOrange

Activity Title: Acquisition - general

Activity Type:

Acquisition - general

Project Number:

0007

Projected Start Date:

02/03/2020

Project Draw Block by HUD:

Not Blocked

Activity Draw Block by HUD:

Not Blocked

Block Drawdown By Grantee:

Not Blocked

National Objective:

Low/Mod: Benefit to low- and moderate-income persons/families

Activity Status:

Under Way

Project Title:

Local Buyout/Acquisition Program

Projected End Date:

11/30/2025

Project Draw Block Date by HUD:

08/18/2026 by Steven Edwards

Activity Draw Block Date by HUD:

08/18/2026 by Steven Edwards

Total Budget:

Grant Number Total Budget Most Impacted and Distressed Budget

B-17-DM-48-0001 \$ 271,258.00 \$ 271,258.00

B-18-DP-48-0001 \$ 0.00 \$ 0.00

<u>Total:</u> **\$ 271,258.00 \$ 271,258.00**

Other Funds: \$ 0.00

Total: \$ 271,258.00

Benefit Report Type:

Area Benefit (Census)

Ancillary Activities

None

Projected BeneficiariesTotalLowModLow/Mod%# of Persons139574553.41

Projected Accomplishments

of Singlefamily Units

of Housing Units

1



LMI%:	53.41
-------	-------

Proposed budgets for organizations carrying out Activity:

CITY OF WEST ORANGE Local Government \$ 271,258.00

Location Description:

Activities shall take place in the City of West Orange. Zip Code 77630.

Activity Description:

The City of West Orange will provide an acquisition program for residential dwellings affected by Hurricane Harvey. Assistance will be provided to homeowners who are located in a floodplain or reside in a repetitive flood area and who agree to relocate to outside the floodplain or a location of reduced flood risk. These activities will meet low to moderate income national objective.

Environmental Assessment: UNDERWAY

Environmental Reviews: None

Activity Attributes: None



Grantee Activity Number: LBAP_HMID_LMA_20-066-030-C224_Ingleside

Activity Title: Acquisition - general

Activity Type:

Acquisition - general

Project Number:

0007

Projected Start Date:

02/21/2020

Project Draw Block by HUD:

Not Blocked

Activity Draw Block by HUD:

Not Blocked

Block Drawdown By Grantee:

Not Blocked

National Objective:

Low/Mod: Benefit to low- and moderate-income persons/families

Activity Status:

Under Way

Project Title:

Local Buyout/Acquisition Program

Projected End Date:

02/28/2026

Project Draw Block Date by HUD:

08/18/2026 by Steven Edwards

Activity Draw Block Date by HUD:

Total Budget:

Grant Number Total Budget Most Impacted and Distressed Budget

B-17-DM-48-0001 \$ 163,507.85 \$ 163,507.85

B-18-DP-48-0001 \$ 0.00 \$ 0.00

<u>Total:</u> **\$ 163,507.85 \$ 163,507.85**

Other Funds: \$ 0.00

Total: \$ 163,507.85

Benefit Report Type:

Direct (Households)

Ancillary Activities

None

Projected BeneficiariesTotalLowModLow/Mod%# Owner Households11100.00# of Households11100.00# of Permanent Jobs Created0.0

Projected Accomplishments Total

of Singlefamily Units



1

of Housing Units 1

Total acquisition compensation to owners

- # of Parcels acquired voluntarily
- # of Parcels acquired by admin settlement
- # of Parcels acquired by condemnation
- # of buildings (non-residential)
- # of Properties

Proposed budgets for organizations carrying out Activity:

Responsible Organization

Organization Type
Ingleside

Local Government

\$163,507.85

Location Description:

Activities shall take place in the City of Ingleside. Zip Code 78362.

Activity Description:

The City of Ingleside will provide an acquisition program for residential dwellings affected by Hurricane Harvey. Assistance will be provided to homeowners who are located in a floodplain or reside in a repetitive flood area and who agree to relocate to outside the floodplain or a location of reduced flood risk. These activities will meet low to moderate income national objective.

Environmental Assessment: UNDERWAY

Environmental Reviews: None

Activity Attributes: None



Grantee Activity Number: LBAP_HMID_LMA_20-066-034-

C232_PortArthur_ACQ

Activity Title: Acquisition Program

Activity Type:

Acquisition - general

Project Number:

0007

Projected Start Date:

10/28/2020

Project Draw Block by HUD:

Not Blocked

Activity Draw Block by HUD:

Not Blocked

Block Drawdown By Grantee:

Not Blocked

National Objective:

Low/Mod: Benefit to low- and moderate-income persons/families

Activity Status:

Under Way

Project Title:

Local Buyout/Acquisition Program

Projected End Date:

12/31/2024

Project Draw Block Date by HUD:

08/18/2026 by Steven Edwards

Activity Draw Block Date by HUD:

Total Budget:

Grant Number Total Budget Most Impacted and Distressed Budget

B-17-DM-48-0001 \$ 2,832,848.01 \$ 2,832,848.01

B-18-DP-48-0001 \$ 0.00 \$ 0.00

<u>Total:</u> **\$ 2,832,848.01 \$ 2,832,848.01**

Other Funds: \$ 0.00

Total: \$ 2,832,848.01

Benefit Report Type:

Direct (Households)

Ancillary Activities

Projected Beneficiaries	Total	Low	Mod	Low/Mod%
# Renter Households				0.0
# Owner Households	22		22	100.00
# of Households	22		22	100.00
# of Permanent Jobs Created				0.0



Total Projected Accomplishments # of Singlefamily Units 22 # of Multifamily Units # of Housing Units 22 Total acquisition compensation to owners # of Parcels acquired voluntarily # of Parcels acquired by admin settlement # of Parcels acquired by condemnation # of buildings (non-residential) # of Properties Proposed budgets for organizations carrying out Activity: **Responsible Organization Organization Type Proposed Budget** Port Arthur Unknown \$ 2,832,848.01 **Location Description:** Activities shall take place in the City of Port Arthur. Zip Codes 77640 - 77642. **Activity Description:** The City of Port Arthur will provide an acquisition program for residential dwellings affected by Hurricane Harvey. Assistance will be provided to homeowners who are located in a floodplain or reside in a repetitive flood area and who agree to relocate to outside the floodplain or a location of reduced flood risk. These activities will meet low to moderate income national objective. **Environmental Assessment: UNDERWAY Environmental Reviews:** None



Activity Attributes:

Activity Supporting Documents:

None

Grantee Activity Number: LBAP_HMID_LMB_20-066-001-

B956 MontgomeryCounty

Activity Title: Buyout Program

Activity Type:

Acquisition - buyout of residential properties

Project Number:

0007

Projected Start Date:

11/25/2019

Project Draw Block by HUD:

Not Blocked

Activity Draw Block by HUD:

Not Blocked

Block Drawdown By Grantee:

Not Blocked

National Objective:

Low/Mod: Benefit to low- and moderate-income persons/families

Activity Status:

Under Way

Project Title:

Local Buyout/Acquisition Program

Projected End Date:

12/31/2026

Project Draw Block Date by HUD:

08/18/2026 by Steven Edwards

Activity Draw Block Date by HUD:

Total Budget:

Grant Number Total Budget Most Impacted and Distressed Budget

B-17-DM-48-0001 \$ 5,908,390.56 \$ 5,908,390.56

B-18-DP-48-0001 \$ 0.00 \$ 0.00

<u>Total:</u> \$ 5,908,390.56 \$ 5,908,390.56

Other Funds: \$ 0.00

Total: \$ 5,908,390.56

Benefit Report Type:

Direct (Households)

Ancillary Activities

Projected Beneficiaries	Total	Low	Mod	Low/Mod%
# Renter Households				0.0
# Owner Households	27		27	100.00
# of Persons				0.0
# of Households	27		27	100.00



Projected Accomplishments

of Singlefamily Units

27

of Multifamily Units

of Housing Units 27

Activity funds eligible for DREF (Ike Only)

Total acquisition compensation to owners

of Parcels acquired voluntarily

of Parcels acquired by admin settlement

of Parcels acquired by condemnation

of Properties

Proposed budgets for organizations carrying out Activity:

Responsible OrganizationOrganization TypeProposed BudgetMontgomery CountyLocal Government\$ 5,908,390.56

Location Description:

Activities shall take place in Montgomery County, specifically throughout the City of Patton Village. Zip Codes 77301 - 77306, 77316, 77318, 77328, 77333, 77339, 77535 - 77538, 77362, 77365, 77372, 77378, 77380 - 77382, 77384 - 77386, 77387 and 77447.

Activity Description:

Montgomery County will provide a buyout program for residential dwellings affected by Hurricane Harvey. Assistance will be provided to homeowners who are located in a floodplain or reside in a repetitive flood area and who agree to relocate to outside the floodplain or a location of reduced flood risk. Once these households have completed the acquisition process the land will be used as a water retention area for future flooding benefitting the City of Patton Village. These activities will meet low to moderate income national objective.

Environmental Assessment: UNDERWAY

Environmental Reviews: None

Activity Attributes: None



Grantee Activity Number: LBAP_HMID_LMB_20-066-004-

C033 VictoriaCounty

Activity Title: Buyout Program

Activity Type:

Acquisition - buyout of residential properties

Project Number:

0007

Projected Start Date:

12/02/2019

Project Draw Block by HUD:

Not Blocked

Activity Draw Block by HUD:

Not Blocked

Block Drawdown By Grantee:

Not Blocked

National Objective:

Low/Mod: Benefit to low- and moderate-income persons/families

Activity Status:

Under Way

Project Title:

Local Buyout/Acquisition Program

Projected End Date:

10/31/2024

Project Draw Block Date by HUD:

08/18/2026 by Steven Edwards

Activity Draw Block Date by HUD:

Total Budget:

Grant Number Total Budget Most Impacted and Distressed Budget

B-17-DM-48-0001 \$ 39,093.77 \$ 39,093.77 B-18-DP-48-0001 \$ 0.00 \$ 0.00

<u>Total:</u> **\$ 39,093.77 \$ 39,093.77**

Other Funds: \$ 0.00

Total: \$ 39,093.77

Benefit Report Type:

Direct (Households)

Ancillary Activities

None

Projected BeneficiariesTotalLowModLow/Mod%# Owner Households3100.00# of Households33100.00

Projected Accomplishments
of Singlefamily Units

Total



of Housing Units 3

Activity funds eligible for DREF (Ike Only)

Total acquisition compensation to owners

of Parcels acquired voluntarily

of Parcels acquired by admin settlement

of Parcels acquired by condemnation

of Properties

Proposed budgets for organizations carrying out Activity:

Responsible OrganizationOrganization TypeProposed BudgetVictoria CountyUnknown\$ 39,093.77

Location Description:

Activities shall take place in Victoria County. Zip Codes 77901 - 77905, 77951, 77968, 77973, 77974, 77976, 77977, 77988 and 77995.

Activity Description:

Victoria County will provide a buyout program for residential dwellings affected by Hurricane Harvey. Assistance will be provided to homeowners who are located in a floodplain or reside in a repetitive flood area and who agree to relocate to outside the floodplain or a location of reduced flood risk. These activities will meet low to moderate income national objective.

Environmental Assessment: UNDERWAY

Environmental Reviews: None

Activity Attributes: None



Grantee Activity Number: LBAP_HMID_LMB_20-066-005-C034_Wharton

Activity Title: Buyout Program

Activity Type:

Acquisition - buyout of residential properties

Project Number:

0007

Projected Start Date:

11/22/2019

Project Draw Block by HUD:

Not Blocked

Activity Draw Block by HUD:

Not Blocked

Block Drawdown By Grantee:

Not Blocked

National Objective:

Low/Mod: Benefit to low- and moderate-income persons/families

Activity Status:

Under Way

Project Title:

Local Buyout/Acquisition Program

Projected End Date:

12/31/2025

Project Draw Block Date by HUD:

08/18/2026 by Steven Edwards

Activity Draw Block Date by HUD:

Total Budget:

Grant Number Total Budget Most Impacted and Distressed Budget

B-17-DM-48-0001 \$ 966,723.03 \$ 966,723.03

B-18-DP-48-0001 \$ 0.00 \$ 0.00

<u>Total:</u> \$ 966,723.03 \$ 966,723.03

Other Funds: \$ 0.00

Total: \$ 966,723.03

Benefit Report Type:

Direct (Households)

Ancillary Activities

None

Projected BeneficiariesTotalLowModLow/Mod%# Owner Households22100.00# of Households22100.00

Projected Accomplishments

of Singlefamily Units

2

of Housing Units



2

Activity funds eligible for DREF (Ike Only)

Total acquisition compensation to owners

of Parcels acquired voluntarily

of Parcels acquired by admin settlement

of Parcels acquired by condemnation

of Properties

Proposed budgets for organizations carrying out Activity:

Responsible OrganizationOrganization TypeProposed BudgetWhartonLocal Government\$ 966,723.03

Location Description:

Activities shall take place in the City of Wharton. Zip Code 77488.

Activity Description:

The City of Wharton will provide a buyout program for residential dwellings affected by Hurricane Harvey. Assistance will be provided to homeowners who are located in a floodplain or reside in a repetitive flood area and who agree to relocate to outside the floodplain or a location of reduced flood risk. These activities will meet low to moderate income national objective.

Environmental Assessment: UNDERWAY

Environmental Reviews: None

Activity Attributes: None



Grantee Activity Number: LBAP_HMID_LMB_20-066-007-C041_Victoria

Activity Title: Buyout Program

Activity Type:

Acquisition - buyout of residential properties

Project Number:

0007

Projected Start Date:

11/08/2019

Project Draw Block by HUD:

Not Blocked

Activity Draw Block by HUD:

Not Blocked

Block Drawdown By Grantee:

Not Blocked

National Objective:

Low/Mod: Benefit to low- and moderate-income persons/families

Activity Status:

Under Way

Project Title:

Local Buyout/Acquisition Program

Projected End Date:

06/30/2026

Project Draw Block Date by HUD:

08/18/2026 by Steven Edwards

Activity Draw Block Date by HUD:

Total Budget:

Grant Number Total Budget Most Impacted and Distressed Budget

B-17-DM-48-0001 \$ 585,107.22 \$ 585,107.22

B-18-DP-48-0001 \$ 0.00 \$ 0.00

<u>Total:</u> **\$ 585,107.22 \$ 585,107.22**

Other Funds: \$ 0.00

Total: \$ 585,107.22

Benefit Report Type:

Direct (Households)

Ancillary Activities

None

Projected BeneficiariesTotalLowModLow/Mod%# Owner Households3100.00# of Households33100.00

Projected Accomplishments

of Singlefamily Units

Total

of Housing Units 3



Activity funds eligible for DREF (Ike Only)

Total acquisition compensation to owners

of Parcels acquired voluntarily

of Parcels acquired by admin settlement

of Parcels acquired by condemnation

of Properties

Proposed budgets for organizations carrying out Activity:

Responsible OrganizationOrganization TypeProposed BudgetVictoria, City of (INC)Local Government\$ 585,107.22

Location Description:

Activities shall take place in the City of Victoria. Zip Codes 77901 - 77905.

Activity Description:

The City of Victoria will provide a buyout program for residential dwellings affected by Hurricane Harvey. Assistance will be provided to homeowners who are located in a floodplain or reside in a repetitive flood area and who agree to relocate to outside the floodplain or a location of reduced flood risk. These activities will meet low to moderate income national objective.

Environmental Assessment: COMPLETED

Environmental Reviews: None

Activity Attributes: None



Grantee Activity Number: LBAP_HMID_LMB_20-066-008-C043_TexasCity

Activity Title: Buyout Program

Activity Type:

Acquisition - buyout of residential properties

Project Number:

0007

Projected Start Date:

11/13/2019

Project Draw Block by HUD:

Not Blocked

Activity Draw Block by HUD:

Not Blocked

Block Drawdown By Grantee:

Not Blocked

National Objective:

Low/Mod: Benefit to low- and moderate-income persons/families

Activity Status:

Under Way

Project Title:

Local Buyout/Acquisition Program

Projected End Date:

10/31/2024

Project Draw Block Date by HUD:

08/18/2026 by Steven Edwards

Activity Draw Block Date by HUD:

Total Budget:

Grant Number Total Budget Most Impacted and Distressed Budget

B-17-DM-48-0001 \$ 39,193.97 \$ 39,193.97

B-18-DP-48-0001 \$ 0.00 \$ 0.00

Total: \$39,193.97 \$39,193.97

Other Funds: \$ 0.00

Total: \$ 39,193.97

Benefit Report Type:

Direct (Households)

Ancillary Activities

None

Projected Beneficiaries	Total	Low	Mod	Low/Mod%
# Owner Households	2		2	100.00
# of Households	2		2	100.00

Projected AccomplishmentsTotal# of Singlefamily Units2# of Housing Units2



Activity funds eligible for DREF (Ike Only)

Total acquisition compensation to owners

of Parcels acquired voluntarily

of Parcels acquired by admin settlement

of Parcels acquired by condemnation

of Properties

Proposed budgets for organizations carrying out Activity:

Responsible OrganizationOrganization TypeProposed BudgetTexas CityUnknown\$ 39,193.97

Location Description:

Activities shall take place in the City of Texas City. Zip Codes 77539,77568,77590 - 77592 and 77951.

None

Activity Description:

Environmental Reviews:

The City of Texas City will provide a buyout program for residential dwellings affected by Hurricane Harvey. Assistance will be provided to homeowners who are located in a floodplain or reside in a repetitive flood area and who agree to relocate to outside the floodplain or a location of reduced flood risk. These activities will meet low to moderate income national objective.

Environmental Assessment: UNDERWAY

Activity Attributes: None



Grantee Activity Number: LBAP_HMID_LMB_20-066-009-

C052 WhartonCounty

Activity Title: Buyout Program

Activity Type:

Acquisition - buyout of residential properties

Project Number:

0007

Projected Start Date:

11/14/2019

Project Draw Block by HUD:

Not Blocked

Activity Draw Block by HUD:

Not Blocked

Block Drawdown By Grantee:

Not Blocked

National Objective:

Low/Mod: Benefit to low- and moderate-income persons/families

Activity Status:

Under Way

Project Title:

Local Buyout/Acquisition Program

Projected End Date:

10/31/2025

Project Draw Block Date by HUD:

08/18/2026 by Steven Edwards

Activity Draw Block Date by HUD:

Total Budget:

Grant Number Total Budget Most Impacted and Distressed Budget

B-17-DM-48-0001 \$ 932,969.99 \$ 932,969.99

B-18-DP-48-0001 \$ 0.00 \$ 0.00

<u>Total:</u> **\$ 932,969.99 \$ 932,969.99**

Other Funds: \$ 0.00

Total: \$ 932,969.99

Benefit Report Type:

Direct (Households)

Ancillary Activities

None

Projected BeneficiariesTotalLowModLow/Mod%# Owner Households44100.00# of Households44100.00

Projected Accomplishments
of Singlefamily Units
4



of Housing Units 4

Activity funds eligible for DREF (Ike Only)

Total acquisition compensation to owners

of Parcels acquired voluntarily

of Parcels acquired by admin settlement

of Parcels acquired by condemnation

of Properties

Proposed budgets for organizations carrying out Activity:

Wharton, County of Local Government \$ 932,969.99

Location Description:

Activities shall take place in Wharton County. Zip Codes 77420, 77432, 77435, 77436, 77437, 77443, 77448, 77453, 77454, 77455, 77467 and 77488.

Activity Description:

Wharton County will provide a buyout program for residential dwellings affected by Hurricane Harvey. Assistance will be provided to homeowners who are located in a floodplain or reside in a repetitive flood area and who agree to relocate to outside the floodplain or a location of reduced flood risk. These activities will meet low to moderate income national objective.

Environmental Assessment: UNDERWAY

Environmental Reviews: None

Activity Attributes: None



Grantee Activity Number: LBAP_HMID_LMB_20-066-010-

C063 FayetteCounty

Activity Title: Buyout Program

Activity Type:

Acquisition - buyout of residential properties

Project Number:

0007

Projected Start Date:

11/22/2019

Project Draw Block by HUD:

Not Blocked

Activity Draw Block by HUD:

Not Blocked

Block Drawdown By Grantee:

Not Blocked

National Objective:

Low/Mod: Benefit to low- and moderate-income persons/families

Activity Status:

Under Way

Project Title:

Local Buyout/Acquisition Program

Projected End Date:

06/30/2025

Project Draw Block Date by HUD:

08/18/2026 by Steven Edwards

Activity Draw Block Date by HUD:

Total Budget:

Grant Number Total Budget Most Impacted and Distressed Budget

B-17-DM-48-0001 \$ 987,269.94 \$ 987,269.94

B-18-DP-48-0001 \$ 0.00 \$ 0.00

<u>Total:</u> **\$ 987,269.94 \$ 987,269.94**

Other Funds: \$ 0.00

Total: \$ 987,269.94

Benefit Report Type:

Direct (Households)

Ancillary Activities

None

Projected BeneficiariesTotalLowModLow/Mod%# Owner Households1111100.00# of Households1111100.00

Projected Accomplishments
of Singlefamily Units

11



of Housing Units 11

Activity funds eligible for DREF (Ike Only)

Total acquisition compensation to owners

of Parcels acquired voluntarily

of Parcels acquired by admin settlement

of Parcels acquired by condemnation

of Properties

Proposed budgets for organizations carrying out Activity:

Fayette, County of Local Government \$ 987,269.94

Location Description:

Activities shall take place in Fayette County. Zip Codes 78932, 78938, 78940, 78941, 78945, 78946, 78949, 78952, 78954, 78956, 78960, 78961 and 78963.

Activity Description:

Fayette County will provide a buyout program for residential dwellings affected by Hurricane Harvey. Assistance will be provided to homeowners who are located in a floodplain or reside in a repetitive flood area and who agree to relocate to outside the floodplain or a location of reduced flood risk. These activities will meet low to moderate income national objective.

Environmental Assessment: UNDERWAY

Environmental Reviews: None

Activity Attributes: None



Grantee Activity Number: LBAP_HMID_LMB_20-066-013-

C095 LibertyCounty

Activity Title: Buyout Program

Activity Type:

Acquisition - buyout of residential properties

Project Number:

0007

Projected Start Date:

11/14/2019

Project Draw Block by HUD:

Not Blocked

Activity Draw Block by HUD:

Not Blocked

Block Drawdown By Grantee:

Not Blocked

National Objective:

Low/Mod: Benefit to low- and moderate-income persons/families

Activity Status:

Under Way

Project Title:

Local Buyout/Acquisition Program

Projected End Date:

04/30/2026

Project Draw Block Date by HUD:

08/18/2026 by Steven Edwards

Activity Draw Block Date by HUD:

Total Budget:

Grant Number Total Budget Most Impacted and Distressed Budget

B-17-DM-48-0001 \$ 3,467,918.99 \$ 3,467,918.99

B-18-DP-48-0001 \$ 0.00 \$ 0.00

<u>Total:</u> \$ 3,467,918.99 \$ 3,467,918.99

Other Funds: \$ 0.00

Total: \$ 3,467,918.99

Benefit Report Type:

Direct (Households)

Ancillary Activities

None

 Projected Beneficiaries
 Total
 Low
 Mod
 Low/Mod%

 # Owner Households
 26
 26
 100.00

 # of Households
 26
 26
 100.00

Projected Accomplishments
of Singlefamily Units
26



of Housing Units 26

Activity funds eligible for DREF (Ike Only)

Total acquisition compensation to owners

of Parcels acquired voluntarily

of Parcels acquired by admin settlement

of Parcels acquired by condemnation

of Properties

Proposed budgets for organizations carrying out Activity:

Responsible Organization Organization Proposed Budget

Liberty County Local Government \$ 3,467,918.99

Location Description:

Activities shall take place in Liberty County. Zip Codes 77327, 77328, 77336, 77357, 77368, 77369, 77372, 77533, 77535, 77538, 77561, 77564, 77575 and 77582.

Activity Description:

Liberty County will provide a buyout program for residential dwellings affected by Hurricane Harvey. Assistance will be provided to homeowners who are located in a floodplain or reside in a repetitive flood area and who agree to relocate to outside the floodplain or a location of reduced flood risk. These activities will meet low to moderate income national objective.

Environmental Assessment: UNDERWAY

Environmental Reviews: None

Activity Attributes: None



Grantee Activity Number: LBAP_HMID_LMB_20-066-015-

C108 NewtonCounty

Activity Title: Buyout Program

Activity Type:

Acquisition - buyout of residential properties

Project Number:

0007

Projected Start Date:

12/06/2019

Project Draw Block by HUD:

Not Blocked

Activity Draw Block by HUD:

Not Blocked

Block Drawdown By Grantee:

Not Blocked

National Objective:

Low/Mod: Benefit to low- and moderate-income persons/families

Activity Status:

Under Way

Project Title:

Local Buyout/Acquisition Program

Projected End Date:

03/31/2026

Project Draw Block Date by HUD:

08/18/2026 by Steven Edwards

Activity Draw Block Date by HUD:

Total Budget:

Grant Number Total Budget Most Impacted and Distressed Budget

B-17-DM-48-0001 \$ 3,210,686.97 \$ 3,210,686.97

B-18-DP-48-0001 \$ 0.00 \$ 0.00

<u>Total:</u> **\$ 3,210,686.97 \$ 3,210,686.97**

Other Funds: \$ 0.00

Total: \$ 3,210,686.97

Benefit Report Type:

Direct (Households)

Ancillary Activities

None

Projected BeneficiariesTotalLowModLow/Mod%# Owner Households1414100.00# of Households1414100.00

Projected Accomplishments
of Singlefamily Units

14



Activity funds eligible for DREF (Ike Only)

Total acquisition compensation to owners

of Parcels acquired voluntarily

of Parcels acquired by admin settlement

of Parcels acquired by condemnation

of Properties

Proposed budgets for organizations carrying out Activity:

Responsible OrganizationOrganization TypeProposed BudgetNewton CountyLocal Government\$ 3,210,686.97

Location Description:

Activities shall take place in Newton County. Zip Codes 75928, 75932, 75933, 75951, 75966, 75977, 77612, 77614, 77626 and 77632.

Activity Description:

Newton County will provide a buyout program for residential dwellings affected by Hurricane Harvey. Assistance will be provided to homeowners who are located in a floodplain or reside in a repetitive flood area and who agree to relocate to outside the floodplain or a location of reduced flood risk. These activities will meet low to moderate income national objective.

Environmental Assessment: UNDERWAY

Environmental Reviews: None

Activity Attributes: None



Grantee Activity Number: LBAP HMID LMB 20-066-017-

C123_CorpusChristi

Activity Title: Buyout Program

Activity Type:

Acquisition - buyout of residential properties

Project Number:

0007

Projected Start Date:

01/10/2020

Project Draw Block by HUD:

Not Blocked

Activity Draw Block by HUD:

Not Blocked

Block Drawdown By Grantee:

Not Blocked

National Objective:

Low/Mod: Benefit to low- and moderate-income persons/families

Activity Status:

Under Way

Project Title:

Local Buyout/Acquisition Program

Projected End Date:

08/31/2025

Project Draw Block Date by HUD:

08/18/2026 by Steven Edwards

Activity Draw Block Date by HUD:

Total Budget:

Grant Number Total Budget Most Impacted and Distressed Budget

B-17-DM-48-0001 \$ 372,797.81 \$ 372,797.81

B-18-DP-48-0001 \$ 0.00 \$ 0.00

<u>Total:</u> **\$ 372,797.81 \$ 372,797.81**

Other Funds: \$ 0.00

Total: \$ 372,797.81

Benefit Report Type:

Direct (Households)

Ancillary Activities

None

Projected BeneficiariesTotalLowModLow/Mod%# Owner Households11100.00# of Households11100.00

Projected Accomplishments
of Singlefamily Units

1



Activity funds eligible for DREF (Ike Only)

Total acquisition compensation to owners

of Parcels acquired voluntarily

of Parcels acquired by admin settlement

of Parcels acquired by condemnation

of Properties

Proposed budgets for organizations carrying out Activity:

Corpus Christi, City Of Local Government \$ 372,797.81

Location Description:

Activities shall take place in the City of Corpus Christi. Zip Codes 78401 - 78419 and 78471 - 78477.

Activity Description:

The City of Corpus Christi will provide a buyout program for residential dwellings affected by Hurricane Harvey. Assistance will be provided to homeowners who are located in a floodplain or reside in a repetitive flood area and who agree to relocate to outside the floodplain or a location of reduced flood risk. These activities will meet low to moderate income national objective.

Environmental Assessment: UNDERWAY

Environmental Reviews: None

Activity Attributes: None



Grantee Activity Number: LBAP HMID LMB 20-066-018-

C125_PolkCounty

Activity Title: Buyout Program

Activity Type:

Acquisition - buyout of residential properties

Project Number:

0007

Projected Start Date:

12/17/2019

Project Draw Block by HUD:

Not Blocked

Activity Draw Block by HUD:

Not Blocked

Block Drawdown By Grantee:

Not Blocked

National Objective:

Low/Mod: Benefit to low- and moderate-income persons/families

Activity Status:

Under Way

Project Title:

Local Buyout/Acquisition Program

Projected End Date:

03/31/2026

Project Draw Block Date by HUD:

08/18/2026 by Steven Edwards

Activity Draw Block Date by HUD:

Total Budget:

Grant Number Most Impacted and Distressed Budget Total Budget

B-17-DM-48-0001 \$ 1,629,076.50 \$ 1,629,076.50

B-18-DP-48-0001 \$ 0.00 \$ 0.00

Total: \$ 1,629,076.50 \$ 1,629,076.50

Other Funds: \$ 0.00

Total: \$ 1,629,076.50

Benefit Report Type:

Direct (Households)

Ancillary Activities

None

Projected Beneficiaries Total Mod Low/Mod% Low # Owner Households 5 5 100.00 # of Households 5 5 100.00

Projected Accomplishments Total 5

of Singlefamily Units



Activity funds eligible for DREF (Ike Only)

Total acquisition compensation to owners

of Parcels acquired voluntarily

of Parcels acquired by admin settlement

of Parcels acquired by condemnation

of Properties

Proposed budgets for organizations carrying out Activity:

Responsible OrganizationOrganization TypeProposed BudgetPolk CountyUnknown\$ 1,629,076.50

Location Description:

Activities shall take place in Polk County. Zip Codes 75934, 75939, 75960, 77326, 77332, 77335, 77350, 77351, 77360 and 77399.

Activity Description:

Polk County will provide a buyout program for residential dwellings affected by Hurricane Harvey. Assistance will be provided to homeowners who are located in a floodplain or reside in a repetitive flood area and who agree to relocate to outside the floodplain or a location of reduced flood risk. These activities will meet low to moderate income national objective.

Environmental Assessment: UNDERWAY

Environmental Reviews: None

Activity Attributes: None



Grantee Activity Number: LBAP_HMID_LMB_20-066-019-C134_Nome

Activity Title: Buyout Program

Activity Type:

Acquisition - buyout of residential properties

Project Number:

0007

Projected Start Date:

01/23/2020

Project Draw Block by HUD:

Not Blocked

Activity Draw Block by HUD:

Not Blocked

Block Drawdown By Grantee:

Not Blocked

National Objective:

Low/Mod: Benefit to low- and moderate-income persons/families

Activity Status:

Under Way

Project Title:

Local Buyout/Acquisition Program

Projected End Date:

02/29/2024

Project Draw Block Date by HUD:

08/18/2026 by Steven Edwards

Activity Draw Block Date by HUD:

Total Budget:

Grant Number Total Budget Most Impacted and Distressed Budget

B-17-DM-48-0001 \$ 796,310.37 \$ 796,310.37

B-18-DP-48-0001 \$ 0.00 \$ 0.00

<u>Total:</u> **\$ 796,310.37 \$ 796,310.37**

Other Funds: \$ 0.00

Total: \$ 796,310.37

Benefit Report Type:

Direct (Households)

Ancillary Activities

None

of Housing Units

Projected BeneficiariesTotalLowModLow/Mod%# Owner Households1414100.00# of Households1414100.00

Projected Accomplishments# of Singlefamily Units

Total

14



Activity funds eligible for DREF (Ike Only)

Total acquisition compensation to owners

of Parcels acquired voluntarily

of Parcels acquired by admin settlement

of Parcels acquired by condemnation

of Properties

Proposed budgets for organizations carrying out Activity:

Responsible OrganizationOrganization TypeProposed BudgetNomeLocal Government\$ 796,310.37

Location Description:

Activities shall take place in the City of Nome. Zip Code 77629.

Activity Description:

The City of Nome will provide a buyout program for residential dwellings affected by Hurricane Harvey. Assistance will be provided to homeowners who are located in a floodplain or reside in a repetitive flood area and who agree to relocate to outside the floodplain or a location of reduced flood risk. These activities will meet low to moderate income national objective.

Environmental Assessment: UNDERWAY

Environmental Reviews: None

Activity Attributes: None



Grantee Activity Number: LBAP_HMID_LMB_20-066-020-

C135 SanJacintoCounty

Activity Title: Buyout Program

Activity Type:

Acquisition - buyout of residential properties

Project Number:

0007

Projected Start Date:

01/20/2020

Project Draw Block by HUD:

Not Blocked

Activity Draw Block by HUD:

Not Blocked

Block Drawdown By Grantee:

Not Blocked

National Objective:

Low/Mod: Benefit to low- and moderate-income persons/families

Activity Status:

Under Way

Project Title:

Local Buyout/Acquisition Program

Projected End Date:

04/30/2026

Project Draw Block Date by HUD:

08/18/2026 by Steven Edwards

Activity Draw Block Date by HUD:

Total Budget:

Grant Number Total Budget Most Impacted and Distressed Budget

B-17-DM-48-0001 \$ 3,488,158.71 \$ 3,488,158.71

B-18-DP-48-0001 \$ 0.00 \$ 0.00

<u>Total:</u> **\$ 3,488,158.71 \$ 3,488,158.71**

Other Funds: \$ 0.00

Total: \$ 3,488,158.71

Benefit Report Type:

Direct (Households)

Ancillary Activities

None

 Projected Beneficiaries
 Total
 Low
 Mod
 Low/Mod%

 # Owner Households
 18
 18
 100.00

 # of Households
 18
 18
 100.00

Projected Accomplishments
of Singlefamily Units

18



Activity funds eligible for DREF (Ike Only)

Total acquisition compensation to owners

of Parcels acquired voluntarily

of Parcels acquired by admin settlement

of Parcels acquired by condemnation

of Properties

Proposed budgets for organizations carrying out Activity:

Responsible Organization Organization Type Proposed Budget

San Jacinto County Unknown \$ 3,488,158.71

Location Description:

Activities shall take place in San Jacinto County. Zip Codes 77320, 77328, 77331, 77340, 77358, 77359, 77364, 77371 and 77378.

Activity Description:

San Jacinto County will provide a buyout program for residential dwellings affected by Hurricane Harvey. Assistance will be provided to homeowners who are located in a floodplain or reside in a repetitive flood area and who agree to relocate to outside the floodplain or a location of reduced flood risk. These activities will meet low to moderate income national objective.

Environmental Assessment: UNDERWAY

Environmental Reviews: None

Activity Attributes: None



Grantee Activity Number: LBAP_HMID_LMB_20-066-021-C137_SourLake

Activity Title: Buyout Program

Activity Type:

Acquisition - buyout of residential properties

Project Number:

0007

Projected Start Date:

02/05/2020

Project Draw Block by HUD:

Not Blocked

Activity Draw Block by HUD:

Not Blocked

Block Drawdown By Grantee:

Not Blocked

National Objective:

Low/Mod: Benefit to low- and moderate-income persons/families

Activity Status:

Completed

Project Title:

Local Buyout/Acquisition Program

Projected End Date:

02/29/2024

Project Draw Block Date by HUD:

08/18/2026 by Steven Edwards

Activity Draw Block Date by HUD:

Total Budget:

Grant Number Total Budget Most Impacted and Distressed Budget

B-17-DM-48-0001 \$ 21,498.85 \$ 21,498.85

B-18-DP-48-0001 \$ 0.00 \$ 0.00

<u>Total:</u> **\$ 21,498.85 \$ 21,498.85**

Other Funds: \$ 0.00

Total: \$ 21,498.85

Benefit Report Type:

Direct (Households)

Ancillary Activities

None

Projected Beneficiaries	Total	Low	Mod	Low/Mod%
# Owner Households	14		14	100.00
# of Households	14		14	100.00

Projected AccomplishmentsTotal# of Singlefamily Units14# of Housing Units14



Activity funds eligible for DREF (Ike Only)
Total acquisition compensation to owners
of Parcels acquired voluntarily

of Parcels acquired by admin settlement

of Parcels acquired by condemnation

of Properties

Proposed budgets for organizations carrying out Activity:

Responsible OrganizationOrganization TypeProposed BudgetSour LakeUnknown\$ 21,498.85

Location Description:

Activities shall take place in the City of Sour Lake. Zip Code 77659.

Activity Description:

The City of Sour Lake will provide a buyout program for residential dwellings affected by Hurricane Harvey. Assistance will be provided to homeowners who are located in a floodplain or reside in a repetitive flood area and who agree to relocate to outside the floodplain or a location of reduced flood risk. These activities will meet low to moderate income national objective.

Environmental Assessment: UNDERWAY

Environmental Reviews: None

Activity Attributes: None



Grantee Activity Number: LBAP_HMID_LMB_20-066-023-C168_Vidor

Activity Title: Buyout Program

Activity Type:

Acquisition - buyout of residential properties

Project Number:

0007

Projected Start Date:

01/21/2020

Project Draw Block by HUD:

Not Blocked

Activity Draw Block by HUD:

Not Blocked

Block Drawdown By Grantee:

Not Blocked

National Objective:

Low/Mod: Benefit to low- and moderate-income persons/families

Activity Status:

Under Way

Project Title:

Local Buyout/Acquisition Program

Projected End Date:

08/31/2026

Project Draw Block Date by HUD:

08/18/2026 by Steven Edwards

Activity Draw Block Date by HUD:

Total Budget:

Grant Number Total Budget Most Impacted and Distressed Budget

B-17-DM-48-0001 \$ 1,150,957.00 \$ 1,150,957.00

B-18-DP-48-0001 \$ 0.00 \$ 0.00

Total: \$1,150,957.00 \$1,150,957.00

Other Funds: \$ 0.00

Total: \$ 1,150,957.00

Benefit Report Type:

Direct (Households)

Ancillary Activities

None

Projected BeneficiariesTotalLowModLow/Mod%# Owner Households88100.00# of Households88100.00

Projected Accomplishments

of Singlefamily Units

of Housing Units

8



Activity funds eligible for DREF (Ike Only)
Total acquisition compensation to owners
of Parcels acquired voluntarily

of Parcels acquired by admin settlement

of Parcels acquired by condemnation

of Properties

Proposed budgets for organizations carrying out Activity:

None

Responsible OrganizationOrganization TypeProposed BudgetVidorUnknown\$ 1,150,957.00

Location Description:

Activities shall take place in the City of Vidor. Zip Code 77662.

Activity Description:

Environmental Reviews:

The City of Vidor will provide a buyout program for residential dwellings affected by Hurricane Harvey. Assistance will be provided to homeowners who are located in a floodplain or reside in a repetitive flood area and who agree to relocate to outside the floodplain or a location of reduced flood risk. These activities will meet low to moderate income national objective.

Environmental Assessment: UNDERWAY

Activity Attributes: None



Grantee Activity Number: LBAP_HMID_LMB_20-066-024-C178_Silsbee

Activity Title: Buyout Program

Activity Type:

Acquisition - buyout of residential properties

Project Number:

0007

Projected Start Date:

02/10/2020

Project Draw Block by HUD:

Not Blocked

Activity Draw Block by HUD:

Not Blocked

Block Drawdown By Grantee:

Not Blocked

National Objective:

Low/Mod: Benefit to low- and moderate-income persons/families

Activity Status:

Under Way

Project Title:

Local Buyout/Acquisition Program

Projected End Date:

12/31/2025

Project Draw Block Date by HUD:

08/18/2026 by Steven Edwards

Activity Draw Block Date by HUD:

Total Budget:

Grant Number Total Budget Most Impacted and Distressed Budget

B-17-DM-48-0001 \$ 297,100.00 \$ 297,100.00

B-18-DP-48-0001 \$ 0.00 \$ 0.00

<u>Total:</u> **\$297,100.00 \$297,100.00**

Other Funds: \$ 0.00

Total: \$ 297,100.00

Benefit Report Type:

Direct (Households)

Ancillary Activities

None

Projected BeneficiariesTotalLowModLow/Mod%# Owner Households11100.00# of Households11100.00

Projected Accomplishments

of Singlefamily Units

1

of Housing Units



Activity funds eligible for DREF (Ike Only)

Total acquisition compensation to owners

of Parcels acquired voluntarily

of Parcels acquired by admin settlement

of Parcels acquired by condemnation

of Properties

Proposed budgets for organizations carrying out Activity:

Responsible OrganizationOrganization TypeProposed BudgetSilsbeeUnknown\$ 297,100.00

Location Description:

Activities shall take place in the City of Silsbee. Zip Code 77656.

Activity Description:

The City of Sisbee will provide a buyout program for residential dwellings affected by Hurricane Harvey. Assistance will be provided to homeowners who are located in a floodplain or reside in a repetitive flood area and who agree to relocate to outside the floodplain or a location of reduced flood risk. These activities will meet low to moderate income national objective.

Environmental Assessment: UNDERWAY

Environmental Reviews: None

Activity Attributes: None



Grantee Activity Number: LBAP_HMID_LMB_20-066-025-

C202 BridgeCity

Activity Title: Buyout Program - Acquisition

Activity Type:

Acquisition - buyout of residential properties

Project Number:

0007

Projected Start Date:

01/26/2020

Project Draw Block by HUD:

Not Blocked

Activity Draw Block by HUD:

Not Blocked

Block Drawdown By Grantee:

Not Blocked

National Objective:

Low/Mod: Benefit to low- and moderate-income persons/families

Activity Status:

Under Way

Project Title:

Local Buyout/Acquisition Program

Projected End Date:

06/30/2025

Project Draw Block Date by HUD:

08/18/2026 by Steven Edwards

Activity Draw Block Date by HUD:

Total Budget:

Grant Number Total Budget Most Impacted and Distressed Budget

B-17-DM-48-0001 \$ 226,452.07 \$ 226,452.07

B-18-DP-48-0001 \$ 0.00 \$ 0.00

<u>Total:</u> **\$ 226,452.07 \$ 226,452.07**

Other Funds: \$ 0.00

Total: \$ 226,452.07

Benefit Report Type:

Direct (Households)

Ancillary Activities

None

Projected Beneficiaries	Total	Low	Mod	Low/Mod%
# Renter Households				0.0
# Owner Households	1		1	100.00
# of Households	1		1	100.00

Projected Accomplishments Total



# of Singlefamily Units	1
-------------------------	---

of Multifamily Units

of Housing Units

Activity funds eligible for DREF (Ike Only)

Total acquisition compensation to owners

of Parcels acquired voluntarily

of Parcels acquired by admin settlement

of Parcels acquired by condemnation

of Properties

Proposed budgets for organizations carrying out Activity:

Responsible OrganizationOrganization TypeProposed BudgetBridge CityLocal Government\$ 226,452.07

Location Description:

Activities shall take place in the City of Bridge City. Zip Code 77611.

Activity Description:

The City of Bridge City will provide an acquisition and buyout program for residential dwellings affected by Hurricane Harvey. Assistance will be provided to homeowners who are located in a floodplain or reside in a repetitive flood area and who agree to relocate to outside the floodplain or a location of reduced flood risk. These activities will meet low to moderate income national objective.

Environmental	Accecement	LINDERWAY	

Environmental Reviews: None

Activity Attributes: None



Grantee Activity Number: LBAP_HMID_LMB_20-066-031-C225_Jasper

Activity Title: Buyout Program

Activity Type:

Acquisition - buyout of residential properties

Project Number:

0007

Projected Start Date:

03/11/2020

Project Draw Block by HUD:

Not Blocked

Activity Draw Block by HUD:

Not Blocked

Block Drawdown By Grantee:

Not Blocked

National Objective:

Low/Mod: Benefit to low- and moderate-income persons/families

Activity Status:

Under Way

Project Title:

Local Buyout/Acquisition Program

Projected End Date:

06/30/2026

Project Draw Block Date by HUD:

08/18/2026 by Steven Edwards

Activity Draw Block Date by HUD:

Total Budget:

Grant Number Total Budget Most Impacted and Distressed Budget

B-17-DM-48-0001 \$ 602,607.30 \$ 602,607.30

B-18-DP-48-0001 \$ 0.00 \$ 0.00

<u>Total:</u> \$ 602,607.30 \$ 602,607.30

Other Funds: \$ 0.00

Total: \$ 602,607.30

Benefit Report Type:

Direct (Households)

Ancillary Activities

None

Projected BeneficiariesTotalLowModLow/Mod%# Owner Households55100.00# of Households55100.00

Projected AccomplishmentsTotal# of Singlefamily Units5# of Housing Units5



Activity funds eligible for DREF (Ike Only)

Total acquisition compensation to owners

of Parcels acquired voluntarily

of Parcels acquired by admin settlement

of Parcels acquired by condemnation

of Properties

Proposed budgets for organizations carrying out Activity:

Responsible OrganizationOrganization TypeProposed BudgetJasperUnknown\$ 602,607.30

Location Description:

Activities shall take place in the City of Jasper. Zip Code 75951.

Activity Description:

The City of Jasper will provide a buyout program for residential dwellings affected by Hurricane Harvey. Assistance will be provided to homeowners who are located in a floodplain or reside in a repetitive flood area and who agree to relocate to outside the floodplain or a location of reduced flood risk. These activities will meet low to moderate income national objective.

Environmental Assessment: UNDERWAY

Environmental Reviews: None

Activity Attributes: None



Grantee Activity Number: LBAP HMID LMB 20-066-036-

C242 JeffersonCounty

Activity Title: Buyout Program

Activity Type:

Acquisition - buyout of residential properties

Project Number:

0007

Projected Start Date:

02/05/2020

Project Draw Block by HUD:

Not Blocked

Activity Draw Block by HUD:

Not Blocked

Block Drawdown By Grantee:

Not Blocked

National Objective:

Low/Mod: Benefit to low- and moderate-income persons/families

Activity Status:

Under Way

Project Title:

Local Buyout/Acquisition Program

Projected End Date:

05/31/2026

Project Draw Block Date by HUD:

08/18/2026 by Steven Edwards

Activity Draw Block Date by HUD:

Total Budget:

Grant Number Most Impacted and Distressed Budget Total Budget

B-17-DM-48-0001 \$ 1,392,060.41 \$ 1,392,060.41

B-18-DP-48-0001 \$ 0.00 \$ 0.00

Total: \$ 1,392,060.41 \$ 1,392,060.41

Other Funds: \$ 0.00

Total: \$ 1,392,060.41

Benefit Report Type:

Direct (Households)

Ancillary Activities

None

Projected Beneficiaries Total Mod Low/Mod% Low # Owner Households 5 5 100.00 # of Households 5 5 100.00

Projected Accomplishments Total 5

of Singlefamily Units



Activity funds eligible for DREF (Ike Only)

Total acquisition compensation to owners

of Parcels acquired voluntarily

of Parcels acquired by admin settlement

of Parcels acquired by condemnation

of Properties

Proposed budgets for organizations carrying out Activity:

Responsible OrganizationOrganization TypeProposed BudgetJefferson CountyUnknown\$ 1,392,060.41

Location Description:

Activities shall take place in Jefferson County. Zip Codes 77613, 77619, 77622, 77627, 77629, 77640 - 77642, 77651, 77655, 77665, 77701 - 77703, 77705 - 77709 and 77713.

Activity Description:

Jefferson County will provide a buyout program for residential dwellings affected by Hurricane Harvey. Assistance will be provided to homeowners who are located in a floodplain or reside in a repetitive flood area and who agree to relocate to outside the floodplain or a location of reduced flood risk. These activities will meet low to moderate income national objective.

Environmental Assessment: UNDERWAY

Environmental Reviews: None

Activity Attributes: None



Grantee Activity Number: LBAP_HMID_LMB_20-066-037-C245_Pearland

Activity Title: Buyout Program

Activity Type:

Acquisition - buyout of residential properties

Project Number:

0007

Projected Start Date:

03/25/2020

Project Draw Block by HUD:

Not Blocked

Activity Draw Block by HUD:

Not Blocked

Block Drawdown By Grantee:

Not Blocked

National Objective:

Low/Mod: Benefit to low- and moderate-income persons/families

Activity Status:

Under Way

Project Title:

Local Buyout/Acquisition Program

Projected End Date:

06/30/2024

Project Draw Block Date by HUD:

08/18/2026 by Steven Edwards

Activity Draw Block Date by HUD:

Total Budget:

Grant Number Total Budget Most Impacted and Distressed Budget

B-17-DM-48-0001 \$ 2,421,472.00 \$ 2,421,472.00

B-18-DP-48-0001 \$ 0.00 \$ 0.00

Total: \$2,421,472.00 \$2,421,472.00

Other Funds: \$ 0.00

Total: \$ 2,421,472.00

Benefit Report Type:

Direct (Households)

Ancillary Activities

None

 Projected Beneficiaries
 Total
 Low
 Mod
 Low/Mod%

 # Owner Households
 10
 10
 100.00

 # of Households
 10
 10
 100.00

Projected AccomplishmentsTotal# of Singlefamily Units10# of Housing Units10



Activity funds eligible for DREF (Ike Only)

Total acquisition compensation to owners

of Parcels acquired voluntarily

of Parcels acquired by admin settlement

of Parcels acquired by condemnation

of Properties

Proposed budgets for organizations carrying out Activity:

Responsible OrganizationOrganization TypeProposed BudgetPEARLAND, CITY OFLocal Government\$ 2,421,472.00

Location Description:

Activities shall take place in City of Pearland. Zip Codes 77089, 77581 and 77584.

Activity Description:

The City of Pearland will provide a buyout program for residential dwellings affected by Hurricane Harvey. Assistance will be provided to homeowners who are located in a floodplain or reside in a repetitive flood area and who agree to relocate to outside the floodplain or a location of reduced flood risk. These activities will meet low to moderate income national objective.

Environmental Assessment: UNDERWAY

Environmental Reviews: None

Activity Attributes: None



Grantee Activity Number: LBAP HMID LMB 20-066-039-C258 Orange

Activity Title: Acquisition - Buyout

Activity Type:

Acquisition - buyout of residential properties

Project Number:

0007

Projected Start Date:

02/25/2020

Project Draw Block by HUD:

Not Blocked

Activity Draw Block by HUD:

Not Blocked

Block Drawdown By Grantee:

Not Blocked

National Objective:

Low/Mod: Benefit to low- and moderate-income persons/families

Activity Status:

Under Way

Project Title:

Local Buyout/Acquisition Program

Projected End Date:

02/28/2026

Project Draw Block Date by HUD:

08/18/2026 by Steven Edwards

Activity Draw Block Date by HUD:

Total Budget:

Grant Number Total Budget Most Impacted and Distressed Budget

B-17-DM-48-0001 \$ 246,808.98 \$ 246,808.98

B-18-DP-48-0001 \$ 0.00 \$ 0.00

\$ 246,808.98 \$ 246,808.98 Total:

Other Funds: \$ 0.00

Total: \$ 246,808.98

Benefit Report Type:

Direct (Households)

Ancillary Activities

None

Projected Beneficiaries	Total	Low	Mod	Low/Mod%
# Renter Households				0.0
# Owner Households	2		2	100.00
# of Households	2		2	100.00

960

Projected Accomplishments Total 2

of Singlefamily Units



# of	Multifamily	Units
------	-------------	-------

Total acquisition compensation to owners

of Parcels acquired voluntarily

of Parcels acquired by admin settlement

of Parcels acquired by condemnation

of Properties

Proposed budgets for organizations carrying out Activity:

Responsible OrganizationOrganization TypeProposed BudgetOrangeUnknown\$ 246,808.98

Location Description:

Activities shall take place in the City of Orange. Zip Codes 77630 and 77632.

Activity Description:

The City of Orange will provide an acquisition program for residential dwellings affected by Hurricane Harvey. Assistance will be provided to homeowners who are located in a floodplain or reside in a repetitive flood area and who agree to relocate to outside the floodplain or a location of reduced flood risk. These activities will meet low to moderate income national objective.

Environmental Assessment: UNDERWAY

Environmental Reviews: None

Activity Attributes: None



Grantee Activity Number: LBAP_HMID_LMB_20-066-040-C259_Dickinson

Activity Title: Buyout Program

Activity Type:

Acquisition - buyout of residential properties

Project Number:

0007

Projected Start Date:

03/11/2020

Project Draw Block by HUD:

Not Blocked

Activity Draw Block by HUD:

Not Blocked

Block Drawdown By Grantee:

Not Blocked

National Objective:

Low/Mod: Benefit to low- and moderate-income persons/families

Activity Status:

Under Way

Project Title:

Local Buyout/Acquisition Program

Projected End Date:

08/31/2024

Project Draw Block Date by HUD:

08/18/2026 by Steven Edwards

Activity Draw Block Date by HUD:

Total Budget:

Grant Number Total Budget Most Impacted and Distressed Budget

B-17-DM-48-0001 \$ 3,538,783.59 \$ 3,538,783.59

B-18-DP-48-0001 \$ 0.00 \$ 0.00

<u>Total:</u> **\$ 3,538,783.59 \$ 3,538,783.59**

Other Funds: \$ 0.00

Total: \$ 3,538,783.59

Benefit Report Type:

Direct (Households)

Ancillary Activities

None

Projected BeneficiariesTotalLowModLow/Mod%# Owner Households3535100.00# of Households3535100.00

Projected AccomplishmentsTotal# of Singlefamily Units35# of Housing Units35



Proposed budgets for organizations carrying out Activity:

Responsible OrganizationOrganization TypeProposed BudgetDickinsonUnknown\$ 3,538,783.59

Location Description:

Activities shall take place in the City of Dickinson. Zip Codes 77539 and 77573.

None

Activity Description:

Environmental Reviews:

The City of Dickinson will provide a buyout program for residential dwellings affected by Hurricane Harvey. Assistance will be provided to homeowners who are located in a floodplain or reside in a repetitive flood area and who agree to relocate to outside the floodplain or a location of reduced flood risk. These activities will meet low to moderate income national objective.

Environmental Assessment: COMPLETED

Activity Attributes: None



Grantee Activity Number: LBAP_HMID_LMB_20-066-041-

C266 HardinCounty

Activity Title: Buyout Program

Activity Type:

Acquisition - buyout of residential properties

Project Number:

0007

Projected Start Date:

03/11/2020

Project Draw Block by HUD:

Not Blocked

Activity Draw Block by HUD:

Not Blocked

Block Drawdown By Grantee:

Not Blocked

National Objective:

Low/Mod: Benefit to low- and moderate-income persons/families

Activity Status:

Under Way

Project Title:

Local Buyout/Acquisition Program

Projected End Date:

12/31/2024

Project Draw Block Date by HUD:

08/18/2026 by Steven Edwards

Activity Draw Block Date by HUD:

Total Budget:

Grant Number Total Budget Most Impacted and Distressed Budget

B-17-DM-48-0001 \$ 1,541,710.00 \$ 1,541,710.00

B-18-DP-48-0001 \$ 0.00 \$ 0.00

<u>Total:</u> **\$ 1,541,710.00 \$ 1,541,710.00**

Other Funds: \$ 0.00

Total: \$ 1,541,710.00

Benefit Report Type:

Direct (Households)

Ancillary Activities

None

Projected BeneficiariesTotalLowModLow/Mod%# Owner Households22100.00# of Households22100.00

Projected Accomplishments
of Singlefamily Units
2



Activity funds eligible for DREF (Ike Only)

Total acquisition compensation to owners

of Parcels acquired voluntarily

of Parcels acquired by admin settlement

of Parcels acquired by condemnation

of Properties

Proposed budgets for organizations carrying out Activity:

Responsible Organization Organization Type Proposed Budget

Hardin, County of Local Government \$ 1,541,710.00

Location Description:

Activities shall take place in Hardin County. Zip Codes 77374, 77376, 77519, 77585, 77616, 77625, 77656, 77657, 77659, 77663 and 77664.

Activity Description:

Hardin County will provide an acquisition program for residential dwellings affected by Hurricane Harvey. Assistance will be provided to homeowners who are located in a floodplain or reside in a repetitive flood area and who agree to relocate to outside the floodplain or a location of reduced flood risk. These activities will meet low to moderate income national objective.

Environmental Assessment: UNDERWAY

Environmental Reviews: None

Activity Attributes: None



Grantee Activity Number: LBAP_HMID_LMB_20-066-043-

C300 JasperCounty

Activity Title: Buyout Program

Activity Type:

Acquisition - buyout of residential properties

Project Number:

0007

Projected Start Date:

04/13/2020

Project Draw Block by HUD:

Not Blocked

Activity Draw Block by HUD:

Not Blocked

Block Drawdown By Grantee:

Not Blocked

National Objective:

Low/Mod: Benefit to low- and moderate-income persons/families

Activity Status:

Under Way

Project Title:

Local Buyout/Acquisition Program

Projected End Date:

06/30/2026

Project Draw Block Date by HUD:

08/18/2026 by Steven Edwards

Activity Draw Block Date by HUD:

Total Budget:

Grant Number Total Budget Most Impacted and Distressed Budget

B-17-DM-48-0001 \$ 874,914.07 \$ 874,914.07

B-18-DP-48-0001 \$ 0.00 \$ 0.00

<u>Total:</u> **\$874,914.07 \$874,914.07**

Other Funds: \$ 0.00

Total: \$ 874,914.07

Benefit Report Type:

Direct (Households)

Ancillary Activities

None

Projected BeneficiariesTotalLowModLow/Mod%# Owner Households44100.00# of Households44100.00

Projected Accomplishments
of Singlefamily Units
4



Activity funds eligible for DREF (Ike Only)

Total acquisition compensation to owners

of Parcels acquired voluntarily

of Parcels acquired by admin settlement

of Parcels acquired by condemnation

of Properties

Proposed budgets for organizations carrying out Activity:

Jasper County Local Government \$874,914.07

Location Description:

Activities shall take place in Jasper County. Zip Codes 75931, 77951, 77956, 77612 and 77615.

Activity Description:

Jasper County will provide a buyout program for residential dwellings affected by Hurricane Harvey. Assistance will be provided to homeowners who are located in a floodplain or reside in a repetitive flood area and who agree to relocate to outside the floodplain or a location of reduced flood risk. These activities will meet low to moderate income national objective.

Environmental Assessment: UNDERWAY

Environmental Reviews: None

Activity Attributes: None



Grantee Activity Number: LBAP HMID LMB 20-066-044-C314 Beaumont

Activity Title: Buyout Program

Activity Type:

Acquisition - buyout of residential properties

Project Number:

0007

Projected Start Date:

04/30/2020

Project Draw Block by HUD:

Not Blocked

Activity Draw Block by HUD:

Not Blocked

Block Drawdown By Grantee:

Not Blocked

National Objective:

Low/Mod: Benefit to low- and moderate-income persons/families

Activity Status:

Under Way

Project Title:

Local Buyout/Acquisition Program

Projected End Date:

05/31/2026

Project Draw Block Date by HUD:

08/18/2026 by Steven Edwards

Activity Draw Block Date by HUD:

Total Budget:

Grant Number Total Budget Most Impacted and Distressed Budget

B-17-DM-48-0001 \$ 1,383,102.41 \$ 1,383,102.41

B-18-DP-48-0001 \$ 0.00 \$ 0.00

\$ 1,383,102.41 Total: \$ 1,383,102.41

Other Funds: \$ 0.00

Total: \$ 1,383,102.41

Benefit Report Type:

Direct (Households)

Ancillary Activities

None

Projected Beneficiaries Total Mod Low/Mod% Low # Owner Households 100.00 100.00 # of Households 8 8

Projected Accomplishments Total # of Singlefamily Units 8 # of Housing Units



8

Activity funds eligible for DREF (Ike Only)

Total acquisition compensation to owners

of Parcels acquired voluntarily

of Parcels acquired by admin settlement

of Parcels acquired by condemnation

of Properties

Proposed budgets for organizations carrying out Activity:

Responsible Organization

Beaumont

Organization Type

Local Government

\$1,383,102.41

Location Description:

Activities shall take place in City of Beaumont. Zip Codes 77701 - 77703, 77705 - 77709 and 77713.

Activity Description:

The City of Beaumont will provide a buyout program for residential dwellings affected by Hurricane Harvey. Assistance will be provided to homeowners who are located in a floodplain or reside in a repetitive flood area and who agree to relocate to outside the floodplain or a location of reduced flood risk. These activities will meet low to moderate income national objective.

Environmental Assessment: UNDERWAY

Environmental Reviews: None

Activity Attributes: None



Grantee Activity Number: LBAP_HMID_LMB_20-066-048-

C526 OrangeCounty

Activity Title: Buyout Program

Activity Type:

Acquisition - buyout of residential properties

Project Number:

0007

Projected Start Date:

07/02/2020

Project Draw Block by HUD:

Not Blocked

Activity Draw Block by HUD:

Not Blocked

Block Drawdown By Grantee:

Not Blocked

National Objective:

Low/Mod: Benefit to low- and moderate-income persons/families

Activity Status:

Under Way

Project Title:

Local Buyout/Acquisition Program

Projected End Date:

02/28/2026

Project Draw Block Date by HUD:

08/18/2026 by Steven Edwards

Activity Draw Block Date by HUD:

Total Budget:

Grant Number Total Budget Most Impacted and Distressed Budget

B-17-DM-48-0001 \$ 502,317.34 \$ 502,317.34

B-18-DP-48-0001 \$ 0.00 \$ 0.00

<u>Total:</u> **\$ 502,317.34 \$ 502,317.34**

Other Funds: \$ 0.00

Total: \$ 502,317.34

Benefit Report Type:

Direct (Households)

Ancillary Activities

None

Projected Beneficiaries	Total	Low	Mod	Low/Mod%
# Renter Households				0.0
# Owner Households	2		2	100.00
# of Households	2		2	100.00

Projected Accomplishments Total



# of Singlefamily Units	2
-------------------------	---

of Multifamily Units

of Housing Units 2

Activity funds eligible for DREF (Ike Only)

Total acquisition compensation to owners

of Parcels acquired voluntarily

of Parcels acquired by admin settlement

of Parcels acquired by condemnation

of Properties

Proposed budgets for organizations carrying out Activity:

Responsible OrganizationOrganization TypeProposed BudgetOrange CountyUnknown\$ 502,317.34

Location Description:

Activities shall take place in Orange County. Zip Codes 77611, 77630, 77632, 77639 and 77662.

Activity Description:

Orange County will provide a buyout program for residential dwellings affected by Hurricane Harvey. Assistance will be provided to homeowners who are located in a floodplain or reside in a repetitive flood area and who agree to relocate to outside the floodplain or a location of reduced flood risk. These activities will meet low to moderate income national objective.

Environmental Assessment: UNDERWA	Environmental	Assessment:	UNDERWAY
-----------------------------------	---------------	-------------	----------

Environmental Reviews: None

Activity Attributes: None



Grantee Activity Number: LBAP_HMID_LMB_20-066-049-

C772 LeagueCity ACQ

Activity Title: Acquisition Program

Activity Type:

Acquisition - buyout of residential properties

Project Number:

0007

Projected Start Date:

03/26/2021

Project Draw Block by HUD:

Not Blocked

Activity Draw Block by HUD:

Not Blocked

Block Drawdown By Grantee:

Not Blocked

National Objective:

Low/Mod: Benefit to low- and moderate-income persons/families

Activity Status:

Under Way

Project Title:

Local Buyout/Acquisition Program

Projected End Date:

04/30/2026

Project Draw Block Date by HUD:

08/18/2026 by Steven Edwards

Activity Draw Block Date by HUD:

Total Budget:

Grant Number Total Budget Most Impacted and Distressed Budget

B-17-DM-48-0001 \$ 111,052.06 \$ 111,052.06

B-18-DP-48-0001 \$ 0.00 \$ 0.00

<u>Total:</u> **\$ 111,052.06 \$ 111,052.06**

Other Funds: \$ 0.00

Total: \$ 111,052.06

Benefit Report Type:

Direct (Households)

Ancillary Activities

None

Projected Beneficiaries

Total

Low Mod

Low/Mod%

Renter Households

Owner Households 0.0

of Households 0.0

Projected Accomplishments Total



# of	Sing	lefamil	y Units
------	------	---------	---------

of Multifamily Units

of Housing Units

Activity funds eligible for DREF (Ike Only)

Total acquisition compensation to owners

of Parcels acquired voluntarily

of Parcels acquired by admin settlement

of Parcels acquired by condemnation

of Properties

Proposed budgets for organizations carrying out Activity:

Responsible OrganizationOrganization TypeProposed BudgetLeague CityUnknown\$ 111,052.06

Location Description:

Activities shall take place in the City of League City. Zip Codes 77539, 77546 and 77573.

Activity Description:

The City of League City will provide a buyout program for residential dwellings affected by Hurricane Harvey. Assistance will be provided to homeowners who are located in a floodplain or reside in a repetitive flood area and who agree to relocate to outside the floodplain or a location of reduced flood risk. These activities will meet low to moderate income national objective.

Environmental Assessment: UNDERWAY

Environmental Reviews: None

Activity Attributes: None



Grantee Activity Number: LBAP_HMID_LMH_20-066-001-

B956 MontgomeryCounty DPA

Activity Title: Homeownership Assistance

Activity Type:

Homeownership Assistance to low- and moderate-income

Project Number:

0007

Projected Start Date:

11/24/2019

Project Draw Block by HUD:

Not Blocked

Activity Draw Block by HUD:

Not Blocked

Block Drawdown By Grantee:

Not Blocked

National Objective:

Low/Mod: Benefit to low- and moderate-income persons/families

Activity Status:

Under Way

Project Title:

Local Buyout/Acquisition Program

Projected End Date:

12/31/2026

Project Draw Block Date by HUD:

08/18/2026 by Steven Edwards

Activity Draw Block Date by HUD:

Total Budget:

Grant Number Total Budget Most Impacted and Distressed Budget

B-17-DM-48-0001 \$ 525,000.00 \$ 525,000.00

B-18-DP-48-0001 \$ 0.00 \$ 0.00

<u>Total:</u> **\$ 525,000.00 \$ 525,000.00**

Other Funds: \$ 0.00

Total: \$ 525,000.00

Benefit Report Type:

Direct (Households)

Ancillary Activities

None

 Projected Beneficiaries
 Total
 Low
 Mod
 Low/Mod%

 # Owner Households
 15
 15
 100.00

 # of Households
 15
 15
 100.00

Projected Accomplishments
of Singlefamily Units

15



of Housing Units 15

Proposed budgets for organizations carrying out Activity:

Responsible Organization Organization Type Proposed Budget

Montgomery County Local Government \$ 525,000.00

Location Description:

Activities shall take place in Montgomery County, specifically throughout the City of Patton Village. Zip Codes 77301 - 77306, 77316, 77318, 77328, 77333, 77339, 77535 - 77538, 77362, 77365, 77372, 77378, 77380 - 77382, 77384 - 77386, 77387 and 77447.

Activity Description:

Montgomery County will provide a buyout program for residential dwellings affected by Hurricane Harvey. Assistance will be provided to homeowners who are located in a floodplain or reside in a repetitive flood area and who agree to relocate to outside the floodplain or a location of reduced flood risk. Once these households have completed the acquisition process the land will be used as a water retention area for future flooding benefitting the City of Patton Village. These activities will meet low to moderate income national objective.

Environmental Assessment: EXEMPT

Environmental Reviews: None

Activity Attributes: None



Grantee Activity Number: LBAP_HMID_LMH_20-066-001-

B956 MontgomeryCounty RA

Activity Title: Buyout Program - Relocation Assistance

Activity Type:

Relocation payments and assistance

Project Number:

0007

Projected Start Date:

11/25/2019

Project Draw Block by HUD:

Not Blocked

Activity Draw Block by HUD:

Not Blocked

Block Drawdown By Grantee:

Not Blocked

National Objective:

Low/Mod: Benefit to low- and moderate-income persons/families

Activity Status:

Under Way

Project Title:

Local Buyout/Acquisition Program

Projected End Date:

12/31/2026

Project Draw Block Date by HUD:

08/18/2026 by Steven Edwards

Activity Draw Block Date by HUD:

Total Budget:

Grant Number Total Budget Most Impacted and Distressed Budget

B-17-DM-48-0001 \$ 1,176,000.00 \$ 1,176,000.00

B-18-DP-48-0001 \$ 0.00 \$ 0.00

<u>Total:</u> **\$ 1,176,000.00 \$ 1,176,000.00**

Other Funds: \$ 0.00

Total: \$ 1,176,000.00

Benefit Report Type:

Direct (Households)

Ancillary Activities

None

Projected Beneficiaries	Total	Low	Mod	Low/Mod%
# Renter Households	3		3	100.00
# Owner Households	24		24	100.00
# of Households	27		27	100.00

Projected Accomplishments Total



Activity funds eligible for DREF (Ike Only)
of Non-business Organizations benefitting
of Businesses

Proposed budgets for organizations carrying out Activity:

Responsible Organization Organization Type Proposed Budget

Montgomery Unknown \$ 0.00

Montgomery County Local Government \$ 928,491.09

Location Description:

Activities shall take place in Montgomery County. Zip Codes 77301 - 77306, 77316, 77318, 77328, 77333, 77339, 77535 - 77538, 77362, 77365, 77372, 77378, 77380 - 77382, 77384 - 77386, 77387 and 77447.

Activity Description:

Montgomery County will provide a buyout program for residential dwellings affected by Hurricane Harvey. Assistance will be provided to homeowners who are located in a floodplain or reside in a repetitive flood area and who agree to relocate to outside the floodplain or a location of reduced flood risk. These activities will meet low to moderate income national objective.

Environmental Assessment: EXEMPT

Environmental Reviews: None

Activity Attributes: None



Grantee Activity Number: LBAP_HMID_LMH_20-066-004-

C033 VictoriaCounty RA

Activity Title: Buyout Program - Relocation Assistance

Activity Type:

Relocation payments and assistance

Project Number:

0007

Projected Start Date:

12/02/2019

Project Draw Block by HUD:

Not Blocked

Activity Draw Block by HUD:

Not Blocked

Block Drawdown By Grantee:

Not Blocked

National Objective:

Low/Mod: Benefit to low- and moderate-income persons/families

Activity Status:

Under Way

Project Title:

Local Buyout/Acquisition Program

Projected End Date:

10/31/2024

Project Draw Block Date by HUD:

08/18/2026 by Steven Edwards

Activity Draw Block Date by HUD:

Total	Budget:
IULAI	Buuget:

rotal Buageti		
Grant Number	Total Budget	Most Impacted and Distressed Budget
B-17-DM-48-0001	\$ 46.42	\$ 46.42
B-18-DP-48-0001	\$ 0.00	\$ 0.00
<u>Total:</u>	<u>\$ 46.42</u>	<u>\$ 46.42</u>
Other Funds:	\$ 0.00	
Total:	\$ 46.42	

Benefit Report Type:

Direct (Households)

Ancillary Activities

Projected Beneficiaries	Total	Low	Mod	Low/Mod%
# Renter Households				0.0
# Owner Households	3		3	100.00
# of Households	3		3	100.00



Victoria County Unknown \$ 46.42

Location Description:

Activities shall take place in Victoria County. Zip Codes 77901 - 77905, 77951, 77968, 77973, 77974, 77976, 77977, 77988 and 77995.

Activity Description:

Victoria County will provide a buyout program for residential dwellings affected by Hurricane Harvey. Assistance will be provided to homeowners who are located in a floodplain or reside in a repetitive flood area and who agree to relocate to outside the floodplain or a location of reduced flood risk. These activities will meet the low to moderate national objective.

Environmental Assessment	EXEMPT		
Environmental Reviews:	None		
Activity Attributes:	None		
Activity Supporting Documents:		None	



Grantee Activity Number: LBAP_HMID_LMH_20-066-005-

C034 Wharton RA

Activity Title: Relocation Assistance

Activity Type:

Relocation payments and assistance

Project Number:

0007

Projected Start Date:

11/22/2019

Project Draw Block by HUD:

Not Blocked

Activity Draw Block by HUD:

Not Blocked

Block Drawdown By Grantee:

Not Blocked

National Objective:

Low/Mod: Benefit to low- and moderate-income persons/families

Activity Status:

Under Way

Project Title:

Local Buyout/Acquisition Program

Projected End Date:

12/31/2025

Project Draw Block Date by HUD:

08/18/2026 by Steven Edwards

Activity Draw Block Date by HUD:

Total Budget:

Grant Number Total Budget Most Impacted and Distressed Budget

B-17-DM-48-0001 \$ 718,547.70 \$ 718,547.70

B-18-DP-48-0001 \$ 0.00 \$ 0.00

<u>Total:</u> **\$718,547.70 \$718,547.70**

Other Funds: \$ 0.00

Total: \$ 718,547.70

Benefit Report Type:

Direct (Households)

Ancillary Activities

Projected Beneficiaries	Total	Low	Mod	Low/Mod%
# Renter Households	6		6	100.00
# Owner Households				0.0
# of Households	6		6	100.00



Responsible OrganizationOrganization TypeProposed BudgetWhartonLocal Government\$ 718,547.70

Location Description:

Activities shall take place in the City of Wharton. Zip Code 77488.

Activity Description:

The City of Wharton will provide a buyout program for residential dwellings affected by Hurricane Harvey. Assistance will be provided to homeowners who are located in a floodplain or reside in a repetitive flood area and who agree to relocate to outside the floodplain or a location of reduced flood risk. These activities will meet the low to moderate income housing national objective.

Environmental Assessment: EXEMPT

Environmental Reviews: None

Activity Attributes: None



Grantee Activity Number: LBAP HMID LMH 20-066-007-

C041 Victoria RA

Activity Title: Relocation Assistance

Activity Type:

Relocation payments and assistance

Project Number:

0007

Projected Start Date:

11/08/2019

Project Draw Block by HUD:

Not Blocked

Activity Draw Block by HUD:

Not Blocked

Block Drawdown By Grantee:

Not Blocked

National Objective:

Low/Mod: Benefit to low- and moderate-income persons/families

Activity Status:

Under Way

Project Title:

Local Buyout/Acquisition Program

Projected End Date:

06/30/2026

Project Draw Block Date by HUD:

08/18/2026 by Steven Edwards

Activity Draw Block Date by HUD:

Total Budget:

Grant Number Total Budget Most Impacted and Distressed Budget

B-17-DM-48-0001 \$ 109,294.22 \$ 109,294.22

B-18-DP-48-0001 \$ 0.00 \$ 0.00

<u>Total:</u> **\$ 109,294.22 \$ 109,294.22**

Other Funds: \$ 0.00

Total: \$ 109,294.22

Benefit Report Type:

Direct (Households)

Ancillary Activities

Projected Beneficiaries	Total	Low	Mod	Low/Mod%
# Renter Households				0.0
# Owner Households	2		2	100.00
# of Households	2		2	100.00



Responsible Organization Organization Type Proposed Budget Victoria, City of (INC)

Local Government

\$ 109,294.22

Location Description:

Activities shall take place in the City of Victoria. Zip Codes 77901 - 77905.

Activity Description:

The City of Victoria will provide a buyout program for residential dwellings affected by Hurricane Harvey. Assistance will be provided to homeowners who are located in a floodplain or reside in a repetitive flood area and who agree to relocate to outside the floodplain or a location of reduced flood risk. These activities will meet low to moderate income national objective.

Environmental Assessment: EXEMPT

Environmental Reviews: None

Activity Attributes: None



Grantee Activity Number: LBAP HMID LMH 20-066-008-

C043_TexasCity_RA

Activity Title: Relocation Assistance

Activity Type:

Relocation payments and assistance

Project Number:

0007

Projected Start Date:

11/13/2019

Project Draw Block by HUD:

Not Blocked

Activity Draw Block by HUD:

Not Blocked

Block Drawdown By Grantee:

Not Blocked

National Objective:

Low/Mod: Benefit to low- and moderate-income persons/families

Activity Status:

Under Way

Project Title:

Local Buyout/Acquisition Program

Projected End Date:

10/31/2024

Project Draw Block Date by HUD:

08/18/2026 by Steven Edwards

Activity Draw Block Date by HUD:

Total Budget:

Grant Number Total Budget Most Impacted and Distressed Budget

B-17-DM-48-0001 \$ 85.72 \$ 85.72 B-18-DP-48-0001 \$ 0.00 \$ 0.00 Total: \$ 85.72 \$ 85.72

Other Funds: \$ 0.00

Total: \$ 85.72

Benefit Report Type:

Direct (Households)

Ancillary Activities

Projected Beneficiaries	Total	Low	Mod	Low/Mod%
# Renter Households	2		2	100.00
# Owner Households				0.0
# of Households	2		2	100.00



Responsible OrganizationOrganization TypeProposed BudgetTexas CityUnknown\$ 85.72

Location Description:

Activities shall take place in the City of Texas City. Zip Codes 77539,77568,77590 - 77592 and 77951.

Activity Description:

The City of Texas City will provide a buyout program for residential dwellings affected by Hurricane Harvey. Assistance will be provided to homeowners who are located in a floodplain or reside in a repetitive flood area and who agree to relocate to outside the floodplain or a location of reduced flood risk. These activities will meet the low to moderate income national objective.

Environmental Assessment:	EXEMPT		
Environmental Reviews:	None		
Activity Attributes:	None		
Activity Supporting Documents:		None	



Grantee Activity Number: LBAP HMID LMH 20-066-009-

C052 WhartonCounty RA

Activity Title: Buyout Program - Relocation Assistance

Activity Type:

Relocation payments and assistance

Project Number:

0007

Projected Start Date:

11/14/2019

Project Draw Block by HUD:

Not Blocked

Activity Draw Block by HUD:

Not Blocked

Block Drawdown By Grantee:

Not Blocked

National Objective:

Low/Mod: Benefit to low- and moderate-income persons/families

Activity Status:

Under Way

Project Title:

Local Buyout/Acquisition Program

Projected End Date:

10/31/2025

Project Draw Block Date by HUD:

08/18/2026 by Steven Edwards

Activity Draw Block Date by HUD:

Total Budget:

Grant Number Total Budget Most Impacted and Distressed Budget

B-17-DM-48-0001 \$ 155,000.00 \$ 155,000.00

B-18-DP-48-0001 \$ 0.00 \$ 0.00

<u>Total:</u> **\$ 155,000.00 \$ 155,000.00**

Other Funds: \$ 0.00

Total: \$ 155,000.00

Benefit Report Type:

Direct (Households)

Ancillary Activities

Projected Beneficiaries	Total	Low	Mod	Low/Mod%
# Renter Households				0.0
# Owner Households	4		4	100.00
# of Households	4		4	100.00



Responsible Organization

Organization Type

Proposed Budget

Wharton, County of

Local Government

\$ 155,000.00

Location Description:

Activities shall take place in Wharton County. Zip Codes 77420, 77432, 77435, 77436, 77437, 77443, 77448, 77453, 77454, 77455, 77467 and 77488.

Activity Description:

Wharton County will provide a buyout program for residential dwellings affected by Hurricane Harvey. Assistance will be provided to homeowners who are located in a floodplain or reside in a repetitive flood area and who agree to relocate to outside the floodplain or a location of reduced flood risk. These activities will meet low to moderate income national objective.

Environmental Assessment	: EXEMPT		
Environmental Reviews:	None		
Activity Attributes:	None		
Activity Supporting Documents:		None	



Grantee Activity Number: LBAP_HMID_LMH_20-066-010-

C063_FayetteCounty_RA

Activity Title: Buyout Program - Relocation Assistance

Activity Type:

Relocation payments and assistance

Project Number:

0007

Projected Start Date:

11/21/2019

Project Draw Block by HUD:

Not Blocked

Activity Draw Block by HUD:

Not Blocked

Block Drawdown By Grantee:

Not Blocked

National Objective:

Low/Mod: Benefit to low- and moderate-income persons/families

Activity Status:

Under Way

Project Title:

Local Buyout/Acquisition Program

Projected End Date:

06/30/2025

Project Draw Block Date by HUD:

08/18/2026 by Steven Edwards

Activity Draw Block Date by HUD:

Total Budget:

Grant Number Total Budget Most Impacted and Distressed Budget

B-17-DM-48-0001 \$ 430,116.77 \$ 430,116.77

B-18-DP-48-0001 \$ 0.00 \$ 0.00

<u>Total:</u> **\$430,116.77 \$430,116.77**

Other Funds: \$ 0.00

Total: \$ 430,116.77

Benefit Report Type:

Direct (Households)

Ancillary Activities

Projected Beneficiaries	Total	Low	Mod	Low/Mod%
# Renter Households				0.0
# Owner Households	11		11	100.00
# of Households	11		11	100.00



Responsible Organization

Organization Type

Proposed Budget

Fayette, County of

Local Government

\$ 430,116.77

Location Description:

Activities shall take place in Fayette County. Zip Codes 78932, 78938, 78940, 78941, 78945, 78946, 78949, 78952, 78954, 78956, 78960, 78961 and 78963.

Activity Description:

Activity Supporting Documents:

Fayette County will provide a buyout program for residential dwellings affected by Hurricane Harvey. Assistance will be provided to homeowners who are located in a floodplain or reside in a repetitive flood area and who agree to relocate to outside the floodplain or a location of reduced flood risk. These activities will meet low to moderate income national objective.

Environmental Assessm	ent: EXEMPT
Environmental Reviews:	None
Activity Attributes:	None



Grantee Activity Number: LBAP_HMID_LMH_20-066-013-

C095_LibertyCounty_RA

Activity Title: Relocation Assistance

Activity Type:

Relocation payments and assistance

Project Number:

0007

Projected Start Date:

11/12/2019

Project Draw Block by HUD:

Not Blocked

Activity Draw Block by HUD:

Not Blocked

Block Drawdown By Grantee:

Not Blocked

National Objective:

Low/Mod: Benefit to low- and moderate-income persons/families

Activity Status:

Under Way

Project Title:

Local Buyout/Acquisition Program

Projected End Date:

04/30/2026

Project Draw Block Date by HUD:

08/18/2026 by Steven Edwards

Activity Draw Block Date by HUD:

Total Budget:

Grant Number Total Budget Most Impacted and Distressed Budget

B-17-DM-48-0001 \$ 486,055.58 \$ 486,055.58

B-18-DP-48-0001 \$ 0.00 \$ 0.00

<u>Total:</u> **\$486,055.58 \$486,055.58**

Other Funds: \$ 0.00

Total: \$ 486,055.58

Benefit Report Type:

Direct (Households)

Ancillary Activities

Projected Beneficiaries	Total	Low	Mod	Low/Mod%
# Renter Households				0.0
# Owner Households	26		26	100.00
# of Households	26		26	100.00



Responsible Organization

Organization Type

Proposed Budget

Liberty County Local Government \$486,055.58

Location Description:

Activities shall take place in Liberty County. Zip Codes 77327, 77328, 77336, 77357, 77368, 77369, 77372, 77533, 77535, 77538, 77561, 77564, 77575 and 77582.

Activity Description:

Liberty County will provide a buyout program for residential dwellings affected by Hurricane Harvey. Assistance will be provided to homeowners who are located in a floodplain or reside in a repetitive flood area and who agree to relocate to outside the floodplain or a location of reduced flood risk. These activities will meet the low to moderate income national objective.

Environmental Assessment: EXEMPT

Environmental Reviews: None

Activity Attributes: None



Grantee Activity Number: LBAP_HMID_LMH_20-066-015-

C108 NewtonCounty DPA

Activity Title: Buyout Program - Down-Payment Assistance

Activity Type:

Homeownership Assistance to low- and moderate-income

Project Number:

0007

Projected Start Date:

12/06/2019

Project Draw Block by HUD:

Not Blocked

Activity Draw Block by HUD:

Not Blocked

Block Drawdown By Grantee:

Not Blocked

National Objective:

Low/Mod: Benefit to low- and moderate-income persons/families

Activity Status:

Under Way

Project Title:

Local Buyout/Acquisition Program

Projected End Date:

03/31/2026

Project Draw Block Date by HUD:

08/18/2026 by Steven Edwards

Activity Draw Block Date by HUD:

Total Budget:

Grant Number Total Budget Most Impacted and Distressed Budget

B-17-DM-48-0001 \$ 200,000.00 \$ 200,000.00

B-18-DP-48-0001 \$ 0.00 \$ 0.00

<u>Total:</u> **\$ 200,000.00 \$ 200,000.00**

Other Funds: \$ 0.00

Total: \$ 200,000.00

Benefit Report Type:

Direct (Households)

Ancillary Activities

None

Projected BeneficiariesTotalLowModLow/Mod%# Owner Households1414100.00# of Households1414100.00

Projected Accomplishments
of Singlefamily Units

14



of Housing Units 14

Proposed budgets for organizations carrying out Activity:

Responsible Organization Organization Type Proposed Budget

Newton County Local Government \$200,000.00

Location Description:

Activities shall take place in Newton County. Zip Codes 75928, 75932, 75933, 75951, 75966, 75977, 77612, 77614, 77626 and 77632.

Activity Description:

Newton County will provide a buyout program for residential dwellings affected by Hurricane Harvey. Assistance will be provided to homeowners who are located in a floodplain or reside in a repetitive flood area and who agree to relocate to outside the floodplain or a location of reduced flood risk. These activities will meet low to moderate income national objective.

Environmental Assessment: EXEMPT

Environmental Reviews: None

Activity Attributes: None



Grantee Activity Number: LBAP_HMID_LMH_20-066-015-

C108 NewtonCounty RA

Activity Title: Buyout Program - Relocation Assistance

Activity Type:

Relocation payments and assistance

Project Number:

0007

Projected Start Date:

12/06/2019

Project Draw Block by HUD:

Not Blocked

Activity Draw Block by HUD:

Not Blocked

Block Drawdown By Grantee:

Not Blocked

National Objective:

Low/Mod: Benefit to low- and moderate-income persons/families

Activity Status:

Under Way

Project Title:

Local Buyout/Acquisition Program

Projected End Date:

03/31/2026

Project Draw Block Date by HUD:

08/18/2026 by Steven Edwards

Activity Draw Block Date by HUD:

Total Budget:

Grant Number Total Budget Most Impacted and Distressed Budget

B-17-DM-48-0001 \$ 240,000.00 \$ 240,000.00

B-18-DP-48-0001 \$ 0.00 \$ 0.00

<u>Total:</u> **\$240,000.00 \$240,000.00**

Other Funds: \$ 0.00

Total: \$ 240,000.00

Benefit Report Type:

Direct (Households)

Ancillary Activities

Projected Beneficiaries	Total	Low	Mod	Low/Mod%
# Owner Households	14		14	100.00
# of Households	14		14	100.00



Responsible Organization Organization Type Proposed Budget

Newton County Local Government \$240,000.00

Location Description:

Activities shall take place in Newton County. Zip Codes 75928, 75932, 75933, 75951, 75966, 75977, 77612, 77614, 77626 and 77632.

Activity Description:

Newton County will provide a buyout program for residential dwellings affected by Hurricane Harvey. Assistance will be provided to homeowners who are located in a floodplain or reside in a repetitive flood area and who agree to relocate to outside the floodplain or a location of reduced flood risk. These activities will meet low to moderate income national objective.

Environmental Assessment:	EXEMPT		
Environmental Reviews:	None		
Activity Attributes:	None		
Activity Supporting Documents:		None	



Grantee Activity Number: LBAP_HMID_LMH_20-066-017-

C123 CorpusChristi RA

Activity Title: Buyout Program

Activity Type:

Relocation payments and assistance

Project Number:

0007

Projected Start Date:

01/09/2020

Project Draw Block by HUD:

Not Blocked

Activity Draw Block by HUD:

Not Blocked

Block Drawdown By Grantee:

Not Blocked

National Objective:

Low/Mod: Benefit to low- and moderate-income persons/families

Activity Status:

Under Way

Project Title:

Local Buyout/Acquisition Program

Projected End Date:

08/31/2025

Project Draw Block Date by HUD:

08/18/2026 by Steven Edwards

Activity Draw Block Date by HUD:

Total Budget:

Grant Number Total Budget Most Impacted and Distressed Budget

B-17-DM-48-0001 \$ 5,000.00 \$ 5,000.00 B-18-DP-48-0001 \$ 0.00 \$ 0.00

<u>Total:</u> **\$5,000.00 \$5,000.00**

Other Funds: \$ 0.00

Total: \$ 5,000.00

Benefit Report Type:

Direct (Households)

Ancillary Activities

None

Projected Beneficiaries	Total	Low	Mod	Low/Mod%
# Renter Households				0.0
# Owner Households	1		1	100.00
# of Households	1		1	100.00

Projected Accomplishments Total



Corpus Christi, City Of Local Government \$5,000.00

Location Description:

Activities shall take place in the City of Corpus Christi. Zip Codes 78401 - 78419 and 78471 - 78477.

Activity Description:

The City of Corpus Christi will provide a buyout program for residential dwellings affected by Hurricane Harvey. Assistance will be provided to homeowners who are located in a floodplain or reside in a repetitive flood area and who agree to relocate to outside the floodplain or a location of reduced flood risk. These activities will meet low to moderate income national objective.

Environmental Assessment: EXEMPT

Environmental Reviews: None

Activity Attributes: None

Activity Supporting Documents: None



Proposed Budget

Grantee Activity Number: LBAP_HMID_LMH_20-066-018-

C125 PolkCounty RA

Activity Title: Buyout Program - Relocation Assistance

Activity Type:

Relocation payments and assistance

Project Number:

0007

Projected Start Date:

12/16/2019

Project Draw Block by HUD:

Not Blocked

Activity Draw Block by HUD:

Not Blocked

Block Drawdown By Grantee:

Not Blocked

National Objective:

Low/Mod: Benefit to low- and moderate-income persons/families

Activity Status:

Under Way

Project Title:

Local Buyout/Acquisition Program

Projected End Date:

03/31/2026

Project Draw Block Date by HUD:

08/18/2026 by Steven Edwards

Activity Draw Block Date by HUD:

Total Budget:

Grant Number Total Budget Most Impacted and Distressed Budget

B-17-DM-48-0001 \$ 95,000.00 \$ 95,000.00 B-18-DP-48-0001 \$ 0.00 \$ 0.00

<u>Total:</u> <u>\$ 95,000.00</u> <u>\$ 95,000.00</u>

Other Funds: \$ 0.00

Total: \$ 95,000.00

Benefit Report Type:

Direct (Households)

Ancillary Activities

None

Projected Beneficiaries	Total	Low	Mod	Low/Mod%
# Renter Households				0.0
# Owner Households	5		5	100.00
# of Households	5		5	100.00

Projected Accomplishments Total



Polk County Unknown \$95,000.00

Location Description:

Activities shall take place in Polk County. Zip Codes 75934, 75939, 75960, 77326, 77332, 77335, 77350, 77351, 77360 and 77399.

Activity Description:

Polk County will provide a buyout program for residential dwellings affected by Hurricane Harvey. Assistance will be provided to homeowners who are located in a floodplain or reside in a repetitive flood area and who agree to relocate to outside the floodplain or a location of reduced flood risk. These activities will meet low to moderate income national objective.

Environmental Assessment: EXEMPT

Environmental Reviews: None

Activity Attributes: None



Grantee Activity Number: LBAP_HMID_LMH_20-066-020-

C135_SanJacintoCounty_RA

Activity Title: Buyout Program - Relocation Assistance

Activity Type:

Relocation payments and assistance

Project Number:

0007

Projected Start Date:

01/19/2020

Project Draw Block by HUD:

Not Blocked

Activity Draw Block by HUD:

Not Blocked

Block Drawdown By Grantee:

Not Blocked

National Objective:

Low/Mod: Benefit to low- and moderate-income persons/families

Activity Status:

Under Way

Project Title:

Local Buyout/Acquisition Program

Projected End Date:

04/30/2026

Project Draw Block Date by HUD:

08/18/2026 by Steven Edwards

Activity Draw Block Date by HUD:

Total Budget:

Grant Number Total Budget Most Impacted and Distressed Budget

B-17-DM-48-0001 \$ 550,000.00 \$ 550,000.00

B-18-DP-48-0001 \$ 0.00 \$ 0.00

<u>Total:</u> **\$550,000.00 \$550,000.00**

Other Funds: \$ 0.00

Total: \$ 550,000.00

Benefit Report Type:

Direct (Households)

Ancillary Activities

Projected Beneficiaries	Total	Low	Mod	Low/Mod%
# Renter Households				0.0
# Owner Households	18		18	100.00
# of Households	18		18	100.00



Responsible OrganizationOrganization TypeProposed BudgetSan Jacinto CountyUnknown\$ 550,000.00

Location Description:

Activities shall take place in San Jacinto County. Zip Codes 77320, 77328, 77331, 77340, 77358, 77359, 77364, 77371 and 77378.

Activity Description:

San Jacinto County will provide a buyout program for residential dwellings affected by Hurricane Harvey. Assistance will be provided to homeowners who are located in a floodplain or reside in a repetitive flood area and who agree to relocate to outside the floodplain or a location of reduced flood risk. These activities will meet low to moderate income national objective.

Environmental Assessment	EXEMPT		
Environmental Reviews:	None		
Activity Attributes:	None		
Activity Supporting Documents:		None	



Grantee Activity Number: LBAP_HMID_LMH_20-066-023-

C168 Vidor DPA

Activity Title: Buyout Program - Down-Payment Assistance

Activity Type:

Homeownership Assistance to low- and moderate-income

Project Number:

0007

Projected Start Date:

01/21/2020

Project Draw Block by HUD:

Not Blocked

Activity Draw Block by HUD:

Not Blocked

Block Drawdown By Grantee:

Not Blocked

National Objective:

Low/Mod: Benefit to low- and moderate-income persons/families

Activity Status:

Under Way

Project Title:

Local Buyout/Acquisition Program

Projected End Date:

08/31/2026

Project Draw Block Date by HUD:

08/18/2026 by Steven Edwards

Activity Draw Block Date by HUD:

Total Budget:

Grant Number Total Budget Most Impacted and Distressed Budget

B-17-DM-48-0001 \$ 245,000.00 \$ 245,000.00

B-18-DP-48-0001 \$ 0.00 \$ 0.00

<u>Total:</u> **\$ 245,000.00 \$ 245,000.00**

Other Funds: \$ 0.00

Total: \$ 245,000.00

Benefit Report Type:

Direct (Households)

Ancillary Activities

None

Projected BeneficiariesTotalLowModLow/Mod%# Owner Households77100.00# of Households77100.00

Projected Accomplishments

of Singlefamily Units

7

of Singlefamily Units



of Housing Units 7

Proposed budgets for organizations carrying out Activity:

Responsible Organization Organization Type Proposed Budget

Vidor Unknown \$ 245,000.00

Location Description:

Activities shall take place in the City of Vidor. Zip Code 77662.

Activity Description:

The City of Vidor will provide a buyout program for residential dwellings affected by Hurricane Harvey. Assistance will be provided to homeowners who are located in a floodplain or reside in a repetitive flood area and who agree to relocate to outside the floodplain or a location of reduced flood risk. These activities will meet low to moderate income national objective.

Environmental Assessment: EXEMPT

Environmental Reviews: None

Activity Attributes: None



Grantee Activity Number: LBAP_HMID_LMH_20-066-023-C168_Vidor_RA

Activity Title: Buyout Program - Relocation Assistance

Activity Type:

Relocation payments and assistance

Project Number:

0007

Projected Start Date:

01/21/2020

Project Draw Block by HUD:

Not Blocked

Activity Draw Block by HUD:

Not Blocked

Block Drawdown By Grantee:

Not Blocked

National Objective:

Low/Mod: Benefit to low- and moderate-income persons/families

Activity Status:

Under Way

Project Title:

Local Buyout/Acquisition Program

Projected End Date:

08/31/2026

Project Draw Block Date by HUD:

08/18/2026 by Steven Edwards

Activity Draw Block Date by HUD:

Total Budget:

Grant Number Total Budget Most Impacted and Distressed Budget

B-17-DM-48-0001 \$ 102,000.00 \$ 102,000.00

B-18-DP-48-0001 \$ 0.00 \$ 0.00

<u>Total:</u> **\$ 102,000.00 \$ 102,000.00**

Other Funds: \$ 0.00

Total: \$ 102,000.00

Benefit Report Type:

Direct (Households)

Ancillary Activities

Projected Beneficiaries	Total	Low	Mod	Low/Mod%
# Owner Households	2		2	100.00
# of Households	2		2	100.00



Responsible OrganizationOrganization TypeProposed BudgetVidorUnknown\$ 102,000.00

Location Description:

Activities shall take place in the City of Vidor. Zip Code 77662.

Activity Description:

The City of Vidor will provide a buyout program for residential dwellings affected by Hurricane Harvey. Assistance will be provided to homeowners who are located in a floodplain or reside in a repetitive flood area and who agree to relocate to outside the floodplain or a location of reduced flood risk. These activities will meet low to moderate income national objective.

Environmental Assessment: EXEMPT

Environmental Reviews: None

Activity Attributes: None

Activity Supporting Documents: None



Grantee Activity Number: LBAP_HMID_LMH_20-066-024-C178_Silsbee

Activity Title: Buyout Program - Relocation Assistance

Activity Type:

Relocation payments and assistance

Project Number:

0007

Projected Start Date:

02/10/2020

Project Draw Block by HUD:

Not Blocked

Activity Draw Block by HUD:

Not Blocked

Block Drawdown By Grantee:

Not Blocked

National Objective:

Low/Mod: Benefit to low- and moderate-income persons/families

Activity Status:

Under Way

Project Title:

Local Buyout/Acquisition Program

Projected End Date:

12/31/2025

Project Draw Block Date by HUD:

08/18/2026 by Steven Edwards

Activity Draw Block Date by HUD:

Total Budget:

Grant Number Total Budget Most Impacted and Distressed Budget

B-17-DM-48-0001 \$ 10,000.00 \$ 10,000.00

B-18-DP-48-0001 \$ 0.00 \$ 0.00

Total: **\$10,000.00 \$10,000.00**

Other Funds: \$ 0.00

Total: \$ 10,000.00

Benefit Report Type:

Direct (Households)

Ancillary Activities

Projected Beneficiaries	Total	Low	Mod	Low/Mod%
# Owner Households	1		1	100.00
# of Households	1		1	100.00



Responsible OrganizationOrganization TypeProposed BudgetSilsbeeUnknown\$ 10,000.00

Location Description:

Activities shall take place in the City of Silsbee. Zip Code 77656.

Activity Description:

The City of Silsbee will provide a Buyout program for residential dwellings affected by Hurricane Harvey. Assistance will be provided to homeowners who are located in a floodplain or reside in a repetitive flood area and who agree to relocate to outside the floodplain or a location of reduced flood risk. These activities will meet low to moderate income national objective.

Environmental Assessment: EXEMPT

Environmental Reviews: None

Activity Attributes: None

Activity Supporting Documents: None



Grantee Activity Number: LBAP_HMID_LMH_20-066-025-

C202 BridgeCity RA

Activity Title: Buyout Program - Relocation Assistance

Activity Type:

Relocation payments and assistance

Project Number:

0007

Projected Start Date:

01/27/2020

Project Draw Block by HUD:

Not Blocked

Activity Draw Block by HUD:

Not Blocked

Block Drawdown By Grantee:

Not Blocked

National Objective:

Low/Mod: Benefit to low- and moderate-income persons/families

Activity Status:

Under Way

Project Title:

Local Buyout/Acquisition Program

Projected End Date:

06/30/2025

Project Draw Block Date by HUD:

08/18/2026 by Steven Edwards

Activity Draw Block Date by HUD:

Total Budget:

Grant Number Total Budget Most Impacted and Distressed Budget

B-17-DM-48-0001 \$ 1,432.29 \$ 1,432.29 B-18-DP-48-0001 \$ 0.00 \$ 0.00

<u>Total:</u> **\$ 1,432.29 \$ 1,432.29**

Other Funds: \$ 0.00

Total: \$ 1,432.29

Benefit Report Type:

Direct (Households)

Ancillary Activities

Projected Beneficiaries	Total	Low	Mod	Low/Mod%
# Renter Households				0.0
# Owner Households	1		1	100.00
# of Households	1		1	100.00



Responsible Organization

Organization Type

Proposed Budget

Bridge City

Local Government

\$ 1,432.29

Location Description:

Activities shall take place in the City of Bridge City. Zip Code 77611.

Activity Description:

The City of Bridge City will provide an acquisition and buyout program for residential dwellings affected by Hurricane Harvey. Assistance will be provided to homeowners who are located in a floodplain or reside in a repetitive flood area and who agree to relocate to outside the floodplain or a location of reduced flood risk. These activities will meet low to moderate income national objective. These activities will meet low to moderate income national objective.

Environmental Assessment: EXEMPT

Environmental Reviews: None

Activity Attributes: None



Grantee Activity Number: LBAP_HMID_LMH_20-066-029-

C223 WestOrange HA

Activity Title: Acquisition Program - Down-Payment

Assistance

Activity Type:

Homeownership Assistance to low- and moderate-income

Project Number:

0007

Projected Start Date:

02/03/2020

Project Draw Block by HUD:

Not Blocked

Activity Draw Block by HUD:

Not Blocked

Block Drawdown By Grantee:

Not Blocked

National Objective:

Low/Mod: Benefit to low- and moderate-income persons/families

Activity Status:

Under Way

Project Title:

Local Buyout/Acquisition Program

Projected End Date:

11/30/2025

Project Draw Block Date by HUD:

08/18/2026 by Steven Edwards

Activity Draw Block Date by HUD:

Total Budget:

Grant Number Total Budget Most Impacted and Distressed Budget

B-17-DM-48-0001 \$ 35,000.00 \$ 35,000.00

B-18-DP-48-0001 \$ 0.00 \$ 0.00

<u>Total:</u> **\$ 35,000.00 \$ 35,000.00**

Other Funds: \$ 0.00

Total: \$ 35,000.00

Benefit Report Type:

Direct (Households)

Ancillary Activities

None

Projected BeneficiariesTotalLowModLow/Mod%# Owner Households11100.00# of Households11100.00

Projected Accomplishments Total

of Singlefamily Units 1



of Housing Units

Proposed budgets for organizations carrying out Activity:

Responsible Organization Organization Type Proposed Budget

CITY OF WEST ORANGE Local Government \$35,000.00

Location Description:

Activities shall take place in the City of West Orange. Zip Code 77630.

Activity Description:

The City of West Orange will provide an acquisition program for residential dwellings affected by Hurricane Harvey. Assistance will be provided to homeowners who are located in a floodplain or reside in a repetitive flood area and who agree to relocate to outside the floodplain or a location of reduced flood risk. These activities will meet low to moderate income national objective.

Environmental Assessment: EXEMPT

Environmental Reviews: None

Activity Attributes: None



Grantee Activity Number: LBAP_HMID_LMH_20-066-029-

C223_WestOrange_RA

Activity Title: Acquisition Program - Relocation Assistance

Activity Type:

Relocation payments and assistance

Project Number:

0007

Projected Start Date:

02/03/2020

Project Draw Block by HUD:

Not Blocked

Activity Draw Block by HUD:

Not Blocked

Block Drawdown By Grantee:

Not Blocked

National Objective:

Low/Mod: Benefit to low- and moderate-income persons/families

Activity Status:

Under Way

Project Title:

Local Buyout/Acquisition Program

Projected End Date:

11/30/2025

Project Draw Block Date by HUD:

08/18/2026 by Steven Edwards

Activity Draw Block Date by HUD:

Total Budget:

Grant Number Total Budget Most Impacted and Distressed Budget

B-17-DM-48-0001 \$ 5,000.00 \$ 5,000.00 B-18-DP-48-0001 \$ 0.00 \$ 0.00

<u>Total:</u> **\$ 5,000.00 \$ 5,000.00**

Other Funds: \$ 0.00

Total: \$ 5,000.00

Benefit Report Type:

Direct (Households)

Ancillary Activities

Projected Beneficiaries	Total	Low	Mod	Low/Mod%
# Owner Households	1		1	100.00
# of Households	1		1	100.00



Responsible Organization

Organization Type

Proposed Budget

CITY OF WEST ORANGE

Local Government

\$ 5,000.00

Location Description:

Activities shall take place in the City of West Orange. Zip Code 77630.

Activity Description:

The City of West Orange will provide an acquisition program for residential dwellings affected by Hurricane Harvey. Assistance will be provided to homeowners who are located in a floodplain or reside in a repetitive flood area and who agree to relocate to outside the floodplain or a location of reduced flood risk. These activities will meet low to moderate income national objective.

Environmental Assessment: EXEMPT

Environmental Reviews: None

Activity Attributes: None



Grantee Activity Number: LBAP_HMID_LMH_20-066-031-C225_Jasper_RA

Activity Title: Buyout Program - Relocation Assistance

Activity Type:

Relocation payments and assistance

Project Number:

0007

Projected Start Date:

03/11/2020

Project Draw Block by HUD:

Not Blocked

Activity Draw Block by HUD:

Not Blocked

Block Drawdown By Grantee:

Not Blocked

National Objective:

Low/Mod: Benefit to low- and moderate-income persons/families

Activity Status:

Under Way

Project Title:

Local Buyout/Acquisition Program

Projected End Date:

06/30/2026

Project Draw Block Date by HUD:

08/18/2026 by Steven Edwards

Activity Draw Block Date by HUD:

Total Budget:

B-18-DP-48-0001

Grant Number Total Budget Most Impacted and Distressed Budget

\$ 0.00

B-17-DM-48-0001 \$ 10,022.38 \$ 10,022.38

\$ 0.00

Total: \$ 10,022.38 \$ 10,022.38

Other Funds: \$ 0.00

Total: \$ 10,022.38

Benefit Report Type:

Direct (Households)

Ancillary Activities

Projected Beneficiaries	Total	Low	Mod	Low/Mod%
# Renter Households				0.0
# Owner Households	2		2	100.00
# of Households	2		2	100.00



None

Responsible OrganizationOrganization TypeProposed BudgetJasperUnknown\$ 10,022.38

Location Description:

Activities shall take place in the City of Jasper. Zip Code 75951.

Activity Description:

Environmental Reviews:

The City of Jasper will provide a buyout program for residential dwellings affected by Hurricane Harvey. Assistance will be provided to homeowners who are located in a floodplain or reside in a repetitive flood area and who agree to relocate to outside the floodplain or a location of reduced flood risk. These activities will meet low to moderate income national objective.

Environmental Assessment: EXEMPT

Activity Attributes: None



Grantee Activity Number: LBAP_HMID_LMH_20-066-034-

C232 PortArthur DPA

Activity Title: Down-Payment Assistance

Activity Type:

Homeownership Assistance to low- and moderate-income

Project Number:

0007

Projected Start Date:

10/28/2020

Project Draw Block by HUD:

Not Blocked

Activity Draw Block by HUD:

Not Blocked

Block Drawdown By Grantee:

Not Blocked

National Objective:

Low/Mod: Benefit to low- and moderate-income persons/families

Activity Status:

Under Way

Project Title:

Local Buyout/Acquisition Program

Projected End Date:

12/31/2024

Project Draw Block Date by HUD:

08/18/2026 by Steven Edwards

Activity Draw Block Date by HUD:

Total Budget:

Grant Number Total Budget Most Impacted and Distressed Budget

B-17-DM-48-0001 \$ 1,085,000.00 \$ 1,085,000.00

B-18-DP-48-0001 \$ 0.00 \$ 0.00

<u>Total:</u> **\$ 1,085,000.00 \$ 1,085,000.00**

Other Funds: \$ 0.00

Total: \$ 1,085,000.00

Benefit Report Type:

Direct (Households)

Ancillary Activities

None

Projected BeneficiariesTotalLowModLow/Mod%# Owner Households2222100.00# of Households2222100.00

Projected Accomplishments
of Singlefamily Units
22



of Multifamily Units

of Housing Units 22

Proposed budgets for organizations carrying out Activity:

Responsible Organization Type Proposed Budget

Port Arthur Unknown \$ 1,085,000.00

Location Description:

Activities shall take place in the City of Port Arthur. Zip Codes 77640 - 77642.

Activity Description:

The City of Port Arthur will provide an acquisition program for residential dwellings affected by Hurricane Harvey. Assistance will be provided to homeowners who are located in a floodplain or reside in a repetitive flood area and who agree to relocate to outside the floodplain or a location of reduced flood risk. These activities will meet low to moderate income national objective.

Environmental Assessment: EXEMPT

Environmental Reviews: None

Activity Attributes: None



Grantee Activity Number: LBAP_HMID_LMH_20-066-034-

C232_PortArthur_RA

Activity Title: Relocation Assistance

Activity Type:

Relocation payments and assistance

Project Number:

0007

Projected Start Date:

10/28/2020

Project Draw Block by HUD:

Not Blocked

Activity Draw Block by HUD:

Not Blocked

Block Drawdown By Grantee:

Not Blocked

National Objective:

Low/Mod: Benefit to low- and moderate-income persons/families

Activity Status:

Under Way

Project Title:

Local Buyout/Acquisition Program

Projected End Date:

12/31/2024

Project Draw Block Date by HUD:

08/18/2026 by Steven Edwards

Activity Draw Block Date by HUD:

Total Budget:

Grant Number Total Budget Most Impacted and Distressed Budget

B-17-DM-48-0001 \$ 155,000.00 \$ 155,000.00

B-18-DP-48-0001 \$ 0.00 \$ 0.00

<u>Total:</u> **\$ 155,000.00 \$ 155,000.00**

Other Funds: \$ 0.00

Total: \$ 155,000.00

Benefit Report Type:

Direct (Households)

Ancillary Activities

Projected Beneficiaries	Total	Low	Mod	Low/Mod%
# Renter Households				0.0
# Owner Households	22		22	100.00
# of Households	22		22	100.00



Responsible OrganizationOrganization TypeProposed BudgetPort ArthurUnknown\$ 155,000.00

Location Description:

Activities shall take place in the City of Port Arthur. Zip codes 77640 - 77642.

Activity Description:

The City of Port Arthur will provide an acquisition program for residential dwellings affected by Hurricane Harvey. Assistance will be provided to homeowners who are located in a floodplain or reside in a repetitive flood area and who agree to relocate to outside the floodplain or a location of reduced flood risk. These activities will meet low to moderate income national objective.

Environmental Assessment: EXEMPT

Environmental Reviews: None

Activity Attributes: None

Activity Supporting Documents: None



Grantee Activity Number: LBAP HMID LMH 20-066-036-

C242 JeffersonCounty DPA

Activity Title: Buyout Program - Down-Payment Assistance

Activity Type:

Homeownership Assistance to low- and moderate-income

Project Number:

0007

Projected Start Date:

02/05/2020

Project Draw Block by HUD:

Not Blocked

Activity Draw Block by HUD:

Not Blocked

Block Drawdown By Grantee:

Not Blocked

National Objective:

Low/Mod: Benefit to low- and moderate-income persons/families

Activity Status:

Under Way

Project Title:

Local Buyout/Acquisition Program

Projected End Date:

05/31/2026

Project Draw Block Date by HUD:

08/18/2026 by Steven Edwards

Activity Draw Block Date by HUD:

Total Budget:

Grant Number Most Impacted and Distressed Budget Total Budget

B-17-DM-48-0001 \$ 560,000.00 \$ 560,000.00

B-18-DP-48-0001 \$ 0.00 \$ 0.00

Total: \$ 560,000.00 \$ 560,000.00

Other Funds: \$ 0.00

Total: \$ 560,000.00

Benefit Report Type:

Direct (Households)

Ancillary Activities

None

Projected Beneficiaries Total Mod Low Low/Mod% # Owner Households 5 5 100.00 # of Households 5 5 100.00

Projected Accomplishments Total 5

of Singlefamily Units



of Housing Units 5

Proposed budgets for organizations carrying out Activity:

Responsible Organization Organization Type Proposed Budget

Jefferson County Unknown \$ 560,000.00

Location Description:

Activities shall take place in Jefferson County. Zip Codes 77613, 77619, 77622, 77627, 77629, 77640 - 77642, 77651, 77655, 77665, 77701 - 77703, 77705 - 77709 and 77713.

Activity Description:

Jefferson County will provide a buyout program for residential dwellings affected by Hurricane Harvey. Assistance will be provided to homeowners who are located in a floodplain or reside in a repetitive flood area and who agree to relocate to outside the floodplain or a location of reduced flood risk. These activities will meet low to moderate income national objective.

Environmental Assessment: EXEMPT

Environmental Reviews: None

Activity Attributes: None



Grantee Activity Number: LBAP_HMID_LMH_20-066-036-

C242 JeffersonCounty RA

Activity Title: Buyout Program - Relocation Assistance

Activity Type:

Relocation payments and assistance

Project Number:

0007

Projected Start Date:

02/05/2020

Project Draw Block by HUD:

Not Blocked

Activity Draw Block by HUD:

Not Blocked

Block Drawdown By Grantee:

Not Blocked

National Objective:

Low/Mod: Benefit to low- and moderate-income persons/families

Activity Status:

Under Way

Project Title:

Local Buyout/Acquisition Program

Projected End Date:

05/31/2026

Project Draw Block Date by HUD:

08/18/2026 by Steven Edwards

Activity Draw Block Date by HUD:

Total Budget:

Grant Number Total Budget Most Impacted and Distressed Budget

B-17-DM-48-0001 \$ 36,596.80 \$ 36,596.80 B-18-DP-48-0001 \$ 0.00 \$ 0.00

<u>Total:</u> **\$ 36,596.80 \$ 36,596.80**

Other Funds: \$ 0.00

Total: \$ 36,596.80

Benefit Report Type:

Direct (Households)

Ancillary Activities

Projected Beneficiaries	Total	Low	Mod	Low/Mod%
# Owner Households	5		5	100.00
# of Households	5		5	100.00



Responsible Organization

Organization Type

Proposed Budget

Jefferson County

Unknown

\$ 36,596.80

Location Description:

Activities shall take place in Jefferson County. Zip Codes 77613, 77619, 77622, 77627, 77629, 77640 - 77642, 77651, 77655, 77665, 77701 - 77703, 77705 - 77709 and 77713.

Activity Description:

Jefferson County will provide a buyout program for residential dwellings affected by Hurricane Harvey. Assistance will be provided to homeowners who are located in a floodplain or reside in a repetitive flood area and who agree to relocate to outside the floodplain or a location of reduced flood risk. These activities will meet low to moderate income national objective.

Environmental Assessment	: EXEMPT		
Environmental Reviews:	None		
Activity Attributes:	None		
Activity Supporting Documents:		None	



Grantee Activity Number: LBAP_HMID_LMH_20-066-039-

C258 Orange DPA

Activity Title: Acquisition Program - Down-Payment

Assistance

Activity Type:

Homeownership Assistance to low- and moderate-income

Project Number:

0007

Projected Start Date:

02/25/2020

Project Draw Block by HUD:

Not Blocked

Activity Draw Block by HUD:

Not Blocked

Block Drawdown By Grantee:

Not Blocked

National Objective:

Low/Mod: Benefit to low- and moderate-income persons/families

Activity Status:

Under Way

Project Title:

Local Buyout/Acquisition Program

Projected End Date:

02/28/2026

Project Draw Block Date by HUD:

08/18/2026 by Steven Edwards

Activity Draw Block Date by HUD:

Total Budget:

Grant Number Total Budget Most Impacted and Distressed Budget

B-17-DM-48-0001 \$ 70,066.43 \$ 70,066.43

B-18-DP-48-0001 \$ 0.00 \$ 0.00

<u>Total:</u> **\$70,066.43 \$70,066.43**

Other Funds: \$ 0.00

Total: \$ 70,066.43

Benefit Report Type:

Direct (Households)

Ancillary Activities

None

Projected BeneficiariesTotalLowModLow/Mod%# Owner Households22100.00# of Households22100.00

Projected Accomplishments

of Singlefamily Units

2



of Housing Units 2

Proposed budgets for organizations carrying out Activity:

Responsible Organization Organization Type Proposed Budget

Orange Unknown \$70,066.43

Location Description:

Activities shall take place in the City of Orange. Zip Codes 77630 and 77632.

Activity Description:

The City of Orange will provide an acquisition program for residential dwellings affected by Hurricane Harvey. Assistance will be provided to homeowners who are located in a floodplain or reside in a repetitive flood area and who agree to relocate to outside the floodplain or a location of reduced flood risk. These activities will meet low to moderate income national objective.

Environmental Assessment: EXEMPT

Environmental Reviews: None

Activity Attributes: None



Grantee Activity Number: LBAP_HMID_LMH_20-066-039-

C258 Orange RA

Activity Title: Acquisition Program - Relocation Payments

Activity Type:

Relocation payments and assistance

Project Number:

0007

Projected Start Date:

02/25/2020

Project Draw Block by HUD:

Not Blocked

Activity Draw Block by HUD:

Not Blocked

Block Drawdown By Grantee:

Not Blocked

National Objective:

Low/Mod: Benefit to low- and moderate-income persons/families

Activity Status:

Under Way

Project Title:

Local Buyout/Acquisition Program

Projected End Date:

02/28/2026

Project Draw Block Date by HUD:

08/18/2026 by Steven Edwards

Activity Draw Block Date by HUD:

Total Budget:

Grant Number Total Budget Most Impacted and Distressed Budget

B-17-DM-48-0001 \$ 30,028.47 \$ 30,028.47

B-18-DP-48-0001 \$ 0.00 \$ 0.00

<u>Total:</u> \$30,028.47 \$30,028.47

Other Funds: \$ 0.00

Total: \$ 30,028.47

Benefit Report Type:

Direct (Households)

Ancillary Activities

Projected Beneficiaries	Total	Low	Mod	Low/Mod%
# Owner Households	2		2	100.00
# of Households	2		2	100.00



Responsible OrganizationOrganization TypeProposed BudgetOrangeUnknown\$ 30,028.47

Location Description:

Activities shall take place in the City of Orange. Zip Codes 77630 and 77632.

Activity Description:

The City of Orange will provide an acquisition program for residential dwellings affected by Hurricane Harvey. Assistance will be provided to homeowners who are located in a floodplain or reside in a repetitive flood area and who agree to relocate to outside the floodplain or a location of reduced flood risk. These activities will meet low to moderate income national objective.

Environmental Assessment: EXEMPT

Environmental Reviews: None

Activity Attributes: None

Activity Supporting Documents: None



Grantee Activity Number: LBAP_HMID_LMH_20-066-041-

C266_HardinCounty_RA

Activity Title: Acquisition Program - Relocation Assistance

Activity Type:

Relocation payments and assistance

Project Number:

0007

Projected Start Date:

03/11/2020

Project Draw Block by HUD:

Not Blocked

Activity Draw Block by HUD:

Not Blocked

Block Drawdown By Grantee:

Not Blocked

National Objective:

Low/Mod: Benefit to low- and moderate-income persons/families

Activity Status:

Under Way

Project Title:

Local Buyout/Acquisition Program

Projected End Date:

12/31/2024

Project Draw Block Date by HUD:

08/18/2026 by Steven Edwards

Activity Draw Block Date by HUD:

Total Budget:

Grant Number Total Budget Most Impacted and Distressed Budget

B-17-DM-48-0001 \$ 70,000.00 \$ 70,000.00 B-18-DP-48-0001 \$ 0.00 \$ 0.00

<u>Total:</u> **\$70,000.00 \$70,000.00**

Other Funds: \$ 0.00

Total: \$ 70,000.00

Benefit Report Type:

Direct (Households)

Ancillary Activities

Projected Beneficiaries	Total	Low	Mod	Low/Mod%
# Owner Households	2		2	100.00
# of Households	2		2	100.00



Responsible Organization

Organization Type

Proposed Budget

Hardin, County of

Local Government

\$ 70,000.00

Location Description:

Activities shall take place in Hardin County. Zip Codes 77374, 77376, 77519, 77585, 77616, 77625, 77656, 77657, 77659, 77663 and 77664.

Activity Description:

Hardin County will provide an acquisition program for residential dwellings affected by Hurricane Harvey. Assistance will be provided to homeowners who are located in a floodplain or reside in a repetitive flood area and who agree to relocate to outside the floodplain or a location of reduced flood risk. These activities will meet low to moderate income national objective.

Environmental Assessment	: EXEMPT		
Environmental Reviews:	None		
Activity Attributes:	None		
Activity Supporting Documents:		None	



Grantee Activity Number: LBAP_HMID_LMH_20-066-043-

C300 JasperCounty RA

Activity Title: Buyout Program - Relocation Assistance

Activity Type:

Relocation payments and assistance

Project Number:

0007

Projected Start Date:

04/13/2020

Project Draw Block by HUD:

Not Blocked

Activity Draw Block by HUD:

Not Blocked

Block Drawdown By Grantee:

Not Blocked

National Objective:

Low/Mod: Benefit to low- and moderate-income persons/families

Activity Status:

Under Way

Project Title:

Local Buyout/Acquisition Program

Projected End Date:

06/30/2026

Project Draw Block Date by HUD:

08/18/2026 by Steven Edwards

Activity Draw Block Date by HUD:

Total Budget:

Grant Number Total Budget Most Impacted and Distressed Budget

B-17-DM-48-0001 \$ 20,000.00 \$ 20,000.00 B-18-DP-48-0001 \$ 0.00 \$ 0.00

Total: \$20,000.00 \$20,000.00

Other Funds: \$ 0.00

Total: \$ 20,000.00

Benefit Report Type:

Direct (Households)

Ancillary Activities

Projected Beneficiaries	Total	Low	Mod	Low/Mod%
# Renter Households				0.0
# Owner Households	4		4	100.00
# of Households	4		4	100.00



Responsible Organization

Organization Type

Proposed Budget

Jasper County

Local Government

\$ 20,000.00

Location Description:

Activities shall take place in Jasper County. Zip Codes 75931, 77951, 77956, 77612 and 77615.

Activity Description:

Jasper County will provide a buyout program for residential dwellings affected by Hurricane Harvey. Assistance will be provided to homeowners who are located in a floodplain or reside in a repetitive flood area and who agree to relocate to outside the floodplain or a location of reduced flood risk. These activities will meet low to moderate income national objective.

Environmental Assessment: EXEMPT

Environmental Reviews: None

Activity Attributes: None



Grantee Activity Number: LBAP_HMID_LMH_20-066-045-

C444_Friendswood_RA

Activity Title: Relocation Assistance

Activity Type:

Relocation payments and assistance

Project Number:

0007

Projected Start Date:

06/23/2020

Project Draw Block by HUD:

Not Blocked

Activity Draw Block by HUD:

Not Blocked

Block Drawdown By Grantee:

Not Blocked

National Objective:

Low/Mod: Benefit to low- and moderate-income persons/families

Activity Status:

Under Way

Project Title:

Local Buyout/Acquisition Program

Projected End Date:

05/31/2025

Project Draw Block Date by HUD:

08/18/2026 by Steven Edwards

Activity Draw Block Date by HUD:

Total Budget:

Grant Number Total Budget Most Impacted and Distressed Budget

B-17-DM-48-0001 \$ 23,402.76 \$ 23,402.76

B-18-DP-48-0001 \$ 0.00 \$ 0.00

<u>Total:</u> **\$ 23,402.76 \$ 23,402.76**

Other Funds: \$ 0.00

Total: \$ 23,402.76

Benefit Report Type:

Direct (Households)

Ancillary Activities

Projected Beneficiaries	Total	Low	Mod	Low/Mod%
# Renter Households				0.0
# Owner Households	3		3	100.00
# of Households	3		3	100.00



Responsible Organization

Organization Type

Proposed Budget

City of Friendswood

Local Government

\$ 23,402.76

Location Description:

Activities shall take place in the City of Friendswood. Zip Code 77546.

Activity Description:

The City of Friendswood will provide an acquisition program for residential dwellings affected by Hurricane Harvey. Assistance will be provided to homeowners who are located in a floodplain or reside in a repetitive flood area and who agree to relocate to outside the floodplain or a location of reduced flood risk. These activities will meet the Low to Moderate Income Housing national objective.

Environmental Assessment: EXEMPT

Environmental Reviews: None

Activity Attributes: None



Grantee Activity Number: LBAP_HMID_LMH_20-066-046-

C455 GalvestonCounty RA

Activity Title: Relocation Assistance

Activity Type:

Relocation payments and assistance

Project Number:

0007

Projected Start Date:

07/02/2020

Project Draw Block by HUD:

Not Blocked

Activity Draw Block by HUD:

Not Blocked

Block Drawdown By Grantee:

Not Blocked

National Objective:

Low/Mod: Benefit to low- and moderate-income persons/families

Activity Status:

Under Way

Project Title:

Local Buyout/Acquisition Program

Projected End Date:

08/31/2025

Project Draw Block Date by HUD:

08/18/2026 by Steven Edwards

Activity Draw Block Date by HUD:

Total Budget:

Grant Number Total Budget Most Impacted and Distressed Budget

B-17-DM-48-0001 \$ 50,000.00 \$ 50,000.00 B-18-DP-48-0001 \$ 0.00 \$ 0.00

<u>Total:</u> **\$50,000.00 \$50,000.00**

Other Funds: \$ 0.00

Total: \$ 50,000.00

Benefit Report Type:

Direct (Households)

Ancillary Activities

Projected Beneficiaries	Total	Low	Mod	Low/Mod%
# Renter Households				0.0
# Owner Households	2		2	100.00
# of Households	2		2	100.00



Responsible Organization

Organization Type

Proposed Budget

Galveston County

Local Government

\$ 50,000.00

Location Description:

Activities shall take place in Galveston County. Zip Codes 77510, 77511, 77517, 77518, 77539, 77546, 77550, 77551, 77554, 77563, 77565, 77568, 77573, 77590, 77591, 77592, 77617, 77623, 77650 and 77951.

Activity Description:

Galveston County will provide an acquisition program for residential dwellings affected by Hurricane Harvey. Relocation Assistance will be provided to homeowners who are located in a floodplain or reside in a repetitive flood area and who agree to relocate to outside the floodplain or a location of reduced flood risk. These activities will meet the low to moderate income national objective.

national objective.			
Environmental Assessment	: EXEMPT		
Environmental Reviews:	None		
Activity Attributes:	None		
Activity Supporting Documents:		None	



Grantee Activity Number: LBAP_HMID_LMH_20-066-048-

C526 OrangeCounty DPA

Activity Title: Down-Payment Assistance

Activity Type:

Homeownership Assistance to low- and moderate-income

Project Number:

0007

Projected Start Date:

07/02/2020

Project Draw Block by HUD:

Not Blocked

Activity Draw Block by HUD:

Not Blocked

Block Drawdown By Grantee:

Not Blocked

National Objective:

Low/Mod: Benefit to low- and moderate-income persons/families

Activity Status:

Under Way

Project Title:

Local Buyout/Acquisition Program

Projected End Date:

02/28/2026

Project Draw Block Date by HUD:

08/18/2026 by Steven Edwards

Activity Draw Block Date by HUD:

Total Budget:

Grant Number Total Budget Most Impacted and Distressed Budget

B-17-DM-48-0001 \$ 50,000.00 \$ 50,000.00 B-18-DP-48-0001 \$ 0.00 \$ 0.00

Total: \$50,000.00 \$50,000.00

Other Funds: \$ 0.00

Total: \$ 50,000.00

Benefit Report Type:

Direct (Households)

Ancillary Activities

None

Projected BeneficiariesTotalLowModLow/Mod%# Owner Households22100.00# of Households22100.00

Projected Accomplishments

of Singlefamily Units

2



of Multifamily Units

of Housing Units 2

Proposed budgets for organizations carrying out Activity:

Orange County Unknown \$50,000.00

Location Description:

Activities shall take place in Orange County. Zip Codes 77611, 77630, 77632, 77639 and 77662.

Activity Description:

Orange County will provide a buyout program for residential dwellings affected by Hurricane Harvey. Assistance will be provided to homeowners who are located in a floodplain or reside in a repetitive flood area and who agree to relocate to outside the floodplain or a location of reduced flood risk. These activities will meet the low to moderate income national objective.

Environmental Assessment: EXEMPT

Environmental Reviews: None

Activity Attributes: None



Grantee Activity Number: LBAP_HMID_LMH_20-066-048-

C526 OrangeCounty RA

Activity Title: Buyout Program - Relocation Assistance

Activity Type:

Relocation payments and assistance

Project Number:

0007

Projected Start Date:

07/02/2020

Project Draw Block by HUD:

Not Blocked

Activity Draw Block by HUD:

Not Blocked

Block Drawdown By Grantee:

Not Blocked

National Objective:

Low/Mod: Benefit to low- and moderate-income persons/families

Activity Status:

Under Way

Project Title:

Local Buyout/Acquisition Program

Projected End Date:

02/28/2026

Project Draw Block Date by HUD:

08/18/2026 by Steven Edwards

Activity Draw Block Date by HUD:

Total Budget:

Grant Number Total Budget Most Impacted and Distressed Budget

B-17-DM-48-0001 \$ 10,029.24 \$ 10,029.24

B-18-DP-48-0001 \$ 0.00 \$ 0.00

<u>Total:</u> **\$ 10,029.24 \$ 10,029.24**

Other Funds: \$ 0.00

Total: \$ 10,029.24

Benefit Report Type:

Direct (Households)

Ancillary Activities

Projected Beneficiaries	Total	Low	Mod	Low/Mod%
# Renter Households				0.0
# Owner Households	2		2	100.00
# of Households	2		2	100.00



Responsible Organization Organization Type Proposed Budget

Orange County Unknown \$ 10,029.24

Location Description:

Activities shall take place in Orange County. Zip Codes 77611, 77630, 77632, 77639 and 77662.

None

Activity Description:

Environmental Reviews:

Orange County will provide a buyout program for residential dwellings affected by Hurricane Harvey. Assistance will be provided to homeowners who are located in a floodplain or reside in a repetitive flood area and who agree to relocate to outside the floodplain or a location of reduced flood risk. These activities will meet low to moderate income national objective.

	•
EXEMPT	
	EXEMPT

Activity Attributes: None

Activity Supporting Documents:	None	



Grantee Activity Number: LBAP_HMID_LMHI_20-066-001-

B956_MontgomeryCounty_HI

Activity Title: Housing Incentives

Activity Type:

Housing incentives to encourage resettlement

Project Number:

0007

Projected Start Date:

11/24/2019

Project Draw Block by HUD:

Not Blocked

Activity Draw Block by HUD:

Not Blocked

Block Drawdown By Grantee:

Not Blocked

National Objective:

Low/Mod: Benefit to low- and moderate-income persons/families

Activity Status:

Under Way

Project Title:

Local Buyout/Acquisition Program

Projected End Date:

12/31/2026

Project Draw Block Date by HUD:

08/18/2026 by Steven Edwards

Activity Draw Block Date by HUD:

Total Budget:

Grant Number Total Budget Most Impacted and Distressed Budget

B-17-DM-48-0001 \$ 440,000.00 \$ 440,000.00

B-18-DP-48-0001 \$ 0.00 \$ 0.00

<u>Total:</u> **\$440,000.00 \$440,000.00**

Other Funds: \$ 0.00

Total: \$ 440,000.00

Benefit Report Type:

Direct (Households)

Ancillary Activities

None

Projected Beneficiaries	Total	Low	Mod	Low/Mod%
# Renter Households				0.0
# Owner Households	22		22	100.00
# of Households	22		22	100.00

Projected Accomplishments Total



# of Singlefamily Units	22
# of Multifamily Units	
# of Housing Units	22

Responsible OrganizationOrganization TypeProposed BudgetMontgomery CountyLocal Government\$ 440,000.00

Location Description:

Activities shall take place in Montgomery County, specifically throughout the City of Patton Village. Zip Codes 77301 - 77306, 77316, 77318, 77328, 77333, 77339, 77535 - 77538, 77362, 77365, 77372, 77378, 77380 - 77382, 77384 - 77386, 77387 and 77447

Activity Description:

Montgomery County will provide a buyout program for residential dwellings affected by Hurricane Harvey. Assistance will be provided to homeowners who are located in a floodplain or reside in a repetitive flood area and who agree to relocate to outside the floodplain or a location of reduced flood risk. Once these households have completed the acquisition process the land will be used as a water retention area for future flooding benefitting the City of Patton Village. These activities will meet low to moderate income national objective.

Activity Supporting Documents:		None	
Activity Attributes:	lone		
Environmental Reviews:	None		
Environmental Assessment:	EXEMPT		



Grantee Activity Number: LBAP HMID LMHI 20-066-004-

C033 VictoriaCounty

Activity Title: Buyout Program - Housing Incentives

Activity Type:

Housing incentives to encourage resettlement

Project Number:

0007

Projected Start Date:

12/02/2019

Project Draw Block by HUD:

Not Blocked

Activity Draw Block by HUD:

Not Blocked

Block Drawdown By Grantee:

Not Blocked

National Objective:

Low/Mod: Benefit to low- and moderate-income persons/families

Activity Status:

Under Way

Project Title:

Local Buyout/Acquisition Program

Projected End Date:

10/31/2024

Project Draw Block Date by HUD:

08/18/2026 by Steven Edwards

Activity Draw Block Date by HUD:

Total Budget:

Grant Number Total Budget Most Impacted and Distressed Budget

B-17-DM-48-0001 \$ 108.31 \$ 108.31 B-18-DP-48-0001 \$ 0.00 \$ 0.00 Total: **\$ 108.31 \$ 108.31**

Other Funds: \$ 0.00

Total: \$ 108.31

Benefit Report Type:

Direct (Households)

Ancillary Activities

None

Projected Beneficiaries	Total	Low	Mod	Low/Mod%
# Renter Households				0.0
# Owner Households	3		3	100.00
# of Households	3		3	100.00

Projected Accomplishments Total



# of Singlefamily Units	3
# of Multifamily Units	
# of Housing Units	3

Responsible OrganizationOrganization TypeProposed BudgetVictoria CountyUnknown\$ 108.31

Location Description:

Activities shall take place in Victoria County. Zip Codes 77901 - 77905, 77951, 77968, 77973, 77974, 77976, 77977, 77988 and 77995.

Activity Description:

Victoria County will provide a buyout program for residential dwellings affected by Hurricane Harvey. Assistance will be provided to homeowners who are located in a floodplain or reside in a repetitive flood area and who agree to relocate to outside the floodplain or a location of reduced flood risk. These activities will meet low to moderate income national objective.

Environmental Assessment:	EXEMPT		
Environmental Reviews:	None		
Activity Attributes:	None		
Activity Supporting Documents:		None	



Grantee Activity Number: LBAP_HMID_LMHI_20-066-007-C041_Victoria

Activity Title: Buyout Program - Housing Incentives

Activity Type:

Housing incentives to encourage resettlement

Project Number:

0007

Projected Start Date:

11/08/2019

Project Draw Block by HUD:

Not Blocked

Activity Draw Block by HUD:

Not Blocked

Block Drawdown By Grantee:

Not Blocked

National Objective:

Low/Mod: Benefit to low- and moderate-income persons/families

Activity Status:

Under Way

Project Title:

Local Buyout/Acquisition Program

Projected End Date:

06/30/2026

Project Draw Block Date by HUD:

08/18/2026 by Steven Edwards

Activity Draw Block Date by HUD:

Total Budget:

Grant Number Total Budget Most Impacted and Distressed Budget

B-17-DM-48-0001 \$ 15,025.66 \$ 15,025.66

B-18-DP-48-0001 \$ 0.00 \$ 0.00

Total: **\$ 15,025.66 \$ 15,025.66**

Other Funds: \$ 0.00

Total: \$ 15,025.66

Benefit Report Type:

Direct (Households)

Ancillary Activities

None

Projected Beneficiaries	Total	Low	Mod	Low/Mod%
# Renter Households				0.0
# Owner Households	1		1	100.00
# of Households	1		1	100.00

Projected Accomplishments

of Singlefamily Units

Total 1



of Multifamily Units

of Housing Units 1

Proposed budgets for organizations carrying out Activity:

Victoria, City of (INC)

Local Government \$ 15,025.66

Location Description:

Activities shall take place in the City of Victoria. Zip Codes 77901 - 77905.

Activity Description:

The City of Victoria will provide a buyout program for residential dwellings affected by Hurricane Harvey. Assistance will be provided to homeowners who are located in a floodplain or reside in a repetitive flood area and who agree to relocate to outside the floodplain or a location of reduced flood risk. These activities will meet low to moderate income national objective.

Environmental Assessment: COMPLETED

Environmental Reviews: None

Activity Attributes: None



Grantee Activity Number: LBAP HMID LMHI 20-066-008-

C043 TexasCity

Activity Title: Buyout Program - Housing Incentives

Activity Type:

Housing incentives to encourage resettlement

Project Number:

0007

Projected Start Date:

11/13/2019

Project Draw Block by HUD:

Not Blocked

Activity Draw Block by HUD:

Not Blocked

Block Drawdown By Grantee:

Not Blocked

National Objective:

Low/Mod: Benefit to low- and moderate-income persons/families

Activity Status:

Under Way

Project Title:

Local Buyout/Acquisition Program

Projected End Date:

10/31/2024

Project Draw Block Date by HUD:

08/18/2026 by Steven Edwards

Activity Draw Block Date by HUD:

Total Budget:

Grant Number Total Budget Most Impacted and Distressed Budget

B-17-DM-48-0001 \$ 104.35 \$ 104.35 B-18-DP-48-0001 \$ 0.00 \$ 0.00 Total: **\$ 104.35 \$ 104.35**

Other Funds: \$ 0.00

Total: \$ 104.35

Benefit Report Type:

Direct (Households)

Ancillary Activities

None

Projected Beneficiaries	Total	Low	Mod	Low/Mod%
# Renter Households				0.0
# Owner Households	2		2	100.00
# of Households	2		2	100.00



of Singlefamily Units 14

of Multifamily Units

of Housing Units 14

Proposed budgets for organizations carrying out Activity:

Responsible Organization Organization Type Proposed Budget

Texas City Unknown \$ 104.35

Location Description:

Activities shall take place in the City of Texas City. Zip Codes 77539,77568,77590 - 77592 and 77951.

Activity Description:

The City of Texas City will provide a buyout program for residential dwellings affected by Hurricane Harvey. Assistance will be provided to homeowners who are located in a floodplain or reside in a repetitive flood area and who agree to relocate to outside the floodplain or a location of reduced flood risk. These activities will meet low to moderate income national objective.

Environmental Assessment: EXEMPT

Environmental Reviews: None

Activity Attributes: None



Grantee Activity Number: LBAP HMID LMHI 20-066-009-

C052 WhartonCounty

Activity Title: Buyout Program - Housing Incentives

Activity Type:

Housing incentives to encourage resettlement

Project Number:

0007

Projected Start Date:

11/14/2019

Project Draw Block by HUD:

Not Blocked

Activity Draw Block by HUD:

Not Blocked

Block Drawdown By Grantee:

Not Blocked

National Objective:

Low/Mod: Benefit to low- and moderate-income persons/families

Activity Status:

Under Way

Project Title:

Local Buyout/Acquisition Program

Projected End Date:

10/31/2025

Project Draw Block Date by HUD:

08/18/2026 by Steven Edwards

Activity Draw Block Date by HUD:

Total Budget:

Grant Number Total Budget Most Impacted and Distressed Budget

B-17-DM-48-0001 \$ 237,636.00 \$ 237,636.00

B-18-DP-48-0001 \$ 0.00 \$ 0.00

<u>Total:</u> **\$ 237,636.00 \$ 237,636.00**

Other Funds: \$ 0.00

Total: \$ 237,636.00

Benefit Report Type:

Direct (Households)

Ancillary Activities

None

Projected Beneficiaries	Total	Low	Mod	Low/Mod%
# Renter Households				0.0
# Owner Households	4		4	100.00
# of Households	4		4	100.00



# of Multifamily Units		
# of Housing Units	4	
Proposed budgets for organizations carrying o	out Activity:	
Responsible Organization	Organization Type	Proposed Budge
Wharton, County of	Local Government	\$ 237,636.00
Location Description:		
Activities shall take place in Wharton County. Zip Codes 77420, 777455, 77467 and 77488.	7432, 77435, 77436, 77437, 77443, 774	48, 77453, 77454,
Activity Description:		
Wharton County will provide a buyout program for residential dwel provided to homeowners who are located in a floodplain or reside the floodplain or a location of reduced flood risk. These activities w	in a repetitive flood area and who agree	to relocate to outside
Environmental Assessment: EXEMPT		

4

Activity Supporting Documents: None

None

None

of Singlefamily Units

Environmental Reviews:

Activity Attributes:



Grantee Activity Number: LBAP HMID LMHI 20-066-010-

C063_FayetteCounty

Activity Title: Buyout Program - Housing Incentives

Activity Type:

Housing incentives to encourage resettlement

Project Number:

0007

Projected Start Date:

11/22/2019

Project Draw Block by HUD:

Not Blocked

Activity Draw Block by HUD:

Not Blocked

Block Drawdown By Grantee:

Not Blocked

National Objective:

Low/Mod: Benefit to low- and moderate-income persons/families

Activity Status:

Under Way

Project Title:

Local Buyout/Acquisition Program

Projected End Date:

06/30/2025

Project Draw Block Date by HUD:

08/18/2026 by Steven Edwards

Activity Draw Block Date by HUD:

Total Budget:

Grant Number Total Budget Most Impacted and Distressed Budget

B-17-DM-48-0001 \$ 140,038.02 \$ 140,038.02

B-18-DP-48-0001 \$ 0.00 \$ 0.00

<u>Total:</u> **\$ 140,038.02 \$ 140,038.02**

Other Funds: \$ 0.00

Total: \$ 140,038.02

Benefit Report Type:

Direct (Households)

Ancillary Activities

None

Projected Beneficiaries	Total	Low	Mod	Low/Mod%
# Renter Households				0.0
# Owner Households	11		11	100.00
# of Households	11		11	100.00



# of Singlefamily Units	11
-------------------------	----

of Multifamily Units

of Housing Units 11

Proposed budgets for organizations carrying out Activity:

Responsible Organization Organization Type Proposed Budget

Fayette, County of Local Government \$140,038.02

Location Description:

Activities shall take place in Fayette County. Zip Codes 78932, 78938, 78940, 78941, 78945, 78946, 78949, 78952, 78954, 78956, 78960, 78961 and 78963.

Activity Description:

Fayette County will provide a buyout program for residential dwellings affected by Hurricane Harvey. Assistance will be provided to homeowners who are located in a floodplain or reside in a repetitive flood area and who agree to relocate to outside the floodplain or a location of reduced flood risk. These activities will meet low to moderate income national objective.

Environmental Assessment: EXEMPT

Environmental Reviews: None

Activity Attributes: None



Grantee Activity Number: LBAP HMID LMHI 20-066-013-

C095 LibertyCounty

Activity Title: Buyout Program - Housing Incentives

Activity Type:

Housing incentives to encourage resettlement

Project Number:

0007

Projected Start Date:

11/14/2019

Project Draw Block by HUD:

Not Blocked

Activity Draw Block by HUD:

Not Blocked

Block Drawdown By Grantee:

Not Blocked

National Objective:

Low/Mod: Benefit to low- and moderate-income persons/families

Activity Status:

Under Way

Project Title:

Local Buyout/Acquisition Program

Projected End Date:

04/30/2026

Project Draw Block Date by HUD:

08/18/2026 by Steven Edwards

Activity Draw Block Date by HUD:

Total Budget:

Grant Number Total Budget Most Impacted and Distressed Budget

B-17-DM-48-0001 \$ 910,120.78 \$ 910,120.78

B-18-DP-48-0001 \$ 0.00 \$ 0.00

<u>Total:</u> **\$ 910,120.78 \$ 910,120.78**

Other Funds: \$ 0.00

Total: \$ 910,120.78

Benefit Report Type:

Direct (Households)

Ancillary Activities

None

Projected Beneficiaries	Total	Low	Mod	Low/Mod%
# Renter Households				0.0
# Owner Households	24		24	100.00
# of Households	24		24	100.00



# of Singlefamily Units	24
# of Multifamily Units	
# of Housing Units	24

Proposed budgets for organizations carrying out Activity:

Responsible Organization Proposed Budget Organization Type Liberty County Local Government \$910,120.78

Location Description:

Activities shall take place in Liberty County. Zip Codes 77327, 77328, 77336, 77357, 77368, 77369, 77372, 77533, 77535, 77538, 77561, 77564, 77575 and 77582.

Activity Description:

Liberty County will provide a buyout program for residential dwellings affected by Hurricane Harvey. Assistance will be provided to homeowners who are located in a floodplain or reside in a repetitive flood area and who agree to relocate to outside the floodplain or a location of reduced flood risk. These activities will meet low to moderate income national objective.

Environmental Assessment: EXEMPT

Environmental Reviews: None

Activity Attributes: None



Grantee Activity Number: LBAP_HMID_LMHI_20-066-017-

C123_CorpusChristi

Activity Title: Buyout Program

Activity Type:

Housing incentives to encourage resettlement

Project Number:

0007

Projected Start Date:

01/09/2020

Project Draw Block by HUD:

Not Blocked

Activity Draw Block by HUD:

Not Blocked

Block Drawdown By Grantee:

Not Blocked

National Objective:

Low/Mod: Benefit to low- and moderate-income persons/families

Activity Status:

Under Way

Project Title:

Local Buyout/Acquisition Program

Projected End Date:

08/31/2025

Project Draw Block Date by HUD:

08/18/2026 by Steven Edwards

Activity Draw Block Date by HUD:

Total Budget:

Grant Number Total Budget Most Impacted and Distressed Budget

B-17-DM-48-0001 \$ 20,000.00 \$ 20,000.00

B-18-DP-48-0001 \$ 0.00 \$ 0.00

<u>Total:</u> **\$20,000.00 \$20,000.00**

Other Funds: \$ 0.00

Total: \$ 20,000.00

Benefit Report Type:

Direct (Households)

Ancillary Activities

None

Projected Beneficiaries	Total	Low	Mod	Low/Mod%
# Renter Households				0.0
# Owner Households	1		1	100.00
# of Households	1		1	100.00



# of Singlefamily Units	1
# of Multifamily Units	

of Housing Units 1

Proposed budgets for organizations carrying out Activity:

Responsible Organization Organization Type Proposed Budget

Corpus Christi, City Of Local Government \$20,000.00

Location Description:

Activities shall take place in the City of Corpus Christi. Zip Codes 78401 - 78419 and 78471 - 78477.

Activity Description:

The City of Corpus Christi will provide a buyout program for residential dwellings affected by Hurricane Harvey. Assistance will be provided to homeowners who are located in a floodplain or reside in a repetitive flood area and who agree to relocate to outside the floodplain or a location of reduced flood risk. These activities will meet low to moderate income national objective.

Environmental Assessment: EXEMPT

Environmental Reviews: None

Activity Attributes: None



Grantee Activity Number: LBAP_HMID_LMHI_20-066-018-

C125 PolkCounty

Activity Title: Buyout Program - Housing Incentives

Activity Type:

Housing incentives to encourage resettlement

Project Number:

0007

Projected Start Date:

12/16/2019

Project Draw Block by HUD:

Not Blocked

Activity Draw Block by HUD:

Not Blocked

Block Drawdown By Grantee:

Not Blocked

National Objective:

Low/Mod: Benefit to low- and moderate-income persons/families

Activity Status:

Under Way

Project Title:

Local Buyout/Acquisition Program

Projected End Date:

03/31/2026

Project Draw Block Date by HUD:

08/18/2026 by Steven Edwards

Activity Draw Block Date by HUD:

Total Budget:

Grant Number Total Budget Most Impacted and Distressed Budget

B-17-DM-48-0001 \$ 625,000.00 \$ 625,000.00

B-18-DP-48-0001 \$ 0.00 \$ 0.00

<u>Total:</u> \$ 625,000.00 \$ 625,000.00

Other Funds: \$ 0.00

Total: \$ 625,000.00

Benefit Report Type:

Direct (Households)

Ancillary Activities

None

Projected Beneficiaries	Total	Low	Mod	Low/Mod%
# Renter Households				0.0
# Owner Households	5		5	100.00
# of Households	5		5	100.00



# of Singlefamily Units		5	
# of Multifamily Units			
# of Housing Units		5	
Proposed budgets for orga	nizations carrying out Activit	:y:	
Responsible Organization		Organization Type	Proposed Budge
Polk County		Unknown	\$ 625,000.00
Location Description:			
Activities shall take place in Polk Cour77399.	nty. Zip Codes 75934, 75939, 75960, 773	26, 77332, 77335, 77350, 7	77351, 77360 and
Activity Description:			
homeowners who are located in a floo	gram for residential dwellings affected by odplain or reside in a repetitive flood area od risk. These activities will meet low to m	and who agree to relocate	to outside the
Environmental Assessmen	t: EXEMPT		
Environmental Reviews:	None		
Activity Attributes:	None		

None



Grantee Activity Number: LBAP_HMID_LMHI_20-066-020-

C135 SanJacintoCounty HI

Activity Title: Buyout Program - Housing Incentives

Activity Type:

Housing incentives to encourage resettlement

Project Number:

0007

Projected Start Date:

01/19/2020

Project Draw Block by HUD:

Not Blocked

Activity Draw Block by HUD:

Not Blocked

Block Drawdown By Grantee:

Not Blocked

National Objective:

Low/Mod: Benefit to low- and moderate-income persons/families

Activity Status:

Under Way

Project Title:

Local Buyout/Acquisition Program

Projected End Date:

04/30/2026

Project Draw Block Date by HUD:

08/18/2026 by Steven Edwards

Activity Draw Block Date by HUD:

Total Budget:

Grant Number Total Budget Most Impacted and Distressed Budget

B-17-DM-48-0001 \$ 1,300,000.00 \$ 1,300,000.00

B-18-DP-48-0001 \$ 0.00 \$ 0.00

<u>Total:</u> **\$ 1,300,000.00 \$ 1,300,000.00**

Other Funds: \$ 0.00

Total: \$ 1,300,000.00

Benefit Report Type:

Direct (Households)

Ancillary Activities

None

 Projected Beneficiaries
 Total
 Low
 Mod
 Low/Mod%

 # Owner Households
 18
 18
 100.00

 # of Households
 18
 18
 100.00

Projected Accomplishments
of Singlefamily Units

18



of Multifamily Units

of Housing Units 18

Proposed budgets for organizations carrying out Activity:

Responsible Organization Organization Type Proposed Budget

San Jacinto County Unknown \$1,300,000.00

Location Description:

Activities shall take place in San Jacinto County. Zip Codes 77320, 77328, 77331, 77340, 77358, 77359, 77364, 77371 and 77378.

Activity Description:

San Jacinto County will provide a buyout program for residential dwellings affected by Hurricane Harvey. Assistance will be provided to homeowners who are located in a floodplain or reside in a repetitive flood area and who agree to relocate to outside the floodplain or a location of reduced flood risk. These activities will meet low to moderate income national objective.

Environmental Assessment: EXEMPT

Environmental Reviews: None

Activity Attributes: None

Grantee Activity Number: LBAP HMID LMHI 20-066-023-C168 Vidor HI

Activity Title: Buyout Program - Housing Incentives

Activity Type:

Housing incentives to encourage resettlement

Project Number:

0007

Projected Start Date:

01/21/2020

Project Draw Block by HUD:

Not Blocked

Activity Draw Block by HUD:

Not Blocked

Block Drawdown By Grantee:

Not Blocked

National Objective:

Low/Mod: Benefit to low- and moderate-income persons/families

Activity Status:

Under Way

Project Title:

Local Buyout/Acquisition Program

Projected End Date:

08/31/2026

Project Draw Block Date by HUD:

08/18/2026 by Steven Edwards

Activity Draw Block Date by HUD:

Total Budget:

Grant Number Total Budget Most Impacted and Distressed Budget

B-17-DM-48-0001 \$ 245,000.00 \$ 245,000.00

B-18-DP-48-0001 \$ 0.00 \$ 0.00

\$ 245,000.00 Total: \$ 245,000.00

Other Funds: \$ 0.00

\$ 245,000.00 Total:

Benefit Report Type:

Direct (Households)

Ancillary Activities

None

Projected Beneficiaries	Total	Low	Mod	Low/Mod%
# Renter Households				0.0
# Owner Households	7		7	100.00
# of Households	7		7	100.00

Projected Accomplishments Total 7

of Singlefamily Units



of Multifamily Units

of Housing Units 7

Proposed budgets for organizations carrying out Activity:

Vidor Unknown \$ 245,000.00

Location Description:

Activities shall take place in the City of Vidor. Zip Code 77662.

Activity Description:

The City of Vidor will provide a buyout program for residential dwellings affected by Hurricane Harvey. Assistance will be provided to homeowners who are located in a floodplain or reside in a repetitive flood area and who agree to relocate to outside the floodplain or a location of reduced flood risk. These activities will meet low to moderate income national objective.

Environmental Assessment: EXEMPT

Environmental Reviews: None

Activity Attributes: None



Grantee Activity Number: LBAP_HMID_LMHI_20-066-024-C178_Silsbee

Activity Title: Buyout Program - Housing Incentives

Activity Type:

Housing incentives to encourage resettlement

Project Number:

0007

Projected Start Date:

02/10/2020

Project Draw Block by HUD:

Not Blocked

Activity Draw Block by HUD:

Not Blocked

Block Drawdown By Grantee:

Not Blocked

National Objective:

Low/Mod: Benefit to low- and moderate-income persons/families

Activity Status:

Under Way

Project Title:

Local Buyout/Acquisition Program

Projected End Date:

12/31/2025

Project Draw Block Date by HUD:

08/18/2026 by Steven Edwards

Activity Draw Block Date by HUD:

Total Budget:

Grant Number Total Budget Most Impacted and Distressed Budget

B-17-DM-48-0001 \$ 70,000.00 \$ 70,000.00

B-18-DP-48-0001 \$ 0.00 \$ 0.00

<u>Total:</u> **\$70,000.00 \$70,000.00**

Other Funds: \$ 0.00

Total: \$ 70,000.00

Benefit Report Type:

Direct (Households)

Ancillary Activities

None

Projected Beneficiaries	Total	Low	Mod	Low/Mod%
# Renter Households				0.0
# Owner Households	1		1	100.00
# of Households	1		1	100.00

Projected Accomplishments

of Singlefamily Units

Total



of Multifamily Units

of Housing Units 1

Proposed budgets for organizations carrying out Activity:

Silsbee Unknown \$70,000.00

Location Description:

Activities shall take place in the City of Silsbee. Zip Code 77656.

Activity Description:

The City of Silsbee will provide a Buyout program for residential dwellings affected by Hurricane Harvey. Assistance will be provided to homeowners who are located in a floodplain or reside in a repetitive flood area and who agree to relocate to outside the floodplain or a location of reduced flood risk. These activities will meet low to moderate income national objective.

Environmental Assessment: EXEMPT

Environmental Reviews: None

Activity Attributes: None



Grantee Activity Number: LBAP HMID LMHI 20-066-025-

C202 BridgeCity HI

Activity Title: Buyout Program - Housing Incentives

Activity Type:

Housing incentives to encourage resettlement

Project Number:

0007

Projected Start Date:

01/26/2020

Project Draw Block by HUD:

Not Blocked

Activity Draw Block by HUD:

Not Blocked

Block Drawdown By Grantee:

Not Blocked

National Objective:

Low/Mod: Benefit to low- and moderate-income persons/families

Activity Status:

Under Way

Project Title:

Local Buyout/Acquisition Program

Projected End Date:

06/30/2025

Project Draw Block Date by HUD:

08/18/2026 by Steven Edwards

Activity Draw Block Date by HUD:

Total Budget:

Grant Number Total Budget Most Impacted and Distressed Budget

B-17-DM-48-0001 \$ 35,000.00 \$ 35,000.00 B-18-DP-48-0001 \$ 0.00 \$ 0.00

<u>Total:</u> \$35,000.00 \$35,000.00

Other Funds: \$ 0.00

Total: \$ 35,000.00

Benefit Report Type:

Direct (Households)

Ancillary Activities

None

Projected Beneficiaries	Total	Low	Mod	Low/Mod%
# Renter Households				0.0
# Owner Households	1		1	100.00
# of Households	1		1	100.00



# of Singlefamily Units	1
# of Multifamily Units	

of Housing Units 1

Proposed budgets for organizations carrying out Activity:

Responsible Organization Organization Type Proposed Budget

Bridge City Local Government \$35,000.00

Location Description:

Activities shall take place in the City of Bridge City. Zip Code 77611.

Activity Description:

The City of Bridge City will provide an acquisition and buyout program for residential dwellings affected by Hurricane Harvey. Assistance will be provided to homeowners who are located in a floodplain or reside in a repetitive flood area and who agree to relocate to outside the floodplain or a location of reduced flood risk. These activities will meet low to moderate income national objective.

Environmental Assessment: EXEMPT

Environmental Reviews: None

Activity Attributes: None



Grantee Activity Number: LBAP HMID LMHI 20-066-029-

C223 WestOrange

Activity Title: Acquisition Program - Housing Incentives

Activity Type:

Housing incentives to encourage resettlement

Project Number:

0007

Projected Start Date:

02/03/2020

Project Draw Block by HUD:

Not Blocked

Activity Draw Block by HUD:

Not Blocked

Block Drawdown By Grantee:

Not Blocked

National Objective:

Low/Mod: Benefit to low- and moderate-income persons/families

Activity Status:

Under Way

Project Title:

Local Buyout/Acquisition Program

Projected End Date:

11/30/2025

Project Draw Block Date by HUD:

08/18/2026 by Steven Edwards

Activity Draw Block Date by HUD:

Total Budget:

Grant Number Total Budget Most Impacted and Distressed Budget

B-17-DM-48-0001 \$ 35,000.00 \$ 35,000.00

B-18-DP-48-0001 \$ 0.00 \$ 0.00

<u>Total:</u> \$35,000.00 \$35,000.00

Other Funds: \$ 0.00

Total: \$ 35,000.00

Benefit Report Type:

Direct (Households)

Ancillary Activities

None

Projected Beneficiaries	Total	Low	Mod	Low/Mod%
# Renter Households				0.0
# Owner Households	1		1	100.00
# of Households	1		1	100.00



# of Singlefamily Units	1

of Multifamily Units

of Housing Units 1

Proposed budgets for organizations carrying out Activity:

Responsible Organization Organization Type Proposed Budget

CITY OF WEST ORANGE Local Government \$35,000.00

Location Description:

Activities shall take place in the City of West Orange. Zip Code 77630.

Activity Description:

The City of West Orange will provide an acquisition program for residential dwellings affected by Hurricane Harvey. Assistance will be provided to homeowners who are located in a floodplain or reside in a repetitive flood area and who agree to relocate to outside the floodplain or a location of reduced flood risk. These activities will meet low to moderate income national objective.

Environmental Assessment: EXEMPT

Environmental Reviews: None

Activity Attributes: None



Grantee Activity Number: LBAP_HMID_LMHI_20-066-031-C225_Jasper

Activity Title: Buyout Program - Housing Incentives

Activity Type:

Housing incentives to encourage resettlement

Project Number:

0007

Projected Start Date:

03/11/2020

Project Draw Block by HUD:

Not Blocked

Activity Draw Block by HUD:

Not Blocked

Block Drawdown By Grantee:

Not Blocked

National Objective:

Low/Mod: Benefit to low- and moderate-income persons/families

Activity Status:

Under Way

Project Title:

Local Buyout/Acquisition Program

Projected End Date:

06/30/2026

Project Draw Block Date by HUD:

08/18/2026 by Steven Edwards

Activity Draw Block Date by HUD:

Total Budget:

Grant Number Total Budget Most Impacted and Distressed Budget

B-17-DM-48-0001 \$ 140,129.78 \$ 140,129.78

B-18-DP-48-0001 \$ 0.00 \$ 0.00

<u>Total:</u> **\$ 140,129.78 \$ 140,129.78**

Other Funds: \$ 0.00

Total: \$ 140,129.78

Benefit Report Type:

Direct (Households)

Ancillary Activities

None

Projected Beneficiaries	Total	Low	Mod	Low/Mod%
# Renter Households				0.0
# Owner Households	2		2	100.00
# of Households	2		2	100.00

Projected Accomplishments Total

of Singlefamily Units



of Multifamily Units

of Housing Units 2

Proposed budgets for organizations carrying out Activity:

Jasper Unknown \$140,129.78

Location Description:

Activities shall take place in the City of Jasper. Zip Code 75951.

Activity Description:

The City of Jasper will provide a buyout program for residential dwellings affected by Hurricane Harvey. Assistance will be provided to homeowners who are located in a floodplain or reside in a repetitive flood area and who agree to relocate to outside the floodplain or a location of reduced flood risk. These activities will meet low to moderate income national objective.

Environmental Assessment: EXEMPT

Environmental Reviews: None

Activity Attributes: None



Grantee Activity Number: LBAP_HMID_LMHI_20-066-034-

C232 PortArthur HI

Activity Title: Housing Incentives

Activity Type:

Housing incentives to encourage resettlement

Project Number:

0007

Projected Start Date:

10/28/2020

Project Draw Block by HUD:

Not Blocked

Activity Draw Block by HUD:

Not Blocked

Block Drawdown By Grantee:

Not Blocked

National Objective:

Low/Mod: Benefit to low- and moderate-income persons/families

Activity Status:

Under Way

Project Title:

Local Buyout/Acquisition Program

Projected End Date:

12/31/2024

Project Draw Block Date by HUD:

08/18/2026 by Steven Edwards

Activity Draw Block Date by HUD:

Total Budget:

Grant Number Total Budget Most Impacted and Distressed Budget

B-17-DM-48-0001 \$ 70,799.99 \$ 70,799.99

B-18-DP-48-0001 \$ 0.00 \$ 0.00

<u>Total:</u> **\$70,799.99 \$70,799.99**

Other Funds: \$ 0.00

Total: \$ 70,799.99

Benefit Report Type:

Direct (Households)

Ancillary Activities

None

Projected Beneficiaries	Total	Low	Mod	Low/Mod%
# Renter Households				0.0
# Owner Households	22		22	100.00
# of Households	22		22	100.00



# of Singlefamily Units	22
# of Multifamily Units	

Proposed budgets for organizations carrying out Activity:

Responsible Organization Organization Type Proposed Budget Port Arthur Unknown \$70,799.99

22

Location Description:

of Housing Units

Activities shall take place in the City of Port Arthur. Zip codes 77640 - 77642.

Activity Description:

The City of Port Arthur will provide an acquisition program for residential dwellings affected by Hurricane Harvey. Assistance will be provided to homeowners who are located in a floodplain or reside in a repetitive flood area and who agree to relocate to outside the floodplain or a location of reduced flood risk. These activities will meet low to moderate income national objective.

Environmental Assessment: EXEMPT

Environmental Reviews: None

Activity Attributes: None



Grantee Activity Number: LBAP HMID LMHI 20-066-036-

C242 JeffersonCounty

Activity Title: Buyout Program - Housing Incentives

Activity Type:

Housing incentives to encourage resettlement

Project Number:

0007

Projected Start Date:

02/05/2020

Project Draw Block by HUD:

Not Blocked

Activity Draw Block by HUD:

Not Blocked

Block Drawdown By Grantee:

Not Blocked

National Objective:

Low/Mod: Benefit to low- and moderate-income persons/families

Activity Status:

Under Way

Project Title:

Local Buyout/Acquisition Program

Projected End Date:

05/31/2026

Project Draw Block Date by HUD:

08/18/2026 by Steven Edwards

Activity Draw Block Date by HUD:

Total Budget:

Total:

Grant Number Total Budget Most Impacted and Distressed Budget

\$80,000.00

B-17-DM-48-0001 \$ 80,000.00 \$ 80,000.00 B-18-DP-48-0001

\$ 80,000.00

\$ 0.00 \$ 0.00

Other Funds: \$ 0.00

Total: \$80,000.00

Benefit Report Type:

Direct (Households)

Ancillary Activities

None

Projected Beneficiaries	Total	Low	Mod	Low/Mod%
# Renter Households				0.0
# Owner Households	5		5	100.00
# of Households	5		5	100.00



# of Singlefamily Units	5
# of Multifamily Units	
# of Housing Units	5

Proposed budgets for organizations carrying out Activity:

Responsible OrganizationOrganization TypeProposed BudgetJefferson CountyUnknown\$ 80,000.00

Location Description:

Activities shall take place in Jefferson County. Zip Codes 77613, 77619, 77622, 77627, 77629, 77640 - 77642, 77651, 77655, 77665, 77701 - 77703, 77705 - 77709 and 77713.

Activity Description:

Jefferson County will provide a buyout program for residential dwellings affected by Hurricane Harvey. Assistance will be provided to homeowners who are located in a floodplain or reside in a repetitive flood area and who agree to relocate to outside the floodplain or a location of reduced flood risk. These activities will meet low to moderate income national objective.

Environmental Assessment	: EXEMPT		
Environmental Reviews:	None		
Activity Attributes:	None		
Activity Supporting Documents:		None	



Grantee Activity Number: LBAP HMID LMHI 20-066-040-

C259 Dickinson

Activity Title: Buyout Program - Housing Incentives

Activity Type:

Housing incentives to encourage resettlement

Project Number:

0007

Projected Start Date:

03/11/2020

Project Draw Block by HUD:

Not Blocked

Activity Draw Block by HUD:

Not Blocked

Block Drawdown By Grantee:

Not Blocked

National Objective:

Low/Mod: Benefit to low- and moderate-income persons/families

Activity Status:

Under Way

Project Title:

Local Buyout/Acquisition Program

Projected End Date:

08/31/2024

Project Draw Block Date by HUD:

08/18/2026 by Steven Edwards

Activity Draw Block Date by HUD:

Total Budget:

Grant Number Total Budget Most Impacted and Distressed Budget

B-17-DM-48-0001 \$ 343,900.04 \$ 343,900.04

B-18-DP-48-0001 \$ 0.00 \$ 0.00

<u>Total:</u> **\$ 343,900.04 \$ 343,900.04**

Other Funds: \$ 0.00

Total: \$ 343,900.04

Benefit Report Type:

Direct (Households)

Ancillary Activities

None

Projected Beneficiaries	Total	Low	Mod	Low/Mod%
# Renter Households				0.0
# Owner Households	53		53	100.00
# of Households	53		53	100.00



# of Singlefamily Units	53
# of Multifamily Units	

of Housing Units 53

Proposed budgets for organizations carrying out Activity:

Responsible Organization Organization Type Proposed Budget

Dickinson Unknown \$343,900.04

Location Description:

Activities shall take place in the City of Dickinson. Zip Codes 77539 and 77573.

Activity Description:

The City of Dickinson will provide a buyout program for residential dwellings affected by Hurricane Harvey. Assistance will be provided to homeowners who are located in a floodplain or reside in a repetitive flood area and who agree to relocate to outside the floodplain or a location of reduced flood risk. These activities will meet low to moderate income national objective.

Environmental Assessment: COMPLETED

Environmental Reviews: None

Activity Attributes: None



Grantee Activity Number: LBAP_HMID_LMHI_20-066-043-

C300 JasperCounty

Activity Title: Buyout Program - Housing Incentives

Activity Type:

Housing incentives to encourage resettlement

Project Number:

0007

Projected Start Date:

04/13/2020

Project Draw Block by HUD:

Not Blocked

Activity Draw Block by HUD:

Not Blocked

Block Drawdown By Grantee:

Not Blocked

National Objective:

Low/Mod: Benefit to low- and moderate-income persons/families

Activity Status:

Under Way

Project Title:

Local Buyout/Acquisition Program

Projected End Date:

06/30/2026

Project Draw Block Date by HUD:

08/18/2026 by Steven Edwards

Activity Draw Block Date by HUD:

Total Budget:

Grant Number Total Budget Most Impacted and Distressed Budget

B-17-DM-48-0001 \$ 210,000.00 \$ 210,000.00

B-18-DP-48-0001 \$ 0.00 \$ 0.00

<u>Total:</u> **\$210,000.00 \$210,000.00**

Other Funds: \$ 0.00

Total: \$ 210,000.00

Benefit Report Type:

Direct (Households)

Ancillary Activities

None

Projected Beneficiaries	Total	Low	Mod	Low/Mod%
# Renter Households				0.0
# Owner Households	4		4	100.00
# of Households	4		4	100.00



# of Singlefamily Units	4
# of Multifamily Units	

of Housing Units 4

Proposed budgets for organizations carrying out Activity:

Responsible OrganizationOrganization TypeProposed BudgetJasper CountyLocal Government\$ 210,000.00

asper County Local Government \$ 210,000.00

Location Description:

Activities shall take place in Jasper County. Zip Codes 75931, 77951, 77956, 77612 and 77615.

Activity Description:

Jasper County will provide a buyout program for residential dwellings affected by Hurricane Harvey. Assistance will be provided to homeowners who are located in a floodplain or reside in a repetitive flood area and who agree to relocate to outside the floodplain or a location of reduced flood risk. These activities will meet low to moderate income national objective.

Environmental Assessment: EXEMPT

Environmental Reviews: None

Activity Attributes: None



Grantee Activity Number: LBAP HMID LMHI 20-066-044-

C314 Beaumont

Activity Title: Buyout Program - Housing Incentives

Activity Type:

Housing incentives to encourage resettlement

Project Number:

0007

Projected Start Date:

04/30/2020

Project Draw Block by HUD:

Not Blocked

Activity Draw Block by HUD:

Not Blocked

Block Drawdown By Grantee:

Not Blocked

National Objective:

Low/Mod: Benefit to low- and moderate-income persons/families

Activity Status:

Under Way

Project Title:

Local Buyout/Acquisition Program

Projected End Date:

05/31/2026

Project Draw Block Date by HUD:

08/18/2026 by Steven Edwards

Activity Draw Block Date by HUD:

Total Budget:

Grant Number Total Budget Most Impacted and Distressed Budget

B-17-DM-48-0001 \$ 353,289.52 \$ 353,289.52

B-18-DP-48-0001 \$ 0.00 \$ 0.00

<u>Total:</u> **\$ 353,289.52 \$ 353,289.52**

Other Funds: \$ 0.00

Total: \$ 353,289.52

Benefit Report Type:

Direct (Households)

Ancillary Activities

None

Projected Beneficiaries	Total	Low	Mod	Low/Mod%
# Renter Households				0.0
# Owner Households	7		7	100.00
# of Households	7		7	100.00



# of Singlefamily Units	7
# of Multifamily Units	

of Housing Units 7

Proposed budgets for organizations carrying out Activity:

Responsible Organization Organization Type Proposed Budget

Beaumont Local Government \$353,289.52

Location Description:

Activities shall take place in City of Beaumont. Zip Codes 77701 - 77703, 77705 - 77709 and 77713.

Activity Description:

The City of Beaumont will provide a buyout program for residential dwellings affected by Hurricane Harvey. Assistance will be provided to homeowners who are located in a floodplain or reside in a repetitive flood area and who agree to relocate to outside the floodplain or a location of reduced flood risk. These activities will meet low to moderate income national objective.

Environmental Assessment: EXEMPT

Environmental Reviews: None

Activity Attributes: None



Grantee Activity Number: LBAP_HMID_LMHI_20-066-046-

C455 GalvestonCounty HI

Activity Title: Housing Incentives

Activity Type:

Housing incentives to encourage resettlement

Project Number:

0007

Projected Start Date:

07/02/2020

Project Draw Block by HUD:

Not Blocked

Activity Draw Block by HUD:

Not Blocked

Block Drawdown By Grantee:

Not Blocked

National Objective:

Low/Mod: Benefit to low- and moderate-income persons/families

Activity Status:

Under Way

Project Title:

Local Buyout/Acquisition Program

Projected End Date:

08/31/2025

Project Draw Block Date by HUD:

08/18/2026 by Steven Edwards

Activity Draw Block Date by HUD:

Total Budget:

Grant Number Total Budget Most Impacted and Distressed Budget

B-17-DM-48-0001 \$ 20,000.00 \$ 20,000.00 B-18-DP-48-0001 \$ 0.00 \$ 0.00

<u>Total:</u> **\$20,000.00 \$20,000.00**

Other Funds: \$ 0.00

Total: \$ 20,000.00

Benefit Report Type:

Direct (Households)

Ancillary Activities

None

Projected Beneficiaries	Total	Low	Mod	Low/Mod%
# Renter Households				0.0
# Owner Households	2		2	100.00
# of Households	2		2	100.00



# of Singlefamily Units	2
# of Multifamily Units	
# of Housing Units	2

Responsible Organization Organization Type Proposed Budget

Galveston County Local Government \$20,000.00

Location Description:

Activities shall take place in Galveston County. Zip Codes 77510, 77511, 77517, 77518, 77539, 77546, 77550, 77551, 77554, 77563, 77565, 77568, 77573, 77590, 77591, 77592, 77617, 77623, 77650 and 77951.

Activity Description:

Environmental Reviews:

Galveston County will provide an acquisition program for residential dwellings affected by Hurricane Harvey. Assistance will be provided to homeowners who are located in a floodplain or reside in a repetitive flood area and who agree to relocate to outside the floodplain or a location of reduced flood risk. These activities will meet the low to moderate income national objective.

The incouplant of a focusion of focusion in	
Environmental Assessment:	EXEMPT

Activity Attributes: None

Activity Supporting Documents: None



Grantee Activity Number: LBAP HMID LMHI 20-066-048-

C526 OrangeCounty HI

Activity Title: Buyout Program - Housing Incentives

Activity Type:

Housing incentives to encourage resettlement

Project Number:

0007

Projected Start Date:

07/02/2020

Project Draw Block by HUD:

Not Blocked

Activity Draw Block by HUD:

Not Blocked

Block Drawdown By Grantee:

Not Blocked

National Objective:

Low/Mod: Benefit to low- and moderate-income persons/families

Activity Status:

Under Way

Project Title:

Local Buyout/Acquisition Program

Projected End Date:

02/28/2026

Project Draw Block Date by HUD:

08/18/2026 by Steven Edwards

Activity Draw Block Date by HUD:

Total Budget:

Grant Number Total Budget Most Impacted and Distressed Budget

B-17-DM-48-0001 \$ 70,204.68 \$ 70,204.68

B-18-DP-48-0001 \$ 0.00 \$ 0.00

<u>Total:</u> **\$70,204.68 \$70,204.68**

Other Funds: \$ 0.00

Total: \$ 70,204.68

Benefit Report Type:

Direct (Households)

Ancillary Activities

None

Projected Beneficiaries	Total	Low	Mod	Low/Mod%
# Renter Households				0.0
# Owner Households	2		2	100.00
# of Households	2		2	100.00

Projected Accomplishments Total



# of Singlefamily Units	2
# of Multifamily Units	

Responsible Organization Organization Type Proposed Budget

2

Orange County Unknown \$70,204.68

Location Description:

of Housing Units

Activities shall take place in Orange County. Zip Codes 77611, 77630, 77632, 77639 and 77662.

Activity Description:

Orange County will provide a buyout program for residential dwellings affected by Hurricane Harvey. Assistance will be provided to homeowners who are located in a floodplain or reside in a repetitive flood area and who agree to relocate to outside the floodplain or a location of reduced flood risk. These activities will meet low to moderate income national objective.

Environmental Assessment: EXEMPT

Environmental Reviews: None

Activity Attributes: None



Grantee Activity Number: LBAP_HMID_LMI_20-066-035-C237_PineForest

Activity Title: Acquisition - general

Activity Type:

Acquisition - general

Project Number:

0007

Projected Start Date:

02/14/2020

Project Draw Block by HUD:

Not Blocked

Activity Draw Block by HUD:

Not Blocked

Block Drawdown By Grantee:

Not Blocked

National Objective:

Urgent Need: A community development need having a particular urgency because existing conditions pose a serious and immediate

threat to the health and welfare of the community

Activity Status:

Completed

Project Title:

Local Buyout/Acquisition Program

Projected End Date:

05/31/2024

Project Draw Block Date by HUD:

08/18/2026 by Steven Edwards

Activity Draw Block Date by HUD:

Total Budget:

Grant Number Total Budget Most Impacted and Distressed Budget

B-17-DM-48-0001 \$ 19,416.55 \$ 19,416.55 B-18-DP-48-0001 \$ 0.00 \$ 0.00

Total: \$ 19,416.55 \$ 19,416.55

Other Funds: \$ 0.00

Total: \$ 19,416.55

Benefit Report Type:

Direct (Households)

Ancillary Activities

Owner Households

None

Projected Beneficiaries Total Low Mod Low/Mod%

of Households 0.0

of Permanent Jobs Created 0.0

Projected Accomplishments Total



0.0

of Singlefamily Units
of Housing Units
Total acquisition compensation to owners
of Parcels acquired voluntarily
of Parcels acquired by admin settlement
of Parcels acquired by condemnation
of buildings (non-residential)
of Properties
Proposed budgets for organ

Responsible Organization

Pine Forest

Unknown

\$ 19,416.55

Location Description:

Activities were expected to occur in the City of Pine Forest.

Activity Description:

The City of Pine Forest will provide an acquisition program for residential dwellings affected by Hurricane Harvey. Due to a multitude of factors, this program was not completed. All expenses are related to activity delivery costs for reaching the Housing Guidelines Approval milestone.

Environmental Assessment: EXEMPT

Environmental Reviews: None

Activity Attributes: None

Activity Supporting Documents: None



Grantee Activity Number: LBAP_HMID_LMI_20-066-037-C245_Pearland

Activity Title: Buyout Program

Activity Type:

Acquisition - buyout of residential properties

Project Number:

0007

Projected Start Date:

03/25/2020

Project Draw Block by HUD:

Not Blocked

Activity Draw Block by HUD:

Not Blocked

Block Drawdown By Grantee:

Not Blocked

National Objective:

Low/Mod: Benefit to low- and moderate-income persons/families

Activity Status:

Under Way

Project Title:

Local Buyout/Acquisition Program

Projected End Date:

06/30/2024

Project Draw Block Date by HUD:

08/18/2026 by Steven Edwards

Activity Draw Block Date by HUD:

Total Budget:

Grant Number Total Budget Most Impacted and Distressed Budget

B-17-DM-48-0001 \$ 305,900.00 \$ 305,900.00

B-18-DP-48-0001 \$ 0.00 \$ 0.00

Total: \$305,900.00 \$305,900.00

Other Funds: \$ 0.00

Total: \$ 305,900.00

Benefit Report Type:

Direct (Households)

Ancillary Activities

None

Projected BeneficiariesTotalLowModLow/Mod%# Owner Households66100.00# of Households66100.00

Projected AccomplishmentsTotal# of Singlefamily Units6# of Housing Units6



Activity funds eligible for DREF (Ike Only)

Total acquisition compensation to owners

of Parcels acquired voluntarily

of Parcels acquired by admin settlement

of Parcels acquired by condemnation

of Properties

Proposed budgets for organizations carrying out Activity:

Responsible OrganizationOrganization TypeProposed BudgetPEARLAND, CITY OFLocal Government\$ 305,900.00

Location Description:

Activities shall take place in City of Pearland. Zip Codes 77089, 77581 and 77584.

Activity Description:

The City of Pearland will provide a buyout program for residential dwellings affected by Hurricane Harvey. Assistance will be provided to homeowners who are located in a floodplain or reside in a repetitive flood area and who agree to relocate to outside the floodplain or a location of reduced flood risk. These activities will meet low to moderate income national objective.

Environmental Assessment: UNDERWAY

Environmental Reviews: None

Activity Attributes: None



Grantee Activity Number: LBAP_HMID_LMI_20-066-038-C251_RoseHill

Activity Title: Acquisition - general

Activity Type:

Acquisition - general

Project Number:

0007

Projected Start Date:

06/05/2020

Project Draw Block by HUD:

Not Blocked

Activity Draw Block by HUD:

Not Blocked

Block Drawdown By Grantee:

Not Blocked

National Objective:

Low/Mod: Benefit to low- and moderate-income persons/families

Activity Status:

Under Way

Project Title:

Local Buyout/Acquisition Program

Projected End Date:

12/31/2024

Project Draw Block Date by HUD:

08/18/2026 by Steven Edwards

Activity Draw Block Date by HUD:

Total Budget:

Grant Number Total Budget Most Impacted and Distressed Budget

B-17-DM-48-0001 \$ 1,127,292.27 \$ 1,127,292.27

B-18-DP-48-0001 \$ 0.00 \$ 0.00

Total: \$ 1,127,292.27 \$ 1,127,292.27

Other Funds: \$ 0.00

Total: \$ 1,127,292.27

Benefit Report Type:

Direct (Households)

Ancillary Activities

None

Projected Beneficiaries	Total	Low	Mod	Low/Mod%
# Owner Households	11		11	100.00
# of Households	11		11	100.00

Projected AccomplishmentsTotal# of Singlefamily Units11# of Housing Units11



Total acquisition compensation to owners
of Parcels acquired voluntarily
of Parcels acquired by admin settlement

of Parcels acquired by condemnation

of buildings (non-residential)

of Properties

Proposed budgets for organizations carrying out Activity:

Responsible OrganizationOrganization TypeProposed BudgetRose Hill Acres, City ofLocal Government\$ 1,127,292.27

Location Description:

Activities shall take place in the City of Rose Hill Acres. Zip Codes 77567.

Activity Description:

The City of Rose Hill will provide an acquisition program for residential dwellings affected by Hurricane Harvey. Assistance will be provided to homeowners who are located in a floodplain or reside in a repetitive flood area and who agree to relocate to outside the floodplain or a location of reduced flood risk. These activities will meet low to moderate income national objective.

Environmental Assessment: UNDERWAY

Environmental Reviews: None

Activity Attributes: None



Grantee Activity Number: LBAP_HMID_LMI_20-066-040-C259_Dickinson

Activity Title: Acquisition - general

Activity Type:

Acquisition - general

Project Number:

0007

Projected Start Date:

03/11/2020

Project Draw Block by HUD:

Not Blocked

Activity Draw Block by HUD:

Not Blocked

Block Drawdown By Grantee:

Not Blocked

National Objective:

Low/Mod: Benefit to low- and moderate-income persons/families

Activity Status:

Under Way

Project Title:

Local Buyout/Acquisition Program

Projected End Date:

08/31/2024

Project Draw Block Date by HUD:

08/18/2026 by Steven Edwards

Activity Draw Block Date by HUD:

Total Budget:

Grant Number Total Budget Most Impacted and Distressed Budget

B-17-DM-48-0001 \$ 4,072,500.00 \$ 4,072,500.00

B-18-DP-48-0001 \$ 0.00 \$ 0.00

Total: \$4,072,500.00 \$4,072,500.00

Other Funds: \$ 0.00

Total: \$ 4,072,500.00

Benefit Report Type:

Direct (Households)

Ancillary Activities

None

 Projected Beneficiaries
 Total
 Low
 Mod
 Low/Mod%

 # Owner Households
 50
 35
 70.00

 # of Households
 50
 35
 70.00

Projected AccomplishmentsTotal# of Singlefamily Units50# of Housing Units50



Total acquisition compensation to owners
of Parcels acquired voluntarily
of Parcels acquired by admin settlement
of Parcels acquired by condemnation
of buildings (non-residential)
of Properties

Proposed budgets for organizations carrying out Activity:

Responsible OrganizationOrganization TypeProposed BudgetDickinsonUnknown\$ 4,072,500.00

Location Description:

Activities shall take place in the City of Dickinson. Zip Codes 77539 and 77573.

Activity Description:

The City of Dickinson will provide an acquisition program for residential dwellings affected by Hurricane Harvey. Assistance will be provided to homeowners who are located in a floodplain or reside in a repetitive flood area and who agree to relocate to outside the floodplain or a location of reduced flood risk. These activities will meet low to moderate income national objective.

Environmental Assessment: COMPLETED

Environmental Reviews: None

Activity Attributes: None



Grantee Activity Number: LBAP_HMID_LMI_20-066-046-

C455_GalvestonCounty_ACQ

Activity Title: Acquisition - Buyout

Activity Type:

Acquisition - buyout of residential properties

Project Number:

0007

Projected Start Date:

07/02/2020

Project Draw Block by HUD:

Not Blocked

Activity Draw Block by HUD:

Not Blocked

Block Drawdown By Grantee:

Not Blocked

National Objective:

Low/Mod: Benefit to low- and moderate-income persons/families

Activity Status:

Under Way

Project Title:

Local Buyout/Acquisition Program

Projected End Date:

08/31/2025

Project Draw Block Date by HUD:

08/18/2026 by Steven Edwards

Activity Draw Block Date by HUD:

Total Budget:

Grant Number Total Budget Most Impacted and Distressed Budget

B-17-DM-48-0001 \$ 665,426.00 \$ 665,426.00

B-18-DP-48-0001 \$ 0.00 \$ 0.00

<u>Total:</u> \$ 665,426.00 \$ 665,426.00

Other Funds: \$ 0.00

Total: \$ 665,426.00

Benefit Report Type:

Direct (Households)

Ancillary Activities

None

Projected Beneficiaries	Total	Low	Mod	Low/Mod%
# Renter Households				0.0
# Owner Households	2		2	100.00
# of Households	2		2	100.00

Projected Accomplishments Total



# of Singlefamily Units	2
-------------------------	---

of Multifamily Units

of Housing Units 2

Activity funds eligible for DREF (Ike Only)

Total acquisition compensation to owners

of Parcels acquired voluntarily

of Parcels acquired by admin settlement

of Parcels acquired by condemnation

of Properties

Proposed budgets for organizations carrying out Activity:

Responsible OrganizationOrganization TypeProposed BudgetGalveston CountyLocal Government\$ 665,426.00

Location Description:

Activities shall take place in Galveston County. Zip Codes 77510, 77511, 77517, 77518, 77539, 77546, 77550, 77551, 77554, 77563, 77565, 77568, 77573, 77590, 77591, 77592, 77617, 77623, 77650 and 77951.

Activity Description:

Galveston County will provide an acquisition program for residential dwellings affected by Hurricane Harvey. Assistance will be provided to homeowners who are located in a floodplain or reside in a repetitive flood area and who agree to relocate to outside the floodplain or a location of reduced flood risk. These activities will meet the low to moderate income national objective.

Environmental	Assessment:	UNDERWAY
----------------------	-------------	----------

Environmental Reviews: None

Activity Attributes: None



Grantee Activity Number: LBAP_HMID_LMI_GranteeSupport[H5b]_ACQ

Activity Title: Grantee Support for Subrecipient HMID LMI

Acquisition - General

Activity Type:

Acquisition - general

Project Number:

0007

Projected Start Date:

08/25/2018

Project Draw Block by HUD:

Not Blocked

Activity Draw Block by HUD:

Not Blocked

Block Drawdown By Grantee:

Not Blocked

National Objective:

Low/Mod: Benefit to low- and moderate-income persons/families

Activity Status:

Under Way

Project Title:

Local Buyout/Acquisition Program

Projected End Date:

08/25/2026

Project Draw Block Date by HUD:

08/18/2026 by Steven Edwards

Activity Draw Block Date by HUD:

Total Budget:

Grant Number Total Budget Most Impacted and Distressed Budget

B-17-DM-48-0001 \$ 72,917.26 \$ 72,917.26

B-18-DP-48-0001 \$ 0.00 \$ 0.00

<u>Total:</u> **\$72,917.26 \$72,917.26**

Other Funds: \$ 0.00

Total: \$ 72,917.26

Benefit Report Type:

NΑ

Ancillary Activities



Activity Supporting Documents:

Responsible Organization
Texas General Land Office
State Agency
\$ 72,917.26

Location Description:

Activity Description:
Grantee Support for Subrecipient HMID LMI Acquisition - General activities - see "Associated Activities" for full list of activities, beneficiaries, and accomplishments.

Environmental Assessment: EXEMPT

Environmental Reviews: None

Activity Attributes: None



Grantee Activity Number: LBAP_HMID_LMI_GranteeSupport[H5b]_ACQ_B

Activity Title: Grantee Support for Subrecipient HMID LMI

Acquisition - Buyout

Activity Type:

Acquisition - buyout of residential properties

Project Number:

0007

Projected Start Date:

08/25/2018

Project Draw Block by HUD:

Not Blocked

Activity Draw Block by HUD:

Not Blocked

Block Drawdown By Grantee:

Not Blocked

National Objective:

Low/Mod: Benefit to low- and moderate-income persons/families

Activity Status:

Under Way

Project Title:

Local Buyout/Acquisition Program

Projected End Date:

08/25/2026

Project Draw Block Date by HUD:

08/18/2026 by Steven Edwards

Activity Draw Block Date by HUD:

Total Budget:

Grant Number Total Budget Most Impacted and Distressed Budget

B-17-DM-48-0001 \$ 2,108,562.41 \$ 2,108,562.41

B-18-DP-48-0001 \$ 0.00 \$ 0.00

<u>Total:</u> **\$ 2,108,562.41 \$ 2,108,562.41**

Other Funds: \$ 0.00

Total: \$ 2,108,562.41

Benefit Report Type:

NΑ

Ancillary Activities



None

Responsible Organization

Activity Attributes:

Activity Supporting Documents:

Texas General Land Office State Agency \$ 2,108,562.41

Location Description:

Activity Description:

Grantee Support for Subrecipient HMID Low- and Moderate-Income Acquisition - Buyout activities - see "Associated Activities" for full list of activities, beneficiaries, and accomplishments.

Environmental Assessment: EXEMPT

Environmental Reviews: None

Organization Type

Proposed Budget



Grantee Activity Number: LBAP_HMID_LMI_GranteeSupport[H5b]_HA

Activity Title: Grantee Support for Subrecipient HMID LMI

Homeownership Assistance

Activity Type:

Homeownership Assistance to low- and moderate-income

Project Number:

0007

Projected Start Date:

08/25/2018

Project Draw Block by HUD:

Not Blocked

Activity Draw Block by HUD:

Not Blocked

Block Drawdown By Grantee:

Not Blocked

National Objective:

Low/Mod: Benefit to low- and moderate-income persons/families

Activity Status:

Under Way

Project Title:

Local Buyout/Acquisition Program

Projected End Date:

08/25/2026

Project Draw Block Date by HUD:

08/18/2026 by Steven Edwards

Activity Draw Block Date by HUD:

Total Budget:

Grant Number Total Budget Most Impacted and Distressed Budget

B-17-DM-48-0001 \$ 46,750.36 \$ 46,750.36

B-18-DP-48-0001 \$ 0.00 \$ 0.00

<u>Total:</u> **\$46,750.36 \$46,750.36**

Other Funds: \$ 0.00

Total: \$ 46,750.36

Benefit Report Type:

NΑ

Ancillary Activities



Responsible Organization

Activity Supporting Documents:

Texas General Land Office State Agency \$ 46,750.36

Location Description:

Activity Description:

Grantee Support for Subrecipient HMID Low/Moderate Income Homeownership Assistance activities - see "Associated Activities" for full list of activities, beneficiaries, and accomplishments.

Environmental Assessment: EXEMPT

Environmental Reviews: None

Activity Attributes: None

None

Organization Type

Proposed Budget



Grantee Activity Number: LBAP HMID LMI GranteeSupport[H5b] HI

Grantee Support for Subrecipient HMID LMI Activity Title:

Housing Incentives

Activity Type:

Housing incentives to encourage resettlement

Project Number:

0007

Projected Start Date:

08/25/2018

Project Draw Block by HUD:

Not Blocked

Activity Draw Block by HUD:

Not Blocked

Block Drawdown By Grantee:

Not Blocked

National Objective:

Low/Mod: Benefit to low- and moderate-income persons/families

Activity Status:

Under Way

Project Title:

Local Buyout/Acquisition Program

Projected End Date:

08/25/2026

Project Draw Block Date by HUD:

08/18/2026 by Steven Edwards

Activity Draw Block Date by HUD:

Total Budget:

Most Impacted and Distressed Budget Grant Number Total Budget

B-17-DM-48-0001 \$ 320,835.96 \$ 320,835.96

B-18-DP-48-0001 \$ 0.00 \$ 0.00

Total: \$ 320,835.96 \$ 320,835.96

Other Funds: \$ 0.00

Total: \$ 320,835.96

Benefit Report Type:

NA

Ancillary Activities



Activity Supporting Documents:

Responsible Organization
Texas General Land Office
State Agency
State



Grantee Activity Number: LBAP_HMID_LMI_GranteeSupport[H5b]_RA

Activity Title: Grantee Support for Subrecipient HMID LMI

Relocation Assistance

Activity Type:

Relocation payments and assistance

Project Number:

0007

Projected Start Date:

08/25/2018

Project Draw Block by HUD:

Not Blocked

Activity Draw Block by HUD:

Not Blocked

Block Drawdown By Grantee:

Not Blocked

National Objective:

Low/Mod: Benefit to low- and moderate-income persons/families

Activity Status:

Under Way

Project Title:

Local Buyout/Acquisition Program

Projected End Date:

08/25/2026

Project Draw Block Date by HUD:

08/18/2026 by Steven Edwards

Activity Draw Block Date by HUD:

Total Budget:

Grant Number Total Budget Most Impacted and Distressed Budget

B-17-DM-48-0001 \$ 538,980.10 \$ 538,980.10

B-18-DP-48-0001 \$ 0.00 \$ 0.00

<u>Total:</u> **\$ 538,980.10 \$ 538,980.10**

Other Funds: \$ 0.00

Total: \$ 538,980.10

Benefit Report Type:

NΑ

Ancillary Activities



None

Texas General Land Office State Agency \$ 538,980.10

Location Description:

Activity Description:

Grantee Support for Subrecipient HMID Low- and Moderate-Income Relocation Assistance activities - see "Associated Activities" for full list of activities, beneficiaries, and accomplishments.

Environmental Assessment: EXEMPT

Organization Type

Proposed Budget

Activity Attributes: None

Responsible Organization

Environmental Reviews:



Grantee Activity Number: LBAP_HMID_UN_20-066-001-

B956 MontgomeryCounty

Activity Title: Buyout Program

Activity Type:

Acquisition - buyout of residential properties

Project Number:

0007

Projected Start Date:

11/25/2019

Project Draw Block by HUD:

Not Blocked

Activity Draw Block by HUD:

Not Blocked

Block Drawdown By Grantee:

Not Blocked

National Objective:

Urgent Need: A community development need having a particular urgency because existing conditions pose a serious and immediate

threat to the health and welfare of the community

Activity Status:

Under Way

Project Title:

Local Buyout/Acquisition Program

Projected End Date:

12/31/2026

Project Draw Block Date by HUD:

08/18/2026 by Steven Edwards

Activity Draw Block Date by HUD:

Total Budget:

Grant Number Total Budget Most Impacted and Distressed Budget

B-17-DM-48-0001 \$ 2,823,594.86 \$ 2,823,594.86

B-18-DP-48-0001 \$ 0.00 \$ 0.00

<u>Total:</u> **\$ 2,823,594.86 \$ 2,823,594.86**

Other Funds: \$ 0.00

Total: \$ 2,823,594.86

Benefit Report Type:

Direct (Households)

Ancillary Activities

Projected Beneficiaries	Total	Low	Mod	Low/Mod%
# Renter Households				0.0
# Owner Households	14			0.00
# of Households	14			0.00



Projected Accomplishments
of Singlefamily Units

Total

of Multifamily Units

of Housing Units 14

Activity funds eligible for DREF (Ike Only)

Total acquisition compensation to owners

of Parcels acquired voluntarily

of Parcels acquired by admin settlement

of Parcels acquired by condemnation

of Properties

Proposed budgets for organizations carrying out Activity:

Responsible OrganizationOrganization TypeProposed BudgetMontgomeryUnknown\$ 0.00Montgomery CountyLocal Government\$ 3,203,971.10

Location Description:

Activities shall take place in Montgomery County. Zip Codes 77301 - 77306, 77316, 77318, 77328, 77333, 77339, 77535 - 77538, 77362, 77365, 77372, 77378, 77380 - 77382, 77384 - 77386, 77387 and 77447.

Activity Description:

Montgomery County will provide a buyout program for residential dwellings affected by Hurricane Harvey. Assistance will be provided to homeowners who are located in a floodplain or reside in a repetitive flood area and who agree to relocate to outside the floodplain or a location of reduced flood risk. These activities will meet the urgent need national objective.

Environmental Assessment: UNDERWAY

Environmental Reviews: None

Activity Attributes: None



Grantee Activity Number: LBAP_HMID_UN_20-066-001-

B956 Montgomery County DPA

Activity Title: Homeownership Assistance

Activity Type:

Homeownership Assistance (with waiver only)

Project Number:

0007

Projected Start Date:

11/24/2019

Project Draw Block by HUD:

Not Blocked

Activity Draw Block by HUD:

Not Blocked

Block Drawdown By Grantee:

Not Blocked

National Objective:

Urgent Need: A community development need having a particular urgency because existing conditions pose a serious and immediate

threat to the health and welfare of the community

Activity Status:

Under Way

Project Title:

Local Buyout/Acquisition Program

Projected End Date:

12/31/2026

Project Draw Block Date by HUD:

08/18/2026 by Steven Edwards

Activity Draw Block Date by HUD:

Total Budget:

Grant Number Total Budget Most Impacted and Distressed Budget

B-17-DM-48-0001 \$ 175,000.00 \$ 175,000.00

B-18-DP-48-0001 \$ 0.00 \$ 0.00

<u>Total:</u> **\$ 175,000.00 \$ 175,000.00**

Other Funds: \$ 0.00

Total: \$ 175,000.00

Benefit Report Type:

Direct (Households)

Ancillary Activities

None

Projected BeneficiariesTotalLowModLow/Mod%# Owner Households50.00

of Households 5 0.00

Projected Accomplishments Total



# of Singlefamily Units	5
# of Multifamily Units	
# of Housing Units	5

Responsible OrganizationOrganization TypeProposed BudgetMontgomery CountyLocal Government\$ 175,000.00

Location Description:

Activities shall take place in Montgomery County, specifically throughout the City of Patton Village. Zip Codes 77301 - 77306, 77316, 77318, 77328, 77333, 77339, 77535 - 77538, 77362, 77365, 77372, 77378, 77380 - 77382, 77384 - 77386, 77387 and 77447.

Activity Description:

Montgomery County will provide a buyout program for residential dwellings affected by Hurricane Harvey. Assistance will be provided to homeowners who are located in a floodplain or reside in a repetitive flood area and who agree to relocate to outside the floodplain or a location of reduced flood risk. Once these households have completed the acquisition process the land will be used as a water retention area for future flooding benefitting the City of Patton Village. These activities will meet low to moderate income national objective.

used as a water retention area for future income national objective.	flooding benefitting the City of Patton Village.	These activities will meet low to moderate
Environmental Assessment:	EXEMPT	
Environmental Reviews:	None	

Activity Attributes: None



Grantee Activity Number: LBAP_HMID_UN_20-066-001-

B956_MontgomeryCounty_HI

Activity Title: Housing Incentives

Activity Type:

Housing incentives to encourage resettlement

Project Number:

0007

Projected Start Date:

11/24/2019

Project Draw Block by HUD:

Not Blocked

Activity Draw Block by HUD:

Not Blocked

Block Drawdown By Grantee:

Not Blocked

National Objective:

Urgent Need: A community development need having a particular urgency because existing conditions pose a serious and immediate

threat to the health and welfare of the community

Activity Status:

Under Way

Project Title:

Local Buyout/Acquisition Program

Projected End Date:

12/31/2026

Project Draw Block Date by HUD:

08/18/2026 by Steven Edwards

Activity Draw Block Date by HUD:

Total Budget:

Grant Number Total Budget Most Impacted and Distressed Budget

B-17-DM-48-0001 \$ 60,000.00 \$ 60,000.00

B-18-DP-48-0001 \$ 0.00 \$ 0.00

<u>Total:</u> \$60,000.00 \$60,000.00

Other Funds: \$ 0.00

Total: \$ 60,000.00

Benefit Report Type:

Direct (Households)

Ancillary Activities

Projected Beneficiaries	Total	Low	Mod	Low/Mod%
# Renter Households				0.0
# Owner Households	6			0.00
# of Households	6			0.00



Projected Accomplishments Total # of Singlefamily Units 6 # of Multifamily Units # of Housing Units 6

Proposed budgets for organizations carrying out Activity:

Responsible Organization Organization Type Proposed Budget Montgomery County Local Government \$ 60,000.00

Location Description:

Activities shall take place in Montgomery County, specifically throughout the City of Patton Village. Zip Codes 77301 - 77306, 77316, 77318, 77328, 77333, 77339, 77535 - 77538, 77362, 77365, 77372, 77378, 77380 - 77382, 77384 - 77386, 77387 and 77447.

Activity Description:

Montgomery County will provide a buyout program for residential dwellings affected by Hurricane Harvey. Assistance will be provided to homeowners who are located in a floodplain or reside in a repetitive flood area and who agree to relocate to outside the floodplain or a location of reduced flood risk. Once these households have completed the acquisition process the land will be

used as a water retention area for future income national objective.	flooding benefitting the City of Patton Village. These activities will meet low to moderate
Environmental Assessment:	EXEMPT
Environmental Reviews:	None

Activity Attributes: None



Grantee Activity Number: LBAP_HMID_UN_20-066-001-

B956 MontgomeryCounty RA

Activity Title: Buyout Program - Relocation Assistance

Activity Type:

Relocation payments and assistance

Project Number:

0007

Projected Start Date:

11/25/2019

Project Draw Block by HUD:

Not Blocked

Activity Draw Block by HUD:

Not Blocked

Block Drawdown By Grantee:

Not Blocked

National Objective:

Urgent Need: A community development need having a particular urgency because existing conditions pose a serious and immediate

threat to the health and welfare of the community

Activity Status:

Under Way

Project Title:

Local Buyout/Acquisition Program

Projected End Date:

12/31/2026

Project Draw Block Date by HUD:

08/18/2026 by Steven Edwards

Activity Draw Block Date by HUD:

Total Budget:

Grant Number Total Budget Most Impacted and Distressed Budget

B-17-DM-48-0001 \$ 216,000.00 \$ 216,000.00

B-18-DP-48-0001 \$ 0.00 \$ 0.00

<u>Total:</u> **\$ 216,000.00 \$ 216,000.00**

Other Funds: \$ 0.00

Total: \$ 216,000.00

Benefit Report Type:

Direct (Households)

Ancillary Activities

Projected Beneficiaries	Total	Low	Mod	Low/Mod%
# Renter Households				0.0
# Owner Households	14			0.00
# of Households	14			0.00



Projected Accomplishments

Activity funds eligible for DREF (Ike Only)

of Non-business Organizations benefitting

of Businesses

Proposed budgets for organizations carrying out Activity:

Total

Montgomery Unknown \$ 0.00

Montgomery County Local Government \$ 179,866.46

Location Description:

Activities shall take place in Montgomery County. Zip Codes 77301 - 77306, 77316, 77318, 77328, 77333, 77339, 77535 - 77538, 77362, 77365, 77372, 77378, 77380 - 77382, 77384 - 77386, 77387 and 77447.

Activity Description:

Montgomery County will provide a buyout program for residential dwellings affected by Hurricane Harvey. Assistance will be provided to homeowners who are located in a floodplain or reside in a repetitive flood area and who agree to relocate to outside the floodplain or a location of reduced flood risk. These activities will meet the urgent need national objective.

Environmental Assessment: EXEMPT

Environmental Reviews: None

Activity Attributes: None



Grantee Activity Number: LBAP_HMID_UN_20-066-004-

C033 VictoriaCounty

Activity Title: Buyout Program

Activity Type:

Acquisition - buyout of residential properties

Project Number:

0007

Projected Start Date:

12/02/2019

Project Draw Block by HUD:

Not Blocked

Activity Draw Block by HUD:

Not Blocked

Block Drawdown By Grantee:

Not Blocked

National Objective:

Urgent Need: A community development need having a particular urgency because existing conditions pose a serious and immediate

threat to the health and welfare of the community

Activity Status:

Under Way

Project Title:

Local Buyout/Acquisition Program

Projected End Date:

10/31/2024

Project Draw Block Date by HUD:

08/18/2026 by Steven Edwards

Activity Draw Block Date by HUD:

Total Budget:

Grant Number Total Budget Most Impacted and Distressed Budget

B-17-DM-48-0001 \$ 11,666.67 \$ 11,666.67

B-18-DP-48-0001 \$ 0.00 \$ 0.00

<u>Total:</u> **\$ 11,666.67 \$ 11,666.67**

Other Funds: \$ 0.00

Total: \$ 11,666.67

Benefit Report Type:

Direct (Households)

Ancillary Activities

Projected Beneficiaries	Total	Low	Mod	Low/Mod%
# Renter Households				0.0
# Owner Households	1			0.00
# of Households	1			0.00



Projected Accomplishments Total # of Singlefamily Units 1 # of Multifamily Units # of Housing Units 1 Activity funds eligible for DREF (Ike Only) Total acquisition compensation to owners # of Parcels acquired voluntarily # of Parcels acquired by admin settlement # of Parcels acquired by condemnation # of Properties Proposed budgets for organizations carrying out Activity: **Responsible Organization Organization Type Proposed Budget** \$ 11,666.67 Victoria County Unknown **Location Description:** Activities shall take place in Victoria County. Zip Codes 77901 - 77905, 77951, 77968, 77973, 77974, 77976, 77977, 77988 and 77995. **Activity Description:** Victoria County will provide a buyout program for residential dwellings affected by Hurricane Harvey. Assistance will be provided to homeowners who are located in a floodplain or reside in a repetitive flood area and who agree to relocate to outside the floodplain or a location of reduced flood risk. These activities will meet the urgent need national objective. **Environmental Assessment: UNDERWAY**

None

None



Environmental Reviews:

Activity Supporting Documents:

Activity Attributes:

Grantee Activity Number: LBAP_HMID_UN_20-066-005-C034_Wharton

Activity Title: Buyout Program

Activity Type:

Acquisition - buyout of residential properties

Project Number:

0007

Projected Start Date:

11/22/2019

Project Draw Block by HUD:

Not Blocked

Activity Draw Block by HUD:

Not Blocked

Block Drawdown By Grantee:

Not Blocked

National Objective:

Urgent Need: A community development need having a particular urgency because existing conditions pose a serious and immediate

threat to the health and welfare of the community

Activity Status:

Under Way

Project Title:

Local Buyout/Acquisition Program

Projected End Date:

12/31/2025

Project Draw Block Date by HUD:

08/18/2026 by Steven Edwards

Activity Draw Block Date by HUD:

Total Budget:

Grant Number Total Budget Most Impacted and Distressed Budget

B-17-DM-48-0001 \$ 9,408.27 \$ 9,408.27 B-18-DP-48-0001 \$ 0.00 \$ 0.00

<u>Total:</u> **\$ 9,408.27 \$ 9,408.27**

Other Funds: \$ 0.00

Total: \$ 9,408.27

Benefit Report Type:

Direct (Households)

Ancillary Activities

None

Projected Beneficiaries
Total Low Mod Low/Mod%
#Renter Households
0.0

Owner Households 0.0

of Households 0.0

Projected Accomplishments Total



of Multifamily Units

of Housing Units

Activity funds eligible for DREF (Ike Only)

Total acquisition compensation to owners

of Parcels acquired voluntarily

of Parcels acquired by admin settlement

of Parcels acquired by condemnation

of Properties

Proposed budgets for organizations carrying out Activity:

Responsible OrganizationOrganization TypeProposed BudgetWhartonLocal Government\$ 9,408,27

Location Description:

Activities shall take place in the City of Wharton. Zip Code 77488.

Activity Description:

The City of Wharton will provide a buyout program for residential dwellings affected by Hurricane Harvey. Assistance will be provided to homeowners who are located in a floodplain or reside in a repetitive flood area and who agree to relocate to outside the floodplain or a location of reduced flood risk. These activities will meet the urgent need national objective. Unexpended funds from this activity were moved to a low/mod housing relocation assistance activity.

Activity Attributes: None



Grantee Activity Number: LBAP_HMID_UN_20-066-006-

C038 FortBendCounty

Activity Title: Buyout Program

Activity Type:

Acquisition - buyout of residential properties

Project Number:

0007

Projected Start Date:

11/06/2019

Project Draw Block by HUD:

Not Blocked

Activity Draw Block by HUD:

Not Blocked

Block Drawdown By Grantee:

Not Blocked

National Objective:

Urgent Need: A community development need having a particular urgency because existing conditions pose a serious and immediate

threat to the health and welfare of the community

Activity Status:

Under Way

Project Title:

Local Buyout/Acquisition Program

Projected End Date:

05/31/2026

Project Draw Block Date by HUD:

08/18/2026 by Steven Edwards

Activity Draw Block Date by HUD:

Total Budget:

Grant Number Total Budget Most Impacted and Distressed Budget

B-17-DM-48-0001 \$ 2,675,575.00 \$ 2,675,575.00

B-18-DP-48-0001 \$ 0.00 \$ 0.00

<u>Total:</u> **\$ 2,675,575.00 \$ 2,675,575.00**

Other Funds: \$ 0.00

Total: \$ 2,675,575.00

Benefit Report Type:

Direct (Households)

Ancillary Activities

Projected Beneficiaries	Total	Low	Mod	Low/Mod%
# Renter Households				0.0
# Owner Households	3			0.00
# of Households	3			0.00



Projected Accomplishments Total # of Singlefamily Units 3 # of Multifamily Units # of Housing Units 3 Activity funds eligible for DREF (Ike Only) Total acquisition compensation to owners # of Parcels acquired voluntarily # of Parcels acquired by admin settlement # of Parcels acquired by condemnation # of Properties Proposed budgets for organizations carrying out Activity: **Responsible Organization Organization Type Proposed Budget** Fort Bend County Local Government \$ 2,675,575.00 **Location Description:** Activities shall take place in Fort Bend County. **Activity Description:** Fort Bend County will provide a Buyout program for three(3) residential dwellings affected by Hurricane Harvey. Assistance will be provided to homeowners who are located in a flood plain or reside in a repetitive flood area and who agree to relocate to outside the flood plain or a location of reduced flood risk. These activities will meet the urgent need national objective.

Environmental Assessment: UNDERWAY

Environmental Reviews: None

Activity Attributes: None



Grantee Activity Number: LBAP_HMID_UN_20-066-006-

C038 FortBendCounty DPA

Activity Title: Buyout Program - Down-Payment Assistance

Activity Type:

Homeownership Assistance (with waiver only)

Project Number:

0007

Projected Start Date:

11/06/2019

Project Draw Block by HUD:

Not Blocked

Activity Draw Block by HUD:

Not Blocked

Block Drawdown By Grantee:

Not Blocked

National Objective:

Urgent Need: A community development need having a particular urgency because existing conditions pose a serious and immediate

threat to the health and welfare of the community

Activity Status:

Under Way

Project Title:

Local Buyout/Acquisition Program

Projected End Date:

05/31/2026

Project Draw Block Date by HUD:

08/18/2026 by Steven Edwards

Activity Draw Block Date by HUD:

Total Budget:

Grant Number Total Budget Most Impacted and Distressed Budget

B-17-DM-48-0001 \$ 200,000.00 \$ 200,000.00

B-18-DP-48-0001 \$ 0.00 \$ 0.00

<u>Total:</u> **\$200,000.00 \$200,000.00**

Other Funds: \$ 0.00

Total: \$ 200,000.00

Benefit Report Type:

Direct (Households)

Ancillary Activities

None

Projected BeneficiariesTotalLowModLow/Mod%# Owner Households30.00# of Households30.00

Projected Accomplishments Total



# of Singlefamily Units	3
# of Multifamily Units	

of Housing Units 3

Proposed budgets for organizations carrying out Activity:

Fort Bend County Local Government \$ 200,000.00

Location Description:

Responsible Organization

Activities shall take place in Fort Bend County.

Activity Description:

Fort Bend County will provide a Buyout program for three(3) residential dwellings affected by Hurricane Harvey. Assistance will be provided to homeowners who are located in a flood plain or reside in a repetitive flood area and who agree to relocate to outside the flood plain or a location of reduced flood risk. These activities will meet the urgent need national objective.

Environmental Assessment: EXEMPT

Environmental Reviews: None

Activity Attributes: None

Activity Supporting Documents: None



Proposed Budget

Organization Type

Grantee Activity Number: LBAP_HMID_UN_20-066-006-

C038 FortBendCounty HI

Activity Title: Buyout Program - Housing Incentives

Activity Type:

Housing incentives to encourage resettlement

Project Number:

0007

Projected Start Date:

11/06/2019

Project Draw Block by HUD:

Not Blocked

Activity Draw Block by HUD:

Not Blocked

Block Drawdown By Grantee:

Not Blocked

National Objective:

Urgent Need: A community development need having a particular urgency because existing conditions pose a serious and immediate

threat to the health and welfare of the community

Activity Status:

Under Way

Project Title:

Local Buyout/Acquisition Program

Projected End Date:

05/31/2026

Project Draw Block Date by HUD:

08/18/2026 by Steven Edwards

Activity Draw Block Date by HUD:

Total Budget:

Grant Number Total Budget Most Impacted and Distressed Budget

B-17-DM-48-0001 \$ 140,000.00 \$ 140,000.00

B-18-DP-48-0001 \$ 0.00 \$ 0.00

<u>Total:</u> **\$ 140,000.00 \$ 140,000.00**

Other Funds: \$ 0.00

Total: \$ 140,000.00

Benefit Report Type:

Direct (Households)

Ancillary Activities

Projected Beneficiaries	Total	Low	Mod	Low/Mod%
# Renter Households				0.0
# Owner Households	3			0.00
# of Households	3			0.00



Projected Accomplishments

of Singlefamily Units

of Multifamily Units

of Housing Units

3

None

Proposed budgets for organizations carrying out Activity:

Responsible OrganizationOrganization TypeProposed BudgetFort Bend CountyLocal Government\$ 140,000.00

Location Description:

Activities shall take place in Fort Bend County.

Activity Description:

Environmental Reviews:

Fort Bend County will provide a Buyout program for three(3) residential dwellings affected by Hurricane Harvey. Assistance will be provided to homeowners who are located in a flood plain or reside in a repetitive flood area and who agree to relocate to outside the flood plain or a location of reduced flood risk. These activities will meet the urgent need national objective.

Environmental Assessment: EXEMPT

Activity Attributes: None



Grantee Activity Number: LBAP_HMID_UN_20-066-006-

C038_FortBendCounty_RA

Activity Title: Buyout Program - Relocation Assistance

Activity Type:

Relocation payments and assistance

Project Number:

0007

Projected Start Date:

11/06/2019

Project Draw Block by HUD:

Not Blocked

Activity Draw Block by HUD:

Not Blocked

Block Drawdown By Grantee:

Not Blocked

National Objective:

Urgent Need: A community development need having a particular urgency because existing conditions pose a serious and immediate

threat to the health and welfare of the community

Activity Status:

Under Way

Project Title:

Local Buyout/Acquisition Program

Projected End Date:

05/31/2026

Project Draw Block Date by HUD:

08/18/2026 by Steven Edwards

Activity Draw Block Date by HUD:

Total Budget:

Grant Number Total Budget Most Impacted and Distressed Budget

B-17-DM-48-0001 \$ 140,000.00 \$ 140,000.00

B-18-DP-48-0001 \$ 0.00 \$ 0.00

<u>Total:</u> **\$ 140,000.00 \$ 140,000.00**

Other Funds: \$ 0.00

Total: \$ 140,000.00

Benefit Report Type:

Direct (Households)

Ancillary Activities

Projected Beneficiaries	Total	Low	Mod	Low/Mod%
# Renter Households				0.0
# Owner Households	3			0.00
# of Households	3			0.00



Proposed budgets for organizations carrying out Activity:

Responsible OrganizationOrganization TypeProposed BudgetFort Bend CountyLocal Government\$ 140,000.00

Location Description:

Activities shall take place in Fort Bend County.

Activity Description:

Fort Bend County will provide a Buyout program for three(3) residential dwellings affected by Hurricane Harvey. Assistance will be provided to homeowners who are located in a flood plain or reside in a repetitive flood area and who agree to relocate to outside the flood plain or a location of reduced flood risk. These activities will meet the urgent need national objective.

Environmental Assessment: EXEMPT

Environmental Reviews: None

Activity Attributes: None



Grantee Activity Number: LBAP_HMID_UN_20-066-007-C041_Victoria

Activity Title: Buyout Program

Activity Type:

Acquisition - buyout of residential properties

Project Number:

0007

Projected Start Date:

11/08/2019

Project Draw Block by HUD:

Not Blocked

Activity Draw Block by HUD:

Not Blocked

Block Drawdown By Grantee:

Not Blocked

National Objective:

Urgent Need: A community development need having a particular urgency because existing conditions pose a serious and immediate

threat to the health and welfare of the community

Activity Status:

Under Way

Project Title:

Local Buyout/Acquisition Program

Projected End Date:

06/30/2026

Project Draw Block Date by HUD:

08/18/2026 by Steven Edwards

Activity Draw Block Date by HUD:

Total Budget:

Grant Number Total Budget Most Impacted and Distressed Budget

B-17-DM-48-0001 \$ 552,572.23 \$ 552,572.23

B-18-DP-48-0001 \$ 0.00 \$ 0.00

<u>Total:</u> **\$ 552,572.23 \$ 552,572.23**

Other Funds: \$ 0.00

Total: \$ 552,572.23

Benefit Report Type:

Direct (Households)

Ancillary Activities

None

Projected Beneficiaries	Total	Low	Mod	Low/Mod%
# Renter Households				0.0
# Owner Households	3			0.00
# of Households	3			0.00

Projected Accomplishments Total



# of Singlefamily Units	3
-------------------------	---

of Multifamily Units

of Housing Units 3

Activity funds eligible for DREF (Ike Only)

Total acquisition compensation to owners

of Parcels acquired voluntarily

of Parcels acquired by admin settlement

of Parcels acquired by condemnation

of Properties

Proposed budgets for organizations carrying out Activity:

Responsible OrganizationOrganization TypeProposed BudgetVictoria, City of (INC)Local Government\$ 552,572.23

Location Description:

Activities shall take place in the City of Victoria. Zip Codes 77901 - 77905.

Activity Description:

The City of Victoria will provide a buyout program for residential dwellings affected by Hurricane Harvey. Assistance will be provided to homeowners who are located in a floodplain or reside in a repetitive flood area and who agree to relocate to outside the floodplain or a location of reduced flood risk. These activities will meet the urgent need national objective.

Environmental	Assessment:	COMPLETED
----------------------	-------------	-----------

Environmental Reviews: None

Activity Attributes: None



Grantee Activity Number: LBAP_HMID_UN_20-066-007-C041_Victoria_RA

Activity Title: Relocation Assistance

Activity Type:

Relocation payments and assistance

Project Number:

0007

Projected Start Date:

11/08/2019

Project Draw Block by HUD:

Not Blocked

Activity Draw Block by HUD:

Not Blocked

Block Drawdown By Grantee:

Not Blocked

National Objective:

Urgent Need: A community development need having a particular urgency because existing conditions pose a serious and immediate

threat to the health and welfare of the community

Activity Status:

Under Way

Project Title:

Local Buyout/Acquisition Program

Projected End Date:

06/30/2026

Project Draw Block Date by HUD:

08/18/2026 by Steven Edwards

Activity Draw Block Date by HUD:

Total Budget:

Grant Number Total Budget Most Impacted and Distressed Budget

B-17-DM-48-0001 \$ 10,003.67 \$ 10,003.67

B-18-DP-48-0001 \$ 0.00 \$ 0.00

Total: \$ 10,003.67 \$ 10,003.67

Other Funds: \$ 0.00

Total: \$ 10,003.67

Benefit Report Type:

Direct (Households)

Ancillary Activities

Projected Beneficiaries	Total	Low	Mod	Low/Mod%
# Renter Households				0.0
# Owner Households	2			0.00
# of Households	2			0.00



Proposed budgets for organizations carrying out Activity:

Responsible Organization

Organization Type

Proposed Budget

Victoria, City of (INC)

Local Government

\$ 10,003.67

Location Description:

Activities shall take place in the City of Victoria. Zip Codes 77901 - 77905.

Activity Description:

The City of Victoria will provide a buyout program for residential dwellings affected by Hurricane Harvey. Assistance will be provided to homeowners who are located in a floodplain or reside in a repetitive flood area and who agree to relocate to outside the floodplain or a location of reduced flood risk. These activities will meet the urgent need national objective.

Environmental Assessment: COMPLETED

Environmental Reviews: None

Activity Attributes: None



Grantee Activity Number: LBAP_HMID_UN_20-066-008-C043_TexasCity

Activity Title: Buyout Program

Activity Type:

Acquisition - buyout of residential properties

Project Number:

0007

Projected Start Date:

11/13/2019

Project Draw Block by HUD:

Not Blocked

Activity Draw Block by HUD:

Not Blocked

Block Drawdown By Grantee:

Not Blocked

National Objective:

Urgent Need: A community development need having a particular urgency because existing conditions pose a serious and immediate

threat to the health and welfare of the community

Activity Status:

Under Way

Project Title:

Local Buyout/Acquisition Program

Projected End Date:

10/31/2024

Project Draw Block Date by HUD:

08/18/2026 by Steven Edwards

Activity Draw Block Date by HUD:

Total Budget:

Grant Number Total Budget Most Impacted and Distressed Budget

B-17-DM-48-0001 \$ 19,168.43 \$ 19,168.43 B-18-DP-48-0001 \$ 0.00 \$ 0.00

<u>Total:</u> **\$ 19,168.43 \$ 19,168.43**

Other Funds: \$ 0.00

Total: \$ 19,168.43

Benefit Report Type:

Direct (Households)

Ancillary Activities

None

Projected Beneficiaries	Total	Low	Mod	Low/Mod%
# Renter Households				0.0
# Owner Households	2			0.00
# of Households	2			0.00

Projected Accomplishments Total



# of Singlefamily Units	2
-------------------------	---

of Multifamily Units

of Housing Units 2

Activity funds eligible for DREF (Ike Only)

Total acquisition compensation to owners

of Parcels acquired voluntarily

of Parcels acquired by admin settlement

of Parcels acquired by condemnation

of Properties

Proposed budgets for organizations carrying out Activity:

Responsible OrganizationOrganization TypeProposed BudgetTexas CityUnknown\$ 19,168.43

Location Description:

Activities shall take place in the City of Texas City. Zip Codes 77539,77568,77590 - 77592 and 77951.

Activity Description:

The City of Texas City will provide a buyout program for residential dwellings affected by Hurricane Harvey. Assistance will be provided to homeowners who are located in a floodplain or reside in a repetitive flood area and who agree to relocate to outside the floodplain or a location of reduced flood risk. These activities will meet the urgent need national objective.

Environmental	Assessment:	UNDERWAY
	MODE CONTINUES	

Environmental Reviews: None

Activity Attributes: None



Grantee Activity Number: LBAP HMID UN 20-066-008-

C043 TexasCity RA

Activity Title: Relocation Assistance

Activity Type:

Relocation payments and assistance

Project Number:

0007

Projected Start Date:

11/13/2019

Project Draw Block by HUD:

Not Blocked

Activity Draw Block by HUD:

Not Blocked

Block Drawdown By Grantee:

Not Blocked

National Objective:

Urgent Need: A community development need having a particular urgency because existing conditions pose a serious and immediate

threat to the health and welfare of the community

Activity Status:

Under Way

Project Title:

Local Buyout/Acquisition Program

Projected End Date:

10/31/2024

Project Draw Block Date by HUD:

08/18/2026 by Steven Edwards

Activity Draw Block Date by HUD:

Total E	Budget:
---------	---------

Grant Number	Total Budget	Most Impacted and Distressed Budget
B-17-DM-48-0001	\$ 3.73	\$ 3.73
B-18-DP-48-0001	\$ 0.00	\$ 0.00
<u>Total:</u>	<u>\$ 3.73</u>	<u>\$ 3.73</u>
Other Funds:	\$ 0.00	
Total:	\$ 3.73	

Benefit Report Type:

Direct (Households)

Ancillary Activities

Projected Beneficiaries	Total	Low	Mod	Low/Mod%
# Renter Households				0.0
# Owner Households	1			0.00
# of Households	1			0.00



Proposed budgets for organizations carrying out Activity:

Responsible OrganizationOrganization TypeProposed BudgetTexas CityUnknown\$ 3.73

Location Description:

Activities shall take place in the City of Texas City. Zip Codes 77539,77568,77590 - 77592 and 77951.

Activity Description:

The City of Texas City will provide a buyout program for residential dwellings affected by Hurricane Harvey. Assistance will be provided to homeowners who are located in a floodplain or reside in a repetitive flood area and who agree to relocate to outside the floodplain or a location of reduced flood risk. These activities will meet the urgent need national objective.

Activity Supporting Documents:	1	None	
Activity Attributes:	one		
Environmental Reviews:	None		
Environmental Assessment:	EXEMPT		



Grantee Activity Number: LBAP_HMID_UN_20-066-009-

C052 WhartonCounty

Activity Title: Buyout Program

Activity Type:

Acquisition - buyout of residential properties

Project Number:

0007

Projected Start Date:

11/14/2019

Project Draw Block by HUD:

Not Blocked

Activity Draw Block by HUD:

Not Blocked

Block Drawdown By Grantee:

Not Blocked

National Objective:

Urgent Need: A community development need having a particular urgency because existing conditions pose a serious and immediate

threat to the health and welfare of the community

Activity Status:

Under Way

Project Title:

Local Buyout/Acquisition Program

Projected End Date:

10/31/2025

Project Draw Block Date by HUD:

08/18/2026 by Steven Edwards

Activity Draw Block Date by HUD:

Total Budget:

Grant Number Total Budget Most Impacted and Distressed Budget

B-17-DM-48-0001 \$ 673,297.35 \$ 673,297.35

B-18-DP-48-0001 \$ 0.00 \$ 0.00

<u>Total:</u> **\$ 673,297.35 \$ 673,297.35**

Other Funds: \$ 0.00

Total: \$ 673,297.35

Benefit Report Type:

Direct (Households)

Ancillary Activities

Projected Beneficiaries	Total	Low	Mod	Low/Mod%
# Renter Households				0.0
# Owner Households	3			0.00
# of Households	3			0.00



Projected Accomplishments

of Singlefamily Units

of Multifamily Units

of Housing Units

Activity funds eligible for DREF (Ike Only)

Total acquisition compensation to owners

of Parcels acquired voluntarily

Proposed budgets for organizations carrying out Activity:

Responsible OrganizationOrganization TypeProposed BudgetWharton, County ofLocal Government\$ 673,297.35

Location Description:

of Properties

of Parcels acquired by admin settlement # of Parcels acquired by condemnation

Activities shall take place in Wharton County. Zip Codes 77420, 77432, 77435, 77436, 77437, 77443, 77448, 77453, 77454, 77455, 77467 and 77488.

Activity Description:

Activity Attributes:

Wharton County will provide a buyout program for residential dwellings affected by Hurricane Harvey. Assistance will be provided to homeowners who are located in a floodplain or reside in a repetitive flood area and who agree to relocate to outside the floodplain or a location of reduced flood risk. These activities will meet the urgent need national objective.

Environmental Assessment: UNDERWAY

Environmental Reviews: None

Activity Supporting Documents: None



Grantee Activity Number: LBAP_HMID_UN_20-066-010-

C063 FayetteCounty

Activity Title: Buyout Program

Activity Type:

Acquisition - buyout of residential properties

Project Number:

0007

Projected Start Date:

11/22/2019

Project Draw Block by HUD:

Not Blocked

Activity Draw Block by HUD:

Not Blocked

Block Drawdown By Grantee:

Not Blocked

National Objective:

Urgent Need: A community development need having a particular urgency because existing conditions pose a serious and immediate

threat to the health and welfare of the community

Activity Status:

Under Way

Project Title:

Local Buyout/Acquisition Program

Projected End Date:

06/30/2025

Project Draw Block Date by HUD:

08/18/2026 by Steven Edwards

Activity Draw Block Date by HUD:

Total Budget:

Grant Number Total Budget Most Impacted and Distressed Budget

B-17-DM-48-0001 \$ 1,809,240.68 \$ 1,809,240.68

B-18-DP-48-0001 \$ 0.00 \$ 0.00

<u>Total:</u> **\$ 1,809,240.68 \$ 1,809,240.68**

Other Funds: \$ 0.00

Total: \$ 1,809,240.68

Benefit Report Type:

Direct (Households)

Ancillary Activities

Projected Beneficiaries	Total	Low	Mod	Low/Mod%
# Renter Households				0.0
# Owner Households	11			0.00
# of Households	11			0.00



Projected Accomplishments

of Singlefamily Units

of Multifamily Units

of Housing Units

Activity funds eligible for DREF (Ike Only)

Total acquisition compensation to owners

of Parcels acquired by admin settlement
of Parcels acquired by condemnation

of Parcels acquired voluntarily

of Properties

Proposed budgets for organizations carrying out Activity:

Responsible OrganizationOrganization TypeProposed BudgetFayette, County ofLocal Government\$ 1,809,240.68

Location Description:

Activities shall take place in Fayette County. Zip Codes 78932, 78938, 78940, 78941, 78945, 78946, 78949, 78952, 78954, 78956, 78960, 78961 and 78963.

Activity Description:

Fayette County will provide a buyout program for residential dwellings affected by Hurricane Harvey. Assistance will be provided to homeowners who are located in a floodplain or reside in a repetitive flood area and who agree to relocate to outside the floodplain or a location of reduced flood risk. These activities will meet the urgent need national objective.

Environmental Assessment: UNDERWAY

Environmental Reviews: None

Activity Attributes: None



Grantee Activity Number: LBAP_HMID_UN_20-066-010-

C063_FayetteCounty_RA

Activity Title: Buyout Program - Relocation Assistance

Activity Type:

Relocation payments and assistance

Project Number:

0007

Projected Start Date:

11/21/2019

Project Draw Block by HUD:

Not Blocked

Activity Draw Block by HUD:

Not Blocked

Block Drawdown By Grantee:

Not Blocked

National Objective:

Urgent Need: A community development need having a particular urgency because existing conditions pose a serious and immediate

threat to the health and welfare of the community

Activity Status:

Under Way

Project Title:

Local Buyout/Acquisition Program

Projected End Date:

06/30/2025

Project Draw Block Date by HUD:

08/18/2026 by Steven Edwards

Activity Draw Block Date by HUD:

Total Budget:

Total:

Grant Number Total Budget Most Impacted and Distressed Budget

\$ 25,006.79

B-17-DM-48-0001 \$ 25,006.79 \$ 25,006.79

\$ 25,006.79

B-18-DP-48-0001 \$ 0.00 \$ 0.00

Other Funds: \$ 0.00

Total: \$ 25,006.79

Benefit Report Type:

Direct (Households)

Ancillary Activities

Projected Beneficiaries	Total	Low	Mod	Low/Mod%
# Renter Households				0.0
# Owner Households	11			0.00
# of Households	11			0.00



Proposed budgets for organizations carrying out Activity:

Responsible Organization

Organization Type

Proposed Budget

Fayette, County of

Local Government

\$ 25,006.79

Location Description:

Activities shall take place in Fayette County. Zip Codes 78932, 78938, 78940, 78941, 78945, 78946, 78949, 78952, 78954, 78956, 78960, 78961 and 78963.

Activity Description:

Fayette County will provide a buyout program for residential dwellings affected by Hurricane Harvey. Assistance will be provided to homeowners who are located in a floodplain or reside in a repetitive flood area and who agree to relocate to outside the floodplain or a location of reduced flood risk. These activities will meet the urgent need national objective.

Environmental Assessment: EXEMPT

Environmental Reviews: None

Activity Attributes: None



Grantee Activity Number: LBAP_HMID_UN_20-066-013-

C095 LibertyCounty

Activity Title: Buyout Program

Activity Type:

Acquisition - buyout of residential properties

Project Number:

0007

Projected Start Date:

11/14/2019

Project Draw Block by HUD:

Not Blocked

Activity Draw Block by HUD:

Not Blocked

Block Drawdown By Grantee:

Not Blocked

National Objective:

Urgent Need: A community development need having a particular urgency because existing conditions pose a serious and immediate

threat to the health and welfare of the community

Activity Status:

Under Way

Project Title:

Local Buyout/Acquisition Program

Projected End Date:

04/30/2026

Project Draw Block Date by HUD:

08/18/2026 by Steven Edwards

Activity Draw Block Date by HUD:

Total Budget:

Grant Number Total Budget Most Impacted and Distressed Budget

B-17-DM-48-0001 \$ 1,855,699.34 \$ 1,855,699.34

B-18-DP-48-0001 \$ 0.00 \$ 0.00

Total: \$ 1,855,699.34 \$ 1,855,699.34

Other Funds: \$ 0.00

Total: \$ 1,855,699.34

Benefit Report Type:

Direct (Households)

Ancillary Activities

Projected Beneficiaries	Total	Low	Mod	Low/Mod%
# Renter Households				0.0
# Owner Households	17			0.00
# of Households	17			0.00



Projected Accomplishments

of Singlefamily Units

of Multifamily Units

of Housing Units

Activity funds eligible for DREF (Ike Only)

Total acquisition compensation to owners

of Parcels acquired voluntarily

of Parcels acquired by admin settlement

of Parcels acquired by condemnation

of Properties

Proposed budgets for organizations carrying out Activity:

Responsible Organization

Organization T

Responsible OrganizationOrganization TypeProposed BudgetLiberty CountyLocal Government\$ 1,855,699.34

Location Description:

Activities shall take place in Liberty County. Zip Codes 77327, 77328, 77336, 77357, 77368, 77369, 77372, 77533, 77535, 77538, 77561, 77564, 77575 and 77582.

Activity Description:

Liberty County will provide a buyout program for residential dwellings affected by Hurricane Harvey. Assistance will be provided to homeowners who are located in a floodplain or reside in a repetitive flood area and who agree to relocate to outside the floodplain or a location of reduced flood risk. These activities will meet the urgent need national objective.

Environmental Assessment: UNDERWAY

Environmental Reviews: None

Activity Attributes: None

Activity Supporting Documents: None



Grantee Activity Number: LBAP_HMID_UN_20-066-013-

C095 LibertyCounty RA

Activity Title: Buyout Program - Relocation Assistance

Activity Type:

Relocation payments and assistance

Project Number:

0007

Projected Start Date:

11/13/2019

Project Draw Block by HUD:

Not Blocked

Activity Draw Block by HUD:

Not Blocked

Block Drawdown By Grantee:

Not Blocked

National Objective:

Urgent Need: A community development need having a particular urgency because existing conditions pose a serious and immediate

threat to the health and welfare of the community

Activity Status:

Under Way

Project Title:

Local Buyout/Acquisition Program

Projected End Date:

04/30/2026

Project Draw Block Date by HUD:

08/18/2026 by Steven Edwards

Activity Draw Block Date by HUD:

Total Budget:

Grant Number Total Budget Most Impacted and Distressed Budget

B-17-DM-48-0001 \$ 40,005.31 \$ 40,005.31

B-18-DP-48-0001 \$ 0.00 \$ 0.00

<u>Total:</u> **\$40,005.31 \$40,005.31**

Other Funds: \$ 0.00

Total: \$ 40,005.31

Benefit Report Type:

Direct (Households)

Ancillary Activities

Projected Beneficiaries	Total	Low	Mod	Low/Mod%
# Renter Households				0.0
# Owner Households	10			0.00
# of Households	10			0.00



Proposed budgets for organizations carrying out Activity:

Responsible Organization

Organization Type

Proposed Budget

Liberty County

Local Government

\$ 40,005.31

Location Description:

Activities shall take place in Liberty County. Zip Codes 77327, 77328, 77336, 77357, 77368, 77369, 77372, 77533, 77535, 77538, 77561, 77564, 77575 and 77582.

Activity Description:

Liberty County will provide a buyout program for residential dwellings affected by Hurricane Harvey. Assistance will be provided to homeowners who are located in a floodplain or reside in a repetitive flood area and who agree to relocate to outside the floodplain or a location of reduced flood risk. These activities will meet the urgent need national objective.

Environmental Assessment	: EXEMPT		
Environmental Reviews:	None		
Activity Attributes:	None		
Activity Supporting Documents:		None	



Grantee Activity Number: LBAP_HMID_UN_20-066-015-

C108 NewtonCounty

Activity Title: Buyout Program

Activity Type:

Acquisition - buyout of residential properties

Project Number:

0007

Projected Start Date:

12/06/2019

Project Draw Block by HUD:

Not Blocked

Activity Draw Block by HUD:

Not Blocked

Block Drawdown By Grantee:

Not Blocked

National Objective:

Urgent Need: A community development need having a particular urgency because existing conditions pose a serious and immediate

threat to the health and welfare of the community

Activity Status:

Under Way

Project Title:

Local Buyout/Acquisition Program

Projected End Date:

03/31/2026

Project Draw Block Date by HUD:

08/18/2026 by Steven Edwards

Activity Draw Block Date by HUD:

Total Budget:

Grant Number Total Budget Most Impacted and Distressed Budget

B-17-DM-48-0001 \$ 3,017,625.03 \$ 3,017,625.03

B-18-DP-48-0001 \$ 0.00 \$ 0.00

<u>Total:</u> **\$ 3,017,625.03 \$ 3,017,625.03**

Other Funds: \$ 0.00

Total: \$ 3,017,625.03

Benefit Report Type:

Direct (Households)

Ancillary Activities

Projected Beneficiaries	Total	Low	Mod	Low/Mod%
# Renter Households				0.0
# Owner Households	9			0.00
# of Households	9			0.00



Projected Accomplishments

of Singlefamily Units

of Multifamily Units

of Housing Units

Activity funds eligible for DREF (Ike Only)

Total acquisition compensation to owners

of Parcels acquired voluntarily

of Parcels acquired by admin settlement

of Parcels acquired by condemnation

Proposed budgets for organizations carrying out Activity:

Responsible OrganizationOrganization TypeProposed BudgetNewton CountyLocal Government\$ 3,017,625.03

Location Description:

of Properties

Activities shall take place in Newton County. Zip Codes 75928, 75932, 75933, 75951, 75966, 75977, 77612, 77614, 77626 and 77632.

Activity Description:

Activity Attributes:

Newton County will provide a buyout program for residential dwellings affected by Hurricane Harvey. Assistance will be provided to homeowners who are located in a floodplain or reside in a repetitive flood area and who agree to relocate to outside the floodplain or a location of reduced flood risk. These activities will meet the urgent need national objective.

Environmental Assessment: UNDERWAY

Environmental Reviews: None

None



Grantee Activity Number: LBAP_HMID_UN_20-066-015-

C108 NewtonCounty DPA

Activity Title: Buyout Program - Down-Payment Assistance

Activity Type:

Homeownership Assistance (with waiver only)

Project Number:

0007

Projected Start Date:

12/06/2019

Project Draw Block by HUD:

Not Blocked

Activity Draw Block by HUD:

Not Blocked

Block Drawdown By Grantee:

Not Blocked

National Objective:

Urgent Need: A community development need having a particular urgency because existing conditions pose a serious and immediate

threat to the health and welfare of the community

Activity Status:

Under Way

Project Title:

Local Buyout/Acquisition Program

Projected End Date:

03/31/2026

Project Draw Block Date by HUD:

08/18/2026 by Steven Edwards

Activity Draw Block Date by HUD:

Total Budget:

Grant Number Total Budget Most Impacted and Distressed Budget

B-17-DM-48-0001 \$ 225,000.00 \$ 225,000.00

B-18-DP-48-0001 \$ 0.00 \$ 0.00

<u>Total:</u> **\$ 225,000.00 \$ 225,000.00**

Other Funds: \$ 0.00

Total: \$ 225,000.00

Benefit Report Type:

Direct (Households)

Ancillary Activities

None

of Households

Projected BeneficiariesTotalLowModLow/Mod%# Owner Households90.00

9

Projected Accomplishments Total



0.00

# of Singlefamily Units	9
# of Multifamily Units	
# of Housing Units	9

Proposed budgets for organizations carrying out Activity:

Organization Type Proposed Budget Newton County Local Government \$ 225,000.00

Location Description:

Responsible Organization

Activities shall take place in Newton County. Zip Codes 75928, 75932, 75933, 75951, 75966, 75977, 77612, 77614, 77626 and 77632.

Activity Description:

Newton County will provide a buyout program for residential dwellings affected by Hurricane Harvey. Assistance will be provided to homeowners who are located in a floodplain or reside in a repetitive flood area and who agree to relocate to outside the floodplain or a location of reduced flood risk. These activities will meet the urgent need national objective.

Environmental Assessment:	EXEMPT		
Environmental Reviews:	None		
Activity Attributes:	None		
Activity Supporting Documents:		None	



Grantee Activity Number: LBAP_HMID_UN_20-066-015-

C108 NewtonCounty RA

Activity Title: Buyout Program - Relocation Assistance

Activity Type:

Relocation payments and assistance

Project Number:

0007

Projected Start Date:

12/06/2019

Project Draw Block by HUD:

Not Blocked

Activity Draw Block by HUD:

Not Blocked

Block Drawdown By Grantee:

Not Blocked

National Objective:

Urgent Need: A community development need having a particular urgency because existing conditions pose a serious and immediate

threat to the health and welfare of the community

Activity Status:

Under Way

Project Title:

Local Buyout/Acquisition Program

Projected End Date:

03/31/2026

Project Draw Block Date by HUD:

08/18/2026 by Steven Edwards

Activity Draw Block Date by HUD:

Total Budget:

Grant Number Total Budget Most Impacted and Distressed Budget

B-17-DM-48-0001 \$ 270,000.00 \$ 270,000.00

B-18-DP-48-0001 \$ 0.00 \$ 0.00

<u>Total:</u> **\$ 270,000.00 \$ 270,000.00**

Other Funds: \$ 0.00

Total: \$ 270,000.00

Benefit Report Type:

Direct (Households)

Ancillary Activities

Projected Beneficiaries	Total	Low	Mod	Low/Mod%
# Renter Households				0.0
# Owner Households	9			0.00
# of Households	9			0.00



Proposed budgets for organizations carrying out Activity:

Responsible Organization Organization Type Proposed Budget

Newton County Local Government \$ 270,000.00

Location Description:

Activities shall take place in Newton County. Zip Codes 75928, 75932, 75933, 75951, 75966, 75977, 77612, 77614, 77626 and 77632.

Activity Description:

Newton County will provide a buyout program for residential dwellings affected by Hurricane Harvey. Assistance will be provided to homeowners who are located in a floodplain or reside in a repetitive flood area and who agree to relocate to outside the floodplain or a location of reduced flood risk. These activities will meet the urgent need national objective.

Environmental Assessment:	EXEMPT
Environmental Reviews:	None
Activity Attributes:	None



Grantee Activity Number: LBAP_HMID_UN_20-066-017-

C123_CorpusChristi

Activity Title: Pending Cancellation

Activity Type:

Acquisition - buyout of residential properties

Project Number:

0007

Projected Start Date:

01/10/2020

Project Draw Block by HUD:

Not Blocked

Activity Draw Block by HUD:

Not Blocked

Block Drawdown By Grantee:

Not Blocked

National Objective:

Urgent Need: A community development need having a particular urgency because existing conditions pose a serious and immediate threat to the health and welfare of the community

Activity Status:

Under Way

Project Title:

Local Buyout/Acquisition Program

Projected End Date:

08/31/2025

Project Draw Block Date by HUD:

08/18/2026 by Steven Edwards

Activity Draw Block Date by HUD:

Total Budget:

Grant Number Total Budget Most Impacted and Distressed Budget

B-17-DM-48-0001 \$ 6,353.68 \$ 6,353.68 B-18-DP-48-0001 \$ 0.00 \$ 0.00

<u>Total:</u> <u>\$ 6,353.68</u> <u>\$ 6,353.68</u>

Other Funds: \$ 0.00

Total: \$ 6,353.68

Benefit Report Type:

Direct (Households)

Ancillary Activities

Projected Beneficiaries	Total	Low	Mod	Low/Mod%
# Renter Households				0.0
# Owner Households	3			0.00
# of Households	3			0.00



Projected Accomplishments

of Singlefamily Units

of Multifamily Units

of Housing Units

3

Activity funds eligible for DREF (Ike Only)

Total acquisition compensation to owners

of Parcels acquired voluntarily

of Parcels acquired by admin settlement

of Parcels acquired by condemnation

of Properties

Proposed budgets for organizations carrying out Activity:

Responsible OrganizationOrganization TypeProposed BudgetCorpus Christi, City OfLocal Government\$ 6,353.68

Location Description:

Activities shall take place in the City of Corpus Christi. Zip Codes 78401 - 78419 and 78471 - 78477.

Activity Description:

The City of Corpus Christi will provide a buyout program for residential dwellings affected by Hurricane Harvey. Assistance will be provided to homeowners who are located in a floodplain or reside in a repetitive flood area and who agree to relocate to outside the floodplain or a location of reduced flood risk. These activities will meet the urgent need national objective.

Environmental Assessment: UNDERWAY

Environmental Reviews: None

Activity Attributes: None



Grantee Activity Number: LBAP_HMID_UN_20-066-018-C125_PolkCounty

Activity Title: Buyout Program

Activity Type:

Acquisition - buyout of residential properties

Project Number:

0007

Projected Start Date:

12/17/2019

Project Draw Block by HUD:

Not Blocked

Activity Draw Block by HUD:

Not Blocked

Block Drawdown By Grantee:

Not Blocked

National Objective:

Urgent Need: A community development need having a particular urgency because existing conditions pose a serious and immediate

threat to the health and welfare of the community

Activity Status:

Under Way

Project Title:

Local Buyout/Acquisition Program

Projected End Date:

03/31/2026

Project Draw Block Date by HUD:

08/18/2026 by Steven Edwards

Activity Draw Block Date by HUD:

Total Budget:

Grant Number Total Budget Most Impacted and Distressed Budget

B-17-DM-48-0001 \$ 390,753.50 \$ 390,753.50

B-18-DP-48-0001 \$ 0.00 \$ 0.00

<u>Total:</u> \$ 390,753.50 \$ 390,753.50

Other Funds: \$ 0.00

Total: \$ 390,753.50

Benefit Report Type:

Direct (Households)

Ancillary Activities

None

Projected Beneficiaries	Total	Low	Mod	Low/Mod%
# Renter Households				0.0
# Owner Households	4			0.00
# of Households	4			0.00

Projected Accomplishments Total



# of Singlefamily Units	1
-------------------------	---

of Multifamily Units

of Housing Units

Activity funds eligible for DREF (Ike Only)

Total acquisition compensation to owners

of Parcels acquired voluntarily

of Parcels acquired by admin settlement

of Parcels acquired by condemnation

of Properties

Proposed budgets for organizations carrying out Activity:

Responsible OrganizationOrganization TypeProposed BudgetPolk CountyUnknown\$ 390,753.50

Location Description:

Activities shall take place in Polk County. Zip Codes 75934, 75939, 75960, 77326, 77332, 77335, 77350, 77351, 77360 and 77399.

Activity Description:

Polk County will provide a buyout program for residential dwellings affected by Hurricane Harvey. Assistance will be provided to homeowners who are located in a floodplain or reside in a repetitive flood area and who agree to relocate to outside the floodplain or a location of reduced flood risk. These activities will meet the urgent need national objective.

Environmental	Assessment:	UNDERWAY
----------------------	-------------	----------

Environmental Reviews: None

Activity Attributes: None



Grantee Activity Number: LBAP_HMID_UN_20-066-018-

C125_PolkCounty_RA

Activity Title: Relocation Assistance

Activity Type:

Relocation payments and assistance

Project Number:

0007

Projected Start Date:

12/16/2019

Project Draw Block by HUD:

Not Blocked

Activity Draw Block by HUD:

Not Blocked

Block Drawdown By Grantee:

Not Blocked

National Objective:

Urgent Need: A community development need having a particular urgency because existing conditions pose a serious and immediate

threat to the health and welfare of the community

Activity Status:

Under Way

Project Title:

Local Buyout/Acquisition Program

Projected End Date:

03/31/2026

Project Draw Block Date by HUD:

08/18/2026 by Steven Edwards

Activity Draw Block Date by HUD:

Total Budget:

Grant Number Total Budget Most Impacted and Distressed Budget

B-17-DM-48-0001 \$ 5,000.00 \$ 5,000.00 B-18-DP-48-0001 \$ 0.00 \$ 0.00

<u>Total:</u> \$ 5,000.00 \$ 5,000.00

Other Funds: \$ 0.00

Total: \$ 5,000.00

Benefit Report Type:

Direct (Households)

Ancillary Activities

Projected Beneficiaries	Total	Low	Mod	Low/Mod%
# Renter Households				0.0
# Owner Households	1			0.00
# of Households	1			0.00



Proposed budgets for organizations carrying out Activity:

Responsible Organization

Organization Type

Proposed Budget

Polk County

Unknown

\$ 5,000.00

Location Description:

Activities shall take place in Polk County. Zip Codes 75934, 75939, 75960, 77326, 77332, 77335, 77350, 77351, 77360 and 77399.

Activity Description:

Polk County will provide a buyout and incentives program for residential dwellings affected by Hurricane Harvey. Assistance will be provided to homeowners who are located in a floodplain or reside in a repetitive flood area and who agree to relocate to outside the floodplain or a location of reduced flood risk. These activities will meet the urgent need national objective.

Environmental	l Assessment:	EXEMPT
---------------	---------------	--------

Environmental Reviews: None

Activity Attributes: None



Grantee Activity Number: LBAP HMID UN 20-066-019-C134 Nome

Activity Title: Buyout Program

Activity Type:

Acquisition - buyout of residential properties

Project Number:

0007

Projected Start Date:

01/23/2020

Project Draw Block by HUD:

Not Blocked

Activity Draw Block by HUD:

Not Blocked

Block Drawdown By Grantee:

Not Blocked

National Objective:

Urgent Need: A community development need having a particular urgency because existing conditions pose a serious and immediate

threat to the health and welfare of the community

Activity Status:

Under Way

Project Title:

Local Buyout/Acquisition Program

Projected End Date:

02/29/2024

Project Draw Block Date by HUD:

08/18/2026 by Steven Edwards

Activity Draw Block Date by HUD:

Total Budget:

Grant Number Total Budget Most Impacted and Distressed Budget

B-17-DM-48-0001 \$ 339,188.10 \$ 339,188.10

B-18-DP-48-0001 \$ 0.00 \$ 0.00

Total: \$ 339,188.10 \$ 339,188.10

Other Funds: \$ 0.00

Total: \$ 339,188.10

Benefit Report Type:

Direct (Households)

Ancillary Activities

None

Projected Beneficiaries	Total	Low	Mod	Low/Mod%
# Renter Households				0.0
# Owner Households	5			0.00
# of Households	5			0.00

Projected Accomplishments Total



# of Singlefamily Units	5
-------------------------	---

of Multifamily Units

of Housing Units 5

Activity funds eligible for DREF (Ike Only)

Total acquisition compensation to owners

of Parcels acquired voluntarily

of Parcels acquired by admin settlement

of Parcels acquired by condemnation

of Properties

Proposed budgets for organizations carrying out Activity:

Responsible OrganizationOrganization TypeProposed BudgetNomeLocal Government\$ 339,188.10

Location Description:

Activities shall take place in the City of Nome. Zip Code 77629.

Activity Description:

The City of Nome will provide a buyout program for residential dwellings affected by Hurricane Harvey. Assistance will be provided to homeowners who are located in a floodplain or reside in a repetitive flood area and who agree to relocate to outside the floodplain or a location of reduced flood risk. These activities will meet the urgent need national objective.

Environmental	Assessment:	UNDERWAY
	MODE CONTINUES	

Environmental Reviews: None

Activity Attributes: None



Grantee Activity Number: LBAP_HMID_UN_20-066-020-

C135 SanJacintoCounty

Activity Title: Buyout Program

Activity Type:

Acquisition - buyout of residential properties

Project Number:

0007

Projected Start Date:

01/20/2020

Project Draw Block by HUD:

Not Blocked

Activity Draw Block by HUD:

Not Blocked

Block Drawdown By Grantee:

Not Blocked

National Objective:

Urgent Need: A community development need having a particular urgency because existing conditions pose a serious and immediate

threat to the health and welfare of the community

Activity Status:

Under Way

Project Title:

Local Buyout/Acquisition Program

Projected End Date:

04/30/2026

Project Draw Block Date by HUD:

08/18/2026 by Steven Edwards

Activity Draw Block Date by HUD:

Total Budget:

Grant Number Total Budget Most Impacted and Distressed Budget

B-17-DM-48-0001 \$ 3,449,663.11 \$ 3,449,663.11

B-18-DP-48-0001 \$ 0.00 \$ 0.00

<u>Total:</u> **\$ 3,449,663.11 \$ 3,449,663.11**

Other Funds: \$ 0.00

Total: \$ 3,449,663.11

Benefit Report Type:

Direct (Households)

Ancillary Activities

Projected Beneficiaries	Total	Low	Mod	Low/Mod%
# Renter Households				0.0
# Owner Households	22			0.00
# of Households	22			0.00



Projected Accomplishments

of Singlefamily Units

of Multifamily Units

of Housing Units

of Housing Units

of Parcels acquired voluntarily

of Parcels acquired by admin settlement

of Parcels acquired by condemnation

of Properties

Proposed budgets for organizations carrying out Activity:

Responsible Organization

Organization

Responsible OrganizationOrganization TypeProposed BudgetSan Jacinto CountyUnknown\$ 3,449,663.11

Location Description:

Activities shall take place in San Jacinto County. Zip Codes 77320, 77328, 77331, 77340, 77358, 77359, 77364, 77371 and 77378.

Activity Description:

Activity Attributes:

San Jacinto County will provide a buyout program for residential dwellings affected by Hurricane Harvey. Assistance will be provided to homeowners who are located in a floodplain or reside in a repetitive flood area and who agree to relocate to outside the floodplain or a location of reduced flood risk. These activities will meet the urgent need national objective.

Environmental Assessment: UNDERWAY

Environmental Reviews: None

None



Grantee Activity Number: LBAP_HMID_UN_20-066-020-

C135 SanJacintoCounty RA

Activity Title: Buyout Program - Relocation Assistance

Activity Type:

Relocation payments and assistance

Project Number:

0007

Projected Start Date:

01/19/2020

Project Draw Block by HUD:

Not Blocked

Activity Draw Block by HUD:

Not Blocked

Block Drawdown By Grantee:

Not Blocked

National Objective:

Urgent Need: A community development need having a particular urgency because existing conditions pose a serious and immediate

threat to the health and welfare of the community

Activity Status:

Under Way

Project Title:

Local Buyout/Acquisition Program

Projected End Date:

04/30/2026

Project Draw Block Date by HUD:

08/18/2026 by Steven Edwards

Activity Draw Block Date by HUD:

Total Budget:

Total:

Grant Number Total Budget Most Impacted and Distressed Budget

\$ 70,000.00

B-17-DM-48-0001 \$ 70,000.00 \$ 70,000.00

\$ 70,000.00

B-18-DP-48-0001 \$ 0.00 \$ 0.00

Other Funds: \$ 0.00

Total: \$ 70,000.00

Benefit Report Type:

Direct (Households)

Ancillary Activities

Projected Beneficiaries	Total	Low	Mod	Low/Mod%
# Renter Households				0.0
# Owner Households	22			0.00
# of Households	22			0.00



Proposed budgets for organizations carrying out Activity:

Responsible Organization Type Proposed Budget

San Jacinto County Unknown \$70,000.00

Location Description:

Activities shall take place in San Jacinto County. Zip Codes 77320, 77328, 77331, 77340, 77358, 77359, 77364, 77371 and 77378.

Activity Description:

San Jacinto County will provide a buyout program for residential dwellings affected by Hurricane Harvey. Assistance will be provided to homeowners who are located in a floodplain or reside in a repetitive flood area and who agree to relocate to outside the floodplain or a location of reduced flood risk. These activities will meet low to moderate income national objective.

Environmental Assessment	EXEMPT		
Environmental Reviews:	None		
Activity Attributes:	None		
Activity Supporting Documents:		None	



Grantee Activity Number: LBAP_HMID_UN_20-066-021-C137_SourLake

Activity Title: Buyout Program

Activity Type:

Acquisition - buyout of residential properties

Project Number:

0007

Projected Start Date:

02/05/2020

Project Draw Block by HUD:

Not Blocked

Activity Draw Block by HUD:

Not Blocked

Block Drawdown By Grantee:

Not Blocked

National Objective:

Urgent Need: A community development need having a particular urgency because existing conditions pose a serious and immediate

threat to the health and welfare of the community

Activity Status:

Completed

Project Title:

Local Buyout/Acquisition Program

Projected End Date:

02/29/2024

Project Draw Block Date by HUD:

08/18/2026 by Steven Edwards

Activity Draw Block Date by HUD:

Total Budget:

Grant Number Total Budget Most Impacted and Distressed Budget

B-17-DM-48-0001 \$ 7,676.15 \$ 7,676.15 B-18-DP-48-0001 \$ 0.00 \$ 0.00

Total: \$ 7,676.15 \$ 7,676.15

Other Funds: \$ 0.00

Total: \$ 7,676.15

Benefit Report Type:

Direct (Households)

Ancillary Activities

None

Projected Beneficiaries

Total Low Mod Low/Mod%

Owner Households

5 0.00

1160

of Households 5 0.00

Projected Accomplishments Total

of Singlefamily Units 5



of Housing Units 5

Activity funds eligible for DREF (Ike Only)

Total acquisition compensation to owners

of Parcels acquired voluntarily

of Parcels acquired by admin settlement

of Parcels acquired by condemnation

of Properties

Proposed budgets for organizations carrying out Activity:

Sour Lake Unknown \$7,676.15

Location Description:

Activities shall take place in the City of Sour Lake. Zip Code 77659.

Activity Description:

The City of Sour Lake will provide a buyout program for residential dwellings affected by Hurricane Harvey. Assistance will be provided to homeowners who are located in a floodplain or reside in a repetitive flood area and who agree to relocate to outside the floodplain or a location of reduced flood risk. These activities will meet the urgent need national objective.

Environmental Assessment: UNDERWAY

Environmental Reviews: None

Activity Attributes: None



Grantee Activity Number: LBAP_HMID_UN_20-066-023-C168_Vidor

Activity Title: Buyout Program

Activity Type:

Acquisition - buyout of residential properties

Project Number:

0007

Projected Start Date:

01/21/2020

Project Draw Block by HUD:

Not Blocked

Activity Draw Block by HUD:

Not Blocked

Block Drawdown By Grantee:

Not Blocked

National Objective:

Urgent Need: A community development need having a particular urgency because existing conditions pose a serious and immediate

threat to the health and welfare of the community

Activity Status:

Under Way

Project Title:

Local Buyout/Acquisition Program

Projected End Date:

08/31/2026

Project Draw Block Date by HUD:

08/18/2026 by Steven Edwards

Activity Draw Block Date by HUD:

Total Budget:

Grant Number Total Budget Most Impacted and Distressed Budget

B-17-DM-48-0001 \$ 424,400.00 \$ 424,400.00

B-18-DP-48-0001 \$ 0.00 \$ 0.00

<u>Total:</u> **\$ 424,400.00 \$ 424,400.00**

Other Funds: \$ 0.00

Total: \$ 424,400.00

Benefit Report Type:

Direct (Households)

Ancillary Activities

None

Projected Beneficiaries	Total	Low	Mod	Low/Mod%
# Renter Households				0.0
# Owner Households	4			0.00
# of Households	4			0.00

Projected Accomplishments Total



# of Singlefamily Units	4	
# of Multifamily Units		
# of Housing Units	4	
Activity funds eligible for DREF (Ike Only)		
Total acquisition compensation to owners		
# of Parcels acquired voluntarily		
# of Parcels acquired by admin settlement		
# of Parcels acquired by condemnation		
# of Properties		
Proposed budgets for organizations	carrying out Activity:	
Responsible Organization	Organization Type	Proposed Budget
Vidor	Unknown	\$ 424,400.00
Location Description:		
Activities shall take place in the City of Vidor. Zip Co	ode 77662.	
Activity Description:		
provided to homeowners who are located in a flood	residential dwellings affected by Hurricane Harvey. Ass plain or reside in a repetitive flood area and who agree ese activities will meet the urgent need national object	to relocate to outside
Environmental Assessment: UNDERW	VAY	
Environmental Reviews: None		
Activity Attributes: None		



Activity Supporting Documents:

Grantee Activity Number: LBAP_HMID_UN_20-066-023-C168_Vidor_DPA

Activity Title: Buyout Program - Down- Payment Assistance

Activity Type:

Homeownership Assistance (with waiver only)

Project Number:

0007

Projected Start Date:

01/21/2020

Project Draw Block by HUD:

Not Blocked

Activity Draw Block by HUD:

Not Blocked

Block Drawdown By Grantee:

Not Blocked

National Objective:

Urgent Need: A community development need having a particular urgency because existing conditions pose a serious and immediate threat to the health and welfare of the community

Activity Status:

Under Way

Project Title:

Local Buyout/Acquisition Program

Projected End Date:

08/31/2026

Project Draw Block Date by HUD:

08/18/2026 by Steven Edwards

Activity Draw Block Date by HUD:

Total Budget:

Grant Number Total Budget Most Impacted and Distressed Budget

B-17-DM-48-0001 \$ 105,000.00 \$ 105,000.00

B-18-DP-48-0001 \$ 0.00 \$ 0.00

<u>Total:</u> **\$ 105,000.00 \$ 105,000.00**

Other Funds: \$ 0.00

Total: \$ 105,000.00

Benefit Report Type:

Direct (Households)

Ancillary Activities

None

Projected BeneficiariesTotalLowModLow/Mod%# Owner Households40.00# of Households40.00

Projected Accomplishments Total

of Singlefamily Units 4



of Multifamily Units

of Housing Units 4

Proposed budgets for organizations carrying out Activity:

Vidor Unknown \$105,000.00

Location Description:

Activities shall take place in the City of Vidor. Zip Code 77662.

Activity Description:

The City of Vidor will provide a buyout program for residential dwellings affected by Hurricane Harvey. Assistance will be provided to homeowners who are located in a floodplain or reside in a repetitive flood area and who agree to relocate to outside the floodplain or a location of reduced flood risk. These activities will meet the urgent need national objective.

Environmental Assessment: EXEMPT

Environmental Reviews: None

Activity Attributes: None



Grantee Activity Number: LBAP_HMID_UN_20-066-023-C168_Vidor_HI

Activity Title: Buyout Program - Housing Incentives

Activity Type:

Housing incentives to encourage resettlement

Project Number:

0007

Projected Start Date:

01/21/2020

Project Draw Block by HUD:

Not Blocked

Activity Draw Block by HUD:

Not Blocked

Block Drawdown By Grantee:

Not Blocked

National Objective:

Urgent Need: A community development need having a particular urgency because existing conditions pose a serious and immediate

threat to the health and welfare of the community

Activity Status:

Under Way

Project Title:

Local Buyout/Acquisition Program

Projected End Date:

08/31/2026

Project Draw Block Date by HUD:

08/18/2026 by Steven Edwards

Activity Draw Block Date by HUD:

Total Budget:

Grant Number Total Budget Most Impacted and Distressed Budget

B-17-DM-48-0001 \$ 105,000.00 \$ 105,000.00

B-18-DP-48-0001 \$ 0.00 \$ 0.00

<u>Total:</u> **\$ 105,000.00 \$ 105,000.00**

Other Funds: \$ 0.00

Total: \$ 105,000.00

Benefit Report Type:

Direct (Households)

Ancillary Activities

None

Projected Beneficiaries	Total	Low	Mod	Low/Mod%
# Renter Households				0.0
# Owner Households	4			0.00
# of Households	4			0.00

Projected Accomplishments Total



# of Singlefamily Units		4	
# of Multifamily Units			
# of Housing Units		4	
Proposed budgets for orga	nizations carrying out Activity	y:	
Responsible Organization		Organization Type	Proposed Budge
Vidor		Unknown	\$ 105,000.00
Location Description:			
Activities shall take place in the City o	f Vidor. Zip Code 77662.		
Activity Description:			
provided to homeowners who are loca	t program for residential dwellings affected ated in a floodplain or reside in a repetitive flood risk. These activities will meet the u	flood area and who agree to	relocate to outside
Environmental Assessmen	t: EXEMPT		
Environmental Reviews:	None		
Activity Attributes:	None		

None

Grantee Activity Number: LBAP_HMID_UN_20-066-023-C168_Vidor_RA

Activity Title: Buyout Program - Relocation Assistance

Activity Type:

Relocation payments and assistance

Project Number:

0007

Projected Start Date:

01/21/2020

Project Draw Block by HUD:

Not Blocked

Activity Draw Block by HUD:

Not Blocked

Block Drawdown By Grantee:

Not Blocked

National Objective:

Urgent Need: A community development need having a particular urgency because existing conditions pose a serious and immediate

threat to the health and welfare of the community

Activity Status:

Under Way

Project Title:

Local Buyout/Acquisition Program

Projected End Date:

08/31/2026

Project Draw Block Date by HUD:

08/18/2026 by Steven Edwards

Activity Draw Block Date by HUD:

Total Budget:

Grant Number Total Budget Most Impacted and Distressed Budget

B-17-DM-48-0001 \$ 30,000.00 \$ 30,000.00

B-18-DP-48-0001 \$ 0.00 \$ 0.00

<u>Total:</u> \$30,000.00 \$30,000.00

Other Funds: \$ 0.00

Total: \$ 30,000.00

Benefit Report Type:

Direct (Households)

Ancillary Activities

Projected Beneficiaries	Total	Low	Mod	Low/Mod%
# Renter Households				0.0
# Owner Households	1			0.00
# of Households	1			0.00



Proposed budgets for organizations carrying out Activity:

Responsible OrganizationOrganization TypeProposed BudgetVidorUnknown\$ 30,000.00

Location Description:

Activities shall take place in the City of Vidor. Zip Code 77662.

Activity Description:

The City of Vidor will provide a buyout program for residential dwellings affected by Hurricane Harvey. Assistance will be provided to homeowners who are located in a floodplain or reside in a repetitive flood area and who agree to relocate to outside the floodplain or a location of reduced flood risk. These activities will meet the urgent need national objective.

Environmental Assessment: EXEMPT

Environmental Reviews: None

Activity Attributes: None



Grantee Activity Number: LBAP_HMID_UN_20-066-024-C178_Silsbee

Activity Title: Buyout Program

Activity Type:

Acquisition - buyout of residential properties

Project Number:

0007

Projected Start Date:

02/10/2020

Project Draw Block by HUD:

Not Blocked

Activity Draw Block by HUD:

Not Blocked

Block Drawdown By Grantee:

Not Blocked

National Objective:

Urgent Need: A community development need having a particular urgency because existing conditions pose a serious and immediate

threat to the health and welfare of the community

Activity Status:

Under Way

Project Title:

Local Buyout/Acquisition Program

Projected End Date:

12/31/2025

Project Draw Block Date by HUD:

08/18/2026 by Steven Edwards

Activity Draw Block Date by HUD:

Total Budget:

Grant Number Total Budget Most Impacted and Distressed Budget

B-17-DM-48-0001 \$ 152,100.00 \$ 152,100.00

B-18-DP-48-0001 \$ 0.00 \$ 0.00

<u>Total:</u> **\$ 152,100.00 \$ 152,100.00**

Other Funds: \$ 0.00

Total: \$ 152,100.00

Benefit Report Type:

Direct (Households)

Ancillary Activities

None

Projected Beneficiaries	Total	Low	Mod	Low/Mod%
# Renter Households				0.0
# Owner Households	2			0.00
# of Households	2			0.00

Projected Accomplishments Total



# of Singlefamily Units	2
-------------------------	---

of Multifamily Units

of Housing Units 2

Activity funds eligible for DREF (Ike Only)

Total acquisition compensation to owners

of Parcels acquired voluntarily

of Parcels acquired by admin settlement

of Parcels acquired by condemnation

of Properties

Proposed budgets for organizations carrying out Activity:

Responsible OrganizationOrganization TypeProposed BudgetSilsbeeUnknown\$ 152,100,00

Location Description:

Activities shall take place in the City of Silsbee. Zip Code 77656.

Activity Description:

The City of Silsbee will provide a Buyout program for residential dwellings affected by Hurricane Harvey. Assistance will be provided to homeowners who are located in a floodplain or reside in a repetitive flood area and who agree to relocate to outside the floodplain or a location of reduced flood risk. These activities will meet the urgent need national objective.

Environmental	Assessment:	UNDERWAY
	MODE CONTINUES	

Environmental Reviews: None

Activity Attributes: None



Grantee Activity Number: LBAP_HMID_UN_20-066-024-C178_Silsbee_HI

Activity Title: Buyout Program - Housing Incentives

Activity Type:

Housing incentives to encourage resettlement

Project Number:

0007

Projected Start Date:

02/10/2020

Project Draw Block by HUD:

Not Blocked

Activity Draw Block by HUD:

Not Blocked

Block Drawdown By Grantee:

Not Blocked

National Objective:

Urgent Need: A community development need having a particular urgency because existing conditions pose a serious and immediate

threat to the health and welfare of the community

Activity Status:

Under Way

Project Title:

Local Buyout/Acquisition Program

Projected End Date:

12/31/2025

Project Draw Block Date by HUD:

08/18/2026 by Steven Edwards

Activity Draw Block Date by HUD:

Total Budget:

Grant Number Total Budget Most Impacted and Distressed Budget

B-17-DM-48-0001 \$ 70,000.00 \$ 70,000.00

B-18-DP-48-0001 \$ 0.00 \$ 0.00

<u>Total:</u> **\$70,000.00 \$70,000.00**

Other Funds: \$ 0.00

Total: \$ 70,000.00

Benefit Report Type:

Direct (Households)

Ancillary Activities

None

Projected Beneficiaries	Total	Low	Mod	Low/Mod%
# Renter Households				0.0
# Owner Households	2			0.00
# of Households	2			0.00

Projected Accomplishments Total



# of Singlefamily Units	2
# of Multifamily Units	

Proposed budgets for organizations carrying out Activity:

Responsible Organization Organization Type Proposed Budget Silsbee Unknown \$70,000.00

2

Location Description:

of Housing Units

Activities shall take place in the City of Silsbee. Zip Code 77656.

Activity Description:

The City of Silsbee will provide a buyout program for residential dwellings affected by Hurricane Harvey. Assistance will be provided to homeowners who are located in a floodplain or reside in a repetitive flood area and who agree to relocate to outside the floodplain or a location of reduced flood risk. These activities will meet the urgent need national objective.

Environmental Assessment: EXEMPT

Environmental Reviews: None

Activity Attributes: None



Grantee Activity Number: LBAP_HMID_UN_20-066-024-C178_Silsbee_RA

Activity Title: Buyout Program - Relocation Assistance

Activity Type:

Relocation payments and assistance

Project Number:

0007

Projected Start Date:

02/10/2020

Project Draw Block by HUD:

Not Blocked

Activity Draw Block by HUD:

Not Blocked

Block Drawdown By Grantee:

Not Blocked

National Objective:

Urgent Need: A community development need having a particular urgency because existing conditions pose a serious and immediate

threat to the health and welfare of the community

Activity Status:

Under Way

Project Title:

Local Buyout/Acquisition Program

Projected End Date:

12/31/2025

Project Draw Block Date by HUD:

08/18/2026 by Steven Edwards

Activity Draw Block Date by HUD:

Total Budget:

Grant Number Total Budget Most Impacted and Distressed Budget

B-17-DM-48-0001 \$ 10,000.00 \$ 10,000.00

B-18-DP-48-0001 \$ 0.00 \$ 0.00

Total: \$ 10,000.00 \$ 10,000.00

Other Funds: \$ 0.00

Total: \$ 10,000.00

Benefit Report Type:

Direct (Households)

Ancillary Activities

Projected Beneficiaries	Total	Low	Mod	Low/Mod%
# Renter Households				0.0
# Owner Households	2			0.00
# of Households	2			0.00



Proposed budgets for organizations carrying out Activity:

Responsible OrganizationOrganization TypeProposed BudgetSilsbeeUnknown\$ 10,000.00

Location Description:

Activities shall take place in the City of Silsbee. Zip Code 77656.

Activity Description:

The City of Silsbee will provide a Buyout program for residential dwellings affected by Hurricane Harvey. Assistance will be provided to homeowners who are located in a floodplain or reside in a repetitive flood area and who agree to relocate to outside the floodplain or a location of reduced flood risk. These activities will meet the urgent need national objective.

Environmental Assessment: EXEMPT

Environmental Reviews: None

Activity Attributes: None



Grantee Activity Number: LBAP_HMID_UN_20-066-025-

C202 BridgeCity RA

Activity Title: Buyout Program - Relocation Assistance

Activity Type:

Relocation payments and assistance

Project Number:

0007

Projected Start Date:

01/26/2020

Project Draw Block by HUD:

Not Blocked

Activity Draw Block by HUD:

Not Blocked

Block Drawdown By Grantee:

Not Blocked

National Objective:

Urgent Need: A community development need having a particular urgency because existing conditions pose a serious and immediate

threat to the health and welfare of the community

Activity Status:

Under Way

Project Title:

Local Buyout/Acquisition Program

Projected End Date:

06/30/2025

Project Draw Block Date by HUD:

08/18/2026 by Steven Edwards

Activity Draw Block Date by HUD:

Total Budget:

Grant Number Total Budget Most Impacted and Distressed Budget

B-17-DM-48-0001 \$ 10,000.00 \$ 10,000.00

B-18-DP-48-0001 \$ 0.00 \$ 0.00

<u>Total:</u> \$ 10,000.00 \$ 10,000.00

Other Funds: \$ 0.00

Total: \$ 10,000.00

Benefit Report Type:

Direct (Households)

Ancillary Activities

Projected Beneficiaries	Total	Low	Mod	Low/Mod%
# Renter Households				0.0
# Owner Households	4			0.00
# of Households	4			0.00



Proposed budgets for organizations carrying out Activity:

Responsible OrganizationOrganization TypeProposed BudgetBridge CityLocal Government\$ 10,000.00

Location Description:

Activities shall take place in the City of Bridge City. Zip Code 77611.

Activity Description:

The City of Bridge City will provide an acquisition and buyout program for residential dwellings affected by Hurricane Harvey. Assistance will be provided to homeowners who are located in a floodplain or reside in a repetitive flood area and who agree to relocate to outside the floodplain or a location of reduced flood risk. These activities will meet the urgent need national objective.

Environmental Assessment: EXEMPT

Environmental Reviews: None

Activity Attributes: None



Grantee Activity Number: LBAP_HMID_UN_20-066-030-C224_Ingleside

Activity Title: Acquisition - general

Activity Type:

Acquisition - general

Project Number:

0007

Projected Start Date:

02/21/2020

Project Draw Block by HUD:

Not Blocked

Activity Draw Block by HUD:

Not Blocked

Block Drawdown By Grantee:

Not Blocked

National Objective:

Urgent Need: A community development need having a particular urgency because existing conditions pose a serious and immediate

threat to the health and welfare of the community

Activity Status:

Under Way

Project Title:

Local Buyout/Acquisition Program

Projected End Date:

02/28/2026

Project Draw Block Date by HUD:

08/18/2026 by Steven Edwards

Activity Draw Block Date by HUD:

Total Budget:

Grant Number Total Budget Most Impacted and Distressed Budget

B-17-DM-48-0001 \$ 141,707.41 \$ 141,707.41

B-18-DP-48-0001 \$ 0.00 \$ 0.00

<u>Total:</u> **\$ 141,707.41 \$ 141,707.41**

Other Funds: \$ 0.00

Total: \$ 141,707.41

Benefit Report Type:

Direct (Households)

Ancillary Activities

Projected Beneficiaries	Total	Low	Mod	Low/Mod%
# Renter Households				0.0
# Owner Households	1			0.00
# of Households	1			0.00
# of Permanent Jobs Created				0.0



Total Projected Accomplishments # of Singlefamily Units # of Multifamily Units # of Housing Units Total acquisition compensation to owners # of Parcels acquired voluntarily # of Parcels acquired by admin settlement # of Parcels acquired by condemnation # of buildings (non-residential) # of Properties Proposed budgets for organizations carrying out Activity: **Responsible Organization Organization Type Proposed Budget** Ingleside Local Government \$ 141,707.41 **Location Description:** Activities shall take place in the City of Ingleside. Zip Code 78362. **Activity Description:** The City of Ingleside will provide an acquisition program for residential dwellings affected by Hurricane Harvey. Assistance will be provided to homeowners who are located in a floodplain or reside in a repetitive flood area and who agree to relocate to outside the floodplain or a location of reduced flood risk. These activities will meet the urgent need national objective.

Environmental Assessment: UNDERWAY

Environmental Reviews: None

Activity Attributes: None



Grantee Activity Number: LBAP_HMID_UN_20-066-031-C225_Jasper

Activity Title: Buyout Program

Activity Type:

Acquisition - buyout of residential properties

Project Number:

0007

Projected Start Date:

03/11/2020

Project Draw Block by HUD:

Not Blocked

Activity Draw Block by HUD:

Not Blocked

Block Drawdown By Grantee:

Not Blocked

National Objective:

Urgent Need: A community development need having a particular urgency because existing conditions pose a serious and immediate

threat to the health and welfare of the community

Activity Status:

Under Way

Project Title:

Local Buyout/Acquisition Program

Projected End Date:

06/30/2026

Project Draw Block Date by HUD:

08/18/2026 by Steven Edwards

Activity Draw Block Date by HUD:

Total Budget:

Grant Number Total Budget Most Impacted and Distressed Budget

B-17-DM-48-0001 \$ 251,105.54 \$ 251,105.54

B-18-DP-48-0001 \$ 0.00 \$ 0.00

<u>Total:</u> **\$251,105.54 \$251,105.54**

Other Funds: \$ 0.00

Total: \$ 251,105.54

Benefit Report Type:

Direct (Households)

Ancillary Activities

None

Projected Beneficiaries	Total	Low	Mod	Low/Mod%
# Renter Households				0.0
# Owner Households	1			0.00
# of Households	1			0.00

Projected Accomplishments Total



# of Singlefamily Units	1
-------------------------	---

of Multifamily Units

of Housing Units

Activity funds eligible for DREF (Ike Only)

Total acquisition compensation to owners

of Parcels acquired voluntarily

of Parcels acquired by admin settlement

of Parcels acquired by condemnation

of Properties

Proposed budgets for organizations carrying out Activity:

Responsible OrganizationOrganization TypeProposed BudgetJasperUnknown\$ 251,105.54

Location Description:

Activities shall take place in the City of Jasper. Zip Code 75951.

Activity Description:

The City of Jasper will provide a buyout program for residential dwellings affected by Hurricane Harvey. Assistance will be provided to homeowners who are located in a floodplain or reside in a repetitive flood area and who agree to relocate to outside the floodplain or a location of reduced flood risk. These activities will meet the urgent need national objective.

Environmental Assessment: UNDERW	₹WAY	UNDERWAY
----------------------------------	------	----------

Environmental Reviews: None

Activity Attributes: None



Grantee Activity Number: LBAP_HMID_UN_20-066-036-

C242 JeffersonCounty

Activity Title: Buyout Program

Activity Type:

Acquisition - buyout of residential properties

Project Number:

0007

Projected Start Date:

02/05/2020

Project Draw Block by HUD:

Not Blocked

Activity Draw Block by HUD:

Not Blocked

Block Drawdown By Grantee:

Not Blocked

National Objective:

Urgent Need: A community development need having a particular urgency because existing conditions pose a serious and immediate

threat to the health and welfare of the community

Activity Status:

Under Way

Project Title:

Local Buyout/Acquisition Program

Projected End Date:

05/31/2026

Project Draw Block Date by HUD:

08/18/2026 by Steven Edwards

Activity Draw Block Date by HUD:

Total Budget:

Grant Number Total Budget Most Impacted and Distressed Budget

B-17-DM-48-0001 \$ 414,396.59 \$ 414,396.59

B-18-DP-48-0001 \$ 0.00 \$ 0.00

<u>Total:</u> **\$414,396.59 \$414,396.59**

Other Funds: \$ 0.00

Total: \$ 414,396.59

Benefit Report Type:

Direct (Households)

Ancillary Activities

Projected Beneficiaries	Total	Low	Mod	Low/Mod%
# Renter Households				0.0
# Owner Households	4			0.00
# of Households	4			0.00



Projected Accomplishments Total # of Singlefamily Units 4 # of Multifamily Units # of Housing Units 4 Activity funds eligible for DREF (Ike Only) Total acquisition compensation to owners # of Parcels acquired voluntarily # of Parcels acquired by admin settlement # of Parcels acquired by condemnation # of Properties Proposed budgets for organizations carrying out Activity: **Responsible Organization Organization Type Proposed Budget** Jefferson County Unknown \$ 414,396.59 **Location Description:** Activities shall take place in Jefferson County. Zip Codes 77613, 77619, 77622, 77627, 77629, 77640 - 77642, 77651, 77655, 77665, 77701 - 77703, 77705 - 77709 and 77713. **Activity Description:** Jefferson County will provide a buyout program for residential dwellings affected by Hurricane Harvey. Assistance will be provided to homeowners who are located in a floodplain or reside in a repetitive flood area and who agree to relocate to outside the floodplain or a location of reduced flood risk. These activities will meet the urgent need national objective. **Environmental Assessment: UNDERWAY**

None

None



Environmental Reviews:

Activity Supporting Documents:

Activity Attributes:

Grantee Activity Number: LBAP_HMID_UN_20-066-036-

C242 JeffersonCounty_DPA

Activity Title: Buyout Program - Down-Payment Assistance

Activity Type:

Homeownership Assistance (with waiver only)

Project Number:

0007

Projected Start Date:

02/05/2020

Project Draw Block by HUD:

Not Blocked

Activity Draw Block by HUD:

Not Blocked

Block Drawdown By Grantee:

Not Blocked

National Objective:

Urgent Need: A community development need having a particular urgency because existing conditions pose a serious and immediate

threat to the health and welfare of the community

Activity Status:

Under Way

Project Title:

Local Buyout/Acquisition Program

Projected End Date:

05/31/2026

Project Draw Block Date by HUD:

08/18/2026 by Steven Edwards

Activity Draw Block Date by HUD:

Total Budget:

Grant Number Total Budget Most Impacted and Distressed Budget

B-17-DM-48-0001 \$ 140,000.00 \$ 140,000.00

B-18-DP-48-0001 \$ 0.00 \$ 0.00

<u>Total:</u> **\$ 140,000.00 \$ 140,000.00**

Other Funds: \$ 0.00

Total: \$ 140,000.00

Benefit Report Type:

Direct (Households)

Ancillary Activities

None

Projected BeneficiariesTotalLowModLow/Mod%# Owner Households40.00

of Households 4 0.00

Projected Accomplishments Total



# of Multifamily Units			
# of Housing Units	4	4	
Proposed budgets for organizations carrying out	Activity:		
Responsible Organization	Organization Type	Proposed Budge	
Jefferson County	Unknown	\$ 140,000.00	
Location Description:			
Activities shall take place in Jefferson County. Zip Codes 77613, 77677665, 77701 - 77703, 77705 - 77709 and 77713.	19, 77622, 77627, 77629, 77640 - 77	642, 77651, 77655,	
Activity Description:			
Jefferson County will provide a buyout program for residential dwellin provided to homeowners who are located in a floodplain or reside in a the floodplain or a location of reduced flood risk. These activities will r	a repetitive flood area and who agree	to relocate to outside	

4

Activity Supporting Documents: None

None

None

Environmental Assessment: EXEMPT

Environmental Reviews:

Activity Attributes:

of Singlefamily Units



Grantee Activity Number: LBAP_HMID_UN_20-066-036-

C242 JeffersonCounty HI

Activity Title: Buyout Program - Housing Incentives

Activity Type:

Housing incentives to encourage resettlement

Project Number:

0007

Projected Start Date:

02/05/2020

Project Draw Block by HUD:

Not Blocked

Activity Draw Block by HUD:

Not Blocked

Block Drawdown By Grantee:

Not Blocked

National Objective:

Urgent Need: A community development need having a particular urgency because existing conditions pose a serious and immediate

threat to the health and welfare of the community

Activity Status:

Under Way

Project Title:

Local Buyout/Acquisition Program

Projected End Date:

05/31/2026

Project Draw Block Date by HUD:

08/18/2026 by Steven Edwards

Activity Draw Block Date by HUD:

Total Budget:

Grant Number Total Budget Most Impacted and Distressed Budget

B-17-DM-48-0001 \$ 20,000.00 \$ 20,000.00

B-18-DP-48-0001 \$ 0.00 \$ 0.00

<u>Total:</u> **\$20,000.00 \$20,000.00**

Other Funds: \$ 0.00

Total: \$ 20,000.00

Benefit Report Type:

Direct (Households)

Ancillary Activities

Projected Beneficiaries	Total	Low	Mod	Low/Mod%
# Renter Households				0.0
# Owner Households	4			0.00
# of Households	4			0.00



Projected Accomplishments

of Singlefamily Units

of Multifamily Units

of Housing Units

4

Proposed budgets for organizations carrying out Activity:

Responsible OrganizationOrganization TypeProposed BudgetJefferson CountyUnknown\$ 20,000.00

Location Description:

Activities shall take place in Jefferson County. Zip Codes 77613, 77619, 77622, 77627, 77629, 77640 - 77642, 77651, 77655, 77665, 77701 - 77703, 77705 - 77709 and 77713.

Activity Description:

Environmental Reviews:

Jasper County will provide a buyout program for residential dwellings affected by Hurricane Harvey. Assistance will be provided to homeowners who are located in a floodplain or reside in a repetitive flood area and who agree to relocate to outside the floodplain or a location of reduced flood risk. These activities will meet the urgent need national objective.

Environmental Assessment: EXEMPT

None

Activity Attributes: None



Grantee Activity Number: LBAP_HMID_UN_20-066-036-

C242 JeffersonCounty RA

Activity Title: Buyout Program - Relocation Assistance

Activity Type:

Relocation payments and assistance

Project Number:

0007

Projected Start Date:

02/05/2020

Project Draw Block by HUD:

Not Blocked

Activity Draw Block by HUD:

Not Blocked

Block Drawdown By Grantee:

Not Blocked

National Objective:

Urgent Need: A community development need having a particular urgency because existing conditions pose a serious and immediate

threat to the health and welfare of the community

Activity Status:

Under Way

Project Title:

Local Buyout/Acquisition Program

Projected End Date:

05/31/2026

Project Draw Block Date by HUD:

08/18/2026 by Steven Edwards

Activity Draw Block Date by HUD:

Total Budget:

Grant Number Total Budget Most Impacted and Distressed Budget

B-17-DM-48-0001 \$ 9,150.00 \$ 9,150.00 B-18-DP-48-0001 \$ 0.00 \$ 0.00

<u>Total:</u> **\$ 9,150.00 \$ 9,150.00**

Other Funds: \$ 0.00

Total: \$ 9,150.00

Benefit Report Type:

Direct (Households)

Ancillary Activities

Projected Beneficiaries	Total	Low	Mod	Low/Mod%
# Renter Households				0.0
# Owner Households	4			0.00
# of Households	4			0.00



Proposed budgets for organizations carrying out Activity:

Responsible Organization

Organization Type

Proposed Budget

Jefferson County

Unknown

\$ 9,150.00

Location Description:

Activities shall take place in Jefferson County. Zip Codes 77613, 77619, 77622, 77627, 77629, 77640 - 77642, 77651, 77655, 77665, 77701 - 77703, 77705 - 77709 and 77713.

Activity Description:

Jefferson County will provide a buyout program for residential dwellings affected by Hurricane Harvey. Assistance will be provided to homeowners who are located in a floodplain or reside in a repetitive flood area and who agree to relocate to outside the floodplain or a location of reduced flood risk. These activities will meet the urgent need national objective.

Environmental Assessment	: EXEMPT		
Environmental Reviews:	None		
Activity Attributes:	None		
Activity Supporting Documents:		None	



Grantee Activity Number: LBAP_HMID_UN_20-066-038-C251_RoseHill

Activity Title: Acquisition - general

Activity Type:

Acquisition - general

Project Number:

0007

Projected Start Date:

06/05/2020

Project Draw Block by HUD:

Not Blocked

Activity Draw Block by HUD:

Not Blocked

Block Drawdown By Grantee:

Not Blocked

National Objective:

Urgent Need: A community development need having a particular urgency because existing conditions pose a serious and immediate

threat to the health and welfare of the community

Activity Status:

Under Way

Project Title:

Local Buyout/Acquisition Program

Projected End Date:

12/31/2024

Project Draw Block Date by HUD:

08/18/2026 by Steven Edwards

Activity Draw Block Date by HUD:

Total Budget:

Grant Number Total Budget Most Impacted and Distressed Budget

B-17-DM-48-0001 \$ 373,602.73 \$ 373,602.73

B-18-DP-48-0001 \$ 0.00 \$ 0.00

<u>Total:</u> **\$ 373,602.73 \$ 373,602.73**

Other Funds: \$ 0.00

Total: \$ 373,602.73

Benefit Report Type:

Direct (Households)

Ancillary Activities

Projected Beneficiaries	Total	Low	Mod	Low/Mod%
# Renter Households				0.0
# Owner Households	4			0.00
# of Households	4			0.00
# of Permanent Jobs Created				0.0



Projected Accomplishments Total # of Singlefamily Units 4 # of Multifamily Units # of Housing Units Total acquisition compensation to owners # of Parcels acquired voluntarily # of Parcels acquired by admin settlement # of Parcels acquired by condemnation # of buildings (non-residential) # of Properties Proposed budgets for organizations carrying out Activity: **Responsible Organization Organization Type Proposed Budget** Rose Hill Acres, City of Local Government \$ 373,602.73 **Location Description:** Activities shall take place in the City of Rose Hill Acres. Zip Codes 77567. **Activity Description:** The City of Rose Hill will provide an acquisition program for residential dwellings affected by Hurricane Harvey. Assistance will be provided to homeowners who are located in a floodplain or reside in a repetitive flood area and who agree to relocate to outside the floodplain or a location of reduced flood risk. These activities will meet the urgent need national objective. **Environmental Assessment: UNDERWAY**



Environmental Reviews:

Activity Attributes:

uments: None

None



Grantee Activity Number: LBAP_HMID_UN_20-066-039-C258_Orange

Activity Title: Acquisition - Buyout

Activity Type:

Acquisition - buyout of residential properties

Project Number:

0007

Projected Start Date:

02/25/2020

Project Draw Block by HUD:

Not Blocked

Activity Draw Block by HUD:

Not Blocked

Block Drawdown By Grantee:

Not Blocked

National Objective:

Urgent Need: A community development need having a particular urgency because existing conditions pose a serious and immediate

threat to the health and welfare of the community

Activity Status:

Under Way

Project Title:

Local Buyout/Acquisition Program

Projected End Date:

02/28/2026

Project Draw Block Date by HUD:

08/18/2026 by Steven Edwards

Activity Draw Block Date by HUD:

Total Budget:

Grant Number Total Budget Most Impacted and Distressed Budget

B-17-DM-48-0001 \$ 497,046.22 \$ 497,046.22

B-18-DP-48-0001 \$ 0.00 \$ 0.00

Total: \$497,046.22 \$497,046.22

Other Funds: \$ 0.00

Total: \$ 497,046.22

Benefit Report Type:

Direct (Households)

Ancillary Activities

None

Projected BeneficiariesTotalLowModLow/Mod%# Renter Households0.0# Owner Households20.00

of Households 2 0.00

Projected Accomplishments Total



# of Singlefamily Units	2
# of Multifamily Units	
# of Housing Units	2
Total acquisition compensation to owners	

of Parcels acquired voluntarily

of Parcels acquired by admin settlement

of Parcels acquired by condemnation

of Properties

Proposed budgets for organizations carrying out Activity:

Responsible OrganizationOrganization TypeProposed BudgetOrangeUnknown\$ 497,046.22

Location Description:

Activities shall take place in the City of Orange. Zip Codes 77630 and 77632.

None

Activity Description:

Environmental Reviews:

The City of Orange will provide an acquisition program for residential dwellings affected by Hurricane Harvey. Assistance will be provided to homeowners who are located in a floodplain or reside in a repetitive flood area and who agree to relocate to outside the floodplain or a location of reduced flood risk. These activities will meet the urgent need national objective.

Environmental Assessment: UNDERWAY

Activity Attributes: None



Grantee Activity Number: LBAP_HMID_UN_20-066-039-

C258 Orange DPA

Activity Title: Acquisition Program - Down-Payment

Assistance

Activity Type:

Homeownership Assistance (with waiver only)

Project Number:

0007

Projected Start Date:

02/25/2020

Project Draw Block by HUD:

Not Blocked

Activity Draw Block by HUD:

Not Blocked

Block Drawdown By Grantee:

Not Blocked

National Objective:

Urgent Need: A community development need having a particular urgency because existing conditions pose a serious and immediate

threat to the health and welfare of the community

Activity Status:

Under Way

Project Title:

Local Buyout/Acquisition Program

Projected End Date:

02/28/2026

Project Draw Block Date by HUD:

08/18/2026 by Steven Edwards

Activity Draw Block Date by HUD:

Total Budget:

Grant Number Total Budget Most Impacted and Distressed Budget

B-17-DM-48-0001 \$ 70,066.43 \$ 70,066.43

B-18-DP-48-0001 \$ 0.00 \$ 0.00

<u>Total:</u> **\$70,066.43 \$70,066.43**

Other Funds: \$ 0.00

Total: \$ 70,066.43

Benefit Report Type:

Direct (Households)

Ancillary Activities

None

Projected BeneficiariesTotalLowModLow/Mod%# Owner Households20.00# of Households20.00



Projected Accomplishments Total # of Singlefamily Units 2 # of Multifamily Units # of Housing Units 2 Proposed budgets for organizations carrying out Activity: **Responsible Organization Organization Type Proposed Budget** Orange Unknown \$ 70,066.43 **Location Description:** Activities shall take place in the City of Orange. Zip Codes 77630 and 77632. **Activity Description:** The City of Orange will provide an acquisition program for residential dwellings affected by Hurricane Harvey. Assistance will be provided to homeowners who are located in a floodplain or reside in a repetitive flood area and who agree to relocate to outside the floodplain or a location of reduced flood risk. These activities will meet the urgent need national objective.

Environmental Reviews: None

Environmental Assessment: EXEMPT

Activity Attributes: None



Grantee Activity Number: LBAP_HMID_UN_20-066-039-C258_Orange_RA

Activity Title: Acquisition Program - Relocation Payments

Activity Type:

Relocation payments and assistance

Project Number:

0007

Projected Start Date:

02/25/2020

Project Draw Block by HUD:

Not Blocked

Activity Draw Block by HUD:

Not Blocked

Block Drawdown By Grantee:

Not Blocked

National Objective:

Urgent Need: A community development need having a particular urgency because existing conditions pose a serious and immediate threat to the health and welfare of the community

Activity Status:

Under Way

Project Title:

Local Buyout/Acquisition Program

Projected End Date:

02/28/2026

Project Draw Block Date by HUD:

08/18/2026 by Steven Edwards

Activity Draw Block Date by HUD:

Total Budget:

Grant Number Total Budget Most Impacted and Distressed Budget

B-17-DM-48-0001 \$ 30,028.47 \$ 30,028.47

B-18-DP-48-0001 \$ 0.00 \$ 0.00

<u>Total:</u> **\$ 30,028.47 \$ 30,028.47**

Other Funds: \$ 0.00

Total: \$ 30,028.47

Benefit Report Type:

Direct (Households)

Ancillary Activities

Projected Beneficiaries	Total	Low	Mod	Low/Mod%
# Renter Households				0.0
# Owner Households	2			0.00
# of Households	2			0.00



Proposed budgets for organizations carrying out Activity:

Responsible OrganizationOrganization TypeProposed BudgetOrangeUnknown\$ 30,028.47

Location Description:

Activities shall take place in the City of Orange. Zip Codes 77630 and 77632.

Activity Description:

The City of Orange will provide an acquisition program for residential dwellings affected by Hurricane Harvey. Assistance will be provided to homeowners who are located in a floodplain or reside in a repetitive flood area and who agree to relocate to outside the floodplain or a location of reduced flood risk. These activities will meet the urgent need national objective.

Environmental Assessment: EXEMPT

Environmental Reviews: None

Activity Attributes: None



Grantee Activity Number: LBAP_HMID_UN_20-066-040-C259_Dickinson

Activity Title: Buyout Program

Activity Type:

Acquisition - buyout of residential properties

Project Number:

0007

Projected Start Date:

03/11/2020

Project Draw Block by HUD:

Not Blocked

Activity Draw Block by HUD:

Not Blocked

Block Drawdown By Grantee:

Not Blocked

National Objective:

Urgent Need: A community development need having a particular urgency because existing conditions pose a serious and immediate

threat to the health and welfare of the community

Activity Status:

Under Way

Project Title:

Local Buyout/Acquisition Program

Projected End Date:

08/31/2024

Project Draw Block Date by HUD:

08/18/2026 by Steven Edwards

Activity Draw Block Date by HUD:

Total Budget:

Grant Number Total Budget Most Impacted and Distressed Budget

B-17-DM-48-0001 \$ 1,121,893.41 \$ 1,121,893.41

B-18-DP-48-0001 \$ 0.00 \$ 0.00

Total: \$ 1,121,893.41 \$ 1,121,893.41

Other Funds: \$ 0.00

Total: \$ 1,121,893.41

Benefit Report Type:

Direct (Households)

Ancillary Activities

None

Projected Beneficiaries	Total	Low	Mod	Low/Mod%
# Renter Households				0.0
# Owner Households	14			0.00
# of Households	14			0.00

Projected Accomplishments Total



of Singlefamily Units 14

of Multifamily Units

of Housing Units 14

Activity funds eligible for DREF (Ike Only)

Total acquisition compensation to owners

of Parcels acquired voluntarily

of Parcels acquired by admin settlement

of Parcels acquired by condemnation

of Properties

Proposed budgets for organizations carrying out Activity:

Responsible OrganizationOrganization TypeProposed BudgetDickinsonUnknown\$ 1,121,893,41

Location Description:

Activities shall take place in the City of Dickinson. Zip Codes 77539 and 77573.

Activity Description:

The City of Dickinson will provide a buyout program for residential dwellings affected by Hurricane Harvey. Assistance will be provided to homeowners who are located in a floodplain or reside in a repetitive flood area and who agree to relocate to outside the floodplain or a location of reduced flood risk. These activities will meet the urgent need national objective.

Environmental Assessment: COMPLETED

Environmental Reviews: None

Activity Attributes: None



Grantee Activity Number: LBAP_HMID_UN_20-066-040-

C259 Dickinson HI

Activity Title: Buyout Program - Housing Incentives

Activity Type:

Housing incentives to encourage resettlement

Project Number:

0007

Projected Start Date:

03/11/2020

Project Draw Block by HUD:

Not Blocked

Activity Draw Block by HUD:

Not Blocked

Block Drawdown By Grantee:

Not Blocked

National Objective:

Urgent Need: A community development need having a particular urgency because existing conditions pose a serious and immediate

threat to the health and welfare of the community

Activity Status:

Under Way

Project Title:

Local Buyout/Acquisition Program

Projected End Date:

08/31/2024

Project Draw Block Date by HUD:

08/18/2026 by Steven Edwards

Activity Draw Block Date by HUD:

Total Budget:

Grant Number Total Budget Most Impacted and Distressed Budget

B-17-DM-48-0001 \$ 142,750.96 \$ 142,750.96

B-18-DP-48-0001 \$ 0.00 \$ 0.00

<u>Total:</u> **\$ 142,750.96 \$ 142,750.96**

Other Funds: \$ 0.00

Total: \$ 142,750.96

Benefit Report Type:

Direct (Households)

Ancillary Activities

Projected Beneficiaries	Total	Low	Mod	Low/Mod%
# Renter Households				0.0
# Owner Households	22			0.00
# of Households	22			0.00



Projected Accomplishments Total # of Singlefamily Units 22 # of Multifamily Units # of Housing Units 22 Proposed budgets for organizations carrying out Activity: **Responsible Organization Organization Type Proposed Budget** Dickinson Unknown \$ 142,750.96 **Location Description:** Activities shall take place in the City of Dickinson. Zip Codes 77539 and 77573. **Activity Description:** The City of Dickinson will provide a buyout program for residential dwellings affected by Hurricane Harvey. Assistance will be provided to homeowners who are located in a floodplain or reside in a repetitive flood area and who agree to relocate to outside the floodplain or a location of reduced flood risk. These activities will meet the urgent need national objective.

Environmental Reviews:

Activity Attributes:

Environmental Assessment: COMPLETED

None

None



Grantee Activity Number: LBAP_HMID_UN_20-066-041-

C266 HardinCounty

Activity Title: Buyout Program

Activity Type:

Acquisition - buyout of residential properties

Project Number:

0007

Projected Start Date:

03/10/2020

Project Draw Block by HUD:

Not Blocked

Activity Draw Block by HUD:

Not Blocked

Block Drawdown By Grantee:

Not Blocked

National Objective:

Urgent Need: A community development need having a particular urgency because existing conditions pose a serious and immediate

threat to the health and welfare of the community

Activity Status:

Under Way

Project Title:

Local Buyout/Acquisition Program

Projected End Date:

12/31/2024

Project Draw Block Date by HUD:

08/18/2026 by Steven Edwards

Activity Draw Block Date by HUD:

Total Budget:

Grant Number Total Budget Most Impacted and Distressed Budget

B-17-DM-48-0001 \$ 587,660.00 \$ 587,660.00

B-18-DP-48-0001 \$ 0.00 \$ 0.00

<u>Total:</u> \$ 587,660.00 \$ 587,660.00

Other Funds: \$ 0.00

Total: \$ 587,660.00

Benefit Report Type:

Direct (Households)

Ancillary Activities

Projected Beneficiaries	Total	Low	Mod	Low/Mod%
# Renter Households				0.0
# Owner Households	2			0.00
# of Households	2			0.00



Projected Accomplishments

of Singlefamily Units

of Multifamily Units

of Housing Units

2

Activity funds eligible for DREF (Ike Only)

Total acquisition compensation to owners

of Parcels acquired voluntarily

of Parcels acquired by admin settlement

of Parcels acquired by condemnation

of Properties

Proposed budgets for organizations carrying out Activity:

Responsible OrganizationOrganization TypeProposed BudgetHardin, County ofLocal Government\$ 587,660.00

Location Description:

Activities shall take place in Hardin County. Zip Codes 77374, 77376, 77519, 77585, 77616, 77625, 77656, 77657, 77659, 77663 and 77664.

Activity Description:

Hardin County will provide an acquisition program for residential dwellings affected by Hurricane Harvey. Assistance will be provided to homeowners who are located in a floodplain or reside in a repetitive flood area and who agree to relocate to outside the floodplain or a location of reduced flood risk. These activities will meet the urgent need national objective.

Environmental Assessment: UNDERWAY

Environmental Reviews: None

Activity Attributes: None



Grantee Activity Number: LBAP_HMID_UN_20-066-043-

C300 JasperCounty

Activity Title: Buyout Program

Activity Type:

Acquisition - buyout of residential properties

Project Number:

0007

Projected Start Date:

04/13/2020

Project Draw Block by HUD:

Not Blocked

Activity Draw Block by HUD:

Not Blocked

Block Drawdown By Grantee:

Not Blocked

National Objective:

Urgent Need: A community development need having a particular urgency because existing conditions pose a serious and immediate

threat to the health and welfare of the community

Activity Status:

Under Way

Project Title:

Local Buyout/Acquisition Program

Projected End Date:

06/30/2026

Project Draw Block Date by HUD:

08/18/2026 by Steven Edwards

Activity Draw Block Date by HUD:

Total Budget:

Grant Number Total Budget Most Impacted and Distressed Budget

B-17-DM-48-0001 \$ 1,053,935.47 \$ 1,053,935.47

B-18-DP-48-0001 \$ 0.00 \$ 0.00

<u>Total:</u> **\$ 1,053,935.47 \$ 1,053,935.47**

Other Funds: \$ 0.00

Total: \$ 1,053,935.47

Benefit Report Type:

Direct (Households)

Ancillary Activities

Projected Beneficiaries	Total	Low	Mod	Low/Mod%
# Renter Households				0.0
# Owner Households	2			0.00
# of Households	2			0.00



Projected Accomplishments

of Singlefamily Units

of Multifamily Units

of Housing Units

2

Activity funds eligible for DREF (Ike Only)

Total acquisition compensation to owners

of Parcels acquired voluntarily

of Parcels acquired by admin settlement

of Parcels acquired by condemnation

of Properties

Proposed budgets for organizations carrying out Activity:

Responsible OrganizationOrganization TypeProposed BudgetJasper CountyLocal Government\$ 1,053,935.47

Location Description:

Activities shall take place in Jasper County. Zip Codes 75931, 77951, 77956, 77612 and 77615.

Activity Description:

Jasper County will provide a buyout program for residential dwellings affected by Hurricane Harvey. Assistance will be provided to homeowners who are located in a floodplain or reside in a repetitive flood area and who agree to relocate to outside the floodplain or a location of reduced flood risk. These activities will meet the urgent need national objective.

Environmental Assessment: UNDERWAY

Environmental Reviews: None

Activity Attributes: None



Grantee Activity Number: LBAP_HMID_UN_20-066-044-C314_Beaumont

Activity Title: Buyout Program

Activity Type:

Acquisition - buyout of residential properties

Project Number:

0007

Projected Start Date:

04/30/2020

Project Draw Block by HUD:

Not Blocked

Activity Draw Block by HUD:

Not Blocked

Block Drawdown By Grantee:

Not Blocked

National Objective:

Urgent Need: A community development need having a particular urgency because existing conditions pose a serious and immediate

threat to the health and welfare of the community

Activity Status:

Under Way

Project Title:

Local Buyout/Acquisition Program

Projected End Date:

05/31/2026

Project Draw Block Date by HUD:

08/18/2026 by Steven Edwards

Activity Draw Block Date by HUD:

Total Budget:

Grant Number Total Budget Most Impacted and Distressed Budget

B-17-DM-48-0001 \$ 113,813.43 \$ 113,813.43

B-18-DP-48-0001 \$ 0.00 \$ 0.00

<u>Total:</u> **\$ 113,813.43 \$ 113,813.43**

Other Funds: \$ 0.00

Total: \$ 113,813.43

Benefit Report Type:

Direct (Households)

Ancillary Activities

None

Projected Beneficiaries	Total	Low	Mod	Low/Mod%
# Renter Households				0.0
# Owner Households	1			0.00
# of Households	1			0.00

Projected Accomplishments Total



# of Singlefamily Units	1
-------------------------	---

of Multifamily Units

of Housing Units

Activity funds eligible for DREF (Ike Only)

Total acquisition compensation to owners

of Parcels acquired voluntarily

of Parcels acquired by admin settlement

of Parcels acquired by condemnation

of Properties

Proposed budgets for organizations carrying out Activity:

Responsible OrganizationOrganization TypeProposed BudgetBeaumontLocal Government\$ 113.813.43

Location Description:

Activities shall take place in City of Beaumont. Zip Codes 77701 - 77703, 77705 - 77709 and 77713.

Activity Description:

The City of Beaumont will provide a buyout program for residential dwellings affected by Hurricane Harvey. Assistance will be provided to homeowners who are located in a floodplain or reside in a repetitive flood area and who agree to relocate to outside the floodplain or a location of reduced flood risk. These activities will meet the urgent need national objective.

Environmental	\ \ccaccmant:	

Environmental Reviews: None

Activity Attributes: None



Grantee Activity Number: LBAP_HMID_UN_20-066-044-

C314 Beaumont HI

Activity Title: Buyout Program - Housing Incentives

Activity Type:

Housing incentives to encourage resettlement

Project Number:

0007

Projected Start Date:

04/30/2020

Project Draw Block by HUD:

Not Blocked

Activity Draw Block by HUD:

Not Blocked

Block Drawdown By Grantee:

Not Blocked

National Objective:

Urgent Need: A community development need having a particular urgency because existing conditions pose a serious and immediate

threat to the health and welfare of the community

Activity Status:

Under Way

Project Title:

Local Buyout/Acquisition Program

Projected End Date:

05/31/2026

Project Draw Block Date by HUD:

08/18/2026 by Steven Edwards

Activity Draw Block Date by HUD:

Total Budget:

Total:

Grant Number Total Budget Most Impacted and Distressed Budget

\$ 50,128.68

B-17-DM-48-0001 \$ 50,128.68 \$ 50,128.68

\$ 50,128.68

B-18-DP-48-0001 \$ 0.00 \$ 0.00

Other Funds: \$ 0.00

Total: \$ 50,128.68

Benefit Report Type:

Direct (Households)

Ancillary Activities

Projected Beneficiaries	Total	Low	Mod	Low/Mod%
# Renter Households				0.0
# Owner Households	1			0.00
# of Households	1			0.00



Projected AccomplishmentsTotal# of Singlefamily Units1# of Multifamily Units1# of Housing Units1

Proposed budgets for organizations carrying out Activity:

Responsible OrganizationOrganization TypeProposed BudgetBeaumontLocal Government\$ 50,128.68

Location Description:

Activities shall take place in City of Beaumont. Zip Codes 77701 - 77703, 77705 - 77709 and 77713.

Activity Description:

The City of Beaumont will provide a buyout program for residential dwellings affected by Hurricane Harvey. Assistance will be provided to homeowners who are located in a floodplain or reside in a repetitive flood area and who agree to relocate to outside the floodplain or a location of reduced flood risk. These activities will meet the urgent need national objective.

Environmental Assessment: EXEMPT

Environmental Reviews: None

Activity Attributes: None



Grantee Activity Number: LBAP HMID UN 20-066-045-

C444 Friendswood

Activity Title: Acquisition - general

Activity Type:

Acquisition - general

Project Number:

0007

Projected Start Date:

06/23/2020

Project Draw Block by HUD:

Not Blocked

Activity Draw Block by HUD:

Not Blocked

Block Drawdown By Grantee:

Not Blocked

National Objective:

Urgent Need: A community development need having a particular urgency because existing conditions pose a serious and immediate

threat to the health and welfare of the community

Activity Status:

Under Way

Project Title:

Local Buyout/Acquisition Program

Projected End Date:

05/31/2025

Project Draw Block Date by HUD:

08/18/2026 by Steven Edwards

Activity Draw Block Date by HUD:

Total Budget:

Grant Number Total Budget Most Impacted and Distressed Budget

B-17-DM-48-0001 \$ 2,709,129.83 \$ 2,709,129.83

B-18-DP-48-0001 \$ 0.00 \$ 0.00

<u>Total:</u> \$ 2,709,129.83 \$ 2,709,129.83

Other Funds: \$ 0.00

Total: \$ 2,709,129.83

Benefit Report Type:

Area Benefit (Survey)

Ancillary Activities

None

Projected Beneficiaries Total Low Mod Low/Mod%

of Persons 37390 3910 3620 20.14 # of Permanent Jobs Created 0.0

Projected Accomplishments Total



of Singlefamily Units 16

of Multifamily Units

of Housing Units 16

Total acquisition compensation to owners

of Parcels acquired voluntarily

of Parcels acquired by admin settlement

of Parcels acquired by condemnation

of buildings (non-residential)

of Properties

Proposed budgets for organizations carrying out Activity:

Responsible OrganizationOrganization TypeProposed BudgetCity of FriendswoodLocal Government\$ 2,709,129.83

Location Description:

Activities shall take place in the City of Friendswood. Zip Code 77546.

Activity Description:

The City of Friendswood will provide an acquisition program for residential dwellings affected by Hurricane Harvey. Assistance will be provided to homeowners who are located in a floodplain or reside in a repetitive flood area and who agree to relocate to outside the floodplain or a location of reduced flood risk. These activities will provide a city-wide benefit to the persons of the City of Friendswood, and therefore meet the area benefit urgent need national objective.

Environmental Assessment: UNDERWAY

Environmental Reviews: None

Activity Attributes: None

Activity Supporting Documents:

Document HP_LMISD_C444_Friendswood.pdf



Grantee Activity Number: LBAP_HMID_UN_20-066-045-

C444 Friendswood HI

Activity Title: Housing Incentives

Activity Type:

Housing incentives to encourage resettlement

Project Number:

0007

Projected Start Date:

06/23/2020

Project Draw Block by HUD:

Not Blocked

Activity Draw Block by HUD:

Not Blocked

Block Drawdown By Grantee:

Not Blocked

National Objective:

Urgent Need: A community development need having a particular urgency because existing conditions pose a serious and immediate

threat to the health and welfare of the community

Activity Status:

Under Way

Project Title:

Local Buyout/Acquisition Program

Projected End Date:

05/31/2025

Project Draw Block Date by HUD:

08/18/2026 by Steven Edwards

Activity Draw Block Date by HUD:

Total Budget:

Grant Number Total Budget Most Impacted and Distressed Budget

B-17-DM-48-0001 \$ 10,000.00 \$ 10,000.00

B-18-DP-48-0001 \$ 0.00 \$ 0.00

<u>Total:</u> **\$ 10,000.00 \$ 10,000.00**

Other Funds: \$ 0.00

Total: \$ 10,000.00

Benefit Report Type:

Direct (Households)

Ancillary Activities

Projected Beneficiaries	Total	Low	Mod	Low/Mod%
# Renter Households				0.0
# Owner Households	1			0.00
# of Households	1			0.00



Projected AccomplishmentsTotal# of Singlefamily Units1# of Multifamily Units1# of Housing Units1

Proposed budgets for organizations carrying out Activity:

Responsible OrganizationOrganization TypeProposed BudgetCity of FriendswoodLocal Government\$ 10,000.00

Location Description:

Activities shall take place in the City of Friendswood. Zip Code 77546.

Activity Description:

Environmental Reviews:

The City of Friendswood will provide an acquisition program for residential dwellings affected by Hurricane Harvey. Assistance will be provided to homeowners who are located in a floodplain or reside in a repetitive flood area and who agree to relocate to outside the floodplain or a location of reduced flood risk. These activities will meet the Urgent Need national objective.

Environmental Assessment: EXEMPT

Activity Attributes: None

Activity Supporting Documents: None



Grantee Activity Number: LBAP_HMID_UN_20-066-045-

C444 Friendswood RA

Activity Title: Acquisition Program - Relocation Assistance

Activity Type:

Relocation payments and assistance

Project Number:

0007

Projected Start Date:

06/23/2020

Project Draw Block by HUD:

Not Blocked

Activity Draw Block by HUD:

Not Blocked

Block Drawdown By Grantee:

Not Blocked

National Objective:

Urgent Need: A community development need having a particular urgency because existing conditions pose a serious and immediate

threat to the health and welfare of the community

Activity Status:

Under Way

Project Title:

Local Buyout/Acquisition Program

Projected End Date:

05/31/2025

Project Draw Block Date by HUD:

08/18/2026 by Steven Edwards

Activity Draw Block Date by HUD:

Total Budget:

Grant Number Total Budget Most Impacted and Distressed Budget

B-17-DM-48-0001 \$ 22,087.41 \$ 22,087.41

B-18-DP-48-0001 \$ 0.00 \$ 0.00

<u>Total:</u> **\$22,087.41 \$22,087.41**

Other Funds: \$ 0.00

Total: \$ 22,087.41

Benefit Report Type:

Direct (Households)

Ancillary Activities

Projected Beneficiaries	Total	Low	Mod	Low/Mod%
# Renter Households	2			0.00
# Owner Households	2			0.00
# of Households	4			0.00



Proposed budgets for organizations carrying out Activity:

City of Friendswood Local Government \$22,087.41

Location Description:

Activities shall take place in the City of Friendswood. Zip Code 77546.

Activity Description:

The City of Friendswood will provide an acquisition program for residential dwellings affected by Hurricane Harvey. Assistance will be provided to homeowners who are located in a floodplain or reside in a repetitive flood area and who agree to relocate to outside the floodplain or a location of reduced flood risk. These activities will meet the urgent need national objective.

Environmental Assessment: EXEMPT

Environmental Reviews: None

Activity Attributes: None



Grantee Activity Number: LBAP_HMID_UN_20-066-046-

C455_GalvestonCounty_ACQ

Activity Title: Acquisition - general

Activity Type:

Acquisition - buyout of residential properties

Project Number:

0007

Projected Start Date:

07/02/2020

Project Draw Block by HUD:

Not Blocked

Activity Draw Block by HUD:

Not Blocked

Block Drawdown By Grantee:

Not Blocked

National Objective:

Urgent Need: A community development need having a particular urgency because existing conditions pose a serious and immediate

threat to the health and welfare of the community

Activity Status:

Under Way

Project Title:

Local Buyout/Acquisition Program

Projected End Date:

08/31/2025

Project Draw Block Date by HUD:

08/18/2026 by Steven Edwards

Activity Draw Block Date by HUD:

Total Budget:

Grant Number Total Budget Most Impacted and Distressed Budget

B-17-DM-48-0001 \$ 3,327,195.00 \$ 3,327,195.00

B-18-DP-48-0001 \$ 0.00 \$ 0.00

<u>Total:</u> **\$ 3,327,195.00 \$ 3,327,195.00**

Other Funds: \$ 0.00

Total: \$ 3,327,195.00

Benefit Report Type:

Direct (Households)

Ancillary Activities

Projected Beneficiaries	Total	Low	Mod	Low/Mod%
# Renter Households				0.0
# Owner Households	10			0.00
# of Households	10			0.00



Projected Accomplishments
of Singlefamily Units
10
of Multifamily Units
of Housing Units
10

Activity funds eligible for DREF (Ike Only)

Total acquisition compensation to owners

of Parcels acquired voluntarily

of Parcels acquired by admin settlement

of Parcels acquired by condemnation

of Properties

Proposed budgets for organizations carrying out Activity:

Responsible OrganizationOrganization TypeProposed BudgetGalveston CountyLocal Government\$ 3,327,195.00

Location Description:

Activities shall take place in Galveston County. Zip Codes 77510, 77511, 77517, 77518, 77539, 77546, 77550, 77551, 77554, 77563, 77565, 77568, 77573, 77590, 77591, 77592, 77617, 77623, 77650 and 77951.

Activity Description:

Galveston County will provide an acquisition program for residential dwellings affected by Hurricane Harvey. Assistance will be provided to homeowners who are located in a floodplain or reside in a repetitive flood area and who agree to relocate to outside the floodplain or a location of reduced flood risk. These activities will meet the urgent need national objective.

Environmental Assessment: UNDERWAY

Environmental Reviews: None

Activity Attributes: None



Grantee Activity Number: LBAP_HMID_UN_20-066-046-

C455_GalvestonCounty_HI

Activity Title: Housing Incentives

Activity Type:

Housing incentives to encourage resettlement

Project Number:

0007

Projected Start Date:

07/02/2020

Project Draw Block by HUD:

Not Blocked

Activity Draw Block by HUD:

Not Blocked

Block Drawdown By Grantee:

Not Blocked

National Objective:

Urgent Need: A community development need having a particular urgency because existing conditions pose a serious and immediate

threat to the health and welfare of the community

Activity Status:

Under Way

Project Title:

Local Buyout/Acquisition Program

Projected End Date:

08/31/2025

Project Draw Block Date by HUD:

08/18/2026 by Steven Edwards

Activity Draw Block Date by HUD:

Total Budget:

Grant Number Total Budget Most Impacted and Distressed Budget

B-17-DM-48-0001 \$ 100,000.00 \$ 100,000.00

B-18-DP-48-0001 \$ 0.00 \$ 0.00

<u>Total:</u> **\$ 100,000.00 \$ 100,000.00**

Other Funds: \$ 0.00

Total: \$ 100,000.00

Benefit Report Type:

Direct (Households)

Ancillary Activities

Projected Beneficiaries	Total	Low	Mod	Low/Mod%
# Renter Households				0.0
# Owner Households	10			0.00
# of Households	10			0.00



Projected Accomplishments
of Singlefamily Units
of Multifamily Units
of Housing Units

10

Proposed budgets for organizations carrying out Activity:

Responsible OrganizationOrganization TypeProposed BudgetGalveston CountyLocal Government\$ 100,000.00

Location Description:

Activities shall take place in Galveston County. Zip Codes 77510, 77511, 77517, 77518, 77539, 77546, 77550, 77551, 77554, 77563, 77565, 77568, 77573, 77590, 77591, 77592, 77617, 77623, 77650 and 77951.

Activity Description:

Galveston County will provide an acquisition program for residential dwellings affected by Hurricane Harvey. Assistance will be provided to homeowners who are located in a floodplain or reside in a repetitive flood area and who agree to relocate to outside the floodplain or a location of reduced flood risk. These activities will meet the urgent need national objective.

Environmental Assessment: EXEMPT

Environmental Reviews: None

Activity Attributes: None



Grantee Activity Number: LBAP_HMID_UN_20-066-046-

C455 GalvestonCounty RA

Activity Title: Acquisition Program - Relocation Assistance

Activity Type:

Relocation payments and assistance

Project Number:

0007

Projected Start Date:

07/02/2020

Project Draw Block by HUD:

Not Blocked

Activity Draw Block by HUD:

Not Blocked

Block Drawdown By Grantee:

Not Blocked

National Objective:

Urgent Need: A community development need having a particular urgency because existing conditions pose a serious and immediate

threat to the health and welfare of the community

Activity Status:

Under Way

Project Title:

Local Buyout/Acquisition Program

Projected End Date:

08/31/2025

Project Draw Block Date by HUD:

08/18/2026 by Steven Edwards

Activity Draw Block Date by HUD:

Total Budget:

Grant Number Total Budget Most Impacted and Distressed Budget

B-17-DM-48-0001 \$ 73,000.00 \$ 73,000.00

B-18-DP-48-0001 \$ 0.00 \$ 0.00

<u>Total:</u> **\$73,000.00 \$73,000.00**

Other Funds: \$ 0.00

Total: \$ 73,000.00

Benefit Report Type:

Direct (Households)

Ancillary Activities

Projected Beneficiaries	Total	Low	Mod	Low/Mod%
# Renter Households				0.0
# Owner Households	12			0.00
# of Households	12			0.00



Proposed budgets for organizations carrying out Activity:

Responsible Organization

Organization Type

Proposed Budget

Galveston County

Local Government

\$ 73,000.00

Location Description:

Activities shall take place in Galveston County. Zip Codes 77510, 77511, 77517, 77518, 77539, 77546, 77550, 77551, 77554, 77563, 77565, 77568, 77573, 77590, 77591, 77592, 77617, 77623, 77650 and 77951.

Activity Description:

Galveston County will provide an acquisition program for residential dwellings affected by Hurricane Harvey. Assistance will be provided to homeowners who are located in a floodplain or reside in a repetitive flood area and who agree to relocate to outside the floodplain or a location of reduced flood risk. These activities will meet the urgent need national objective.

Environmental Assessment	EXEMPT		
Environmental Reviews:	None		
Activity Attributes:	None		
Activity Supporting Documents:		None	



Grantee Activity Number: LBAP_HMID_UN_20-066-048-

C526 OrangeCounty

Activity Title: Buyout Program

Activity Type:

Acquisition - buyout of residential properties

Project Number:

0007

Projected Start Date:

07/02/2020

Project Draw Block by HUD:

Not Blocked

Activity Draw Block by HUD:

Not Blocked

Block Drawdown By Grantee:

Not Blocked

National Objective:

Urgent Need: A community development need having a particular urgency because existing conditions pose a serious and immediate

threat to the health and welfare of the community

Activity Status:

Under Way

Project Title:

Local Buyout/Acquisition Program

Projected End Date:

02/28/2026

Project Draw Block Date by HUD:

08/18/2026 by Steven Edwards

Activity Draw Block Date by HUD:

Total Budget:

Grant Number Total Budget Most Impacted and Distressed Budget

B-17-DM-48-0001 \$ 929,713.69 \$ 929,713.69

B-18-DP-48-0001 \$ 0.00 \$ 0.00

<u>Total:</u> **\$ 929,713.69 \$ 929,713.69**

Other Funds: \$ 0.00

Total: \$ 929,713.69

Benefit Report Type:

Direct (Households)

Ancillary Activities

Projected Beneficiaries	Total	Low	Mod	Low/Mod%
# Renter Households				0.0
# Owner Households	4			0.00
# of Households	4			0.00



Projected Accomplishments

of Singlefamily Units

of Multifamily Units

of Housing Units

4

Activity funds eligible for DREF (Ike Only)

Total acquisition compensation to owners

of Parcels acquired voluntarily

of Parcels acquired by admin settlement

of Parcels acquired by condemnation

of Properties

Proposed budgets for organizations carrying out Activity:

Responsible OrganizationOrganization TypeProposed BudgetOrange CountyUnknown\$ 929,713.69

Location Description:

Activities shall take place in Orange County. Zip Codes 77611, 77630, 77632, 77639 and 77662.

Activity Description:

Orange County will provide a buyout program for residential dwellings affected by Hurricane Harvey. Assistance will be provided to homeowners who are located in a floodplain or reside in a repetitive flood area and who agree to relocate to outside the floodplain or a location of reduced flood risk. These activities will meet the urgent need national objective.

Environmental Assessment: UNDERWAY

Environmental Reviews: None

Activity Attributes: None



Grantee Activity Number: LBAP_HMID_UN_20-066-048-

C526_OrangeCounty_HI

Activity Title: Buyout Program - Housing Incentives

Activity Type:

Housing incentives to encourage resettlement

Project Number:

0007

Projected Start Date:

07/02/2020

Project Draw Block by HUD:

Not Blocked

Activity Draw Block by HUD:

Not Blocked

Block Drawdown By Grantee:

Not Blocked

National Objective:

Urgent Need: A community development need having a particular urgency because existing conditions pose a serious and immediate

threat to the health and welfare of the community

Activity Status:

Under Way

Project Title:

Local Buyout/Acquisition Program

Projected End Date:

02/28/2026

Project Draw Block Date by HUD:

08/18/2026 by Steven Edwards

Activity Draw Block Date by HUD:

Total Budget:

Total:

Grant Number Total Budget Most Impacted and Distressed Budget

\$ 30,085.28

B-17-DM-48-0001 \$ 30,085.28 \$ 30,085.28

\$ 30,085.28

B-18-DP-48-0001 \$ 0.00 \$ 0.00

Other Funds: \$ 0.00

7 -11-1

Total: \$ 30,085.28

Benefit Report Type:

Direct (Households)

Ancillary Activities

Projected Beneficiaries	Total	Low	Mod	Low/Mod%
# Renter Households				0.0
# Owner Households	2			0.00
# of Households	2			0.00



Projected Accomplishments Total # of Singlefamily Units 2 # of Multifamily Units # of Housing Units 2 Proposed budgets for organizations carrying out Activity: **Responsible Organization Organization Type Proposed Budget** Orange County Unknown \$ 30,085.28 **Location Description:** Activities shall take place in Orange County. Zip Codes 77611, 77630, 77632, 77639 and 77662. **Activity Description:** Orange County will provide a buyout program for residential dwellings affected by Hurricane Harvey. Assistance will be provided

to homeowners who are located in a floodplain or reside in a repetitive flood area and who agree to relocate to outside the

floodplain or a location of reduced flood risk. These activities will meet the urgent need national objective.

Environmental Assessment: EXEMPT

Environmental Reviews: None

Activity Attributes: None



Grantee Activity Number: LBAP_HMID_UN_20-066-048-

C526_OrangeCounty_RA

Activity Title: Buyout Program - Relocation Assistance

Activity Type:

Relocation payments and assistance

Project Number:

0007

Projected Start Date:

07/01/2020

Project Draw Block by HUD:

Not Blocked

Activity Draw Block by HUD:

Not Blocked

Block Drawdown By Grantee:

Not Blocked

National Objective:

Urgent Need: A community development need having a particular urgency because existing conditions pose a serious and immediate

threat to the health and welfare of the community

Activity Status:

Under Way

Project Title:

Local Buyout/Acquisition Program

Projected End Date:

02/28/2026

Project Draw Block Date by HUD:

08/18/2026 by Steven Edwards

Activity Draw Block Date by HUD:

Total Budget:

Grant Number Total Budget Most Impacted and Distressed Budget

B-17-DM-48-0001 \$ 10,012.18 \$ 10,012.18

B-18-DP-48-0001 \$ 0.00 \$ 0.00

<u>Total:</u> **\$ 10,012.18 \$ 10,012.18**

Other Funds: \$ 0.00

Total: \$ 10,012.18

Benefit Report Type:

Direct (Households)

Ancillary Activities

Projected Beneficiaries	Total	Low	Mod	Low/Mod%
# Renter Households				0.0
# Owner Households	2			0.00
# of Households	2			0.00



Proposed budgets for organizations carrying out Activity:

Orange County Unknown \$10,012.18

Location Description:

Activities shall take place in Orange County. Zip Codes 77611, 77630, 77632, 77639 and 77662.

Activity Description:

Orange County will provide a buyout program for residential dwellings affected by Hurricane Harvey. Assistance will be provided to homeowners who are located in a floodplain or reside in a repetitive flood area and who agree to relocate to outside the floodplain or a location of reduced flood risk. These activities will meet the urgent need national objective.

Environmental Assessment: EXEMPT

Environmental Reviews: None

Activity Attributes: None



Grantee Activity Number: LBAP_HMID_UN_20-066-049-C772_LeagueCity

Activity Title: Buyout Program

Activity Type:

Acquisition - buyout of residential properties

Project Number:

0007

Projected Start Date:

03/26/2021

Project Draw Block by HUD:

Not Blocked

Activity Draw Block by HUD:

Not Blocked

Block Drawdown By Grantee:

Not Blocked

National Objective:

Urgent Need: A community development need having a particular urgency because existing conditions pose a serious and immediate threat to the health and welfare of the community

Activity Status:

Under Way

Project Title:

Local Buyout/Acquisition Program

Projected End Date:

04/30/2026

Project Draw Block Date by HUD:

08/18/2026 by Steven Edwards

Activity Draw Block Date by HUD:

Total Budget:

Grant Number Total Budget Most Impacted and Distressed Budget

B-17-DM-48-0001 \$ 1,985,263.04 \$ 1,985,263.04

B-18-DP-48-0001 \$ 0.00 \$ 0.00

Total: \$ 1,985,263.04 \$ 1,985,263.04

Other Funds: \$ 0.00

Total: \$ 1,985,263.04

Benefit Report Type:

Direct (Households)

Ancillary Activities

None

Projected Beneficiaries

Total Low Mod Low/Mod%

Owner Households

1 0,00

of Households 1 0.00

Projected Accomplishments Total

of Singlefamily Units 1



of Multifamily Units

of Housing Units

Activity funds eligible for DREF (Ike Only)

Total acquisition compensation to owners

of Parcels acquired voluntarily

of Parcels acquired by admin settlement

of Parcels acquired by condemnation

of Properties

Proposed budgets for organizations carrying out Activity:

Responsible OrganizationOrganization TypeProposed BudgetLeague CityUnknown\$ 1,985,263.04

Location Description:

Activities shall take place in the City of League City. Zip Codes 77539, 77546 and 77573.

Activity Description:

The City of League City will provide a buyout program for residential dwellings affected by Hurricane Harvey. Assistance will be provided to homeowners who are located in a floodplain or reside in a repetitive flood area and who agree to relocate to outside the floodplain or a location of reduced flood risk. These activities will meet urgent need national objective.

Environmental Assessment: UNDERWAY

Environmental Reviews: None

Activity Attributes: None



Grantee Activity Number: LBAP_HMID_UN_GranteeSupport[H5b]_ACQ

Activity Title: Grantee Support for Subrecipient HMID UN

Acquisition - General

Activity Type:

Acquisition - general

Project Number:

0007

Projected Start Date:

08/25/2018

Project Draw Block by HUD:

Not Blocked

Activity Draw Block by HUD:

Block Drawdown By Grantee:

Not Blocked

National Objective:

Urgent Need: A community development need having a particular urgency because existing conditions pose a serious and immediate threat to the health and welfare of the community

Not Blocked

Project Draw Block Date by HUD: 08/18/2026 by Steven Edwards

Activity Status:

Local Buyout/Acquisition Program

Projected End Date:

Project Title:

Under Way

08/25/2026

Activity Draw Block Date by HUD:

Total Budget:

Grant Number Total Budget Most Impacted and Distressed Budget

B-17-DM-48-0001 \$ 320,835.96 \$ 320,835.96

B-18-DP-48-0001 \$ 0.00 \$ 0.00

<u>Total:</u> **\$ 320,835.96 \$ 320,835.96**

Other Funds: \$ 0.00

Total: \$ 320,835,96

Benefit Report Type:

NA

Ancillary Activities



Proposed budgets for organizations carrying out Activity:

Texas General Land Office State Agency \$ 320,835.96

Location Description:

Activity Description:

Grantee Support for Subrecipient HMID Urgent Need Income Acquisition - General activities - see "Associated Activities" for full list of activities, beneficiaries, and accomplishments.

Environmental Assessment: EXEMPT

Organization Type

Proposed Budget

Activity Attributes: None

Responsible Organization

Environmental Reviews:

Activity Supporting Documents: None



Grantee Activity Number: LBAP HMID UN GranteeSupport[H5b] ACQ B

Grantee Support for Subrecipient HMID UN Activity Title:

Acquisition - Buyout

Activity Type:

Acquisition - buyout of residential properties

Project Number:

0007

Projected Start Date:

08/25/2018

Project Draw Block by HUD:

Not Blocked

Activity Draw Block by HUD:

Not Blocked

Block Drawdown By Grantee:

Not Blocked

National Objective:

Urgent Need: A community development need having a particular urgency because existing conditions pose a serious and immediate threat to the health and welfare of the community

Activity Status:

Under Way

Project Title:

Local Buyout/Acquisition Program

Projected End Date:

08/25/2026

Project Draw Block Date by HUD:

08/18/2026 by Steven Edwards

Activity Draw Block Date by HUD:

Total Budget:

Grant Number Total Budget Most Impacted and Distressed Budget

B-17-DM-48-0001 \$ 1,486,296.88 \$ 1,486,296.88

B-18-DP-48-0001 \$ 0.00 \$ 0.00

\$ 1,486,296.88 Total: **\$ 1,486,296.88**

Other Funds: \$ 0.00

Total: \$ 1.486.296.88

Benefit Report Type:

NA

Ancillary Activities



Proposed budgets for organizations carrying out Activity:

Responsible Organization

Activity Attributes:

Texas General Land Office State Agency \$ 1,486,296.88

Location Description:

Activity Description:

Grantee Support for Subrecipient HMID Urgent Need Acquisition - Buyout activities - see "Associated Activities" for full list of activities, beneficiaries, and accomplishments.

Environmental Assessment: EXEMPT

Environmental Reviews: None

Organization Type

Proposed Budget

Activity Supporting Documents: None



Grantee Activity Number: LBAP_HMID_UN_GranteeSupport[H5b]_HA

Activity Title: Grantee Support for Subrecipient HMID UN

Homeownership Assistance

Activity Type:

Homeownership Assistance (with waiver only)

Project Number:

0007

Projected Start Date:

08/25/2018

Project Draw Block by HUD:

Not Blocked

Activity Draw Block by HUD:

Not Blocked

Block Drawdown By Grantee:

Not Blocked

National Objective:

Urgent Need: A community development need having a particular urgency because existing conditions pose a serious and immediate

threat to the health and welfare of the community

Activity Status:

Under Way

Project Title:

Local Buyout/Acquisition Program

Projected End Date:

08/25/2026

Project Draw Block Date by HUD:

08/18/2026 by Steven Edwards

Activity Draw Block Date by HUD:

Total Budget:

Grant Number Total Budget Most Impacted and Distressed Budget

B-17-DM-48-0001 \$ 14,583.45 \$ 14,583.45 B-18-DP-48-0001 \$ 0.00 \$ 0.00

Total: \$14,583.45 \$14,583.45

Other Funds: \$ 0.00

Total: \$ 14,583.45

Benefit Report Type:

NA

Ancillary Activities



Proposed budgets for organizations carrying out Activity:

Activity Supporting Documents:

Responsible Organization
Texas General Land Office
State Agency
\$ 14,583.45

Location Description:

Activity Description:

Grantee Support for Subrecipient HMID Urgent Need Income Homeownership Assistance activities - see "Associated Activities" for full list of activities, beneficiaries, and accomplishments.

Environmental Assessment: EXEMPT

Environmental Reviews: None

Activity Attributes: None



Grantee Activity Number: LBAP HMID UN GranteeSupport[H5b] HI

Activity Title: Grantee Support for Subrecipient HMID UN

Housing Incentives

Activity Type:

Housing incentives to encourage resettlement

Project Number:

0007

Projected Start Date:

08/25/2018

Project Draw Block by HUD:

Not Blocked

Activity Draw Block by HUD:

Not Blocked

Block Drawdown By Grantee:

Not Blocked

National Objective:

Urgent Need: A community development need having a particular urgency because existing conditions pose a serious and immediate

threat to the health and welfare of the community

Activity Status:

Under Way

Project Title:

Local Buyout/Acquisition Program

Projected End Date:

08/25/2026

Project Draw Block Date by HUD:

08/18/2026 by Steven Edwards

Activity Draw Block Date by HUD:

Total Budget:

Grant Number Total Budget Most Impacted and Distressed Budget

B-17-DM-48-0001 \$ 102,084.17 \$ 102,084.17

B-18-DP-48-0001 \$ 0.00 \$ 0.00

\$ 102,084.17 \$ 102,084.17 Total:

Other Funds: \$ 0.00

Total: \$ 102.084.17

Benefit Report Type:

NA

Ancillary Activities



Proposed budgets for organizations carrying out Activity:

Activity Supporting Documents:

Responsible Organization
Texas General Land Office
State Agency
State



Grantee Activity Number: LBAP_HMID_UN_GranteeSupport[H5b]_RA

Activity Title: Grantee Support for Subrecipient HMID UN

Relocation Assistance

Activity Type:

Relocation payments and assistance

Project Number:

0007

Projected Start Date:

08/25/2018

Project Draw Block by HUD:

Not Blocked

Activity Draw Block by HUD:

Not Blocked

Block Drawdown By Grantee:

Not Blocked

National Objective:

Urgent Need: A community development need having a particular urgency because existing conditions pose a serious and immediate threat to the health and welfare of the community

Activity Status:

Under Way

Project Title:

Local Buyout/Acquisition Program

Projected End Date:

08/25/2026

Project Draw Block Date by HUD:

08/18/2026 by Steven Edwards

Activity Draw Block Date by HUD:

Total Budget:

Grant Number Total Budget Most Impacted and Distressed Budget

B-17-DM-48-0001 \$ 350,002.86 \$ 350,002.86

B-18-DP-48-0001 \$ 0.00 \$ 0.00

<u>Total:</u> \$ 350,002.86 \$ 350,002.86

Other Funds: \$ 0.00

Total: \$ 350,002.86

Benefit Report Type:

NΑ

Ancillary Activities



Proposed budgets for organizations carrying out Activity:

Texas General Land Office State Agency \$ 350,002.86

Location Description:

Activity Description:

Grantee Support for Subrecipient HMID Urgent Need Income Relocation Assistance activities - see "Associated Activities" for full list of activities, beneficiaries, and accomplishments.

Environmental Assessment: EXEMPT

Environmental Reviews: None

Organization Type

Proposed Budget

Activity Attributes: None

Responsible Organization



Grantee Activity Number: LBAP_SMID_LMA_20-066-033-

C229 GonzalesCounty

Activity Title: Buyout Program

Activity Type:

Acquisition - buyout of residential properties

Project Number:

0007

Projected Start Date:

02/05/2020

Project Draw Block by HUD:

Not Blocked

Activity Draw Block by HUD:

Not Blocked

Block Drawdown By Grantee:

Not Blocked

National Objective:

Low/Mod: Benefit to low- and moderate-income persons/families

Activity Status:

Under Way

Project Title:

Local Buyout/Acquisition Program

Projected End Date:

05/31/2024

Project Draw Block Date by HUD:

08/18/2026 by Steven Edwards

Activity Draw Block Date by HUD:

08/18/2026 by Steven Edwards

Total Budget:

Grant Number Total Budget Most Impacted and Distressed Budget

B-17-DM-48-0001 \$ 24,566.42 \$ 0.00
B-18-DP-48-0001 \$ 0.00 \$ 0.00

Total: \$ 24,566.42 \$ 0.00

Other Funds: \$ 0.00

Total: \$ 24,566.42

Benefit Report Type:

Area Benefit (Census)

Ancillary Activities

None

 Projected Beneficiaries
 Total
 Low
 Mod
 Low/Mod%

 # of Persons
 7050
 2585
 1080
 51,99

Projected Accomplishments# of Singlefamily Units

Total

of Multifamily Units



LMI%: 51.99

Proposed budgets for organizations carrying out Activity:

Gonzales County Local Government \$ 24,566.42

Location Description:

Activities shall take place in Gonzales County. Zip Codes 78122, 78140, 78159, 78604, 78614, 78629, 78632, 78658, 78677 and 78959.

Activity Description:

Gonzales County will provide an buyout program for residential dwellings affected by Hurricane Harvey. Assistance will be provided to homeowners who are located in a floodplain or reside in a repetitive flood area and who agree to relocate to outside the floodplain or a location of reduced flood risk. These activities will meet low to moderate income national objective.

Environmental Assessment: UNDERWAY

Environmental Reviews: None

Activity Attributes: None



Grantee Activity Number: LBAP_SMID_LMB_20-066-002-

B957 AustinCounty

Activity Title: Buyout Program

Activity Type:

Acquisition - buyout of residential properties

Project Number:

0007

Projected Start Date:

11/04/2019

Project Draw Block by HUD:

Not Blocked

Activity Draw Block by HUD:

Not Blocked

Block Drawdown By Grantee:

Not Blocked

National Objective:

Low/Mod: Benefit to low- and moderate-income persons/families

Activity Status:

Under Way

Project Title:

Local Buyout/Acquisition Program

Projected End Date:

12/31/2025

Project Draw Block Date by HUD:

08/18/2026 by Steven Edwards

Activity Draw Block Date by HUD:

Total Budget:

Grant Number Total Budget Most Impacted and Distressed Budget

B-17-DM-48-0001 \$ 758,626.79 \$ 0.00
B-18-DP-48-0001 \$ 0.00 \$ 0.00

Total: \$ 758,626.79 \$ 0.00

Other Funds: \$ 0.00

Total: \$ 758,626.79

Benefit Report Type:

Direct (Households)

Ancillary Activities

None

Projected BeneficiariesTotalLowModLow/Mod%# Owner Households3100.00# of Households33100.00



Activity funds eligible for DREF (Ike Only)

Total acquisition compensation to owners

of Parcels acquired voluntarily

of Parcels acquired by admin settlement

of Parcels acquired by condemnation

of Properties

Proposed budgets for organizations carrying out Activity:

Austin County Local Government \$ 758,626.79

Location Description:

Activities shall take place in Austin County. Zip Codes 77418, 77452, 77473, 77474, 77485,78931, 78933, 78944 and 78950.

Activity Description:

Austin County will provide a buyout program for residential dwellings affected by Hurricane Harvey. Assistance will be provided to homeowners who are located in a floodplain or reside in a repetitive flood area and who agree to relocate to outside the floodplain or a location of reduced flood risk. These activities will meet low to moderate income national objective.

Environmental Assessment: UNDERWAY

Environmental Reviews: None

Activity Attributes: None



Grantee Activity Number: LBAP_SMID_LMB_20-066-003-

B966 GrimesCounty

Activity Title: Buyout Program

Activity Type:

Acquisition - buyout of residential properties

Project Number:

0007

Projected Start Date:

11/06/2019

Project Draw Block by HUD:

Not Blocked

Activity Draw Block by HUD:

Not Blocked

Block Drawdown By Grantee:

Not Blocked

National Objective:

Low/Mod: Benefit to low- and moderate-income persons/families

Activity Status:

Under Way

Project Title:

Local Buyout/Acquisition Program

Projected End Date:

06/30/2025

Project Draw Block Date by HUD:

08/18/2026 by Steven Edwards

Activity Draw Block Date by HUD:

Total Budget:

Grant Number Total Budget Most Impacted and Distressed Budget

B-17-DM-48-0001 \$ 1,245,008.98 \$ 0.00
B-18-DP-48-0001 \$ 0.00 \$ 0.00

Total: \$ 1,245,008.98 \$ 0.00

Other Funds: \$ 0.00

Total: \$ 1,245,008.98

Benefit Report Type:

Direct (Households)

Ancillary Activities

None

Projected BeneficiariesTotalLowModLow/Mod%# Owner Households6100.00# of Households66100.00



Activity funds eligible for DREF (Ike Only)

Total acquisition compensation to owners

of Parcels acquired voluntarily

of Parcels acquired by admin settlement

of Parcels acquired by condemnation

of Properties

Proposed budgets for organizations carrying out Activity:

Responsible OrganizationOrganization TypeProposed BudgetGrimes CountyLocal Government\$ 1,245,008.98

Location Description:

Activities shall take place in Grimes County. Zip Codes 77363, 77381, 77484, 77830, 77831, 77861, 77868, 77873, 77875 and 77876.

Activity Description:

Grimes County will provide a buyout program for residential dwellings affected by Hurricane Harvey. Assistance will be provided to homeowners who are located in a floodplain or reside in a repetitive flood area and who agree to relocate to outside the floodplain or a location of reduced flood risk. These activities will meet low to moderate income national objective.

Environmental Assessment: UNDERWAY

Environmental Reviews: None

Activity Attributes: None



Grantee Activity Number: LBAP_SMID_LMB_20-066-011-

C074 WallerCounty

Activity Title: Buyout Program

Activity Type:

Acquisition - buyout of residential properties

Project Number:

0007

Projected Start Date:

11/20/2019

Project Draw Block by HUD:

Not Blocked

Activity Draw Block by HUD:

Not Blocked

Block Drawdown By Grantee:

Not Blocked

National Objective:

Low/Mod: Benefit to low- and moderate-income persons/families

Activity Status:

Under Way

Project Title:

Local Buyout/Acquisition Program

Projected End Date:

06/30/2025

Project Draw Block Date by HUD:

08/18/2026 by Steven Edwards

Activity Draw Block Date by HUD:

Total Budget:

Grant Number Total Budget Most Impacted and Distressed Budget

B-17-DM-48-0001 \$ 587,618.57 \$ 0.00
B-18-DP-48-0001 \$ 0.00 \$ 0.00

Total: \$ 587,618.57 \$ 0.00

Other Funds: \$ 0.00

Total: \$ 587,618.57

Benefit Report Type:

Direct (Households)

Ancillary Activities

None

Projected Beneficiaries	Total	Low	Mod	Low/Mod%
# Renter Households				0.0
# Owner Households	2		2	100.00
# of Households	2		2	100.00

Projected Accomplishments Total



# of Singlefamily Units	2
-------------------------	---

of Multifamily Units

of Housing Units 2

Activity funds eligible for DREF (Ike Only)

Total acquisition compensation to owners

of Parcels acquired voluntarily

of Parcels acquired by admin settlement

of Parcels acquired by condemnation

of Properties

Proposed budgets for organizations carrying out Activity:

Responsible OrganizationOrganization TypeProposed BudgetWaller CountyUnknown\$ 587,618.57

Location Description:

Activities shall take place in Waller County. Zip Codes 77355, 77423, 77445, 77446, 77447, 77466, 77484 and 77493.

Activity Description:

Waller County will provide a buyout program for residential dwellings affected by Hurricane Harvey. Assistance will be provided to homeowners who are located in a floodplain or reside in a repetitive flood area and who agree to relocate to outside the floodplain or a location of reduced flood risk. These activities will meet low to moderate income national objective.

Environmental	Accoccmonti	
environmentai	Assessment:	UNIDERWAY

Environmental Reviews: None

Activity Attributes: None



Grantee Activity Number: LBAP_SMID_LMB_20-066-012-

C094 CaldwellCounty

Activity Title: Buyout Program

Activity Type:

Acquisition - buyout of residential properties

Project Number:

0007

Projected Start Date:

11/22/2019

Project Draw Block by HUD:

Not Blocked

Activity Draw Block by HUD:

Not Blocked

Block Drawdown By Grantee:

Not Blocked

National Objective:

Low/Mod: Benefit to low- and moderate-income persons/families

Activity Status:

Under Way

Project Title:

Local Buyout/Acquisition Program

Projected End Date:

05/31/2024

Project Draw Block Date by HUD:

08/18/2026 by Steven Edwards

Activity Draw Block Date by HUD:

Total Budget:

Grant Number Total Budget Most Impacted and Distressed Budget

B-17-DM-48-0001 \$ 17,996.00 \$ 0.00 B-18-DP-48-0001 \$ 0.00 \$ 0.00 Total: **\$ 17,996.00 \$ 0.00**

Other Funds: \$ 0.00

Total: \$ 17,996.00

Benefit Report Type:

Direct (Households)

Ancillary Activities

None

Projected BeneficiariesTotalLowModLow/Mod%# Owner Households55100.00# of Households55100.00



Activity funds eligible for DREF (Ike Only)

Total acquisition compensation to owners

of Parcels acquired voluntarily

of Parcels acquired by admin settlement

of Parcels acquired by condemnation

of Properties

Proposed budgets for organizations carrying out Activity:

Responsible Organization Organization Type Proposed Budget

Caldwell, County of Local Government \$17,996.00

Location Description:

Activities shall take place in Caldwell County. Zip Codes 78610, 78616, 78622, 78632, 78640, 78644, 78648, 78655, 78656, 78611, 78662 and 78953.

Activity Description:

Caldwell County will provide a buyout program for residential dwellings affected by Hurricane Harvey. Assistance will be provided to homeowners who are located in a floodplain or reside in a repetitive flood area and who agree to relocate to outside the floodplain or a location of reduced flood risk. These activities will meet low to moderate income national objective.

Environmental Assessment: UNDERWAY

Environmental Reviews: None

Activity Attributes: None



Grantee Activity Number: LBAP_SMID_LMB_20-066-014-C106_LeeCounty

Activity Title: Buyout Program

Activity Type:

Acquisition - buyout of residential properties

Project Number:

0007

Projected Start Date:

12/12/2019

Project Draw Block by HUD:

Not Blocked

Activity Draw Block by HUD:

Not Blocked

Block Drawdown By Grantee:

Not Blocked

National Objective:

Urgent Need: A community development need having a particular urgency because existing conditions pose a serious and immediate

threat to the health and welfare of the community

Activity Status:

Completed

Project Title:

Local Buyout/Acquisition Program

Projected End Date:

05/31/2024

Project Draw Block Date by HUD:

08/18/2026 by Steven Edwards

Activity Draw Block Date by HUD:

Total Budget:

Grant Number Total Budget Most Impacted and Distressed Budget

B-17-DM-48-0001 \$ 17,100.00 \$ 0.00
B-18-DP-48-0001 \$ 0.00 \$ 0.00

Total: \$ 17,100.00 \$ 0.00

Other Funds: \$ 0.00

Total: \$ 17,100.00

Benefit Report Type:

Direct (Households)

Ancillary Activities

None

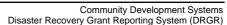
Projected Beneficiaries Total Low Mod Low/Mod%

Owner Households 0.0
of Households 0.0

Projected Accomplishments Total

of Singlefamily Units

1250





Activity funds eligible for DREF (Ike Only)

Total acquisition compensation to owners

of Parcels acquired voluntarily

of Parcels acquired by admin settlement

of Parcels acquired by condemnation

of Properties

Proposed budgets for organizations carrying out Activity:

Responsible Organization Organization Type Proposed Budget

Lee, County of Local Government \$ 17,100.00

Location Description:

Activities were expected to occur in Lee County.

Activity Description:

Lee County will provide a buyout program for residential dwellings affected by Hurricane Harvey. Due to a multitude of factors, this program was not completed. All expenses are related to activity delivery costs for reaching the Housing Guidelines Approval milestone.

Environmental Assessment: EXEMPT

Environmental Reviews: None

Activity Attributes: None



Grantee Activity Number: LBAP_SMID_LMB_20-066-016-

C112 TylerCounty

Activity Title: Buyout Program

Activity Type:

Acquisition - buyout of residential properties

Project Number:

0007

Projected Start Date:

11/26/2019

Project Draw Block by HUD:

Not Blocked

Activity Draw Block by HUD:

Not Blocked

Block Drawdown By Grantee:

Not Blocked

National Objective:

Low/Mod: Benefit to low- and moderate-income persons/families

Activity Status:

Under Way

Project Title:

Local Buyout/Acquisition Program

Projected End Date:

02/28/2025

Project Draw Block Date by HUD:

08/18/2026 by Steven Edwards

Activity Draw Block Date by HUD:

Total Budget:

Grant Number Total Budget Most Impacted and Distressed Budget

B-17-DM-48-0001 \$ 360,698.93 \$ 0.00
B-18-DP-48-0001 \$ 0.00 \$ 0.00

Total: \$ 360,698.93 \$ 0.00

Other Funds: \$ 0.00

Total: \$ 360,698.93

Benefit Report Type:

Direct (Households)

Ancillary Activities

None

Projected Beneficiaries	Total	Low	Mod	Low/Mod%
# Owner Households	2		2	100.00
# of Households	2		2	100.00



Activity funds eligible for DREF (Ike Only)

Total acquisition compensation to owners

of Parcels acquired voluntarily

of Parcels acquired by admin settlement

of Parcels acquired by condemnation

of Properties

Proposed budgets for organizations carrying out Activity:

Responsible OrganizationOrganization TypeProposed BudgetTyler CountyUnknown\$ 360,698.93

Location Description:

Activities shall take place in Tyler County. Zip Codes 75936, 75938, 75942, 75979, 77616, 77624, 77656, 77660, 77663 and 77664.

Activity Description:

Tyler County will provide a buyout program for residential dwellings affected by Hurricane Harvey. Assistance will be provided to homeowners who are located in a floodplain or reside in a repetitive flood area and who agree to relocate to outside the floodplain or a location of reduced flood risk. These activities will meet low to moderate income national objective.

Environmental Assessment: UNDERWAY

Environmental Reviews: None

Activity Attributes: None



Grantee Activity Number: LBAP_SMID_LMB_20-066-026-

C215 MilamCounty

Activity Title: Buyout Program

Activity Type:

Acquisition - buyout of residential properties

Project Number:

0007

Projected Start Date:

02/05/2020

Project Draw Block by HUD:

Not Blocked

Activity Draw Block by HUD:

Not Blocked

Block Drawdown By Grantee:

Not Blocked

National Objective:

Low/Mod: Benefit to low- and moderate-income persons/families

Activity Status:

Completed

Project Title:

Local Buyout/Acquisition Program

Projected End Date:

02/28/2025

Project Draw Block Date by HUD:

08/18/2026 by Steven Edwards

Activity Draw Block Date by HUD:

Total Budget:

Grant Number Total Budget Most Impacted and Distressed Budget

B-17-DM-48-0001 \$ 16,116.47 \$ 0.00
B-18-DP-48-0001 \$ 0.00 \$ 0.00

Total: \$ 16,116.47 \$ 0.00

Other Funds: \$ 0.00

Total: \$ 16,116.47

Benefit Report Type:

Direct (Households)

Ancillary Activities

None

Projected BeneficiariesTotalLowModLow/Mod%# Owner Households11100.00# of Households11100.00



Activity funds eligible for DREF (Ike Only)

Total acquisition compensation to owners

of Parcels acquired voluntarily

of Parcels acquired by admin settlement

of Parcels acquired by condemnation

of Properties

Proposed budgets for organizations carrying out Activity:

Milam County Unknown \$ 16,116.47

Location Description:

Activities shall take place in Milam County. Zip Codes 76511, 76518, 76519, 76520, 76523, 76556, 76557, 76567, 76578 and 77857.

Activity Description:

Milam County will provide a buyout program for residential dwellings affected by Hurricane Harvey. Assistance will be provided to homeowners who are located in a floodplain or reside in a repetitive flood area and who agree to relocate to outside the floodplain or a location of reduced flood risk. These activities will meet low to moderate income national objective.

Environmental Assessment: UNDERWAY

Environmental Reviews: None

Activity Attributes: None



Grantee Activity Number: LBAP_SMID_LMB_20-066-027-

C220 GoliadCounty

Activity Title: Buyout Program

Activity Type:

Acquisition - buyout of residential properties

Project Number:

0007

Projected Start Date:

01/23/2020

Project Draw Block by HUD:

Not Blocked

Activity Draw Block by HUD:

Not Blocked

Block Drawdown By Grantee:

Not Blocked

National Objective:

Low/Mod: Benefit to low- and moderate-income persons/families

Activity Status:

Under Way

Project Title:

Local Buyout/Acquisition Program

Projected End Date:

05/31/2024

Project Draw Block Date by HUD:

08/18/2026 by Steven Edwards

Activity Draw Block Date by HUD:

Total Budget:

Grant Number Total Budget Most Impacted and Distressed Budget

B-17-DM-48-0001 \$ 24,359.82 \$ 0.00 B-18-DP-48-0001 \$ 0.00 \$ 0.00 Total: **\$ 24,359.82 \$ 0.00**

Other Funds: \$ 0.00

Total: \$ 24,359.82

Benefit Report Type:

Direct (Households)

Ancillary Activities

None

Projected BeneficiariesTotalLowModLow/Mod%# Owner Households55100.00# of Households55100.00



Activity funds eligible for DREF (Ike Only)

Total acquisition compensation to owners

of Parcels acquired voluntarily

of Parcels acquired by admin settlement

of Parcels acquired by condemnation

of Properties

Proposed budgets for organizations carrying out Activity:

Responsible Organization Organization Type Proposed Budget

Goliad, County of Local Government \$24,359.82

Location Description:

Activities shall take place in Goliad County. Zip Codes 77905, 77960, 77963, 77993 and 78107.

Activity Description:

Goliad County will provide a buyout program for residential dwellings affected by Hurricane Harvey. Assistance will be provided to homeowners who are located in a floodplain or reside in a repetitive flood area and who agree to relocate to outside the floodplain or a location of reduced flood risk. These activities will meet low to moderate income national objective.

Environmental Assessment: UNDERWAY

Environmental Reviews: None

Activity Attributes: None



Grantee Activity Number: LBAP_SMID_LMB_20-066-028-

C222 BastropCounty

Activity Title: Buyout Program

Activity Type:

Acquisition - buyout of residential properties

Project Number:

0007

Projected Start Date:

02/05/2020

Project Draw Block by HUD:

Not Blocked

Activity Draw Block by HUD:

Not Blocked

Block Drawdown By Grantee:

Not Blocked

National Objective:

Low/Mod: Benefit to low- and moderate-income persons/families

Activity Status:

Under Way

Project Title:

Local Buyout/Acquisition Program

Projected End Date:

12/31/2024

Project Draw Block Date by HUD:

08/18/2026 by Steven Edwards

Activity Draw Block Date by HUD:

Total Budget:

Grant Number Total Budget Most Impacted and Distressed Budget

B-17-DM-48-0001 \$ 867,039.97 \$ 0.00
B-18-DP-48-0001 \$ 0.00 \$ 0.00

Total: \$ 867,039.97 \$ 0.00

Other Funds: \$ 0.00

Total: \$ 867,039.97

Benefit Report Type:

Direct (Households)

Ancillary Activities

None

Projected BeneficiariesTotalLowModLow/Mod%# Owner Households22100.00# of Households22100.00



Activity funds eligible for DREF (Ike Only)

Total acquisition compensation to owners

of Parcels acquired voluntarily

of Parcels acquired by admin settlement

of Parcels acquired by condemnation

of Properties

Proposed budgets for organizations carrying out Activity:

Bastrop County Local Government \$867,039.97

Location Description:

Activities shall take place in Bastrop County. Zip Codes 78602, 78612, 78616, 78617, 78621, 78650, 78653, 78659, 78662, 78941, 78953 and 78957.

Activity Description:

Bastrop County will provide a buyout program for residential dwellings affected by Hurricane Harvey. Assistance will be provided to homeowners who are located in a floodplain or reside in a repetitive flood area and who agree to relocate to outside the floodplain or a location of reduced flood risk. These activities will meet low to moderate income national objective.

Environmental Assessment: UNDERWAY

Environmental Reviews: None

Activity Attributes: None



Grantee Activity Number: LBAP_SMID_LMB_20-066-032-

C226_KarnesCounty

Activity Title: Buyout Program

Activity Type:

Acquisition - buyout of residential properties

Project Number:

0007

Projected Start Date:

02/14/2020

Project Draw Block by HUD:

Not Blocked

Activity Draw Block by HUD:

Not Blocked

Block Drawdown By Grantee:

Not Blocked

National Objective:

Low/Mod: Benefit to low- and moderate-income persons/families

Activity Status:

Under Way

Project Title:

Local Buyout/Acquisition Program

Projected End Date:

05/31/2024

Project Draw Block Date by HUD:

08/18/2026 by Steven Edwards

Activity Draw Block Date by HUD:

Total Budget:

Grant Number Total Budget Most Impacted and Distressed Budget

B-17-DM-48-0001 \$ 23,741.15 \$ 0.00
B-18-DP-48-0001 \$ 0.00 \$ 0.00

Total: \$ 23,741.15 \$ 0.00

Other Funds: \$ 0.00

Total: \$ 23,741.15

Benefit Report Type:

Direct (Households)

Ancillary Activities

None

Projected BeneficiariesTotalLowModLow/Mod%# Owner Households99100.00# of Households99100.00



of Housing Units 9

Activity funds eligible for DREF (Ike Only)

Total acquisition compensation to owners

of Parcels acquired voluntarily

of Parcels acquired by admin settlement

of Parcels acquired by condemnation

of Properties

Proposed budgets for organizations carrying out Activity:

Responsible Organization Organization Type Proposed Budget

Karnes, County of Local Government \$ 23,741.15

Location Description:

Activities shall take place in Karnes County. Zip Codes 78111, 78113, 78116 - 78119, 78144 and 78151.

Activity Description:

Karnes County will provide a buyout program for residential dwellings affected by Hurricane Harvey. Assistance will be provided to homeowners who are located in a floodplain or reside in a repetitive flood area and who agree to relocate to outside the floodplain or a location of reduced flood risk. These activities will meet low to moderate income national objective.

Environmental Assessment: UNDERWAY

Environmental Reviews: None

Activity Attributes: None



Grantee Activity Number: LBAP_SMID_LMH_20-066-002-

B957 AustinCounty RA

Activity Title: Buyout Program - Relocation Assistance

Activity Type:

Relocation payments and assistance

Project Number:

0007

Projected Start Date:

11/04/2019

Project Draw Block by HUD:

Not Blocked

Activity Draw Block by HUD:

Not Blocked

Block Drawdown By Grantee:

Not Blocked

National Objective:

Low/Mod: Benefit to low- and moderate-income persons/families

Activity Status:

Under Way

Project Title:

Local Buyout/Acquisition Program

Projected End Date:

12/31/2025

Project Draw Block Date by HUD:

08/18/2026 by Steven Edwards

Activity Draw Block Date by HUD:

Total	Budget:
C	Marinahari

Grant Number	Total Budget	Most Impacted and Distressed Budget
B-17-DM-48-0001	\$ 5,054.21	\$ 0.00
B-18-DP-48-0001	\$ 0.00	\$ 0.00

Total: \$ 5,054.21 \$ 0.00

Other Funds: \$ 0.00

Total: \$ 5,054.21

Benefit Report Type:

Direct (Households)

Ancillary Activities

Projected Beneficiaries	Total	Low	Mod	Low/Mod%
# Renter Households				0.0
# Owner Households	1		1	100.00
# of Households	1		1	100.00



None

Responsible Organization Type Proposed Budget

Austin County Local Government \$ 5,054.21

Location Description:

Activities shall take place in Austin County. Zip Codes 77418, 77452, 77473, 77474, 77485,78931, 78933, 78944 and 78950.

Activity Description:

Environmental Reviews:

Austin County will provide a buyout program for residential dwellings affected by Hurricane Harvey. Assistance will be provided to homeowners who are located in a floodplain or reside in a repetitive flood area and who agree to relocate to outside the floodplain or a location of reduced flood risk. These activities will meet the urgent need national objective.

Environmental Assessment:	EXEMPT		

Activity Attributes: None



Grantee Activity Number: LBAP_SMID_LMH_20-066-003-

B966 GrimesCounty DPA

Activity Title: Buyout Program - Down-Payment Assistance

Activity Type:

Homeownership Assistance to low- and moderate-income

Project Number:

0007

Projected Start Date:

11/06/2019

Project Draw Block by HUD:

Not Blocked

Activity Draw Block by HUD:

Not Blocked

Block Drawdown By Grantee:

Not Blocked

National Objective:

Low/Mod: Benefit to low- and moderate-income persons/families

Activity Status:

Under Way

Project Title:

Local Buyout/Acquisition Program

Projected End Date:

06/30/2025

Project Draw Block Date by HUD:

08/18/2026 by Steven Edwards

Activity Draw Block Date by HUD:

Total Budget:

Grant Number Total Budget Most Impacted and Distressed Budget

B-17-DM-48-0001 \$ 140,386.44 \$ 0.00
B-18-DP-48-0001 \$ 0.00 \$ 0.00

Total: \$ 140,386.44 \$ 0.00

Other Funds: \$ 0.00

Total: \$ 140,386.44

Benefit Report Type:

Direct (Households)

Ancillary Activities

None

 Projected Beneficiaries
 Total
 Low
 Mod
 Low/Mod%

 # Owner Households
 6
 6
 100.00

 # of Households
 6
 6
 100.00

Projected Accomplishments
of Singlefamily Units
6



of Housing Units 6

Proposed budgets for organizations carrying out Activity:

Responsible Organization Organization Type Proposed Budget

Grimes County Local Government \$140,386.44

Location Description:

Activities shall take place in Grimes County. Zip Codes 77363, 77381, 77484, 77830, 77831, 77861, 77868, 77873, 77875 and 77876.

Activity Description:

Grimes County will provide a buyout program for residential dwellings affected by Hurricane Harvey. Assistance will be provided to homeowners who are located in a floodplain or reside in a repetitive flood area and who agree to relocate to outside the floodplain or a location of reduced flood risk. These activities will meet low to moderate income national objective.

Environmental Assessment: EXEMPT

Environmental Reviews: None

Activity Attributes: None



Grantee Activity Number: LBAP_SMID_LMH_20-066-003-

B966 GrimesCounty RA

Activity Title: Buyout Program - Relocation Assistance

Activity Type:

Relocation payments and assistance

Project Number:

0007

Projected Start Date:

11/06/2019

Project Draw Block by HUD:

Not Blocked

Activity Draw Block by HUD:

Not Blocked

Block Drawdown By Grantee:

Not Blocked

National Objective:

Low/Mod: Benefit to low- and moderate-income persons/families

Activity Status:

Under Way

Project Title:

Local Buyout/Acquisition Program

Projected End Date:

06/30/2025

Project Draw Block Date by HUD:

08/18/2026 by Steven Edwards

Activity Draw Block Date by HUD:

Total Budget:

Grant Number Total Budget Most Impacted and Distressed Budget

B-17-DM-48-0001 \$ 130,103.58 \$ 0.00
B-18-DP-48-0001 \$ 0.00 \$ 0.00

Total: \$ 130,103.58 \$ 0.00

Other Funds: \$ 0.00

Total: \$ 130,103.58

Benefit Report Type:

Direct (Households)

Ancillary Activities

Projected Beneficiaries	Total	Low	Mod	Low/Mod%
# Owner Households	6		6	100.00
# of Households	6		6	100.00



Grimes County Local Government \$130,103.58

Location Description:

Activities shall take place in Grimes County. Zip Codes 77363, 77381, 77484, 77830, 77831, 77861, 77868, 77873, 77875 and 77876.

Activity Description:

Activity Attributes:

Grimes County will provide a buyout program for residential dwellings affected by Hurricane Harvey. Assistance will be provided to homeowners who are located in a floodplain or reside in a repetitive flood area and who agree to relocate to outside the floodplain or a location of reduced flood risk. These activities will meet low to moderate income national objective.

Environmental Assessment:	EXEMPT	
Environmental Reviews:	None	

None



Grantee Activity Number: LBAP_SMID_LMH_20-066-011-

C074 WallerCounty RA

Activity Title: Buyout Program - Relocation Assistance

Activity Type:

Relocation payments and assistance

Project Number:

0007

Projected Start Date:

11/20/2019

Project Draw Block by HUD:

Not Blocked

Activity Draw Block by HUD:

Not Blocked

Block Drawdown By Grantee:

Not Blocked

National Objective:

Low/Mod: Benefit to low- and moderate-income persons/families

Activity Status:

Under Way

Project Title:

Local Buyout/Acquisition Program

Projected End Date:

06/30/2025

Project Draw Block Date by HUD:

08/18/2026 by Steven Edwards

Activity Draw Block Date by HUD:

Total Budget:

Grant Number Total Budget Most Impacted and Distressed Budget

B-17-DM-48-0001 \$ 15,000.00 \$ 0.00 B-18-DP-48-0001 \$ 0.00 \$ 0.00 Total: **\$ 15,000.00 \$ 0.00**

Other Funds: \$ 0.00

Total: \$ 15,000.00

Benefit Report Type:

Direct (Households)

Ancillary Activities

Projected Beneficiaries	Total	Low	Mod	Low/Mod%
# Renter Households				0.0
# Owner Households	2		2	100.00
# of Households	2		2	100.00



Responsible Organization Organization Type Proposed Budget

Waller County Unknown \$15,000.00

Location Description:

Activities shall take place in Waller County. Zip Codes 77355, 77423, 77445, 77446, 77447, 77466, 77484 and 77493.

Activity Description:

Waller County will provide a buyout program for residential dwellings affected by Hurricane Harvey. Assistance will be provided to homeowners who are located in a floodplain or reside in a repetitive flood area and who agree to relocate to outside the floodplain or a location of reduced flood risk. These activities will meet low to moderate income national objective.

Environmental Reviews:	None
Activity Attributes:	lone
Activity Supporting Documents:	None



Grantee Activity Number: LBAP_SMID_LMH_20-066-012-

C094 CaldwellCounty

Activity Title: Buyout Program - Relocation Assistance

Activity Type:

Relocation payments and assistance

Project Number:

0007

Projected Start Date:

11/22/2019

Project Draw Block by HUD:

Not Blocked

Activity Draw Block by HUD:

Not Blocked

Block Drawdown By Grantee:

Not Blocked

National Objective:

Low/Mod: Benefit to low- and moderate-income persons/families

Activity Status:

Under Way

Project Title:

Local Buyout/Acquisition Program

Projected End Date:

05/31/2024

Project Draw Block Date by HUD:

08/18/2026 by Steven Edwards

Activity Draw Block Date by HUD:

Total B	udget:
---------	--------

rotar budget.		
Grant Number	Total Budget	Most Impacted and Distressed Budget
B-17-DM-48-0001	\$ 45.75	\$ 0.00
B-18-DP-48-0001	\$ 0.00	\$ 0.00
<u>Total:</u>	<u>\$ 45.75</u>	<u>\$ 0.00</u>
Other Funds:	\$ 0.00	
Total:	\$ 45.75	

Benefit Report Type:

Direct (Households)

Ancillary Activities

Projected Beneficiaries	Total	Low	Mod	Low/Mod%
# Owner Households	5		5	100.00
# of Households	5		5	100.00



Responsible Organization

Organization Type

Proposed Budget

Caldwell, County of

Local Government

\$ 45.75

Location Description:

Activities shall take place in Caldwell County. Zip Codes 78610, 78616, 78622, 78632, 78640, 78644, 78648, 78655, 78656, 78611, 78662 and 78953.

Activity Description:

Caldwell County will provide a buyout program for residential dwellings affected by Hurricane Harvey. Assistance will be provided to homeowners who are located in a floodplain or reside in a repetitive flood area and who agree to relocate to outside the floodplain or a location of reduced flood risk. These activities will meet low to moderate income national objective.

Environmental Assessment: EXEMPT

Environmental Reviews: None

Activity Attributes: None



Grantee Activity Number: LBAP_SMID_LMH_20-066-016-

C112 TylerCounty DPA

Activity Title: Buyout Program - Downpayment Assistance

Activity Type:

Homeownership Assistance to low- and moderate-income

Project Number:

0007

Projected Start Date:

11/26/2019

Project Draw Block by HUD:

Not Blocked

Activity Draw Block by HUD:

Not Blocked

Block Drawdown By Grantee:

Not Blocked

National Objective:

Low/Mod: Benefit to low- and moderate-income persons/families

Activity Status:

Under Way

Project Title:

Local Buyout/Acquisition Program

Projected End Date:

02/28/2025

Project Draw Block Date by HUD:

08/18/2026 by Steven Edwards

Activity Draw Block Date by HUD:

Total Budget:

Grant Number Total Budget Most Impacted and Distressed Budget

B-17-DM-48-0001 \$ 70,000.00 \$ 0.00
B-18-DP-48-0001 \$ 0.00 \$ 0.00
Total: \$ 70,000.00 \$ 0.00

Other Funds: \$ 0.00

Total: \$ 70,000.00

Benefit Report Type:

Direct (Households)

Ancillary Activities

None

Projected BeneficiariesTotalLowModLow/Mod%# Owner Households22100.00# of Households22100.00

Projected Accomplishments
of Singlefamily Units
2



of Multifamily Units

of Housing Units 2

Proposed budgets for organizations carrying out Activity:

Responsible Organization Organization Type Proposed Budget

Tyler County Unknown \$70,000.00

Location Description:

Activities shall take place in Tyler County. Zip Codes 75936, 75938, 75942, 75979, 77616, 77624, 77656, 77660, 77663 and 77664.

Activity Description:

Tyler County will provide a buyout program for residential dwellings affected by Hurricane Harvey. Assistance will be provided to homeowners who are located in a floodplain or reside in a repetitive flood area and who agree to relocate to outside the floodplain or a location of reduced flood risk. These activities will meet the low/moderate income national objective.

Environmental Assessment: EXEMPT

Environmental Reviews: None

Activity Attributes: None



Grantee Activity Number: LBAP_SMID_LMH_20-066-016-

C112_TylerCounty_RA

Activity Title: Relocation Assistance

Activity Type:

Relocation payments and assistance

Project Number:

0007

Projected Start Date:

11/26/2019

Project Draw Block by HUD:

Not Blocked

Activity Draw Block by HUD:

Not Blocked

Block Drawdown By Grantee:

Not Blocked

National Objective:

Low/Mod: Benefit to low- and moderate-income persons/families

Activity Status:

Under Way

Project Title:

Local Buyout/Acquisition Program

Projected End Date:

02/28/2025

Project Draw Block Date by HUD:

08/18/2026 by Steven Edwards

Activity Draw Block Date by HUD:

Total Budget:

Grant Number Total Budget Most Impacted and Distressed Budget

B-17-DM-48-0001 \$ 10,000.00 \$ 10,000.00 B-18-DP-48-0001 \$ 0.00 \$ 0.00

Total: **\$ 10,000.00 \$ 10,000.00**

Other Funds: \$ 0.00

Total: \$ 10,000.00

Benefit Report Type:

Direct (Households)

Ancillary Activities

Projected Beneficiaries	Total	Low	Mod	Low/Mod%
# Renter Households				0.0
# Owner Households	2		2	100.00
# of Households	2		2	100.00



Tyler County Unknown \$10,000.00

Location Description:

Activities shall take place in Tyler County. Zip Codes 75936, 75938, 75942, 75979, 77616, 77624, 77656, 77660, 77663 and 77664.

Activity Description:

Tyler County will provide a buyout program for residential dwellings affected by Hurricane Harvey. Assistance will be provided to homeowners who are located in a floodplain or reside in a repetitive flood area and who agree to relocate to outside the floodplain or a location of reduced flood risk. These activities will meet the low/moderate income national objective.

Environmental Assessment: EXEMPT

Environmental Reviews: None

Activity Attributes: None



Grantee Activity Number: LBAP_SMID_LMH_20-066-027-

C220 GoliadCounty RA

Activity Title: Buyout Program - Relocation Assistance

Activity Type:

Relocation payments and assistance

Project Number:

0007

Projected Start Date:

01/23/2020

Project Draw Block by HUD:

Not Blocked

Activity Draw Block by HUD:

Not Blocked

Block Drawdown By Grantee:

Not Blocked

National Objective:

Low/Mod: Benefit to low- and moderate-income persons/families

Activity Status:

Under Way

Project Title:

Local Buyout/Acquisition Program

Projected End Date:

05/31/2024

Project Draw Block Date by HUD:

08/18/2026 by Steven Edwards

Activity Draw Block Date by HUD:

Total Budget:

Grant Number Total Budget Most Impacted and Distressed Budget

B-17-DM-48-0001 \$ 79.35 \$ 0.00 B-18-DP-48-0001 \$ 0.00 \$ 0.00 Total: **\$ 79.35 \$ 0.00**

Other Funds: \$ 0.00

Total: \$ 79.35

Benefit Report Type:

Direct (Households)

Ancillary Activities

Projected Beneficiaries	Total	Low	Mod	Low/Mod%
# Owner Households	5		5	100.00
# of Households	5		5	100.00



Responsible Organization

Organization Type

Proposed Budget

Goliad, County of

Local Government

\$ 79.35

Location Description:

Activities shall take place in Goliad County. Zip Codes 77905, 77960, 77963, 77993 and 78107.

Activity Description:

Goliad County will provide a buyout program for residential dwellings affected by Hurricane Harvey. Assistance will be provided to homeowners who are located in a floodplain or reside in a repetitive flood area and who agree to relocate to outside the floodplain or a location of reduced flood risk. These activities will meet low to moderate income national objective.

Environmental Assessment: EXEMPT

Environmental Reviews: None

Activity Attributes: None



Grantee Activity Number: LBAP_SMID_LMH_20-066-028-

C222 BastropCounty RA

Activity Title: Buyout Program - Relocation Assistance

Activity Type:

Relocation payments and assistance

Project Number:

0007

Projected Start Date:

02/05/2020

Project Draw Block by HUD:

Not Blocked

Activity Draw Block by HUD:

Not Blocked

Block Drawdown By Grantee:

Not Blocked

National Objective:

Low/Mod: Benefit to low- and moderate-income persons/families

Activity Status:

Under Way

Project Title:

Local Buyout/Acquisition Program

Projected End Date:

12/31/2024

Project Draw Block Date by HUD:

08/18/2026 by Steven Edwards

Activity Draw Block Date by HUD:

Total Budget:

Grant Number Total Budget Most Impacted and Distressed Budget

B-17-DM-48-0001 \$ 10,010.13 \$ 0.00 B-18-DP-48-0001 \$ 0.00 \$ 0.00 Total: **\$ 10,010.13 \$ 0.00**

Other Funds: \$ 0.00

Total: \$ 10,010.13

Benefit Report Type:

Direct (Households)

Ancillary Activities

Projected Beneficiaries	Total	Low	Mod	Low/Mod%
# Renter Households				0.0
# Owner Households	2		2	100.00
# of Households	2		2	100.00



Responsible Organization

Organization Type

Proposed Budget

Bastrop County

Local Government

\$ 10,010.13

Location Description:

Activities shall take place in Bastrop County. Zip Codes 78602, 78612, 78616, 78617, 78621, 78650, 78653, 78659, 78662, 78941, 78953 and 78957.

Activity Description:

Bastrop County will provide a buyout program for residential dwellings affected by Hurricane Harvey. Assistance will be provided to homeowners who are located in a floodplain or reside in a repetitive flood area and who agree to relocate to outside the floodplain or a location of reduced flood risk. These activities will meet low to moderate income national objective.

Environmental Assessment	: EXEMPT		
Environmental Reviews:	None		
Activity Attributes:	None		
Activity Supporting Documents:		None	



Grantee Activity Number: LBAP_SMID_LMH_20-066-032-

C226 KarnesCounty

Activity Title: Buyout Program - Relocation Assistance

Activity Type:

Relocation payments and assistance

Project Number:

0007

Projected Start Date:

02/14/2020

Project Draw Block by HUD:

Not Blocked

Activity Draw Block by HUD:

Not Blocked

Block Drawdown By Grantee:

Not Blocked

National Objective:

Low/Mod: Benefit to low- and moderate-income persons/families

Activity Status:

Under Way

Project Title:

Local Buyout/Acquisition Program

Projected End Date:

05/31/2024

Project Draw Block Date by HUD:

08/18/2026 by Steven Edwards

Activity Draw Block Date by HUD:

Total Budget:

Grant Number Total Budget Most Impacted and Distressed Budget

B-17-DM-48-0001 \$ 103.90 \$ 0.00 B-18-DP-48-0001 \$ 0.00 \$ 0.00 Total: **\$ 103.90 \$ 0.00**

Other Funds: \$ 0.00

Total: \$ 103.90

Benefit Report Type:

Direct (Households)

Ancillary Activities

Projected Beneficiaries	Total	Low	Mod	Low/Mod%
# Owner Households	9		9	100.00
# of Households	9		9	100.00



Responsible Organization

Organization Type

Proposed Budget

Karnes, County of

Local Government

\$ 103.90

Location Description:

Activities shall take place in Karnes County. Zip Codes 78111, 78113, 78116 - 78119, 78144 and 78151.

Activity Description:

Karnes County will provide a buyout program for residential dwellings affected by Hurricane Harvey. Assistance will be provided to homeowners who are located in a floodplain or reside in a repetitive flood area and who agree to relocate to outside the floodplain or a location of reduced flood risk. These activities will meet low to moderate income national objective.

Environmental Assessment: EXEMPT

Environmental Reviews: None

Activity Attributes: None



Grantee Activity Number: LBAP SMID LMH 20-066-033-

C229 GonzalesCounty

Activity Title: Buyout Program - Relocation Assistance

Activity Type:

Relocation payments and assistance

Project Number:

0007

Projected Start Date:

02/05/2020

Project Draw Block by HUD:

Not Blocked

Activity Draw Block by HUD:

Not Blocked

Block Drawdown By Grantee:

Not Blocked

National Objective:

Low/Mod: Benefit to low- and moderate-income persons/families

Activity Status:

Under Way

Project Title:

Local Buyout/Acquisition Program

Projected End Date:

05/31/2024

Project Draw Block Date by HUD:

08/18/2026 by Steven Edwards

Activity Draw Block Date by HUD:

Total Budget:

Grant Number Total Budget Most Impacted and Distressed Budget

B-17-DM-48-0001 \$ 45.54 \$ 0.00 B-18-DP-48-0001 \$ 0.00 \$ 0.00 Total: \$ 45.54 \$ 0.00

Other Funds: \$ 0.00

Total: \$ 45.54

Benefit Report Type:

Direct (Households)

Ancillary Activities

Projected Beneficiaries	Total	Low	Mod	Low/Mod%
# Renter Households				0.0
# Owner Households	5		5	100.00
# of Households	5		5	100.00



Responsible OrganizationOrganization TypeProposed BudgetGonzales CountyLocal Government\$ 45.54

Location Description:

Activities shall take place in Gonzales County. Zip Codes 78122, 78140, 78159, 78604, 78614, 78629, 78632, 78658, 78677 and 78959.

Activity Description:

Gonzales County will provide an buyout program for residential dwellings affected by Hurricane Harvey. Assistance will be provided to homeowners who are located in a floodplain or reside in a repetitive flood area and who agree to relocate to outside the floodplain or a location of reduced flood risk. These activities will meet low to moderate income national objective.

Environmental Assessment	: EXEMPT		
Environmental Reviews:	None		
Activity Attributes:	None		
Activity Supporting Documents:		None	



Grantee Activity Number: LBAP_SMID_LMHI_20-066-011-

C074 WallerCounty

Activity Title: Buyout Program - Housing Incentives

Activity Type:

Housing incentives to encourage resettlement

Project Number:

0007

Projected Start Date:

11/20/2019

Project Draw Block by HUD:

Not Blocked

Activity Draw Block by HUD:

Not Blocked

Block Drawdown By Grantee:

Not Blocked

National Objective:

Low/Mod: Benefit to low- and moderate-income persons/families

Activity Status:

Under Way

Project Title:

Local Buyout/Acquisition Program

Projected End Date:

06/30/2025

Project Draw Block Date by HUD:

08/18/2026 by Steven Edwards

Activity Draw Block Date by HUD:

Total Budget:

Grant Number Total Budget Most Impacted and Distressed Budget

B-17-DM-48-0001 \$ 182,406.72 \$ 0.00
B-18-DP-48-0001 \$ 0.00 \$ 0.00

Total: \$ 182,406.72 \$ 0.00

Other Funds: \$ 0.00

Total: \$ 182,406.72

Benefit Report Type:

Direct (Households)

Ancillary Activities

None


Projected Beneficiaries	Total	Low	Mod	Low/Mod%
# Renter Households				0.0
# Owner Households	2		2	100.00
# of Households	2		2	100.00

Projected Accomplishments Total



# of Multifamily Units		
# of Housing Units	2	
Proposed budgets for organizations carrying o	out Activity:	
Responsible Organization	Organization Type	Proposed Budge
Waller County	Unknown	\$ 182,406.72
Location Description:		
Activities shall take place in Waller County. Zip Codes 77355, 774	423, 77445, 77446, 77447, 77466, 77484	and 77493.
Activity Description:		
Waller County will provide a buyout program for residential dwelling to homeowners who are located in a floodplain or reside in a reperfloodplain or a location of reduced flood risk. These activities will be a second to the contract of th	etitive flood area and who agree to reloca	te to outside the
Environmental Assessment: EXEMPT		

2



None

None



of Singlefamily Units

Environmental Reviews:

Activity Attributes:

Grantee Activity Number: LBAP SMID LMHI 20-066-016-

C112 TylerCounty

Activity Title: Buyout Program - Housing Incentives

Activity Type:

Housing incentives to encourage resettlement

Project Number:

0007

Projected Start Date:

11/26/2019

Project Draw Block by HUD:

Not Blocked

Activity Draw Block by HUD:

Not Blocked

Block Drawdown By Grantee:

Not Blocked

National Objective:

Low/Mod: Benefit to low- and moderate-income persons/families

Activity Status:

Under Way

Project Title:

Local Buyout/Acquisition Program

Projected End Date:

02/28/2025

Project Draw Block Date by HUD:

08/18/2026 by Steven Edwards

Activity Draw Block Date by HUD:

Total Budget:

Grant Number Total Budget Most Impacted and Distressed Budget

B-17-DM-48-0001 \$ 60,000.00 \$ 0.00
B-18-DP-48-0001 \$ 0.00 \$ 0.00
Total: \$ 60,000.00 \$ 0.00

Other Funds: \$ 0.00

Total: \$ 60,000.00

Benefit Report Type:

Direct (Households)

Ancillary Activities

None

Projected Beneficiaries	Total	Low	Mod	Low/Mod%
# Renter Households				0.0
# Owner Households	2		2	100.00
# of Households	2		2	100.00

Projected Accomplishments Total



# of Singlefamily Units		2	
# of Multifamily Units			
# of Housing Units		2	
Proposed budgets for organ	nizations carrying o	ut Activity:	
Responsible Organization		Organization Type	Proposed Budge
Tyler County		Unknown	\$ 60,000.00
Location Description:			
Activities shall take place in Tyler Cour 77664.	nty. Zip Codes 75936, 75938	3, 75942, 75979, 77616, 77624, 77656,	, 77660, 77663 and
Activity Description:			
Tyler County will provide a buyout prog homeowners who are located in a flood floodplain or a location of reduced flood	dplain or reside in a repetitive	e flood area and who agree to relocate	to outside the
Environmental Assessment	: EXEMPT		
Environmental Reviews:	None		
Activity Attributes:	None		

None

Grantee Activity Number: LBAP SMID LMI GranteeSupport[H5b] ACQ B

Grantee Support for Subrecipient SMID LMI Activity Title:

Acquisition - Buyout

Activity Type:

Acquisition - buyout of residential properties

Project Number:

0007

Projected Start Date:

08/25/2018

Project Draw Block by HUD:

Not Blocked

Activity Draw Block by HUD:

Not Blocked

Block Drawdown By Grantee:

Not Blocked

National Objective:

Low/Mod: Benefit to low- and moderate-income persons/families

Activity Status:

Under Way

Project Title:

Local Buyout/Acquisition Program

Projected End Date:

08/25/2026

Project Draw Block Date by HUD:

08/18/2026 by Steven Edwards

Activity Draw Block Date by HUD:

Total Budget:

Most Impacted and Distressed Budget Grant Number Total Budget

B-17-DM-48-0001 \$ 320,835.96 \$ 0.00 B-18-DP-48-0001 \$ 0.00 \$ 0.00

Total: \$ 320,835.96 \$ 0.00

Other Funds: \$ 0.00

Total: \$ 320,835.96

Benefit Report Type:

NA

Ancillary Activities



Activity Supporting Documents:

Responsible Organization
Texas General Land Office
State Agency
\$ 320,835.96

Location Description:

Activity Description:

Grantee Support for Subrecipient SMID Low- and Moderate-Income Acquisition - Buyout activities - see "Associated Activities" for full list of activities, beneficiaries, and accomplishments.

Environmental Assessment: EXEMPT

Environmental Reviews: None

Activity Attributes: None



Grantee Activity Number: LBAP_SMID_LMI_GranteeSupport[H5b]_DPA

Activity Title: Grantee Support for Subrecipient SMID LMI

Homeownership Assistance

Activity Type:

Homeownership Assistance to low- and moderate-income

Project Number:

0007

Projected Start Date:

08/25/2018

Project Draw Block by HUD:

Not Blocked

Activity Draw Block by HUD:

Not Blocked

Block Drawdown By Grantee:

Not Blocked

National Objective:

Low/Mod: Benefit to low- and moderate-income persons/families

Activity Status:

Under Way

Project Title:

Local Buyout/Acquisition Program

Projected End Date:

08/25/2026

Project Draw Block Date by HUD:

08/18/2026 by Steven Edwards

Activity Draw Block Date by HUD:

Total Budget:		
Grant Number	Total Budget	Most Impacted and Distressed Budget
B-17-DM-48-0001	\$ 0.00	\$ 0.00
B-18-DP-48-0001	\$ 0.00	\$ 0.00
<u>Total:</u>	<u>\$ 0.00</u>	<u>\$ 0.00</u>
Other Funds:	\$ 0.00	
Total:	\$ 0.00	

Benefit Report Type:

NA

Ancillary Activities



Activity Supporting Documents:

Responsible Organization
Texas General Land Office
State Agency
State



Grantee Activity Number: LBAP SMID LMI GranteeSupport[H5b] HI

Activity Title: Grantee Support for Subrecipient SMID LMI

Housing Incentives

Activity Type:

Housing incentives to encourage resettlement

Project Number:

0007

Projected Start Date:

08/25/2018

Project Draw Block by HUD:

Not Blocked

Activity Draw Block by HUD:

Not Blocked

Block Drawdown By Grantee:

Not Blocked

National Objective:

Low/Mod: Benefit to low- and moderate-income persons/families

Activity Status:

Under Way

Project Title:

Local Buyout/Acquisition Program

Projected End Date:

08/25/2026

Project Draw Block Date by HUD:

08/18/2026 by Steven Edwards

Activity Draw Block Date by HUD:

Total Budget:

Most Impacted and Distressed Budget Grant Number Total Budget

B-17-DM-48-0001 \$ 18,175.89 \$ 0.00 B-18-DP-48-0001 \$ 0.00 \$ 0.00 Total: \$ 18,175.89 \$ 0.00

Other Funds: \$ 0.00

Total: \$ 18,175.89

Benefit Report Type:

NA

Ancillary Activities



Activity Supporting Documents:

Responsible Organization
Texas General Land Office
State Agency
\$ 18,175.89

Location Description:

Activity Description:
Grantee Support for Subrecipient SMID Low- and Moderate-Income Incentives activities - see "Associated Activities" for full list of activities, beneficiaries, and accomplishments.

Environmental Assessment: EXEMPT

Environmental Reviews: None

Activity Attributes: None



Grantee Activity Number: LBAP_SMID_LMI_GranteeSupport[H5b]_RA

Activity Title: Grantee Support for Subrecipient SMID LMI

Relocation Assistance

Activity Type:

Relocation payments and assistance

Project Number:

0007

Projected Start Date:

08/25/2018

Project Draw Block by HUD:

Not Blocked

Activity Draw Block by HUD:

Not Blocked

Block Drawdown By Grantee:

Not Blocked

National Objective:

Low/Mod: Benefit to low- and moderate-income persons/families

Activity Status:

Under Way

Project Title:

Local Buyout/Acquisition Program

Projected End Date:

08/25/2026

Project Draw Block Date by HUD:

08/18/2026 by Steven Edwards

Activity Draw Block Date by HUD:

Total Budget:

Grant Number Total Budget Most Impacted and Distressed Budget

\$ 0.00

B-17-DM-48-0001 \$ 145,834.53 \$ 0.00 B-18-DP-48-0001 \$ 0.00 \$ 0.00

\$ 145,834.53

Other Funds: \$ 0.00

Total: \$ 145,834.53

Benefit Report Type:

NA

Total:

Ancillary Activities



Responsible OrganizationOrganization TypeProposed BudgetTexas General Land OfficeState Agency\$ 145,834.53

Location Description:

Activity Description:

Grantee Support for Subrecipient SMID Low- and Moderate-Income Relocation Assistance activities - see "Associated Activities" for full list of activities, beneficiaries, and accomplishments.

Environmental Assessment: EXEMPT

Environmental Reviews: None

Activity Attributes: None



Grantee Activity Number: LBAP_SMID_UN_20-066-002-

B957 AustinCounty

Activity Title: Buyout Program

Activity Type:

Acquisition - buyout of residential properties

Project Number:

0007

Projected Start Date:

11/04/2019

Project Draw Block by HUD:

Not Blocked

Activity Draw Block by HUD:

Not Blocked

Block Drawdown By Grantee:

Not Blocked

National Objective:

Urgent Need: A community development need having a particular urgency because existing conditions pose a serious and immediate

threat to the health and welfare of the community

Activity Status:

Under Way

Project Title:

Local Buyout/Acquisition Program

Projected End Date:

12/31/2025

Project Draw Block Date by HUD:

08/18/2026 by Steven Edwards

Activity Draw Block Date by HUD:

Total Budget:

Grant Number Total Budget Most Impacted and Distressed Budget

B-17-DM-48-0001 \$ 460,388.48 \$ 0.00
B-18-DP-48-0001 \$ 0.00 \$ 0.00

Total: \$ 460,388.48 \$ 0.00

Other Funds: \$ 0.00

Total: \$ 460,388.48

Benefit Report Type:

Direct (Households)

Ancillary Activities

Projected Beneficiaries	Total	Low	Mod	Low/Mod%
# Renter Households				0.0
# Owner Households	2			0.00
# of Households	2			0.00



Projected Accomplishments Total # of Singlefamily Units 2 # of Multifamily Units # of Housing Units 2 Activity funds eligible for DREF (Ike Only) Total acquisition compensation to owners # of Parcels acquired voluntarily # of Parcels acquired by admin settlement # of Parcels acquired by condemnation # of Properties Proposed budgets for organizations carrying out Activity: **Responsible Organization Organization Type Proposed Budget Austin County** Local Government \$ 460,388.48 **Location Description:** Activities shall take place in Austin County. Zip Codes 77418, 77452, 77473, 77474, 77485, 78931, 78933, 78944 and 78950. **Activity Description:** Austin County will provide a buyout program for residential dwellings affected by Hurricane Harvey. Assistance will be provided to homeowners who are located in a floodplain or reside in a repetitive flood area and who agree to relocate to outside the floodplain or a location of reduced flood risk. These activities will meet the urgent need national objective. **Environmental Assessment: UNDERWAY**

Environmental Reviews: None

Activity Attributes: None



Grantee Activity Number: LBAP SMID UN 20-066-002-

B957 AustinCounty RA

Activity Title: Buyout Program - Relocation Assistance

Activity Type:

Relocation payments and assistance

Project Number:

0007

Projected Start Date:

11/04/2019

Project Draw Block by HUD:

Not Blocked

Activity Draw Block by HUD:

Not Blocked

Block Drawdown By Grantee:

Not Blocked

National Objective:

Urgent Need: A community development need having a particular urgency because existing conditions pose a serious and immediate

threat to the health and welfare of the community

Activity Status:

Under Way

Project Title:

Local Buyout/Acquisition Program

Projected End Date:

12/31/2025

Project Draw Block Date by HUD:

08/18/2026 by Steven Edwards

Activity Draw Block Date by HUD:

Total Budget:

Grant Number Total Budget Most Impacted and Distressed Budget

B-17-DM-48-0001 \$ 5,003.66 \$ 0.00 B-18-DP-48-0001 \$ 0.00 \$ 0.00 \$ 5,003.66 Total: \$ 0.00

Other Funds: \$ 0.00

Total: \$5,003.66

Benefit Report Type:

Direct (Households)

Ancillary Activities

Responsible Organization	Grant Number	Activity Type	Project #	RLF	Activity #	Activity Title	PIA Name	Primary
Karnes, County of	P-17-TX-48- HIM1	Relocation payments and assistance	0007		LBAP_SMID_UN_2 0-066-032- C226_KarnesCount y_RA	- Relocation		
Goliad, County of	P-17-TX-48- HIM1	Relocation payments and assistance	0007		LBAP_SMID_UN_2 0-066-027- C220_GoliadCounty _RA	- Relocation		



Responsible Organization	Grant Number	Activity Type	Project #	RLF	Activity #	Activity Title	PIA Name	Primary
Gonzales County	P-17-TX-48- HIM1	Relocation payments and assistance	0007		LBAP_SMID_UN_2 0-066-033- C229_GonzalesCou nty_RA	- Relocation		
Waller County	P-17-TX-48- HIM1	Relocation payments and assistance	0007		LBAP_SMID_UN_2 0-066-011- C074_WallerCounty _RA	- Relocation		
Texas General Land Office	P-17-TX-48- HIM1	Relocation payments and assistance	0007		LBAP_SMID_UN_G ranteeSupport[H5b] _RA			Y

Projected Beneficiaries	Total	Low	Mod	Low/Mod%
# Renter Households				0.0
# Owner Households	1			0.00
# of Households	1			0.00

Responsible Organization Organization Type Proposed Budget

Austin County Local Government \$ 5,003.66

Location Description:

Activities shall take place in Austin County. Zip Codes 77418, 77452, 77473, 77474, 77485,78931, 78933, 78944 and 78950.

Activity Description:

Austin County will provide a buyout program for residential dwellings affected by Hurricane Harvey. Assistance will be provided to homeowners who are located in a floodplain or reside in a repetitive flood area and who agree to relocate to outside the floodplain or a location of reduced flood risk. These activities will meet the urgent need national objective.

Environmental Assessment: EXEMPT

Environmental Reviews: None

Activity Attributes: None



Grantee Activity Number: LBAP SMID UN 20-066-011-

C074 WallerCounty

Activity Title: Buyout Program

Activity Type:

Acquisition - buyout of residential properties

Project Number:

0007

Projected Start Date:

11/20/2019

Project Draw Block by HUD:

Not Blocked

Activity Draw Block by HUD:

Not Blocked

Block Drawdown By Grantee:

Not Blocked

National Objective:

Urgent Need: A community development need having a particular urgency because existing conditions pose a serious and immediate

threat to the health and welfare of the community

Activity Status:

Under Way

Project Title:

Local Buyout/Acquisition Program

Projected End Date:

06/30/2025

Project Draw Block Date by HUD:

08/18/2026 by Steven Edwards

Activity Draw Block Date by HUD:

Total Budget:

Grant Number Total Budget Most Impacted and Distressed Budget

B-17-DM-48-0001 \$ 600,660.32 \$ 0.00 B-18-DP-48-0001 \$ 0.00 \$ 0.00 \$ 600,660.32 Total: \$ 0.00

Other Funds: \$ 0.00

Total: \$ 600,660.32

Benefit Report Type:

Direct (Households)

Ancillary Activities

Projected Beneficiaries	Total	Low	Mod	Low/Mod%
# Renter Households				0.0
# Owner Households	2			0.00
# of Households	2			0.00



Projected Accomplishments Total # of Singlefamily Units 2 # of Multifamily Units # of Housing Units 2 Activity funds eligible for DREF (Ike Only) Total acquisition compensation to owners # of Parcels acquired voluntarily # of Parcels acquired by admin settlement # of Parcels acquired by condemnation # of Properties Proposed budgets for organizations carrying out Activity: **Responsible Organization Organization Type Proposed Budget** Waller County Unknown \$600,660.32 **Location Description:** Activities shall take place in Waller County. Zip Codes 77355, 77423, 77445, 77446, 77447, 77466, 77484 and 77493. **Activity Description:** Waller County will provide a buyout program for residential dwellings affected by Hurricane Harvey. Assistance will be provided to homeowners who are located in a floodplain or reside in a repetitive flood area and who agree to relocate to outside the floodplain or a location of reduced flood risk. These activities will meet the urgent need national objective. **Environmental Assessment: UNDERWAY Environmental Reviews:** None



Activity Attributes:

Activity Supporting Documents:

None

Grantee Activity Number: LBAP SMID UN 20-066-011-

C074_WallerCounty_RA

Activity Title: Buyout Program - Relocation Assistance

Activity Type:

Relocation payments and assistance

Project Number:

0007

Projected Start Date:

11/20/2019

Project Draw Block by HUD:

Not Blocked

Activity Draw Block by HUD:

Not Blocked

Block Drawdown By Grantee:

Not Blocked

National Objective:

Urgent Need: A community development need having a particular urgency because existing conditions pose a serious and immediate

threat to the health and welfare of the community

Activity Status:

Under Way

Project Title:

Local Buyout/Acquisition Program

Projected End Date:

06/30/2025

Project Draw Block Date by HUD:

08/18/2026 by Steven Edwards

Activity Draw Block Date by HUD:

Total Budget:

Grant Number Total Budget Most Impacted and Distressed Budget

B-17-DM-48-0001 \$ 10,028.48 \$ 0.00 B-18-DP-48-0001 \$ 0.00 \$ 0.00 \$ 10,028.48 Total: \$ 0.00

Other Funds: \$ 0.00

Total: \$ 10,028.48

Benefit Report Type:

Direct (Households)

Ancillary Activities

Responsible Organization	Grant Number	Activity Type	Project #	RLF	Activity #	Activity Title	PIA Name	Primary
Karnes, County of	P-17-TX-48- HIM1	Relocation payments and assistance	0007		LBAP_SMID_UN_2 0-066-032- C226_KarnesCount y_RA	- Relocation		
Goliad, County of	P-17-TX-48- HIM1	Relocation payments and assistance	0007		LBAP_SMID_UN_2 0-066-027- C220_GoliadCounty _RA	- Relocation		



Responsible Organization	Grant Number	Activity Type	Project #	RLF	Activity #	Activity Title	PIA Name	Primary
Gonzales County	P-17-TX-48- HIM1	Relocation payments and assistance	0007		LBAP_SMID_UN_2 0-066-033- C229_GonzalesCou nty_RA	- Relocation		
Austin County	P-17-TX-48- HIM1	Relocation payments and assistance	0007		LBAP_SMID_UN_2 0-066-002- B957_AustinCounty _RA	- Relocation		
Texas General Land Office	P-17-TX-48- HIM1	Relocation payments and assistance	0007		LBAP_SMID_UN_G ranteeSupport[H5b] _RA			Y

Projected Beneficiaries	Total	Low	Mod	Low/Mod%
# Renter Households				0.0
# Owner Households	2			0.00
# of Households	2			0.00

Responsible OrganizationOrganization TypeProposed BudgetWaller CountyUnknown\$ 10,028.48

Location Description:

Activities shall take place in Waller County. Zip Codes 77355, 77423, 77445, 77446, 77447, 77466, 77484 and 77493.

Activity Description:

Waller County will provide a buyout program for residential dwellings affected by Hurricane Harvey. Assistance will be provided to homeowners who are located in a floodplain or reside in a repetitive flood area and who agree to relocate to outside the floodplain or a location of reduced flood risk. These activities will meet the urgent need national objective.

Environmental Assessment: EXEMPT

Environmental Reviews: None

Activity Attributes: None



Grantee Activity Number: LBAP SMID UN 20-066-016-

C112 TylerCounty

Activity Title: Buyout Program

Activity Type:

Acquisition - buyout of residential properties

Project Number:

0007

Projected Start Date:

11/26/2019

Project Draw Block by HUD:

Not Blocked

Activity Draw Block by HUD:

Not Blocked

Block Drawdown By Grantee:

Not Blocked

National Objective:

Urgent Need: A community development need having a particular urgency because existing conditions pose a serious and immediate

threat to the health and welfare of the community

Activity Status:

Under Way

Project Title:

Local Buyout/Acquisition Program

Projected End Date:

02/28/2025

Project Draw Block Date by HUD:

08/18/2026 by Steven Edwards

Activity Draw Block Date by HUD:

Total Budget:

Grant Number Total Budget Most Impacted and Distressed Budget

B-17-DM-48-0001 \$ 19,209.26 \$ 0.00
B-18-DP-48-0001 \$ 0.00 \$ 0.00

Total: \$ 19,209.26 \$ 0.00

Other Funds: \$ 0.00

Total: \$ 19,209.26

Benefit Report Type:

Direct (Households)

Ancillary Activities

Projected Beneficiaries	Total	Low	Mod	Low/Mod%
# Renter Households				0.0
# Owner Households	1			0.00
# of Households	1			0.00



Projected Accomplishments Total # of Singlefamily Units 1 # of Multifamily Units # of Housing Units 1 Activity funds eligible for DREF (Ike Only) Total acquisition compensation to owners # of Parcels acquired voluntarily # of Parcels acquired by admin settlement # of Parcels acquired by condemnation # of Properties Proposed budgets for organizations carrying out Activity: **Responsible Organization Organization Type Proposed Budget** Tyler County Unknown \$ 19,209.26 **Location Description:** Activities shall take place in Tyler County. Zip Codes 75936, 75938, 75942, 75979, 77616, 77624, 77656, 77660, 77663 and 77664. **Activity Description:** Tyler County will provide a buyout program for residential dwellings affected by Hurricane Harvey. Assistance will be provided to homeowners who are located in a floodplain or reside in a repetitive flood area and who agree to relocate to outside the floodplain or a location of reduced flood risk. These activities will meet the urgent need national objective. **Environmental Assessment: UNDERWAY**

None

None



Environmental Reviews:

Activity Supporting Documents:

Activity Attributes:

Grantee Activity Number: LBAP_SMID_UN_20-066-026-

C215 MilamCounty

Activity Title: Buyout Program

Activity Type:

Acquisition - buyout of residential properties

Project Number:

0007

Projected Start Date:

02/05/2020

Project Draw Block by HUD:

Not Blocked

Activity Draw Block by HUD:

Not Blocked

Block Drawdown By Grantee:

Not Blocked

National Objective:

Urgent Need: A community development need having a particular urgency because existing conditions pose a serious and immediate

threat to the health and welfare of the community

Activity Status:

Completed

Project Title:

Local Buyout/Acquisition Program

Projected End Date:

02/28/2025

Project Draw Block Date by HUD:

08/18/2026 by Steven Edwards

Activity Draw Block Date by HUD:

Total Budget:

Grant Number Total Budget Most Impacted and Distressed Budget

B-17-DM-48-0001 \$ 16,169.09 \$ 0.00
B-18-DP-48-0001 \$ 0.00 \$ 0.00

Total: \$ 16,169.09 \$ 0.00

Other Funds: \$ 0.00

Total: \$ 16,169.09

Benefit Report Type:

Direct (Households)

Ancillary Activities

Projected Beneficiaries	Total	Low	Mod	Low/Mod%
# Renter Households				0.0
# Owner Households	3			0.00
# of Households	3			0.00



Projected Accomplishments Total # of Singlefamily Units 3 # of Multifamily Units # of Housing Units 3 Activity funds eligible for DREF (Ike Only) Total acquisition compensation to owners # of Parcels acquired voluntarily # of Parcels acquired by admin settlement # of Parcels acquired by condemnation # of Properties Proposed budgets for organizations carrying out Activity: **Responsible Organization Organization Type Proposed Budget** Milam County Unknown \$ 16,169.09 **Location Description:** Activities shall take place in Milam County. Zip Codes 76511, 76518, 76519, 76520, 76523, 76556, 76557, 76567, 76577, 76578 and 77857. **Activity Description:** Milam County will provide a buyout program for residential dwellings affected by Hurricane Harvey. Assistance will be provided to homeowners who are located in a floodplain or reside in a repetitive flood area and who agree to relocate to outside the floodplain or a location of reduced flood risk. These activities will meet the urgent need national objective. **Environmental Assessment: UNDERWAY**

None

None



Environmental Reviews:

Activity Supporting Documents:

Activity Attributes:

Grantee Activity Number: LBAP_SMID_UN_20-066-027-

C220 GoliadCounty

Activity Title: Buyout Program

Activity Type:

Acquisition - buyout of residential properties

Project Number:

0007

Projected Start Date:

01/23/2020

Project Draw Block by HUD:

Not Blocked

Activity Draw Block by HUD:

Not Blocked

Block Drawdown By Grantee:

Not Blocked

National Objective:

Urgent Need: A community development need having a particular urgency because existing conditions pose a serious and immediate

threat to the health and welfare of the community

Activity Status:

Under Way

Project Title:

Local Buyout/Acquisition Program

Projected End Date:

05/31/2024

Project Draw Block Date by HUD:

08/18/2026 by Steven Edwards

Activity Draw Block Date by HUD:

Total Budget:

Grant Number Total Budget Most Impacted and Distressed Budget

B-17-DM-48-0001 \$ 5,035.18 \$ 0.00 B-18-DP-48-0001 \$ 0.00 \$ 0.00 Total: \$ 5,035.18 \$ 0.00

Other Funds: \$ 0.00

Total: \$ 5,035.18

Benefit Report Type:

Direct (Households)

Ancillary Activities

Projected Beneficiaries	Total	Low	Mod	Low/Mod%
# Renter Households				0.0
# Owner Households	1			0.00
# of Households	1			0.00



Projected Accomplishments
of Singlefamily Units

of Multifamily Units

1

Activity funds eligible for DREF (lke Only)

Total acquisition compensation to owners

of Parcels acquired voluntarily

of Parcels acquired by admin settlement

of Parcels acquired by condemnation

of Properties

of Housing Units

Proposed budgets for organizations carrying out Activity:

Responsible OrganizationOrganization TypeProposed BudgetGoliad, County ofLocal Government\$ 5,035.18

Location Description:

Activities shall take place in Goliad County. Zip Codes 77905, 77960, 77963, 77993 and 78107.

Activity Description:

Goliad County will provide a buyout program for residential dwellings affected by Hurricane Harvey. Assistance will be provided to homeowners who are located in a floodplain or reside in a repetitive flood area and who agree to relocate to outside the floodplain or a location of reduced flood risk. These activities will meet the urgent need national objective.

Environmental Assessment: UNDERWAY

Environmental Reviews: None

Activity Attributes: None



Grantee Activity Number: LBAP SMID UN 20-066-027-

C220 GoliadCounty RA

Activity Title: Buyout Program - Relocation Assistance

Activity Type:

Relocation payments and assistance

Project Number:

0007

Projected Start Date:

01/23/2020

Project Draw Block by HUD:

Not Blocked

Activity Draw Block by HUD:

Not Blocked

Block Drawdown By Grantee:

Not Blocked

National Objective:

Urgent Need: A community development need having a particular urgency because existing conditions pose a serious and immediate

threat to the health and welfare of the community

Activity Status:

Under Way

Project Title:

Local Buyout/Acquisition Program

Projected End Date:

05/31/2024

Project Draw Block Date by HUD:

08/18/2026 by Steven Edwards

Activity Draw Block Date by HUD:

Total Budget:

- · · · J -		
Grant Number	Total Budget	Most Impacted and Distressed Budget
B-17-DM-48-0001	\$ 16.67	\$ 0.00
B-18-DP-48-0001	\$ 0.00	\$ 0.00
<u>Total:</u>	<u>\$ 16.67</u>	<u>\$ 0.00</u>
Other Funds:	\$ 0.00	
Total:	\$ 16.67	

Benefit Report Type:

Direct (Households)

Ancillary Activities

Responsible Organization	Grant Number	Activity Type	Project #	RLF	Activity #	Activity Title	PIA Name	Primary
Karnes, County of	P-17-TX-48- HIM1	Relocation payments and assistance	0007		LBAP_SMID_UN_2 0-066-032- C226_KarnesCount y_RA	- Relocation		
Gonzales County	P-17-TX-48- HIM1	Relocation payments and assistance	0007		LBAP_SMID_UN_2 0-066-033- C229_GonzalesCou nty_RA	- Relocation		



Responsible Organization	Grant Number	Activity Type	Project #	RLF	Activity #	Activity Title	PIA Name	Primary
Austin County	P-17-TX-48- HIM1	Relocation payments and assistance	0007		LBAP_SMID_UN_2 0-066-002- B957_AustinCounty _RA	- Relocation		
Waller County	P-17-TX-48- HIM1	Relocation payments and assistance	0007		LBAP_SMID_UN_2 0-066-011- C074_WallerCounty _RA	- Relocation		
Texas General Land Office	P-17-TX-48- HIM1	Relocation payments and assistance	0007		LBAP_SMID_UN_G ranteeSupport[H5b] _RA			Y

Projected Beneficiaries	Total	Low	Mod	Low/Mod%
# Renter Households				0.0
# Owner Households	1			0.00
# of Households	1			0.00

Responsible Organization Organization Type Proposed Budget

Goliad, County of Local Government \$16.67

Location Description:

Activities shall take place in Goliad County. Zip Codes 77905, 77960, 77963, 77993 and 78107.

Activity Description:

Goliad County will provide a buyout program for residential dwellings affected by Hurricane Harvey. Assistance will be provided to homeowners who are located in a floodplain or reside in a repetitive flood area and who agree to relocate to outside the floodplain or a location of reduced flood risk. These activities will meet the urgent need national objective.

Environmental Assessment: EXEMPT

Environmental Reviews: None

Activity Attributes: None



Grantee Activity Number: LBAP SMID UN 20-066-028-

C222 BastropCounty

Activity Title: Buyout Program

Activity Type:

Acquisition - buyout of residential properties

Project Number:

0007

Projected Start Date:

02/05/2020

Project Draw Block by HUD:

Not Blocked

Activity Draw Block by HUD:

Not Blocked

Block Drawdown By Grantee:

Not Blocked

National Objective:

Urgent Need: A community development need having a particular urgency because existing conditions pose a serious and immediate

threat to the health and welfare of the community

Activity Status:

Under Way

Project Title:

Local Buyout/Acquisition Program

Projected End Date:

12/31/2024

Project Draw Block Date by HUD:

08/18/2026 by Steven Edwards

Activity Draw Block Date by HUD:

Total Budget:

Grant Number Total Budget Most Impacted and Distressed Budget

B-17-DM-48-0001 \$ 7,261.55 \$ 0.00
B-18-DP-48-0001 \$ 0.00 \$ 0.00

Total: \$ 7,261.55 \$ 0.00

Other Funds: \$ 0.00

Total: \$ 7,261.55

Benefit Report Type:

Direct (Households)

Ancillary Activities

Projected Beneficiaries	Total	Low	Mod	Low/Mod%
# Renter Households				0.0
# Owner Households				0.0
# of Households				0.0



Projected Accomplishments

of Singlefamily Units

of Multifamily Units

of Housing Units

Activity funds eligible for DREF (Ike Only)

Total acquisition compensation to owners

of Parcels acquired voluntarily

of Parcels acquired by admin settlement

of Parcels acquired by condemnation

of Properties

Proposed budgets for organizations carrying out Activity:

Responsible Organization

Organization Type

Total

Proposed Budget

Bastrop County

Local Government \$ 7,261.55

Location Description:

Activities shall take place in Bastrop County. Zip Codes 78602, 78612, 78616, 78617, 78621, 78650, 78653, 78659, 78662, 78941, 78953 and 78957.

Activity Description:

Bastrop County will provide a buyout program for residential dwellings affected by Hurricane Harvey. Assistance will be provided to homeowners who are located in a floodplain or reside in a repetitive flood area and who agree to relocate to outside the floodplain or a location of reduced flood risk. These activities will meet the urgent need national objective.

Environmental Assessment: UNDERWAY

Environmental Reviews: None

Activity Attributes: None



Grantee Activity Number: LBAP_SMID_UN_20-066-032-

C226 KarnesCounty

Activity Title: Buyout Program

Activity Type:

Acquisition - buyout of residential properties

Project Number:

0007

Projected Start Date:

02/14/2020

Project Draw Block by HUD:

Not Blocked

Activity Draw Block by HUD:

Not Blocked

Block Drawdown By Grantee:

Not Blocked

National Objective:

Urgent Need: A community development need having a particular urgency because existing conditions pose a serious and immediate

threat to the health and welfare of the community

Activity Status:

Under Way

Project Title:

Local Buyout/Acquisition Program

Projected End Date:

05/31/2024

Project Draw Block Date by HUD:

08/18/2026 by Steven Edwards

Activity Draw Block Date by HUD:

Total Budget:

Grant Number Total Budget Most Impacted and Distressed Budget

B-17-DM-48-0001 \$ 8,214.76 \$ 0.00
B-18-DP-48-0001 \$ 0.00 \$ 0.00

Total: \$ 8,214.76 \$ 0.00

Other Funds: \$ 0.00

Total: \$8,214.76

Benefit Report Type:

Direct (Households)

Ancillary Activities

Projected Beneficiaries	Total	Low	Mod	Low/Mod%
# Renter Households				0.0
# Owner Households	3			0.00
# of Households	3			0.00



Projected Accomplishments

of Singlefamily Units

3

of Multifamily Units

of Housing Units 3

Activity funds eligible for DREF (Ike Only)

Total acquisition compensation to owners

of Parcels acquired voluntarily

of Parcels acquired by admin settlement

of Parcels acquired by condemnation

of Properties

Proposed budgets for organizations carrying out Activity:

Responsible OrganizationOrganization TypeProposed BudgetKarnes, County ofLocal Government\$ 8,214.76

Location Description:

Activities shall take place in Karnes County. Zip Codes 78111, 78113, 78116 - 78119, 78144 and 78151.

Activity Description:

Karnes County will provide a buyout program for residential dwellings affected by Hurricane Harvey. Assistance will be provided to homeowners who are located in a floodplain or reside in a repetitive flood area and who agree to relocate to outside the floodplain or a location of reduced flood risk. These activities will meet the urgent need national objective.

Environmental Assessment: UNDERWAY

Environmental Reviews: None

Activity Attributes: None



Grantee Activity Number: LBAP_SMID_UN_20-066-032-

C226 KarnesCounty RA

Activity Title: Buyout Program - Relocation Assistance

Activity Type:

Relocation payments and assistance

Project Number:

0007

Projected Start Date:

02/14/2020

Project Draw Block by HUD:

Not Blocked

Activity Draw Block by HUD:

Not Blocked

Block Drawdown By Grantee:

Not Blocked

National Objective:

Urgent Need: A community development need having a particular urgency because existing conditions pose a serious and immediate

threat to the health and welfare of the community

Activity Status:

Under Way

Project Title:

Local Buyout/Acquisition Program

Projected End Date:

05/31/2024

Project Draw Block Date by HUD:

08/18/2026 by Steven Edwards

Activity Draw Block Date by HUD:

Total Budget:

•		
Grant Number	Total Budget	Most Impacted and Distressed Budget
B-17-DM-48-0001	\$ 35.30	\$ 0.00
B-18-DP-48-0001	\$ 0.00	\$ 0.00
<u>Total:</u>	<u>\$ 35.30</u>	<u>\$ 0.00</u>
Other Funds:	\$ 0.00	
Total:	\$ 35.30	

Benefit Report Type:

Direct (Households)

Ancillary Activities

Responsible Organization	Grant Number	Activity Type	Project #	RLF	Activity #	Activity Title	PIA Name	Primary
Goliad, County of	P-17-TX-48- HIM1	Relocation payments and assistance	0007		LBAP_SMID_UN_2 0-066-027- C220_GoliadCounty _RA	- Relocation		
Gonzales County	P-17-TX-48- HIM1	Relocation payments and assistance	0007		LBAP_SMID_UN_2 0-066-033- C229_GonzalesCou nty_RA	- Relocation		



Responsible Organization	Grant Number	Activity Type	Project #	RLF	Activity #	Activity Title	PIA Name	Primary
Austin County	P-17-TX-48- HIM1	Relocation payments and assistance	0007		LBAP_SMID_UN_2 0-066-002- B957_AustinCounty _RA	- Relocation		
Waller County	P-17-TX-48- HIM1	Relocation payments and assistance	0007		LBAP_SMID_UN_2 0-066-011- C074_WallerCounty _RA	- Relocation		
Texas General Land Office	P-17-TX-48- HIM1	Relocation payments and assistance	0007		LBAP_SMID_UN_G ranteeSupport[H5b] _RA	Grantee Support for Subrecipient SMID UN Relocation Assistance		Y

Projected Beneficiaries	Total	Low	Mod	Low/Mod%
# Renter Households				0.0
# Owner Households	3			0.00
# of Households	3			0.00

Responsible Organization Organization Type Proposed Budget

Karnes, County of Local Government \$ 35.30

Location Description:

Activities shall take place in Karnes County. Zip Codes 78111, 78113, 78116 - 78119, 78144 and 78151.

Activity Description:

Karnes County will provide a buyout program for residential dwellings affected by Hurricane Harvey. Assistance will be provided to homeowners who are located in a floodplain or reside in a repetitive flood area and who agree to relocate to outside the floodplain or a location of reduced flood risk. These activities will meet the urgent need national objective.

Environmental Assessment: EXEMPT

Environmental Reviews: None

Activity Attributes: None



Grantee Activity Number: LBAP_SMID_UN_20-066-033-

C229 Gonzales County

Activity Title: Buyout Program

Activity Type:

Acquisition - buyout of residential properties

Project Number:

0007

Projected Start Date:

02/05/2020

Project Draw Block by HUD:

Not Blocked

Activity Draw Block by HUD:

Not Blocked

Block Drawdown By Grantee:

Not Blocked

National Objective:

Urgent Need: A community development need having a particular urgency because existing conditions pose a serious and immediate

threat to the health and welfare of the community

Activity Status:

Under Way

Project Title:

Local Buyout/Acquisition Program

Projected End Date:

05/31/2024

Project Draw Block Date by HUD:

08/18/2026 by Steven Edwards

Activity Draw Block Date by HUD:

Total Budget:

Grant Number Total Budget Most Impacted and Distressed Budget

B-17-DM-48-0001 \$ 6,347.43 \$ 0.00 B-18-DP-48-0001 \$ 0.00 \$ 0.00 Total: \$ 6,347.43 \$ 0.00

Other Funds: \$ 0.00

Total: \$ 6,347.43

Benefit Report Type:

Direct (Households)

Ancillary Activities

Projected Beneficiaries	Total	Low	Mod	Low/Mod%
# Renter Households				0.0
# Owner Households	1			0.00
# of Households	1			0.00



Projected Accomplishments

of Singlefamily Units

of Multifamily Units

of Housing Units

Activity funds eligible for DREF (Ike Only)

Total acquisition compensation to owners

of Parcels acquired voluntarily

of Parcels acquired by admin settlement

Proposed budgets for organizations carrying out Activity:

Responsible Organization Organization Type Proposed Budget

Gonzales County Local Government \$ 6,347.43

Location Description:

of Parcels acquired by condemnation

of Properties

Activities shall take place in Gonzales County. Zip Codes 78122, 78140, 78159, 78604, 78614, 78629, 78632, 78658, 78677 and 78959.

Activity Description:

Gonzales County will provide an Buyout program for residential dwellings affected by Hurricane Harvey. Assistance will be provided to homeowners who are located in a floodplain or reside in a repetitive flood area and who agree to relocate to outside the floodplain or a location of reduced flood risk. These activities will meet the urgent need national objective.

Environmental Assessment: UNDERWAY

Environmental Reviews: None

Activity Attributes: None



Grantee Activity Number: LBAP SMID UN 20-066-033-

C229 Gonzales County RA

Activity Title: Buyout Program - Relocation Assistance

Activity Type:

Relocation payments and assistance

Project Number:

0007

Projected Start Date:

02/05/2020

Project Draw Block by HUD:

Not Blocked

Activity Draw Block by HUD:

Not Blocked

Block Drawdown By Grantee:

Not Blocked

National Objective:

Urgent Need: A community development need having a particular urgency because existing conditions pose a serious and immediate

threat to the health and welfare of the community

Activity Status:

Under Way

Project Title:

Local Buyout/Acquisition Program

Projected End Date:

05/31/2024

Project Draw Block Date by HUD:

08/18/2026 by Steven Edwards

Activity Draw Block Date by HUD:

Total Budget:

Grant Number	Total Budget	Most Impacted and Distressed Budget
B-17-DM-48-0001	\$ 9.91	\$ 0.00
B-18-DP-48-0001	\$ 0.00	\$ 0.00
<u>Total:</u>	<u>\$ 9.91</u>	<u>\$ 0.00</u>
Other Funds:	\$ 0.00	
Total:	\$ 9.91	

Benefit Report Type:

Direct (Households)

Ancillary Activities

Responsible Organization	Grant Number	Activity Type	Project #	RLF	Activity #	Activity Title	PIA Name	Primary
Karnes, County of	P-17-TX-48- HIM1	Relocation payments and assistance	0007		LBAP_SMID_UN_2 0-066-032- C226_KarnesCount y_RA	- Relocation		
Goliad, County of	P-17-TX-48- HIM1	Relocation payments and assistance	0007		LBAP_SMID_UN_2 0-066-027- C220_GoliadCounty _RA	- Relocation		



Responsible Organization	Grant Number	Activity Type	Project #	RLF	Activity #	Activity Title	PIA Name	Primary
Austin County	P-17-TX-48- HIM1	Relocation payments and assistance	0007		LBAP_SMID_UN_2 0-066-002- B957_AustinCounty _RA	- Relocation		
Waller County	P-17-TX-48- HIM1	Relocation payments and assistance	0007		LBAP_SMID_UN_2 0-066-011- C074_WallerCounty _RA	- Relocation		
Texas General Land Office	P-17-TX-48- HIM1	Relocation payments and assistance	0007		LBAP_SMID_UN_G ranteeSupport[H5b] _RA			Y

Projected Beneficiaries	Total	Low	Mod	Low/Mod%
# Renter Households				0.0
# Owner Households	1			0.00
# of Households	1			0.00

Responsible Organization Organization Type Proposed Budget

Gonzales County Local Government \$ 9.91

Location Description:

Activities shall take place in Gonzales County. Zip Codes 78122, 78140, 78159, 78604, 78614, 78629, 78632, 78658, 78677 and 78959.

Activity Description:

Gonzales County will provide an Buyout program for residential dwellings affected by Hurricane Harvey. Assistance will be provided to homeowners who are located in a floodplain or reside in a repetitive flood area and who agree to relocate to outside the floodplain or a location of reduced flood risk. These activities will meet the urgent need national objective.

Environmental Assessment: EXEMPT

Environmental Reviews: None

Activity Attributes: None



Grantee Activity Number: LBAP_SMID_UN_GranteeSupport[H5b]_ACQ_B

Activity Title: Grantee Support for Subrecipient SMID UN

Acquisition - Buyout

Activity Type:

Acquisition - buyout of residential properties

Project Number:

0007

Projected Start Date:

08/25/2018

Project Draw Block by HUD:

Not Blocked

Activity Draw Block by HUD:

Not Blocked

Block Drawdown By Grantee:

Not Blocked

National Objective:

Urgent Need: A community development need having a particular urgency because existing conditions pose a serious and immediate

threat to the health and welfare of the community

Activity Status:

Under Way

Project Title:

Local Buyout/Acquisition Program

Projected End Date:

08/25/2026

Project Draw Block Date by HUD:

08/18/2026 by Steven Edwards

Activity Draw Block Date by HUD:

Total Budget:

Grant Number Total Budget Most Impacted and Distressed Budget

B-17-DM-48-0001 \$ 189,584.88 \$ 0.00
B-18-DP-48-0001 \$ 0.00 \$ 0.00

Total: \$ 189,584.88 \$ 0.00

Other Funds: \$ 0.00

Total: \$ 189,584.88

Benefit Report Type:

NA

Ancillary Activities



Responsible Organization

Activity Supporting Documents:

Texas General Land Office State Agency \$ 189,584.88

Location Description:

Activity Description:

Grantee Support for Subrecipient SMID UN Acquisition - Buyout - see "Associated Activities" for full list of activities, beneficiaries, and accomplishments.

Environmental Assessment: EXEMPT

Environmental Reviews: None

Activity Attributes: None

Organization Type

Proposed Budget



Grantee Activity Number: LBAP SMID UN GranteeSupport[H5b] RA

Activity Title: Grantee Support for Subrecipient SMID UN

Relocation Assistance

Activity Type:

Relocation payments and assistance

Project Number:

0007

Projected Start Date:

08/25/2018

Project Draw Block by HUD:

Not Blocked

Activity Draw Block by HUD:

Not Blocked

Block Drawdown By Grantee:

Not Blocked

National Objective:

Urgent Need: A community development need having a particular urgency because existing conditions pose a serious and immediate threat to the health and welfare of the community

Under Way

Project Title:

Activity Status:

Local Buyout/Acquisition Program

Projected End Date:

08/25/2026

Project Draw Block Date by HUD:

08/18/2026 by Steven Edwards

Activity Draw Block Date by HUD:

Total Budget:

Grant Number Total Budget Most Impacted and Distressed Budget

B-17-DM-48-0001 \$ 43,750.36 \$ 0.00 B-18-DP-48-0001 \$ 0.00 \$ 0.00 Total: **\$ 43,750.36** \$ 0.00

Other Funds: \$ 0.00

Total: \$ 43,750,36

Benefit Report Type:

NA

Ancillary Activities

Responsible Organization	Grant Number	Activity Type	Project #	RLF	Activity #	Activity Title	PIA Name	Primary
Karnes, County of	P-17-TX-48- HIM1	Relocation payments and assistance	0007		LBAP_SMID_UN_2 0-066-032- C226_KarnesCount y_RA	- Relocation		
Goliad, County of	P-17-TX-48- HIM1	Relocation payments and assistance	0007		LBAP_SMID_UN_2 0-066-027- C220_GoliadCoun	Buyout Program - Relocation		



Responsible Organization	Grant Number	Activity Type	Project #	RLF	Activity #	Activity Title	PIA Name	Primary
Goliad, County of	P-17-TX-48- HIM1	Relocation payments and assistance	0007		ty_RA	Assistance		
Gonzales County	P-17-TX-48- HIM1	Relocation payments and assistance	0007		LBAP_SMID_UN_2 0-066-033- C229_GonzalesCou nty_RA	- Relocation		
Austin County	P-17-TX-48- HIM1	Relocation payments and assistance	0007		LBAP_SMID_UN_2 0-066-002- B957_AustinCounty _RA	- Relocation		
Waller County	P-17-TX-48- HIM1	Relocation payments and assistance	0007		LBAP_SMID_UN_2 0-066-011- C074_WallerCounty _RA	- Relocation		

Texas General Land Office State Agency \$43,750.36

Location Description:

Activity Description:

Grantee Support for Subrecipient SMID Urgent Need Income Relocation payments and assistance activities - see "Associated Activities" for full list of activities, beneficiaries, and accomplishments.

Environmental Assessment: EXEMPT

Environmental Reviews: None

Activity Attributes: None

Activity Supporting Documents: None

Project # / 0008 / Economic Revitalization Program



Grantee Activity Number: ERP_HMID_LMI

Activity Title: Economic Revitalization Program

Activity Type:

Econ. development or recovery activity that creates/retains jobs

Project Number:

8000

Projected Start Date:

05/01/2019

Project Draw Block by HUD:

Not Blocked

Activity Draw Block by HUD:

Not Blocked

Block Drawdown By Grantee:

Not Blocked

National Objective:

Low/Mod: Benefit to low- and moderate-income persons/families

Activity Status:

Under Way

Project Title:

Economic Revitalization Program

Projected End Date:

07/31/2026

Project Draw Block Date by HUD:

08/18/2026 by Steven Edwards

Activity Draw Block Date by HUD:

Total Budget:

Grant Number Total Budget Most Impacted and Distressed Budget

B-17-DM-48-0001 \$ 106,718,500.00 \$ 106,718,500.00

B-18-DP-48-0001 \$ 0.00 \$ 0.00

<u>Total:</u> **\$ 106,718,500.00 \$ 106,718,500.00**

Other Funds: \$ 0.00

Total: \$ 106,718,500.00

Benefit Report Type:

Direct (Person)

Ancillary Activities

None

Projected Beneficiaries	Total	Low	Mod	Low/Mod%
# of Persons	1530	765	765	100.00
# of Permanent Jobs Retained	230	115	115	100.00
# of Permanent Jobs Created	1300	650	650	100.00

Total

Projected Accomplishments

of Businesses 400



Responsible Organization Organization Type Proposed Budget

Texas General Land Office State Agency \$106,718,500.00

Location Description:

Project will be performed in areas most impacted and distressed impacted by the disaster. Eligible counties include Aransas, Brazoria, Chambers, Fayette, Fort Bend, Galveston, Hardin, Harris, Jasper, Jefferson, Liberty, Montgomery, Newton, Nueces, Orange, Refugio, San Jacinto, San Patricio, Victoria, and Wharton. Eligible ZIP codes include 75979, 77320, 77335, 77351, 77414, 77423, 77482, 77493, 77979, and 78934.

Activity Description:

The economic revitalization program will provide interim assistance to businesses impacted by Hurricane Harvey through deferred forgivable loans and loans in exchange for job creation or retention for low to moderate income employees. Funds may be used for ¿certain working capital expenses, including payroll, purchasing equipment, financing inventory, and similar business costs not associated with the construction or expansion of existing facilities. These activities will meet low to moderate income national objective.

Environmental Assessment	: EXEMPT		
Environmental Reviews:	None		
Activity Attributes:	None		
Activity Supporting Documents	:	None	



Grantee Activity Number: ERP_SMID_LMI

Activity Title: Economic Revitalization Program

Activity Type:

Econ. development or recovery activity that creates/retains jobs

Project Number:

8000

Projected Start Date:

05/01/2019

Project Draw Block by HUD:

Not Blocked

Activity Draw Block by HUD:

Not Blocked

Block Drawdown By Grantee:

Not Blocked

National Objective:

Low/Mod: Benefit to low- and moderate-income persons/families

Activity Status:

Under Way

Project Title:

Economic Revitalization Program

Projected End Date:

07/31/2026

Project Draw Block Date by HUD:

08/18/2026 by Steven Edwards

Activity Draw Block Date by HUD:

Total Budget:

Grant Number Total Budget Most Impacted and Distressed Budget

B-17-DM-48-0001 \$ 3,281,500.00 \$ 0.00 B-18-DP-48-0001 \$ 0.00 \$ 0.00

<u>Total:</u> **\$ 3,281,500.00 \$ 0.00**

Other Funds: \$ 0.00

Total: \$ 3,281,500.00

Benefit Report Type:

Direct (Person)

Ancillary Activities

None

Projected Beneficiaries	Total	Low	Mod	Low/Mod%
# of Persons	31	15	16	100.00
# of Permanent Jobs Retained	5	2	3	100.00
# of Permanent Jobs Created	26	13	13	100.00

Total

Projected Accomplishments

of Businesses 10



Responsible Organization Organization Proposed Budget

Texas General Land Office State Agency \$ 3,281,500.00

Location Description:

Projects will be performed in areas most impacted and distressed by the disaster as identified by the State of Texas. Eligible counties include Austin, Bastrop, Bee, Burleson, Caldwell, Calhoun, Colorado, Comal, DeWitt, Goliad, Gonzales, Grimes, Guadalupe, Jackson, Jim Wells, Karnes, Kleberg, Lavaca, Lee, Madison, Matagorda, Milam, Polk, Sabine, San Augustine, Tyler, Walker, Waller, and Washington.

Activity Description:

The economic revitalization program will provide interim assistance to businesses impacted by Hurricane Harvey through deferred forgivable loans and loans in exchange for job creation or retention for low to moderate income employees. Funds may be used for ¿certain working capital expenses, including payroll, purchasing equipment, financing inventory, and similar business costs not associated with the construction or expansion of existing facilities. These activities will meet low to moderate income national objective.

Environmental Assessment: EXEMPT

Environmental Reviews: None

Activity Attributes: None

Activity Supporting Documents: None

Project #/

0009 / Homeowner Reimbursement Program



Grantee Activity Number: HRP_HMID_LMI

Activity Title: Homeowner Reimbursement Program

Activity Type:

Rehabilitation/reconstruction of residential structures

Project Number:

0009

Projected Start Date:

04/29/2019

Project Draw Block by HUD:

Not Blocked

Activity Draw Block by HUD:

Not Blocked

Block Drawdown By Grantee:

Not Blocked

National Objective:

Low/Mod: Benefit to low- and moderate-income persons/families

Activity Status:

Completed

Project Title:

Homeowner Reimbursement Program

Projected End Date:

02/29/2024

Project Draw Block Date by HUD:

08/18/2026 by Steven Edwards

Activity Draw Block Date by HUD:

Total Budget:

Grant Number Total Budget Most Impacted and Distressed Budget

B-17-DM-48-0001 \$ 35,527,176.03 \$ 35,527,176.03

B-18-DP-48-0001 \$ 0.00 \$ 0.00

Total: \$35,527,176.03 \$35,527,176.03

Other Funds: \$ 0.00

Total: \$ 35,527,176.03

Benefit Report Type:

Direct (Households)

Ancillary Activities

None

 Projected Beneficiaries
 Total
 Low
 Mod
 Low/Mod%

 # Owner Households
 303
 131
 172
 100.00

 # of Households
 303
 131
 172
 100.00

Projected Accomplishments

of Singlefamily Units

of Housing Units

303



of Targeted Section 3 Labor Hours

of Section 3 Labor Hours

of Total Labor Hours

of Elevated Structures

of Substantially Rehabilitated Units

ELI Households (0-30% AMI)

Activity funds eligible for DREF (Ike Only)

#Units with other green

#Units deconstructed

#Sites re-used

#Units exceeding Energy Star

#Units with bus/rail access

#Low flow showerheads

#Low flow toilets

#Units with solar panels

#Dishwashers replaced

#Clothes washers replaced

#Refrigerators replaced

#Light fixtures (outdoors) replaced

#Light Fixtures (indoors) replaced

#Replaced hot water heaters

#Replaced thermostats

#Efficient AC added/replaced

#High efficiency heating plants

#Additional Attic/Roof Insulation

#Energy Star Replacement Windows

of Properties

Proposed budgets for organizations carrying out Activity:

Responsible Organization

Organization Type

Proposed Budget

Texas General Land Office

State Agency

\$ 35,527,176.03

Location Description:

Homeowner Reimbursement Program in impacted areas.

Activity Description:

The homeowner reimbursement program will reimburse eligible expenses incurred by homeowners for repairs to a primary residence prior to application for these funds. These activities will meet low to moderate income national objective.



Environmental Assessment	: EXEMPT		
Environmental Reviews:	None		
Activity Attributes:	None		
Activity Supporting Documents:		None	



Grantee Activity Number: HRP HMID UN

Activity Title: Homeowner Reimbursement Program

Activity Type:

Rehabilitation/reconstruction of residential structures

Project Number:

0009

Projected Start Date:

07/17/2019

Project Draw Block by HUD:

Not Blocked

Activity Draw Block by HUD:

Not Blocked

Block Drawdown By Grantee:

Not Blocked

National Objective:

Urgent Need: A community development need having a particular urgency because existing conditions pose a serious and immediate threat to the health and welfare of the community

Activity Status:

Completed

Project Title:

Homeowner Reimbursement Program

Projected End Date:

02/29/2024

Project Draw Block Date by HUD:

08/18/2026 by Steven Edwards

Activity Draw Block Date by HUD:

Total Budget:

Most Impacted and Distressed Budget Grant Number Total Budget

B-17-DM-48-0001 \$ 66,598,719.65 \$ 66,598,719.65

B-18-DP-48-0001 \$ 0.00 \$ 0.00

Total: \$ 66,598,719.65 \$ 66,598,719.65

Other Funds: \$ 0.00

Total: \$ 66,598,719.65

Benefit Report Type:

Direct (Households)

Ancillary Activities

None

Projected Beneficiaries Total Mod Low/Mod% Low

Owner Households 616 0.00 # of Households 616 0.00

Projected Accomplishments Total 616

of Singlefamily Units



of Housing Units 616

of Targeted Section 3 Labor Hours

of Section 3 Labor Hours

of Total Labor Hours

of Elevated Structures

of Substantially Rehabilitated Units

ELI Households (0-30% AMI)

Activity funds eligible for DREF (Ike Only)

#Units with other green

#Units deconstructed

#Sites re-used

#Units exceeding Energy Star

#Units with bus/rail access

#Low flow showerheads

#Low flow toilets

#Units with solar panels

#Dishwashers replaced

#Clothes washers replaced

#Refrigerators replaced

#Light fixtures (outdoors) replaced

#Light Fixtures (indoors) replaced

#Replaced hot water heaters

#Replaced thermostats

#Efficient AC added/replaced

#High efficiency heating plants

#Additional Attic/Roof Insulation

#Energy Star Replacement Windows

of Properties

Proposed budgets for organizations carrying out Activity:

Responsible Organization Organization Type Proposed Budget

Development 2000 Inc Unknown \$ 0.00

Texas General Land Office State Agency \$66,100,000.00

Location Description:

Homeowner Reimbursement Program in impacted areas.

Activity Description:

The homeowner reimbursement program will reimburse eligible expenses incurred by homeowners for repairs to a primary residence prior to application for these funds. These activities will meet the urgent need national objective.



Environmental Assessment	: EXEMPT			
Environmental Reviews:	None			
Activity Attributes:	None			
Activity Supporting Documents:		None		



Grantee Activity Number: HRP_SMID_LMI

Activity Title: Homeowner Reimbursement Program

Activity Type:

Rehabilitation/reconstruction of residential structures

Project Number:

0009

Projected Start Date:

04/29/2019

Project Draw Block by HUD:

Not Blocked

Activity Draw Block by HUD:

Not Blocked

Block Drawdown By Grantee:

Not Blocked

National Objective:

Low/Mod: Benefit to low- and moderate-income persons/families

Activity Status:

Completed

Project Title:

Homeowner Reimbursement Program

Projected End Date:

02/29/2024

Project Draw Block Date by HUD:

08/18/2026 by Steven Edwards

Activity Draw Block Date by HUD:

Total Budget:

Total:

Grant Number Total Budget Most Impacted and Distressed Budget

\$ 0.00

B-17-DM-48-0001 \$ 384,019.85 \$ 0.00 B-18-DP-48-0001 \$ 0.00 \$ 0.00

\$ 384,019.85

Other Funds: \$ 0.00

Total: \$ 384,019.85

Benefit Report Type:

Direct (Households)

Ancillary Activities

None

Projected BeneficiariesTotalLowModLow/Mod%# Owner Households44100.00# of Households44100.00

Projected AccomplishmentsTotal# of Singlefamily Units4# of Housing Units4



of Targeted Section 3 Labor Hours

of Section 3 Labor Hours

of Total Labor Hours

of Elevated Structures

of Substantially Rehabilitated Units

ELI Households (0-30% AMI)

Activity funds eligible for DREF (Ike Only)

#Units with other green

#Units deconstructed

#Sites re-used

#Units exceeding Energy Star

#Units with bus/rail access

#Low flow showerheads

#Low flow toilets

#Units with solar panels

#Dishwashers replaced

#Clothes washers replaced

#Refrigerators replaced

#Light fixtures (outdoors) replaced

#Light Fixtures (indoors) replaced

#Replaced hot water heaters

#Replaced thermostats

#Efficient AC added/replaced

#High efficiency heating plants

#Additional Attic/Roof Insulation

#Energy Star Replacement Windows

of Properties

Proposed budgets for organizations carrying out Activity:

Responsible Organization

Organization Type

Proposed Budget

Texas General Land Office

State Agency

\$ 384,019.85

Location Description:

Homeowner Reimbursement Program in impacted areas.

Activity Description:

The homeowner reimbursement program will reimburse eligible expenses incurred by homeowners for repairs to a primary residence prior to application for these funds. These activities will meet low to moderate income national objective.



Environmental Assessment	:: EXEMPT			
Environmental Reviews:	None			
Activity Attributes:	None			
Activity Supporting Documents	:	None		



Grantee Activity Number: HRP SMID UN

Activity Title: Homeowner Reimbursement Program

Activity Type:

Rehabilitation/reconstruction of residential structures

Project Number:

0009

Projected Start Date:

05/13/2019

Project Draw Block by HUD:

Not Blocked

Activity Draw Block by HUD:

Not Blocked

Block Drawdown By Grantee:

Not Blocked

National Objective:

Urgent Need: A community development need having a particular urgency because existing conditions pose a serious and immediate threat to the health and welfare of the community

Activity Status:

Completed

Project Title:

Homeowner Reimbursement Program

Projected End Date:

02/29/2024

Project Draw Block Date by HUD:

08/18/2026 by Steven Edwards

Activity Draw Block Date by HUD:

Total Budget:

Grant Number Total Budget Most Impacted and Distressed Budget

B-17-DM-48-0001 \$ 441,806.59 \$ 0.00
B-18-DP-48-0001 \$ 0.00 \$ 0.00

Total: \$ 441,806.59 \$ 0.00

Other Funds: \$ 0.00

Total: \$ 441,806.59

Benefit Report Type:

Direct (Households)

Ancillary Activities

None

Projected Beneficiaries

Total Low Mod Low/Mod%

Owner Households

6 0.00

of Households 6 0.00

Projected Accomplishments Total

of Singlefamily Units 6



of Housing Units 6

of Targeted Section 3 Labor Hours

of Section 3 Labor Hours

of Total Labor Hours

of Elevated Structures

of Substantially Rehabilitated Units

ELI Households (0-30% AMI)

Activity funds eligible for DREF (Ike Only)

#Units with other green

#Units deconstructed

#Sites re-used

#Units exceeding Energy Star

#Units with bus/rail access

#Low flow showerheads

#Low flow toilets

#Units with solar panels

#Dishwashers replaced

#Clothes washers replaced

#Refrigerators replaced

#Light fixtures (outdoors) replaced

#Light Fixtures (indoors) replaced

#Replaced hot water heaters

#Replaced thermostats

#Efficient AC added/replaced

#High efficiency heating plants

#Additional Attic/Roof Insulation

#Energy Star Replacement Windows

of Properties

Proposed budgets for organizations carrying out Activity:

 Responsible Organization
 Organization Type
 Proposed Budget

 Jasper Pioneer Crossing, LLC
 Other
 \$ 0.00

 Texas General Land Office
 State Agency
 \$ 600,000.00

Location Description:

Homeowner Reimbursement Program in impacted areas.

Activity Description:

The homeowner reimbursement program will reimburse eligible expenses incurred by homeowners for repairs to a primary residence prior to application for these funds. These activities will meet the urgent need national objective.



Environmental Assessment: EXEMPT

Environmental Reviews: None

Activity Attributes: None

Activity Supporting Documents: None

Project # / 0010 / PREPS Program



Grantee Activity Number: PREPS HMID UN Activity Title: PREPS Program

Activity Type:

Rehabilitation/reconstruction of residential structures

Project Number:

0010

Projected Start Date:

11/16/2017

Project Draw Block by HUD:

Not Blocked

Activity Draw Block by HUD:

Not Blocked

Block Drawdown By Grantee:

Not Blocked

National Objective:

Urgent Need: A community development need having a particular urgency because existing conditions pose a serious and immediate threat to the health and welfare of the community

Activity Status:

Completed

Project Title:

PREPS Program

Projected End Date:

06/26/2020

Project Draw Block Date by HUD:

08/18/2026 by Steven Edwards

Activity Draw Block Date by HUD:

Total Budget:

Grant Number Total Budget Most Impacted and Distressed Budget

B-17-DM-48-0001 \$ 22,443,328.20 \$ 22,443,328.20

B-18-DP-48-0001 \$ 0.00 \$ 0.00

Total: \$ 22,443,328.20 \$ 22,443,328.20

Other Funds: \$ 0.00

Total: \$ 22,443,328.20

Benefit Report Type:

Direct (Households)

Ancillary Activities

None

Projected Beneficiaries Total Mod Low/Mod% Low

Owner Households 15566 0.00 # of Households 15566 0.00

Projected Accomplishments Total 15566

of Singlefamily Units



of Housing Units 15566

of Targeted Section 3 Labor Hours

of Section 3 Labor Hours

of Total Labor Hours

of Elevated Structures

of Substantially Rehabilitated Units

ELI Households (0-30% AMI)

Activity funds eligible for DREF (Ike Only)

#Units with other green

#Units deconstructed

#Sites re-used

#Units exceeding Energy Star

#Units with bus/rail access

#Low flow showerheads

#Low flow toilets

#Units with solar panels

#Dishwashers replaced

#Clothes washers replaced

#Refrigerators replaced

#Light fixtures (outdoors) replaced

#Light Fixtures (indoors) replaced

#Replaced hot water heaters

#Replaced thermostats

#Efficient AC added/replaced

#High efficiency heating plants

#Additional Attic/Roof Insulation

#Energy Star Replacement Windows

of Properties

Proposed budgets for organizations carrying out Activity:

Responsible Organization

Organization Type

Proposed Budget

Texas General Land Office State Agency \$ 22,443,328.20

Location Description:

HUD MID counties and zip codes: Aransas, Brazoria, Chambers, Fayette, Fort Bend, Galveston, Hardin, Harris, Jasper, Jefferson, Liberty, Montgomery, Newton, Nueces, Orange, Refugio, San Jacinto, San Patricio, Victoria, and Wharton Counties; 75979, 77320, 77335, 77351, 77414, 77423, 77482, 77493, 77979, and 78934

Activity Description:

PREPS provides temporary repairs of up to \$20,000 for homes with less than \$17,000 in FEMA Verified Loss. The State cost share for this program is 10%.



Environmental Assessment: COMPLETED

Environmental Reviews: None

Activity Attributes: None

Activity Supporting Documents: None



Grantee Activity Number: PREPS_SMID_UN
Activity Title: PREPS Program

Activity Type:

Rehabilitation/reconstruction of residential structures

Project Number:

0010

Projected Start Date:

11/18/2017

Project Draw Block by HUD:

Not Blocked

Activity Draw Block by HUD:

Not Blocked

Block Drawdown By Grantee:

Not Blocked

National Objective:

Urgent Need: A community development need having a particular urgency because existing conditions pose a serious and immediate threat to the health and welfare of the community

Activity Status:

Completed

Project Title:

PREPS Program

Projected End Date:

06/28/2020

Project Draw Block Date by HUD:

08/18/2026 by Steven Edwards

Activity Draw Block Date by HUD:

Total Budget:

Grant Number Total Budget Most Impacted and Distressed Budget

B-17-DM-48-0001 \$ 144,562.50 \$ 0.00
B-18-DP-48-0001 \$ 0.00 \$ 0.00

Total: \$ 144,562.50 \$ 0.00

Other Funds: \$ 0.00

Total: \$ 144,562.50

Benefit Report Type:

Direct (Households)

Ancillary Activities

None

Projected BeneficiariesTotalLowModLow/Mod%# Owner Households1000.00# of Households1000.00

Projected Accomplishments Total

Projected Accomplishments

of Singlefamily Units

100



of Housing Units 100

of Targeted Section 3 Labor Hours

of Section 3 Labor Hours

of Total Labor Hours

of Elevated Structures

of Substantially Rehabilitated Units

ELI Households (0-30% AMI)

Activity funds eligible for DREF (Ike Only)

#Units with other green

#Units deconstructed

#Sites re-used

#Units exceeding Energy Star

#Units with bus/rail access

#Low flow showerheads

#Low flow toilets

#Units with solar panels

#Dishwashers replaced

#Clothes washers replaced

#Refrigerators replaced

#Light fixtures (outdoors) replaced

#Light Fixtures (indoors) replaced

#Replaced hot water heaters

#Replaced thermostats

#Efficient AC added/replaced

#High efficiency heating plants

#Additional Attic/Roof Insulation

#Energy Star Replacement Windows

of Properties

Proposed budgets for organizations carrying out Activity:

Responsible Organization Organization Type Proposed Budget

Texas General Land Office State Agency \$ 144,562.50

Location Description:

State MID counties: Austin, Bastrop, Bee, Caldwell, Calhoun, Colorado, DeWitt, Gonzales, Grimes, Jackson, Lavaca, Lee, Matagorda, Polk, Sabine, Tyler, Walker, and Waller

Activity Description:

PREPS provides temporary repairs of up to \$20,000 for homes with less than \$17,000 in FEMA Verified Loss. The State cost share for this program is 10%.



Environmental Assessment: COMPLETED

Environmental Reviews: None

Activity Attributes: None

Activity Supporting Documents: None

Project # / 0011 / Affordable Rental Program



Grantee Activity Number: ARP_HMID_LMI

Activity Title: Affordable Rental Program

Activity Type:

Affordable Rental Housing

Project Number:

0011

Projected Start Date:

02/24/2019

Project Draw Block by HUD:

Not Blocked

Activity Draw Block by HUD:

Not Blocked

Block Drawdown By Grantee:

Not Blocked

National Objective:

Low/Mod: Benefit to low- and moderate-income persons/families

Activity Status:

Under Way

Project Title:

Affordable Rental Program

Projected End Date:

07/31/2026

Project Draw Block Date by HUD:

08/18/2026 by Steven Edwards

Activity Draw Block Date by HUD:

Total Budget:

Grant Number Total Budget Most Impacted and Distressed Budget

B-17-DM-48-0001 \$ 556,696,732.26 \$ 556,696,732.26

B-18-DP-48-0001 \$ 0.00 \$ 0.00

<u>Total:</u> \$ 556,696,732.26 \$ 556,696,732.26

Other Funds: \$ 0.00

Total: \$ 556,696,732.26

Benefit Report Type:

Direct (Households)

Ancillary Activities

None

 Projected Beneficiaries
 Total
 Low
 Mod
 Low/Mod%

 # Renter Households
 5366
 257
 3812
 75.83

 # of Households
 5366
 257
 3812
 75.83

Projected Accomplishments Total

of Multifamily Units 5366 # of Housing Units 5366



of Targeted Section 3 Labor Hours 1

of Section 3 Labor Hours 1

of Total Labor Hours 1

Activity funds eligible for DREF (Ike Only)

of Properties

Proposed budgets for organizations carrying out Activity:

Responsible Organization

Organization Type

Proposed Budget

Texas General Land Office

State Agency

\$ 556,696,732.26

Location Description:

Affordable Rental Program in the HUD designated most impacted areas. Abby Court - 6100 Folsum Rd, Beaumont, 77706, Angleton Village - 1705 E Henderson Rd, Angleton, 77515, Bay Breeze Apartments - 800 Ave F, Bay City, 77414, Bay City Manor Apartments - 900 Ave J, Bay City, 77414, Beaumont Village - 4200 N Major Dr, Beaumont, 77713, Cedar Ridge Apartments - 7601 9th Ave, Port Arthur, 77642, Century Heights - 8530 Phelan Blvd, Beaumont, 77707, Coastal Bend Crossing - 2175 W Wheeler Ave, Aransas Pass, 78336, Conroe Senior Village - 1721 Kirk Rd, Conroe, 77304, Danbury Manor Apartments - 15027 Quail Ridge Rd, Danbury, 77534, Delta Manor - 5740 Northwest Pkwy, Beaumont, 77706, Edison Square -3501 12th St, Port Arthur, 77642, El Campo Retirement - 2805 W Loop, El Campo, 77437, Emerson Heights - 201 W Ahldag St, 77488, Enchanted Oaks - 5825 Delany, Hitchcock, 77563, Enclave On Independence - 209 Dan Ave, 77979, Fox Run Apartments - 2008 Sam Houston Dr, Victoria, 77901, Huntington at Kemah - 1105 FM 518, Kemah, 77565, Huntington at Richmond - 2221 Richmond Pkwy, Richmond, 77469, Huntington Lago Mar - 6200 Lago Mar Blvd, Texas City, 77593, Ingleside Pioneer Crossing - 1550 12th St, Ingleside, 78362, Ingleside Village - 1910 Hwy 361, Ingleside, 78362, Jasper Pioneer Crossing - 1820 S Bowie St, Jasper, 75951, Kirbyville Pine Shadows - 1001 Charlsie St, Kirbyville, 75956, Konnor's Court - 401 S Commerce St, Port Lavaca, 77979, Kountze Pioneer Crossing - 860 MLK Ct, Kountze, 77625, Linden Oaks Apartments - 1201 North Live Oak, Rockport, 78382, Lively Oaks - 8010 Hwy 6, Hitchcock, 77563, Livingston Village - 310 West Park Dr, Livingston, 77351, Magnolia Place - 1216 Montezuma St, Columbus, 78934, Magnolia Station - 320 Magnolia Ave, Winnie, 77665, Maple Court - 1801 West Gibson, Jasper, 75951, Marquis at Fayette - 540 W Lafayette St, LaGrange, 78945, McKinney Manor Apartments - 506 N McKinney St, Sweeny, 77480, Mesquite Woods - 5809 Delany, Hitchcock, 77563, Northside Plaza Apartments - 1753 E Henderson Rd, Angleton, 77515, Oak Harbor Apartment - 1200 N Magnolia, Rockport, 78382, Oaks of West Columbia - 225 S 13th St, West Columbia, 77486, Orchard Park Apartments - 1749 Henderson Rd, Angleton, 77515, Parkside Place - 1425 Montezuma St, Columbus, 78934, Pebble Creek Apartments - 4251 Jimmy Johnson Blvd, Port Arthur, 77642, Refugio Elderly Apartments - 602 W Commons St, Refugio, 78377, Renaissance Apartments - 914 Proctor St, Port Arthur, 77640, Saltgrass Landing - 1602 South Church St, Rockport, 78382, Sea Mist Townhomes - 2211 FM 3036, Rockport, 78382, Senior Citizens Y-House of Beaumont - 930 Calder St, Beaumont, 77701, Sierra Royale Apartments - 630 Wright St, Robstown, 78380, SilverLeaf at Orange - 8815 Old Hwy 90, Orange, 77630, SilverLeaf at Rockport - 342 Rattlesnake Point Rd, Rockport, 78382, Southwood Crossing I & II - 3901 Hwy 73, Port Arthur, 77642, Sphinx at Rockport I - 1703-1751 Mathis St, Rockport, 78382, Sphinx at Rockport II - 1601 Mathis St, Rockport, 78382, Sphinx at Sienna Villas - 902 N Ave J, Freeport, 77541, The Brooks at Caney Creek - 398 Hamilton St, Wharton, 77488, The Oaks at Hitchcock - FM 2004, Hitchcock, 77563, The Palms I Apartments - 220 S Avenue A, Aransas Pass, 78336, The Palms II Apartments - 200 Ave A, Aransas Pass, 78336, The Villas at Lake Jackson - 598 E Hwy 332, Lake Jackson, 77566, Trinity Grove - 7110 Hwy 105, Beaumont, 77707, Valley View Estates - 5801 Twin City, Port Arthur, 77642, Velma Jeter - 2500 Allie Payne Rd, Orange, 77632, Village at Greenwood -6002 Greenwood Dr, Corpus Christi, 78417, Wharton ISD - 500 Abell Street, Wharton, 77488, Willow Creek Manor - 3833 Mustang Rd, Alvin, 77511, and Windridge Apartments - 700 Gordon, Sinton, 78387.

Activity Description:

Developer will rehabilitate, reconstruct, or construct public housing and affordable multi-family housing projects in areas impacted by Hurricane Harvey - in accordance with the terms of the Contract and all attachments, applicable laws, regulations, and guidance. These activities will meet low to moderate income national objective. There are a total of 65 multifamily complexes within this activity.

The following complexes are rehabilitation projects; Linden Oaks Apartments, Oak Harbor Apartment, Refugio Elderly Apartments, Sea Mist Townhomes, Sierra Royale Apartments, The Palms I Apartments, The Palms II Apartments, Windridge Apartments, Kirbyville Pine Shadows, Fox Run Apartments, Danbury Manor Apartments,



Enchanted Oaks, Lively Oaks, McKinney Manor Apartments, Mesquite Woods, Northside Plaza Apartments, Oaks of West Columbia, Orchard Park Apartments, Sphinx at Sienna Villas, Willow Creek Manor, Bay Breeze Apartments, Bay City Manor Apartments, El Campo Retirement, Magnolia Place, Parkside Place, Cedar Ridge Apartments, Edison Square, Pebble Creek Apartments, Senior Citizen Y-House of Beaumont, Southwood Crossing I & II, Velma Jeter, and Valley View Estates. The following complexes are reconstruction projects; Marquis at Fayette, Coastal Bend Crossing, Saltgrass Landing, Enclave On Independence, Konnor's Court, The Brooks at Caney Creek, and Wharton ISD.

The following complexes are new construction projects; Ingleside Pioneer Crossing, Ingleside Village, SilverLeaf at Rockport, Sphinx at Rockport I, Sphinx at Rockport II, Village at Greenwood, Jasper Pioneer Crossing, Livingston Village, Maple Court, Angleton Village, Conroe Senior Village, Huntington at Kemah, Huntington Lago Mar, Magnolia Station, The Oaks at Hitchcock, The Villas at Lake Jackson, Emerson Heights, Huntington at Richmond, Abby Court L.P., Beaumont Village, Century Heights, Delta Manor L.P., Kountze Pioneer Crossing, Renaissance Apartments, SilverLeaf at Orange, and Trinity Grove.

Environmental Assessment: UNDERWAY

Environmental Reviews: None

Activity Attributes: None

Activity Supporting Documents:

Document AP_H5b_HMID_Project Details_01152025.xlsx



Grantee Activity Number: ARP_SMID_LMI

Activity Title: Affordable Rental Program

Activity Type:

Affordable Rental Housing

Project Number:

0011

Projected Start Date:

07/27/2019

Project Draw Block by HUD:

Not Blocked

Activity Draw Block by HUD:

Not Blocked

Block Drawdown By Grantee:

Not Blocked

National Objective:

Low/Mod: Benefit to low- and moderate-income persons/families

Activity Status:

Under Way

Project Title:

Affordable Rental Program

Projected End Date:

07/31/2026

Project Draw Block Date by HUD:

08/18/2026 by Steven Edwards

Activity Draw Block Date by HUD:

Total Budget:

Grant Number Total Budget Most Impacted and Distressed Budget

B-17-DM-48-0001 \$ 29,932,765.14 \$ 0.00 B-18-DP-48-0001 \$ 0.00 \$ 0.00

Total: \$29,932,765.14 \$0.00

Other Funds: \$ 0.00

Total: \$ 29,932,765.14

Benefit Report Type:

Direct (Households)

Ancillary Activities

None

 Projected Beneficiaries
 Total
 Low
 Mod
 Low/Mod%

 # Renter Households
 215
 12
 197
 97.21

 # of Households
 215
 12
 197
 97.21

Projected Accomplishments

of Multifamily Units

of Housing Units

215



of Targeted Section 3 Labor Hours
of Section 3 Labor Hours
of Total Labor Hours
Activity funds eligible for DREF (Ike Only)
of Properties

Proposed budgets for organizations carrying out Activity:

OAKS TEXAS CITY, LLC Other \$ 0.00

Texas General Land Office State Agency \$97,535,000.00

Location Description:

Affordable Rental Program in the state designated most impacted areas. Dove Court I - 103 Dove Court, 104 Dove Court, 105 Dove Court, 106 Dove Court, 110 Dove Court, 111 Dove Court, 112 Dove Court, 113 Dove Court, 114 Dove Court, 115 Dove Court, 118 Dove Court, 119 Dove Court, 120 Dove Court, 126 Dove Court, Navasota, TX 77868, Henderson Place Apartments - 501 Henderson, Palacios, TX 77465, Leatherwood Terrace Apartments - 105 Ellen May Rd, Yoakum, TX 77995, Maple Park Senior Village - 1925 Clear Fork St, Lockhart, TX 78644, The Oaks at Brenham - 100 Gavin Dr, 102 Gavin Dr, 104 Gavin Dr, 106 Gavin Dr, 200 Gavin Dr, 202 Gavin Dr, 204 Gavin Dr, 206 Gavin Dr, 208 Gavin Dr, 210 Gavin Dr, Brenham, TX 77833, The Oaks at Seguin - 131 Chapparal Rd, 135 Chapparal Rd, 139 Chapparal Rd, 143 Chapparal Rd, 147 Chapparal Rd, 902 Country Club Dr, 918 Country Club Dr, Seguin, TX 78124, Waverly Village - 255 Tafelski, New Waverly, TX 77358.

Activity Description:

Developer will rehabilitate, reconstruct, or construct public housing and affordable multi-family housing projects in areas impacted by Hurricane Harvey - in accordance with the terms of the Contract and all attachments, applicable laws, regulations, and guidance. These activities will meet low to moderate income national objective. There are a total of seven multifamily complexes in this activity.

The following complexes are rehabilitation projects; Leatherwood Terrace Apartments, Waverly Village, and Henderson Place Apartments.

The following complexes are new construction projects; The Oaks at Seguin, Dove Court I, The Oaks at Brenham, and Maple Park Senior Village.

Environmental Assessment: UNDERWAY

Environmental Reviews: None

Activity Attributes: None

Activity Supporting Documents:



Environmental Reviews: None

Document AP_H5b_SMID_Project Details_01152025.xlsx

Project # / 0012 / State-Managed Harris County Homeowner Assistance



Grantee Activity Number: HAP[Harris]_HMID_LMI

Activity Title: HC HAP State Run

Activity Type:

Rehabilitation/reconstruction of residential structures

Project Number:

0012

Projected Start Date:

12/13/2020

Project Draw Block by HUD:

Not Blocked

Activity Draw Block by HUD:

Not Blocked

Block Drawdown By Grantee:

Not Blocked

National Objective:

Low/Mod: Benefit to low- and moderate-income persons/families

Activity Status:

Under Way

Project Title:

State-Managed Harris County Homeowner

Projected End Date:

07/31/2026

Project Draw Block Date by HUD:

Activity Draw Block Date by HUD:

Total Budget:

Grant Number Total Budget Most Impacted and Distressed Budget

B-17-DM-48-0001 \$ 86,107,300.00 \$ 86,107,300.00

B-18-DP-48-0001 \$ 0.00 \$ 0.00

Total: \$86,107,300.00 \$86,107,300.00

Other Funds: \$ 0.00

Total: \$86,107,300.00

Benefit Report Type:

Direct (Households)

Ancillary Activities

None

Projected Beneficiaries	Total	Low	Mod	Low/Mod%
# Renter Households				0.0
# Owner Households	350		350	100.00
# of Households	350		350	100.00

Projected Accomplishments
of Singlefamily Units

350



of Multifamily Units # of Housing Units # of Targeted Section 3 Labor Hours # of Section 3 Labor Hours # of Total Labor Hours # of Elevated Structures # of Substantially Rehabilitated Units # ELI Households (0-30% AMI) Activity funds eligible for DREF (Ike Only) #Units with other green **#Units deconstructed** #Sites re-used **#Units exceeding Energy Star** #Units with bus/rail access #Low flow showerheads #Low flow toilets **#Units with solar panels** #Dishwashers replaced #Clothes washers replaced #Refrigerators replaced #Light fixtures (outdoors) replaced #Light Fixtures (indoors) replaced #Replaced hot water heaters #Replaced thermostats #Efficient AC added/replaced #High efficiency heating plants #Additional Attic/Roof Insulation **#Energy Star Replacement Windows**

Proposed budgets for organizations carrying out Activity:

Responsible OrganizationOrganization TypeProposed BudgetTexas General Land OfficeState Agency\$ 86,107,300.00

350

1

140

Location Description:

of Properties

Activities shall take place in Harris County. Zip Codes 77001 - 77009, 77011-77096, 77098-77099, 77336, 77338-77339, 77345, 77346, 77357, 77373, 77375, 77377, 77379, 77383, 77388, 77389, 77396, 77401, 77411, 77413, 77429, 77433, 77447, 77449, 77450, 77477, 77479, 77484, 77489, 77491, 77493, 77494, 77502 - 77508, 77520 - 77521, 77523, 77530, 77532, 77536, 77546, 77547, 77562, 77571, 77572, 77581, 77586, 77587 and 77598.

Activity Description:

Provider may perform housing implementation services, at the discretion of the GLO, to assist the GLO in the operation of Housing Assistance Program(s) in Harris County. These activities will meet low to moderate income



national objective.

Environmental Assessment: UNDERWAY

Environmental Reviews: None

Activity Attributes

Subject to Section 3 Requirements: Yes

Activity Supporting Documents: None



Grantee Activity Number: HAP[Harris]_HMID_UN

Activity Title: HC HAP State Run

Activity Type:

Rehabilitation/reconstruction of residential structures

Project Number:

0012

Projected Start Date:

12/13/2020

Project Draw Block by HUD:

Not Blocked

Activity Draw Block by HUD:

Not Blocked

Block Drawdown By Grantee:

Not Blocked

National Objective:

Urgent Need: A community development need having a particular urgency because existing conditions pose a serious and immediate

threat to the health and welfare of the community

Activity Status:

Under Way

Project Title:

State-Managed Harris County Homeowner

Projected End Date:

07/31/2026

Project Draw Block Date by HUD:

Activity Draw Block Date by HUD:

Total Budget:

Grant Number Total Budget Most Impacted and Distressed Budget

B-17-DM-48-0001 \$ 22,106,825.00 \$ 22,106,825.00

B-18-DP-48-0001 \$ 0.00 \$ 0.00

<u>Total:</u> **\$22,106,825.00 \$22,106,825.00**

Other Funds: \$ 0.00

Total: \$ 22,106,825.00

Benefit Report Type:

Direct (Households)

Ancillary Activities

None

Projected Beneficiaries	Total	Low	Mod	Low/Mod%
# Renter Households				0.0
# Owner Households	150			0.00
# of Households	150			0.00

Projected Accomplishments Total



of Singlefamily Units 150 # of Multifamily Units # of Housing Units 150 # of Targeted Section 3 Labor Hours # of Section 3 Labor Hours # of Total Labor Hours # of Elevated Structures 60 # of Substantially Rehabilitated Units # ELI Households (0-30% AMI) Activity funds eligible for DREF (Ike Only) #Units with other green **#Units deconstructed** #Sites re-used **#Units exceeding Energy Star** #Units with bus/rail access #Low flow showerheads #Low flow toilets **#Units with solar panels** #Dishwashers replaced #Clothes washers replaced #Refrigerators replaced #Light fixtures (outdoors) replaced #Light Fixtures (indoors) replaced #Replaced hot water heaters #Replaced thermostats #Efficient AC added/replaced #High efficiency heating plants #Additional Attic/Roof Insulation **#Energy Star Replacement Windows**

Proposed budgets for organizations carrying out Activity:

Responsible OrganizationOrganization TypeProposed BudgetTexas General Land OfficeState Agency\$ 22,106,825.00

Location Description:

of Properties

Activities shall take place in Harris County. Zip Codes 77001 - 77009, 77011-77096, 77098-77099, 77336, 77338-77339, 77345, 77346, 77357, 77365, 77373, 77375, 77379, 77383, 77388, 77389, 77396, 77401, 77411, 77413, 77429, 77433, 77447, 77449, 77450, 77477, 77479, 77484, 77489, 77491, 77493, 77494, 77502 - 77508, 77520 - 77521, 77523, 77530, 77532, 77536, 77546, 77547, 77562, 77571, 77572, 77581, 77586, 77587 and 77598.

Activity Description:



Provider may perform housing implementation services, at the discretion of the GLO, to assist the GLO in the operation of Housing Assistance Program(s) in Harris County. These activities will meet the urgent need national objective.

Environmental Assessment: UNDERWAY

Environmental Reviews: None

Activity Attributes

Subject to Section 3 Requirements: Yes

Activity Supporting Documents: None

Project #/

0013 / State-Managed City of Houston Homeowner Assistance



Grantee Activity Number: HAP[Houston]_HMID_LMI

Activity Title: City of Houston HAP

Activity Type:

Rehabilitation/reconstruction of residential structures

Project Number:

0013

Projected Start Date:

12/15/2020

Project Draw Block by HUD:

Not Blocked

Activity Draw Block by HUD:

Not Blocked

Block Drawdown By Grantee:

Not Blocked

National Objective:

Low/Mod: Benefit to low- and moderate-income persons/families

Activity Status:

Under Way

Project Title:

State-Managed City of Houston

Projected End Date:

07/31/2026

Project Draw Block Date by HUD:

Activity Draw Block Date by HUD:

Total Budget:

Grant Number Total Budget Most Impacted and Distressed Budget

B-17-DM-48-0001 \$ 403,162,266.12 \$ 403,162,266.12 B-18-DP-48-0001 \$ 28,967,842.31 \$ 28,967,842.31

<u>Total:</u> **\$432,130,108.43 \$432,130,108.43**

Other Funds: \$ 0.00

Total: \$ 432,130,108.43

Benefit Report Type:

Direct (Households)

Ancillary Activities

None

Projected Beneficiaries	Total	Low	Mod	Low/Mod%
# Renter Households				0.0
# Owner Households	1411		1411	100.00
# of Households	1411		1411	100.00

Projected Accomplishments
of Singlefamily Units

1411



of Multifamily Units # of Housing Units # of Targeted Section 3 Labor Hours # of Section 3 Labor Hours # of Total Labor Hours # of Elevated Structures # of Substantially Rehabilitated Units # ELI Households (0-30% AMI) Activity funds eligible for DREF (Ike Only) #Units with other green **#Units deconstructed** #Sites re-used **#Units exceeding Energy Star** #Units with bus/rail access #Low flow showerheads #Low flow toilets **#Units with solar panels** #Dishwashers replaced #Clothes washers replaced #Refrigerators replaced #Light fixtures (outdoors) replaced #Light Fixtures (indoors) replaced #Replaced hot water heaters #Replaced thermostats #Efficient AC added/replaced #High efficiency heating plants #Additional Attic/Roof Insulation

Proposed budgets for organizations carrying out Activity:

Responsible OrganizationOrganization TypeProposed BudgetTexas General Land OfficeState Agency\$ 432,130,108.43

1411

1

1

705

Location Description:

#Energy Star Replacement Windows

of Properties

Activities to take place throughout in the City of Houston. Zip Codes 77001 - 77009, 77011 - 77051, 77053 - 77096, 77098, 77099, 77339, 77345, 77373, 77377, 77489 and 77530.

Activity Description:

Provider may perform housing implementation services, at the discretion of the GLO, to assist the GLO in the operation of Housing Assistance Program(s) in The City of Houston. These activities will meet low to moderate income national objective.



Environmental Assessment: UNDERWAY

Environmental Reviews: None

Activity Attributes
Subject to Section 3 Requirements: Yes

Activity Supporting Documents: None



Grantee Activity Number: HAP[Houston]_HMID_UN

Activity Title: City of Houston HAP

Activity Type:

Rehabilitation/reconstruction of residential structures

Project Number:

0013

Projected Start Date:

12/15/2020

Project Draw Block by HUD:

Not Blocked

Activity Draw Block by HUD:

Not Blocked

Block Drawdown By Grantee:

Not Blocked

National Objective:

Urgent Need: A community development need having a particular urgency because existing conditions pose a serious and immediate

threat to the health and welfare of the community

Activity Status:

Under Way

Project Title:

State-Managed City of Houston

Projected End Date:

07/31/2026

Project Draw Block Date by HUD:

Activity Draw Block Date by HUD:

Total Budget:

Grant Number Total Budget Most Impacted and Distressed Budget

\$ 49,707,699.97

B-17-DM-48-0001 \$ 48,171,091.59 \$ 48,171,091.59 B-18-DP-48-0001 \$ 1,536,608.38 \$ 1,536,608.38

<u>Total:</u> **\$49,707,699.97**

Other Funds: \$ 0.00

Total: \$ 49,707,699.97

Benefit Report Type:

Direct (Households)

Ancillary Activities

None

Projected Beneficiaries	Total	Low	Mod	Low/Mod%
# Renter Households				0.0
# Owner Households	605		605	100.00
# of Households	605		605	100.00

Projected Accomplishments Total



# of Singlefamily Units	605
# of Multifamily Units	
# of Housing Units	605
# of Targeted Section 3 Labor Hours	1
# of Section 3 Labor Hours	1
# of Total Labor Hours	1
# of Elevated Structures	302
# of Substantially Rehabilitated Units	
# ELI Households (0-30% AMI)	
Activity funds eligible for DREF (Ike Only)	
#Units with other green	
#Units deconstructed	
#Sites re-used	
#Units exceeding Energy Star	
#Units with bus/rail access	
#Low flow showerheads	
#Low flow toilets	
#Units with solar panels	
#Dishwashers replaced	
#Clothes washers replaced	
#Refrigerators replaced	
#Light fixtures (outdoors) replaced	
#Light Fixtures (indoors) replaced	
#Replaced hot water heaters	
#Replaced thermostats	
#Efficient AC added/replaced	
#High efficiency heating plants	

Proposed budgets for organizations carrying out Activity:

Responsible OrganizationOrganization TypeProposed BudgetTexas General Land OfficeState Agency\$ 49,707,699.97

Location Description:

#Additional Attic/Roof Insulation
#Energy Star Replacement Windows

of Properties

Activities to take place throughout in the City of Houston. Zip Codes 77001 - 77009, 77011 - 77051, 77053 - 77096, 77098, 77099, 77339, 77345, 77373, 77377, 77489 and 77530.

Activity Description:

Provider may perform housing implementation services, at the discretion of the GLO, to assist the GLO in the operation of Housing Assistance Program(s) in The City of Houston. These activities will meet the urgent need national objective.



Environmental Assessment: UNDERWAY

Environmental Reviews: None

Activity Attributes

Subject to Section 3 Requirements: Yes

Activity Supporting Documents: None

Project # / 0014 / State-Managed Harris County Flood Control District



Grantee Activity Number: HCFCD DA HMID LMI 24-033-000-E072

Activity Title: Flood and Drainage

Activity Type:

Rehabilitation/reconstruction of public facilities

Project Number:

0014

Projected Start Date:

04/01/2024

Project Draw Block by HUD:

Not Blocked

Activity Draw Block by HUD:

Not Blocked

Block Drawdown By Grantee:

Not Blocked

National Objective:

Low/Mod: Benefit to low- and moderate-income persons/families

Activity Status:

Under Way

Project Title:

State-Managed Harris County Flood

Projected End Date:

02/28/2028

Project Draw Block Date by HUD:

Activity Draw Block Date by HUD:

Total Budget:

Grant Number Total Budget

B-17-DM-48-0001 \$ 0.00

B-18-DP-48-0001 \$ 224,819,260.78

Total: **\$ 224,819,260.78**

Other Funds: \$ 0.00

Total: \$ 224,819,260.78 Most Impacted and Distressed Budget

\$ 0.00

1366

\$ 224,819,260.78

\$ 224,819,260.78

Benefit Report Type:

Area Benefit (Census)

Ancillary Activities

None

Projected Accomplishments Total # of Targeted Section 3 Labor Hours 1 # of Section 3 Labor Hours

of Total Labor Hours # of Elevated Structures



of public facilities 8

LMI%: 66.48

Proposed budgets for organizations carrying out Activity:

Responsible Organization Organization Proposed Budget

Harris County Local Government \$ 0.00

HARRIS COUNTY FLOOD CONTROL Local Government \$ 224,819,260.78

Location Description:

Construction for the Arbor Oaks Stormwater Detention Basin shall take place in Harris County approximately 400 feet east from Vogel Creek at Cypress Grove Ln.

Construction for the Brookglen Stormwater Detention Basin - Phase 2 project shall take place in Harris County approximately 250 feet south of Ashwyne Ln to Oakhaven Ln.

Construction for the Isom Storm Water Detention Basin project shall take place in Harris County approximately 500 feet south of Isom St, west of Aldine Westfield Rd, and north of Halls Bayou.

Construction for the Stormwater Detention Basin along Jackson Bayou project shall take place in Harris County approximately 450 feet southeast of the San Jacinto River Authority Canal at Jackson Bayou and northeast along Jackson Bayou from Runneburg Rd to San Jacinto River Authority Canal then east to Ramsey Rd.

Construction for the Lauder Storm Water Detention Basin Phase II Compartment 2 project shall take place in Harris County north of Juella Dr, south of Aycliff Dr, and approximately 100 feet east of Greenranch Rd.

Construction for Keegans Bayou Stormwater Detention Basin near Old Richmond Road – Phase 1 shall take place in Harris County at Keegans Bayou Detention Basin 2-2 east of Synott Rd and north of Keegans Bayou.

Construction for Greens Bayou Mid-Reach Channel Conveyance Improvements shall take place in Harris County approximately 1041' east of Aldine Westfield Rd.

Construction for Dinner Creek Stormwater Detention Basin – Phase 1 shall take place in Harris County at Dinner Creek SW and SE basin cells.

Activity Description:

Harris County Flood Control District shall construct a stormwater detention basin. Construction will include excavation; grading; modification of existing spillway; incorporation of weirs, outfall structures, interceptor structures, backslope swales, and pilot channels; installation of slope stability and ripraps; and completion of associated appurtenances for the Arbor Oaks Stormwater Detention Basin project.

Harris County Flood Control District shall construct a stormwater detention basin. Construction will include excavation, building up of earthen berms, a drainage system including swales, a filter dam, channel lining, an interceptor structure, widening of existing channel, increasing underground storm sewers, anchored sodding, and completion of all associated appurtenances for the Brookglen Stormwater Detention Basin – Phase 2 project.

Harris County Flood Control District shall construct a stormwater detention basin. Construction will include excavation; grading; backslope swales; concrete interceptor structures and channels; installation of a weir, slope stability, and pipe outfalls; modification of an existing spillway; and completion of associated appurtenances for the Isom Storm Water Detention Basin project.

Harris County Flood Control District shall construct a stormwater detention basin and channel conveyance improvements. Construction will include excavation; incorporation of weirs, outfall structures, backslope swales, interceptor structures, grading, and sodding; installation of slope stability and riprap; removal and replacement of asphalt, subbase, and pavement; installation of box culverts, pipes, headwalls, and wingwalls; and completion of associated appurtenances for the Stormwater Detention Basin along Jackson Bayou project.

Harris County Flood Control District shall construct a dry bottom basin. Construction sill include excavation, slope shaping, pilot channels, access path for maintenance, water quality structure, subsurface piping, drainage structures, and completion of associated appurtenances for the Lauder Storm Water Detention Basin Phase II Compartment 2 project.

Harris County Flood Control District shall construct a stormwater detention basin within the Brays Bayou watershed. Construction will include excavation and earth work; installation of concrete pilot channel and lining, backslope swales, interceptor structures, anchored sodding, erosion control, rip rap, outfall pipe, and flap gate; and completion of associated appurtenances for the Keegans Bayou Stormwater Detention Basin near Old Richmond Road – Phase 1 project.

Harris County Flood Control District shall construct a channel bank along with depth improvements. Construction improvements will include bank slope reshaping; installation of concrete lining of both side slopes, maintenance berm, and backslope interceptor system; outfall pipe replacement; utility adjustments; and completion of associated appurtenances for the Greens Bayou Mid-Reach Channel Conveyance Improvements project.



Harris County Flood Control District shall expand the existing southwest and southeast basin cells, converting them from dry bottom to wet bottom basins. Construction will include demolition of existing basin concrete lining, excavation, construction of an upgraded inlet weir and gated outlet, construction of erosion protection, installation of RCP equalizer piping/structures with junction box between the southern basin cells, and completion of associated appurtenances for the Dinner Creek Stormwater Detention Basin – Phase 1 project.

These activities meet the low- to moderate-income national objective through the use of census tracts and block groups.

Environmental Reviews: Activity Attributes Subject to Section 3 Requirements:	Yes		
Activity Supporting Documents:		None	



Grantee Activity Number: HCFCD_DA_HMID_UN_24-033-000-E072

Activity Title: Flood and Drainage

Activity Type:

Rehabilitation/reconstruction of public facilities

Project Number:

0014

Projected Start Date:

04/01/2024

Project Draw Block by HUD:

Not Blocked

Activity Draw Block by HUD:

Not Blocked

Block Drawdown By Grantee:

Not Blocked

National Objective:

Urgent Need: A community development need having a particular urgency because existing conditions pose a serious and immediate

threat to the health and welfare of the community

Activity Status:

Under Way

Project Title:

State-Managed Harris County Flood

Projected End Date:

02/28/2028

Project Draw Block Date by HUD:

Activity Draw Block Date by HUD:

Total Budget:

Grant Number Total Budget Most Impacted and Distressed Budget

B-17-DM-48-0001 \$ 0.00 \$ 0.00

B-18-DP-48-0001 \$ 97,214,602.22 \$ 97,214,602.22

Total: \$ 97,214,602.22 \$ 97,214,602.22

Other Funds: \$ 0.00

Total: \$ 97,214,602.22

Benefit Report Type:

Area Benefit (Census)

Ancillary Activities

None

Projected Accomplishments	Total
# of Targeted Section 3 Labor Hours	1
# of Section 3 Labor Hours	1
# of Total Labor Hours	1



of Elevated Structures

of Non-business Organizations benefitting

of public facilities 2

Proposed budgets for organizations carrying out Activity:

Responsible Organization Organization Proposed Budget

Harris County Local Government \$ 0.00

HARRIS COUNTY FLOOD CONTROL Local Government \$ 97,214,602.22

Location Description:

Construction for the East TC Jester Detention Basin project shall take place in Harris County south of Cypresswood Drive and east of TC Jester Blvd.

Construction for the Kludge Stormwater Detention Basin - Phase 3 shall take place in Harris County 400 ft southeast of Pierce Drive and east of the existing detention basin.

Service areas for each project are distinct.

Activity Description:

Harris County Flood Control District shall construct a stormwater detention basin. Construction will include excavation; grading; incorporation of weirs, outfall structures, backslope swales, interceptor structures, silt fence, channel lining, pipe outfalls, headwalls, and wingwalls; installation of manholes, slope stability, and riprap; and completion of associated appurtenances for the East TC Jester Detention Basin Project.

Harris County Flood Control District shall construct a stormwater detention basin. Construction will include excavation, an interceptor structures, concrete channel lining, riprap, anchored sod, cement stabilized sand, and completion of associated appurtenances for the Kluge Stormwater Detention Basin – Phase 3.

These activities meet the urgent need national objective through the use of census tracts and block groups.

Environmental Assessment: UNDERWAY

Environmental Reviews: None

Activity Attributes: None

Activity Supporting Documents: None

Project # / 5555 / Program Income Transfer



Grantee Activity Number: HC PI Transfer

HC Program Income Transfer Activity Activity Title:

Activity Type:

Program Income Transfer to CDBG Entitlement

Project Number:

5555

Projected Start Date:

04/09/2025

Project Draw Block by HUD:

Not Blocked

Activity Draw Block by HUD:

Not Blocked

Block Drawdown By Grantee:

Not Blocked

National Objective:

Not Applicable (for Planning/Administration or Unprogrammed

Funds only)

Activity Status:

Planned

Project Title:

Program Income Transfer

Projected End Date:

02/28/2028

Project Draw Block Date by HUD:

Activity Draw Block Date by HUD:

Total Budget:

Grant Number Total Budget Most Impacted and Distressed Budget

B-17-DM-48-0001 \$ 0.00 \$ 0.00 B-18-DP-48-0001 \$ 0.00 \$ 0.00 Total: \$ 0.00 \$ 0.00

Other Funds: \$ 0.00 Total: \$ 0.00

Benefit Report Type:

NA

Ancillary Activities

None

Proposed budgets for organizations carrying out Activity:

Responsible Organization Organization Type Proposed Budget



Texas General Land Office State Agency \$ 0.00

Location Description:

Activity Description:

This activity will serve as the placeholder for Harris County to retain the Program Income generated by transferring to its annual CDBG program.

Environmental Assessment: EXEMPT

Environmental Reviews: None

Activity Attributes: None



Grantee Activity Number: HC_ProgramIncomeTransfer

Activity Title: HC Program Income Transfer Activity

Activity Type:

Program Income Transfer to CDBG Entitlement

Project Number:

5555

Projected Start Date:

04/10/2025

Project Draw Block by HUD:

Not Blocked

Activity Draw Block by HUD:

Not Blocked

Block Drawdown By Grantee:

Not Blocked

National Objective:

Not Applicable (for Planning/Administration or Unprogrammed Funds only)

Activity Status:

Under Way

Project Title:

Program Income Transfer

Projected End Date:

02/28/2028

Project Draw Block Date by HUD:

Activity Draw Block Date by HUD:

Total Budget:

Grant Number Total Budget Most Impacted and Distressed Budget

B-17-DM-48-0001 \$ 8,955,179.92 \$ 0.00 B-18-DP-48-0001 \$ 0.00 \$ 0.00

<u>Total:</u> **\$ 8,955,179.92 \$ 0.00**

Other Funds: \$ 0.00

Total: \$ 8,955,179.92

Benefit Report Type:

NA

Ancillary Activities

None

Proposed budgets for organizations carrying out Activity:

Responsible Organization Organization Type Proposed Budget



Harris, County Local Government \$ 0.00

Texas General Land Office State Agency \$ 0.00

Location Description:

Activity Description:

Placeholder activity to transfer Program Income generated by Harris County to its annual CDBG Program.

Environmental Assessment: EXEMPT

Environmental Reviews: None

Activity Attributes: None



Grantee Activity Number: Planning[H5b] 24-159-001-

E580 TexasA&MUniversity-12172024100705

Activity Title: Planning

Activity Type:

Program Income Transfer to CDBG Entitlement

Project Number:

5555

Projected Start Date:

07/10/2024

Project Draw Block by HUD:

Not Blocked

Activity Draw Block by HUD:

Not Blocked

Block Drawdown By Grantee:

Not Blocked

National Objective:

Not Applicable (for Planning/Administration or Unprogrammed Funds only)

Activity Status:

Under Way

Project Title:

Program Income Transfer

Projected End Date:

07/31/2027

Project Draw Block Date by HUD:

Activity Draw Block Date by HUD:

Total Budget:

Grant Number	Total Budget	Most Impacted and Distressed Budget
B-17-DM-48-0001	\$ 0.00	\$ 0.00
B-18-DP-48-0001	\$ 0.00	\$ 0.00
<u>Total:</u>	<u>\$ 0.00</u>	<u>\$ 0.00</u>
Other Funds:	\$ 0.00	
Total:	\$ 0.00	

Benefit Report Type:

NΑ

Ancillary Activities

None



Proposed budgets for organizations carrying out Activity:

Responsible Organization

Organization Type

Proposed Budget

TEXAS A&M ENGINEERING EXPERIMENT STATION

Other

\$ 0.00

Location Description:

This activity will occur at the Texas A&M University Engineering Experiment Station and will benefit the impacted areas of the Hurricane Harvey disaster.

Activity Description:

The subrecipient will build and test alternative housing options to determine if there are innovative solutions for accommodating disaster survivors, including LMI individuals, that are cost-effective, safe, secure, and allow for faster construction.

Environmental Assessment: EXEMPT

Environmental Reviews: None

Activity Attributes: None

Activity Supporting Documents: None

Project #/

9999 / Restricted Balance



Grantee Activity Number: Error-delete-12202023180609

Activity Title: Sewer Facilities

Activity Type:

Construction/reconstruction of water/sewer lines or systems

Project Number:

9999

Projected Start Date:

12/14/2023

Project Draw Block by HUD:

Not Blocked

Activity Draw Block by HUD:

Not Blocked

Block Drawdown By Grantee:

Not Blocked

National Objective:

Low/Mod: Benefit to low- and moderate-income persons/families

Activity Status:

Cancelled

Project Title:

Restricted Balance

Projected End Date:

03/31/2027

Project Draw Block Date by HUD:

Activity Draw Block Date by HUD:

08/18/2026 by Steven Edwards

rotar Buageti		
Grant Number	Total Budget	Most Impacted and Distressed Budget
B-17-DM-48-0001	\$ 0.00	\$ 0.00
B-18-DP-48-0001	\$ 0.00	\$ 0.00
<u>Total:</u>	<u>\$ 0.00</u>	\$ 0.00
Other Funds:	\$ 0.00	
Total:	\$ 0.00	

Benefit Report Type:

Area Benefit (Census)

Ancillary Activities

None

Projected Accomplishments

of Targeted Section 3 Labor Hours

of Section 3 Labor Hours

of Total Labor Hours

of public facilities

Total



LMI%:	64.8
-------	------

Proposed budgets for organizations carrying out Activity:

Port Arthur Unknown \$ 0.00

Location Description:

Construction shall take place in the City of Port Arthur at Region 1 and Region 2.

Activity Description:

Error-wrong grant

Environmental Assessment: UNDERWAY

Environmental Reviews: None

Activity Attributes

Subject to Section 3 Requirements: Yes



Grantee Activity Number: HAP[CAPCOG]_HMID_UN-02182022160330

Activity Title: HAP - CAPCOG

Activity Type:

Rehabilitation/reconstruction of residential structures

Project Number:

9999

Projected Start Date:

09/13/2018

Project Draw Block by HUD:

Not Blocked

Activity Draw Block by HUD:

Not Blocked

Block Drawdown By Grantee:

Not Blocked

National Objective:

Urgent Need: A community development need having a particular urgency because existing conditions pose a serious and immediate

threat to the health and welfare of the community

Activity Status:

Under Way

Project Title:Restricted Balance

Projected End Date:

06/30/2022

Project Draw Block Date by HUD:

Activity Draw Block Date by HUD:

08/18/2024 by Denise Hall

Total	Budget:
-------	----------------

Grant Number	Total Budget	Most Impacted and Distressed Budget
B-17-DM-48-0001	\$ 0.00	\$ 0.00
B-18-DP-48-0001	\$ 0.00	\$ 0.00
<u>Total:</u>	<u>\$ 0.00</u>	<u>\$ 0.00</u>
Other Funds:	\$ 0.00	
Total:	\$ 0.00	

Benefit Report Type:

Direct (Households)

Ancillary Activities

None

Projected Beneficiaries Total Low Mod Low/Mod%

Owner Households 0.0
of Households 0.0

Projected Accomplishments Total

of Singlefamily Units



of Housing Units

of Targeted Section 3 Labor Hours

of Section 3 Labor Hours

of Total Labor Hours

of Elevated Structures

of Substantially Rehabilitated Units

ELI Households (0-30% AMI)

Activity funds eligible for DREF (Ike Only)

#Units with other green

#Units deconstructed

#Sites re-used

#Units exceeding Energy Star

#Units with bus/rail access

#Low flow showerheads

#Low flow toilets

#Units with solar panels

#Dishwashers replaced

#Clothes washers replaced

#Refrigerators replaced

#Light fixtures (outdoors) replaced

#Light Fixtures (indoors) replaced

#Replaced hot water heaters

#Replaced thermostats

#Efficient AC added/replaced

#High efficiency heating plants

#Additional Attic/Roof Insulation

#Energy Star Replacement Windows

of Properties

Proposed budgets for organizations carrying out Activity:

Responsible Organization

Organization Type

Proposed Budget

Texas General Land Office

State Agency

\$ 0.00

Location Description:

Activities to take place throughout the Capital Area Council of Governments (CAPCOG) Council of Governments (COG).

Activity Description:

Provider may perform housing implementation services, at the discretion of the GLO, to assist the GLO in the operation of Housing Assistance Program(s) in designated regions for eligible counties. These activities will meet the urgent need national objective.



Environmental Assessment	: UNDERWAY			
Environmental Reviews:	None			
Activity Attributes:	None			
Activity Supporting Documents	:	None		



Grantee Activity Number: HAP[CTCOG]_SMID_LMI-12102021094836

Activity Title: HAP - CTCOG

Activity Type:

Rehabilitation/reconstruction of residential structures

Project Number:

9999

Projected Start Date:

09/12/2018

Project Draw Block by HUD:

Not Blocked

Activity Draw Block by HUD:

Not Blocked

Block Drawdown By Grantee:

Not Blocked

National Objective:

Low/Mod: Benefit to low- and moderate-income persons/families

Activity Status:

Cancelled

Project Title:Restricted Balance

Projected End Date:

06/29/2022

Project Draw Block Date by HUD:

Activity Draw Block Date by HUD:

08/18/2024 by Denise Hall

Total	Budget:
Grant	Number

Grant Number Total Budget Most Impacted and Distressed Budget

 B-17-DM-48-0001
 \$ 0.00
 \$ 0.00

 B-18-DP-48-0001
 \$ 0.00
 \$ 0.00

 Total:
 \$ 0.00
 \$ 0.00

Other Funds: \$ 0.00 Total: \$ 0.00

Benefit Report Type:

Direct (Households)

Ancillary Activities

None

Projected Beneficiaries Total Low Mod Low/Mod%

Owner Households 0.0
of Households 0.0

Projected Accomplishments Total

of Singlefamily Units

of Housing Units



Proposed budgets for organizations carrying out Activity:

Responsible Organization Organization Type Proposed Budget

Texas General Land Office State Agency \$ 0.00

Location Description:

The Council of Governments ("COG") regions assigned under this Work Order are the Alamo Area Council of Governments ("AACOG"), Brazos Valley Council of Governments ("BVCOG"), Capital Area Council of Governments ("CAPCOG"), Central Texas Council of Governments ("CTCOG"), and Golden Crescent Regional Planning Commission ("GCRPC"), collectively known as the Central / Golden Crescent Region.

Activity Description:

Provider may perform housing implementation services, at the discretion of the GLO, to assist the GLO in the operation of Housing Assistance Program(s)("HAP") in designated regions for eligible counties.

Activity Supporting Documents:	None
Activity Attributes: No	one
Environmental Reviews:	None
Environmental Assessment:	UNDERWAY



Grantee Activity Number: HCAcqG DA LMI 19-147-002-B490-

09162021104152

Activity Title: HC SF Affordable Housing Preservation

Activity Type: Activity Status:

Acquisition - general Cancelled

Project Number:9999

Restricted Balance

Projected Start Date: Projected End Date:

02/10/2019 08/15/2024

Project Draw Block by HUD: Project Draw Block Date by HUD:

Not Blocked

Activity Draw Block by HUD: Activity Draw Block Date by HUD:

Not Blocked 08/18/2024 by Denise Hall

Block Drawdown By Grantee:

Not Blocked

National Objective:

Low/Mod: Benefit to low- and moderate-income persons/families

Total Budget:

 Grant Number
 Total Budget
 Most Impacted and Distressed Budget

 B-17-DM-48-0001
 \$ 0.00
 \$ 0.00

 B-18-DP-48-0001
 \$ 0.00
 \$ 0.00

B-18-DP-48-0001 \$ 0.00 \$ 0.00 Total: \$ **0.00** \$ **0.00**

Other Funds: \$ 0.00

Total: \$ 0.00

Benefit Report Type:

Direct (Households)

Ancillary Activities

None

Projected BeneficiariesTotalLowModLow/Mod%# Owner Households0.0# of Households0.0

of Permanent John Created

of Permanent Jobs Created 0.0

Projected Accomplishments Total



of Singlefamily Units

of Housing Units

Total acquisition compensation to owners

of Parcels acquired voluntarily

of Parcels acquired by admin settlement

of Parcels acquired by condemnation

of buildings (non-residential)

of Properties

Proposed budgets for organizations carrying out Activity:

Responsible OrganizationOrganization TypeProposed BudgetHarris, CountyLocal Government\$ 0.00

Location Description:

Subrecipient shall carry out the following housing activities in the County of Harris.

Activity Description:

Environmental Reviews:

Subrecipient will offer a Single Family Affordable Housing Preservation Program. The program will acquire single family properties, rehabilitate them, and resell them to eligible households. This program seeks to preserve the supply of affordable housing as affordable units are removed from housing supply chain due to severe damage; buyout; foreclosure; predatory investors who buy cheap, flip and sell at a high profit; and abandonment. Additional information will be in Subrecipient's Single Family Affordable Housing Preservation Program (AHPP) Guidelines.

Environmental Assessment:	UNDERWAY

None

Activity Attributes: None



Grantee Activity Number: HCAcqG DA UN 19-147-002-B490-

09162021104345

Activity Title: HC SF Affordable Housing Preservation

Activity Type: Activity Status:

Acquisition - general Cancelled

Project Number: Project Title:
9999

Restricted Balance

Projected Start Date: Projected End Date:

02/10/2019 08/15/2024

Project Draw Block by HUD: Project Draw Block Date by HUD:

Not Blocked

Activity Draw Block by HUD: Activity Draw Block Date by HUD:

Not Blocked 08/18/2024 by Denise Hall

Block Drawdown By Grantee:

Not Blocked

National Objective:

Urgent Need: A community development need having a particular urgency because existing conditions pose a serious and immediate threat to the health and welfare of the community

Total Budget:

Grant Number Total Budget Most Impacted and Distressed Budget

B-17-DM-48-0001 \$ 0.00 \$ 0.00 B-18-DP-48-0001 \$ 0.00 \$ 0.00 Total: \$ 0.00 \$ 0.00

Other Funds: \$ 0.00 Total: \$ 0.00

Benefit Report Type:

Direct (Households)

Ancillary Activities

None

Projected Beneficiaries Total Low Mod Low/Mod%

Owner Households 0.0
of Households 0.0

Projected Accomplishments Total



of Singlefamily Units

of Housing Units

Total acquisition compensation to owners

of Parcels acquired voluntarily

of Parcels acquired by admin settlement

of Parcels acquired by condemnation

of buildings (non-residential)

of Properties

Proposed budgets for organizations carrying out Activity:

Responsible OrganizationOrganization TypeProposed BudgetHarris, CountyLocal Government\$ 0.00

Location Description:

Subrecipient shall carry out the following housing activities in the County of Harris.

Activity Description:

Subrecipient will offer a Single Family Affordable Housing Preservation Program. The program will acquire single family properties, rehabilitate them, and resell them to eligible households. This program seeks to preserve the supply of affordable housing as affordable units are removed from housing supply chain due to severe damage; buyout; foreclosure; predatory investors who buy cheap, flip and sell at a high profit; and abandonment. Additional information will be in Subrecipient's Single Family Affordable Housing Preservation Program (AHPP) Guidelines.

Enviro	nmental	Assessment:	UNDERWAY

Environmental Reviews: None

Activity Attributes: None



Grantee Activity Number: HCBP_DA_UN_19-147-002-B490_ACQ-

12032021094158

Activity Title: HC Buyout & Acquisition

Activity Type: Activity Status:

Acquisition - buyout of residential properties Cancelled

Project Number: Project Title:
9999 Restricted Balance

Projected Start Date: Projected End Date:

02/09/2019 08/14/2024

Project Draw Block by HUD: Project Draw Block Date by HUD:

Not Blocked

Activity Draw Block by HUD: Activity Draw Block Date by HUD:

Not Blocked 08/18/2024 by Denise Hall

Block Drawdown By Grantee:

Not Blocked

National Objective:

Urgent Need: A community development need having a particular urgency because existing conditions pose a serious and immediate threat to the health and welfare of the community

Total Budget:

Grant Number	Total Budget	Most Impacted and Distressed Budget
B-17-DM-48-0001	\$ 0.00	\$ 0.00
B-18-DP-48-0001	\$ 0.00	\$ 0.00
<u>Total:</u>	<u>\$ 0.00</u>	<u>\$ 0.00</u>
Other Funds:	\$ 0.00	
Total:	\$ 0.00	

Benefit Report Type:

Direct (Households)

Ancillary Activities

None

Projected Beneficiaries

Total

Low Mod

Low/Mod%

Owner Households

of Households 0.0

Projected Accomplishments Total



of Singlefamily Units

of Housing Units

Activity funds eligible for DREF (Ike Only)

Total acquisition compensation to owners

of Parcels acquired voluntarily

of Parcels acquired by admin settlement

of Parcels acquired by condemnation

of Properties

Proposed budgets for organizations carrying out Activity:

Responsible Organization Organization Type Proposed Budget
Harris, County Local Government \$ 0.00

Location Description:

Activities shall take place in Harris County. Zip Codes 77001 - 77009, 77011-77096, 77098-77099, 77336, 77338-77339, 77345, 77346, 77357, 77373, 77375, 77377, 77379, 77383, 77388, 77389, 77396, 77401, 77411, 77413, 77429, 77433, 77447, 77449, 77450, 77477, 77479, 77484, 77489, 77491, 77493, 77494, 77502 - 77508, 77520 - 77521, 77523, 77530, 77532, 77536, 77546, 77547, 77562, 77571, 77572, 77581, 77586, 77587 and 77598.

Activity Description:

Harris County will offer buyout assistance for households and commercial properties. Assistance will be provided to homeowners and commercial property owners who are located in a floodplain or reside in a repetitive flood area and who agree to relocate to outside the floodplain or a location of reduced flood risk. These activities will meet the urgent need national objective.

Environmental Assessment:	UNDERWAY

Environmental Reviews: None

Activity Attributes: None



Grantee Activity Number: HouBP_DA_UN_19-147-001-B489-

08122021093854

Activity Title: HOU Buyout

Activity Type:

Acquisition - buyout of residential properties

Project Number:

9999

Projected Start Date:

01/04/2019

Project Draw Block by HUD:

Not Blocked

Activity Draw Block by HUD:

Not Blocked

Block Drawdown By Grantee:

Not Blocked

National Objective:

Urgent Need: A community development need having a particular urgency because existing conditions pose a serious and immediate

threat to the health and welfare of the community

Activity Status:

Cancelled

Project Title:Restricted Balance

Projected End Date:

08/16/2024

Project Draw Block Date by HUD:

Activity Draw Block Date by HUD:

08/18/2024 by Denise Hall

Total Budget:

Grant Number	Total Budget	Most Impacted and Distressed Budget
B-17-DM-48-0001	\$ 0.00	\$ 0.00
B-18-DP-48-0001	\$ 0.00	\$ 0.00
<u>Total:</u>	<u>\$ 0.00</u>	<u>\$ 0.00</u>
Other Funds:	\$ 0.00	
Total:	\$ 0.00	

Benefit Report Type:

Direct (Households)

Ancillary Activities

None

Projected BeneficiariesTotalLowModLow/Mod%# Owner Households1000.00# of Households1000.00

Projected Accomplishments Total



of Singlefamily Units100# of Housing Units100# of Properties100

Proposed budgets for organizations carrying out Activity:

Responsible Organization Organization Type Proposed Budget

Houston, City of Local Government \$ 0.00

Location Description:

Property located in a Disaster Risk Reduction Area (DRRA), repetitive flood risk area or Floodplain.

None

Activity Description:

Environmental Reviews:

The Subrecipient will provide a Buyout Program to remove homes from the housing stock that are in areas with a high risk of flooding or in areas at high risk of flooding for Low- to Moderate-Income ("LMI") individual households affected by Hurricane Harvey. The Subrecipient may offer buyouts to Low- to Moderate Income individual households under the Low- to Moderate Buyout (LMB) or Low- to Moderate Income Housing Incentive (LMHI) or urgent need (UN), thus satisfying the criteria listed in Section 104(b)(3) of the Housing and Community Development Act of 1974, as amended (42 U.S.C. 5304(b)(3)). Project Delivery and Administration costs, as defined in the State of Texas Plan for Disaster Recovery, enacted May 1, 2018, as amended, will not exceed ten percent (10%) and two percent (2%), respectively, of the total grant allocation. An environmenta review must be conducted at all locations prior to the execution and commencement of work.

amended, will not exceed ten percent (10	ined in the State of Texas Plan for Disaster Recovery, enacted May 1, 2018, as 0%) and two percent (2%), respectively, of the total grant allocation. An environmental prior to the execution and commencement of work.
Environmental Assessment:	UNDERWAY

Activity Attributes: None



Grantee Activity Number: HouHoAP[AcqG] DA LMI 19-147-001-B489-

08122021094037

Activity Title: HOU HAP Acquistion

Activity Type: Activity Status:

Acquisition - general Cancelled

Project Number:9999

Restricted Balance

Projected Start Date: Projected End Date:

01/18/2019 08/16/2024

Project Draw Block by HUD: Project Draw Block Date by HUD:

Not Blocked

Activity Draw Block by HUD: Activity Draw Block Date by HUD:

Not Blocked 08/18/2024 by Denise Hall

Block Drawdown By Grantee:

Not Blocked

National Objective:

Low/Mod: Benefit to low- and moderate-income persons/families

Total Budget:

Grant Number	Total Budget	Most Impacted and Distressed Budget
B-17-DM-48-0001	\$ 0.00	\$ 0.00
B-18-DP-48-0001	\$ 0.00	\$ 0.00
<u>Total:</u>	<u>\$ 0.00</u>	<u>\$ 0.00</u>
Other Funds:	\$ 0.00	
Total:	\$ 0.00	

Benefit Report Type:

Direct (Households)

Ancillary Activities

None

Projected Beneficiaries	Total	Low	Mod	Low/Mod%
# Owner Households				0.0
# of Households				0.0
# of Permanent Jobs Created				0.0

Projected Accomplishments Total



of Singlefamily Units

of Housing Units

Total acquisition compensation to owners

of Parcels acquired voluntarily

of Parcels acquired by admin settlement

of Parcels acquired by condemnation

of buildings (non-residential)

of Properties

Proposed budgets for organizations carrying out Activity:

Responsible OrganizationOrganization TypeProposed BudgetHouston, City ofLocal Government\$ 0.00

Location Description:

Housing activities shall take place in the City of Houston.

Activity Description:

The Subrecipient may elect to voluntarily acquire single family homes for rehabilitation or reconstruction. The home acquired may then be reconstructed through the Single-Family Development Program or rehabilitated or reconstructed by partners. These homes would then be offered for sale to Low to Moderate homebuyers or to another homeowner with a damaged home. It is estimated that the Acquisition option may acquire an estimated thirty-eight (38) homes. Assistance will be provided to homeowners located in a floodplain or residing in a repetitive flood area that agree to relocate outside of the floodplain. The Relocation incentive assistance will be offered. Applicant may receive post-disaster fair market value, which may include incentives. However, incentives may not be given to applicants that move into disaster-impacted floodplains.

Environmental Assessment	: UNDERWAY		
Environmental Reviews:	None		
Activity Attributes:	None		
Activity Supporting Documents:		None	



Grantee Activity Number: HouHoAP[HM] DA LMI 19-147-001-B489-

08122021094814

Activity Title: HOU HAP Homeowner Managed Rehab. and

Recon.

Activity Type: Activity Status:

Rehabilitation/reconstruction of residential structures Cancelled

Project Number:9999

Restricted Balance

Projected Start Date: Projected End Date:

01/18/2019 08/16/2024

Project Draw Block by HUD: Project Draw Block Date by HUD:

Not Blocked

Activity Draw Block by HUD: Activity Draw Block Date by HUD:

Not Blocked 08/18/2024 by Denise Hall

Block Drawdown By Grantee:

Not Blocked

National Objective:

Low/Mod: Benefit to low- and moderate-income persons/families

Total Budget:

Grant Number Total Budget Most Impacted and Distressed Budget

B-17-DM-48-0001 \$ 0.00 \$ 0.00 B-18-DP-48-0001 \$ 0.00 \$ 0.00 Total: **\$ 0.00 \$ 0.00**

Other Funds: \$ 0.00

Total: \$ 0.00

Benefit Report Type:

Direct (Households)

Ancillary Activities

None

Projected Beneficiaries Total Low Mod Low/Mod%

Owner Households 0.0
of Households 0.0

Projected Accomplishments Total

of Singlefamily Units



of Housing Units

of Targeted Section 3 Labor Hours

of Section 3 Labor Hours

of Total Labor Hours

of Elevated Structures

of Substantially Rehabilitated Units

ELI Households (0-30% AMI)

Activity funds eligible for DREF (Ike Only)

#Units with other green

#Units deconstructed

#Sites re-used

#Units exceeding Energy Star

#Units with bus/rail access

#Low flow showerheads

#Low flow toilets

#Units with solar panels

#Dishwashers replaced

#Clothes washers replaced

#Refrigerators replaced

#Light fixtures (outdoors) replaced

#Light Fixtures (indoors) replaced

#Replaced hot water heaters

#Replaced thermostats

#Efficient AC added/replaced

#High efficiency heating plants

#Additional Attic/Roof Insulation

#Energy Star Replacement Windows

of Properties

Proposed budgets for organizations carrying out Activity:

Responsible Organization

Organization Type

Proposed Budget

Houston, City of Local Government \$ 0.00

Location Description:

Housing activities shall take place in the City of Houston.

Activity Description:

The Subrecipient will provide a Homeowner Managed Rehabilitation option for two hundred forty (240) households of which it is estimated that two hundred forty (240) will be Low to Moderate Income households. The Subrecipient will assist homeowners to manage their own rehabilitation process and will provide construction advisory services for homeowners. The program will allow homeowners who have started the process and are under contract with a contractor at the time of application but need financial assistance to complete repairs. Homeowners will select their own licensed and insured contractor(s) and contract verifications, subject to approval and verification by the Subrecipient.



Environmental Assessment: UNDERWAY

Environmental Reviews: None

Activity Attributes: None



Grantee Activity Number: HouHoAP[HM] DA UN 19-147-001-B489-

08122021094913

Activity Title: HOU HAP Homeowner Managed Rehab. and

Recon.

Activity Type:

Rehabilitation/reconstruction of residential structures

Project Number:

9999

Projected Start Date:

01/18/2019

Project Draw Block by HUD:

Not Blocked

Activity Draw Block by HUD:

Not Blocked

Block Drawdown By Grantee:

Not Blocked

National Objective:

Urgent Need: A community development need having a particular urgency because existing conditions pose a serious and immediate

threat to the health and welfare of the community

Activity Status:

Cancelled

Project Title:

Restricted Balance

Projected End Date:

08/16/2024

Project Draw Block Date by HUD:

Activity Draw Block Date by HUD:

08/18/2024 by Denise Hall

Total Budget:

Grant Number Total Budget Most Impacted and Distressed Budget

B-17-DM-48-0001 \$ 0.00 \$ 0.00 B-18-DP-48-0001 \$ 0.00 \$ 0.00 Total: \$ 0.00

Other Funds: \$ 0.00 Total: \$ 0.00

Benefit Report Type:

Direct (Households)

Ancillary Activities

None

Projected Beneficiaries Total Low Mod Low/Mod%

Owner Households 0.0
of Households 0.0



Projected Accomplishments

of Singlefamily Units

of Housing Units

of Targeted Section 3 Labor Hours

of Section 3 Labor Hours

of Total Labor Hours

of Elevated Structures

of Substantially Rehabilitated Units

ELI Households (0-30% AMI)

Activity funds eligible for DREF (Ike Only)

#Units with other green

#Units deconstructed

#Sites re-used

#Units exceeding Energy Star

#Units with bus/rail access

#Low flow showerheads

#Low flow toilets

#Units with solar panels

#Dishwashers replaced

#Clothes washers replaced

#Refrigerators replaced

#Light fixtures (outdoors) replaced

#Light Fixtures (indoors) replaced

#Replaced hot water heaters

#Replaced thermostats

#Efficient AC added/replaced

#High efficiency heating plants

#Additional Attic/Roof Insulation

#Energy Star Replacement Windows

of Properties

Proposed budgets for organizations carrying out Activity:

Responsible Organization

Organization Type

Proposed Budget

Houston, City of

Local Government

Total

\$ 0.00

Location Description:

Housing activities shall take place in the City of Houston.

Activity Description:

The Subrecipient will provide a Homeowner Managed Rehabilitation option for two hundred eighty-one (281) urgent need households. The Subrecipient will assist homeowners to manage their own rehabilitation process and will provide construction advisory services for homeowners. The program will allow homeowners who have started the process and are under contract with a contractor at the time of application but need financial



assistance to complete repairs. Homeowners will select their own licensed and insured contractor(s) and contract verifications, subject to approval and verification by the Subrecipient.

Environmental Assessment: UNDERWAY

Environmental Reviews: None

Activity Attributes: None



Grantee Activity Number: HouHoAP[IMAO]_DA_LMI_19-147-001-B489-

08122021095026

Activity Title: HOU HAP Interim Mortgage Assistance

Activity Type: Activity Status:

Rehabilitation/reconstruction of residential structures Cancelled

Project Number:9999

Restricted Balance

Projected Start Date: Projected End Date:

01/18/2019 08/16/2024

Project Draw Block by HUD: Project Draw Block Date by HUD:

Not Blocked

Activity Draw Block by HUD: Activity Draw Block Date by HUD:

Not Blocked 08/18/2024 by Denise Hall

Block Drawdown By Grantee:

Not Blocked

National Objective:

Low/Mod: Benefit to low- and moderate-income persons/families

\$ 0.00

Total Budget:

Grant Number	Total Budget	Most Impacted and Distressed Budget
B-17-DM-48-0001	\$ 0.00	\$ 0.00
B-18-DP-48-0001	\$ 0.00	\$ 0.00
<u>Total:</u>	<u>\$ 0.00</u>	<u>\$ 0.00</u>
Other Funds:	\$ 0.00	

Benefit Report Type:

Direct (Households)

Ancillary Activities

None

Total:

Projected Beneficiaries

Total

Low

Mod

Low/Mod%

0.0

of Households 0.0

Projected Accomplishments Total

of Singlefamily Units



of Housing Units

of Targeted Section 3 Labor Hours

of Section 3 Labor Hours

of Total Labor Hours

of Elevated Structures

of Substantially Rehabilitated Units

ELI Households (0-30% AMI)

Activity funds eligible for DREF (Ike Only)

#Units with other green

#Units deconstructed

#Sites re-used

#Units exceeding Energy Star

#Units with bus/rail access

#Low flow showerheads

#Low flow toilets

#Units with solar panels

#Dishwashers replaced

#Clothes washers replaced

#Refrigerators replaced

#Light fixtures (outdoors) replaced

#Light Fixtures (indoors) replaced

#Replaced hot water heaters

#Replaced thermostats

#Efficient AC added/replaced

#High efficiency heating plants

#Additional Attic/Roof Insulation

#Energy Star Replacement Windows

of Properties

Proposed budgets for organizations carrying out Activity:

Responsible Organization

Organization Type

Proposed Budget

Houston, City of

Local Government

\$ 0.00

Location Description:

Housing activities shall take place in the City of Houston.

Activity Description:

The Subrecipient will offer interim mortgage assistance for an estimated three hundred eighty-five (385) households of which it is estimated that three hundred eighty-five (385) will be Low to Moderate Income households. Assistance will be provided to homeowners being served under the Homeowner Assistance Program who are making both a mortgage payment on their storm-damaged home and making a rental payment for their temporary home. These homeowners may be eligible to receive up to twenty (20) months of assistance based on the lesser of their monthly mortgage and temporary rental housing payments. This option may be considered when the rehabilitation or reconstruction of a home extends beyond three (3) months,



during which mortgage payments may be due, but the home remains uninhabitable. Determination of reasonable and necessary award amounts, including duplication of benefits calculation, retroactive eligibility, and specific performance milestones for the rehabilitation/reconstruction of homes, will be established in the program guidelines.

Environmental Assessment: UNDERWAY

Environmental Reviews: None

Activity Attributes: None



Grantee Activity Number: HouHoAP[IMAO] DA UN 19-147-001-B489-

08122021095131

Activity Title: HOU HAP Interim Mortgage Assistance

Activity Type: Activity Status:

Rehabilitation/reconstruction of residential structures Cancelled

Project Number:9999

Restricted Balance

Projected Start Date: Projected End Date:

01/18/2019 08/16/2024

Project Draw Block by HUD: Project Draw Block Date by HUD:

Activity Draw Block by HUD: Activity Draw Block Date by HUD:

Not Blocked 08/18/2024 by Denise Hall

Block Drawdown By Grantee:

Not Blocked

Not Blocked

National Objective:

Urgent Need: A community development need having a particular urgency because existing conditions pose a serious and immediate threat to the health and welfare of the community

Total Budget:

-		
Grant Number	Total Budget	Most Impacted and Distressed Budget
B-17-DM-48-0001	\$ 0.00	\$ 0.00
B-18-DP-48-0001	\$ 0.00	\$ 0.00
<u>Total:</u>	<u>\$ 0.00</u>	<u>\$ 0.00</u>
Other Funds:	\$ 0.00	
Total:	\$ 0.00	

Benefit Report Type:

Direct (Households)

Ancillary Activities

None

Projected Beneficiaries

Total

Low

Mod

Low/Mod%

0.0

of Households 0.0

Projected Accomplishments Total



of Singlefamily Units

of Housing Units

of Targeted Section 3 Labor Hours

of Section 3 Labor Hours

of Total Labor Hours

of Elevated Structures

of Substantially Rehabilitated Units

ELI Households (0-30% AMI)

Activity funds eligible for DREF (Ike Only)

#Units with other green

#Units deconstructed

#Sites re-used

#Units exceeding Energy Star

#Units with bus/rail access

#Low flow showerheads

#Low flow toilets

#Units with solar panels

#Dishwashers replaced

#Clothes washers replaced

#Refrigerators replaced

#Light fixtures (outdoors) replaced

#Light Fixtures (indoors) replaced

#Replaced hot water heaters

#Replaced thermostats

#Efficient AC added/replaced

#High efficiency heating plants

#Additional Attic/Roof Insulation

#Energy Star Replacement Windows

of Properties

Proposed budgets for organizations carrying out Activity:

Responsible Organization

Organization Type

Proposed Budget

Houston, City of

Local Government

\$ 0.00

Location Description:

Housing activities shall take place in the City of Houston.

Activity Description:

The Subrecipient will offer interim mortgage assistance for an estimated ninety-five (95) urgent need households. Assistance will be provided to homeowners being served under the Homeowner Assistance Program who are making both a mortgage payment on their storm-damaged home and making a rental payment for their temporary home. These homeowners may be eligible to receive up to twenty (20) months of assistance based on the lesser of their monthly mortgage and temporary rental housing payments. This option



may be considered when the rehabilitation or reconstruction of a home extends beyond three (3) months, during which mortgage payments may be due, but the home remains uninhabitable. Determination of reasonable and necessary award amounts, including duplication of benefits calculation, retroactive eligibility, and specific performance milestones for the rehabilitation/reconstruction of homes, will be established in the program guidelines.

Environmental Assessment: UNDERWAY

Environmental Reviews: None

Activity Attributes: None



Grantee Activity Number: INF HMID LMB 20-065-136-

C491 MontgomeryCounty ACQ-

05162024145542

Activity Title: Buyout Program

Activity Type: Activity Status:

Acquisition - general Cancelled

Project Number:9999

Restricted Balance

Projected Start Date: Projected End Date:

07/14/2020 08/31/2024

Project Draw Block by HUD: Project Draw Block Date by HUD:

Not Blocked

Activity Draw Block by HUD: Activity Draw Block Date by HUD:

Not Blocked

Block Drawdown By Grantee:

Not Blocked

National Objective:

Low/Mod: Benefit to low- and moderate-income persons/families

Total Budget:

Grant Number Total Budget Most Impacted and Distressed Budget

 B-17-DM-48-0001
 \$ 0.00
 \$ 0.00

 B-18-DP-48-0001
 \$ 0.00
 \$ 0.00

 Total:
 \$ 0.00
 \$ 0.00

Other Funds: \$ 0.00
Total: \$ 0.00

Benefit Report Type:

Direct (Households)

Ancillary Activities

Responsible Organization	Grant Number	Activity Type	Project #	RLF	Activity #	Activity Title	PIA Name	Primary
Fort Bend County	P-17-TX-48- HIM1	Acquisition - general	0006		INF_HMID_LMI_20- 065-092- C257_FortBendCou nty_ACQ	Acquisition		
Texas General Land Office	P-17-TX-48- HIM1	Acquisition - general	0006		INF_HMID_LMI_Gr anteeSupport[H5b]_ ACQ	Infrastructure Grantee Support for Subrecipient		Y



Responsible Organization	Grant Number	Activity Type	Project #	RLF	Activity #	Activity Title	PIA Name	Primary
Texas General Land Office	P-17-TX-48- HIM1	Acquisition - general	0006		INF_HMID_LMI_Gr anteeSupport[H5b]_ ACQ	HMID LMI Acquisition - General Activities		Y

Projected Beneficiaries	Total	Low	Mod	Low/Mod%
# Renter Households				0.0
# Owner Households				0.0
# of Households				0.0
# of Permanent Jobs Created				0.0

Total

Projected Accomplishments

of Singlefamily Units

Of Single anning Office

of Multifamily Units

of Housing Units

Total acquisition compensation to owners

of Parcels acquired voluntarily

of Parcels acquired by admin settlement

of Parcels acquired by condemnation

of buildings (non-residential)

of Properties

Proposed budgets for organizations carrying out Activity:

Responsible OrganizationOrganization TypeProposed BudgetMontgomeryUnknown\$ 0.00Montgomery CountyLocal Government\$ 0.00

Location Description:

Activities shall take place in Montgomery County. Zip Codes 77301 - 77306, 77316, 77318, 77328, 77333, 77339, 77535 - 77538, 77365, 77372, 77378, 77380 - 77382, 77384 - 77386, 77387 and 77447.

Activity Description:

Environmental Reviews:

Montgomery County will provide an acquisition program for residential properties affected by Hurricane Harvey. Assistance will be provided to residential property owners who are located in a floodway or reside in a repetitive flood area and who agree to relocate to outside the floodway or a location of reduced flood risk. These activities will meet low to moderate income national objective.

Environmental Assessment:	UNDERWAY	

Activity Attributes: None

Activity Supporting Documents: None



Environmental Reviews: None

Grantee Activity Number: INF HMID UN 20-065-120-C407 Vidor F&D-

06152023172551

Activity Title: Flood and Drainage Facilities

Activity Type: Activity Status:

Rehabilitation/reconstruction of a public improvement Cancelled

Project Number:9999

Restricted Balance

Projected Start Date: Projected End Date:

06/15/2020 12/31/2024

Project Draw Block by HUD: Project Draw Block Date by HUD:

Not Blocked

Activity Draw Block by HUD: Activity Draw Block Date by HUD:

Not Blocked 08/18/2024 by Denise Hall

Block Drawdown By Grantee:

Not Blocked

National Objective:

Urgent Need: A community development need having a particular urgency because existing conditions pose a serious and immediate threat to the health and welfare of the community

Total Budget	Most Impacted and Distressed Budget
\$ 0.00	\$ 0.00
\$ 0.00	\$ 0.00
<u>\$ 0.00</u>	<u>\$ 0.00</u>
\$ 0.00	
\$ 0.00	
	\$ 0.00 \$ 0.00 \$ 0.00 \$ 0.00

Benefit Report Type:

Area Benefit (Census)



Ancillary Activities

None

Projected Beneficiaries
of Persons

Total
Low Mod Low/Mod%
0.0

Projected Accomplishments
of Elevated Structures

LMI%:

21.57

Proposed budgets for organizations carrying out Activity:

Responsible OrganizationOrganization TypeProposed BudgetVidorUnknown\$ 0.00

Location Description:

Construction shall take place in the City of Vidor at S. Dewitt Road.

Activity Description:

The City of Vidor shall install new storm sewer pipe; replace storm sewer culverts; regrade roadside ditches; install outfall ditches and inlet boxes; provide fill and embankment work, topsoil, and associated pavement repair; and shall complete all associated appurtenances. These activities will meet the urgent need national objective.

Environmental Assessment: UNDERWAY

Environmental Reviews: None

Activity Attributes: None



Grantee Activity Number: LBAP[Subrecipient Reserve]-

11022023164011

Activity Title: Local Buyout and Acquisition Program

Activity Type: Activity Status:

Acquisition - buyout of residential properties Cancelled

Project Number:9999

Restricted Balance

Projected Start Date: Projected End Date:

04/28/2019 09/30/2023

Project Draw Block by HUD: Project Draw Block Date by HUD:

Not Blocked

Activity Draw Block by HUD: Activity Draw Block Date by HUD:

Not Blocked

Block Drawdown By Grantee:

Not Blocked

National Objective:

Low/Mod: Benefit to low- and moderate-income persons/families

Total Budget:

Grant Number	Total Budget	Most Impacted and Distressed Budget
B-17-DM-48-0001	\$ 0.00	\$ 0.00
B-18-DP-48-0001	\$ 0.00	\$ 0.00
<u>Total:</u>	<u>\$ 0.00</u>	<u>\$ 0.00</u>
Other Funds:	\$ 0.00	
Total:	\$ 0.00	

Benefit Report Type:

Direct (Person)

Ancillary Activities

None

Projected Beneficiaries

Total

Low

Mod

Low/Mod%

of Persons

Projected Accomplishments Total

of Singlefamily Units

of Housing Units



Activity funds eligible for DREF (Ike Only)
Total acquisition compensation to owners
of Parcels acquired voluntarily
of Parcels acquired by admin settlement
of Parcels acquired by condemnation
of Properties

Proposed budgets for organizations carrying out Activity:

Proposed budgets for or	gamzations carrying out A	ctivity:	
Responsible Organization		Organization Type	Proposed Budge
Texas General Land Office		State Agency	\$ 0.00
Location Description:			
Local Buyout/Acquisition Program	for areas impacted by the disaster.		
Activity Description:			
Local Buyout/Acquisition Program	for areas impacted by the disaster.		
Environmental Assessmo	ent:		
Environmental Reviews:	None		
Activity Attributes:	None		
Activity Supporting Docume	nts: None		



Grantee Activity Number: LBAP HMID LMH 20-066-022-

C166 RoseCity DPA-04102024105923

Activity Title: Acquisition Program - Down-Payment

Assistance

Activity Type:

Homeownership Assistance to low- and moderate-income

Project Number:

9999

Projected Start Date:

02/10/2020

Project Draw Block by HUD:

Not Blocked

Activity Draw Block by HUD:

Not Blocked

Block Drawdown By Grantee:

Not Blocked

National Objective:

Low/Mod: Benefit to low- and moderate-income persons/families

Activity Status:

Cancelled

Project Title:

Restricted Balance

Projected End Date:

04/30/2024

Project Draw Block Date by HUD:

Activity Draw Block Date by HUD:

Total Budget:

Grant Number Total Budget Most Impacted and Distressed Budget

\$ 0.00

B-17-DM-48-0001 \$ 0.00 \$ 0.00 B-18-DP-48-0001 \$ 0.00 \$ 0.00

 Total:
 \$ 0.00

 Other Funds:
 \$ 0.00

 Total:
 \$ 0.00

Benefit Report Type:

Direct (Households)

Ancillary Activities

None

Projected Beneficiaries Total Low Mod Low/Mod%

Owner Households 0.0
of Households 0.0

Projected Accomplishments Total

of Singlefamily Units



Responsible OrganizationOrganization TypeProposed BudgetRose CityUnknown\$ 0.00

Location Description:

Activities shall take place in the City of Rose City. Zip Code 77662.

Activity Description:

The City if Rose City will provide an acquisition program for residential dwellings affected by Hurricane Harvey. Assistance will be provided to homeowners who are located in a floodplain or reside in a repetitive flood area and who agree to relocate to outside the floodplain or a location of reduced flood risk. These activities will meet low to moderate income national objective.

Environmental Assessment: EXEMPT

Environmental Reviews: None

Activity Attributes: None

Activity Supporting Documents: None



Grantee Activity Number: LBAP HMID LMH 20-066-025-

C202 BridgeCity DPA-02022024102342

Activity Title: Buyout Program - Homeownership Assistance

Activity Type: Activity Status:

Homeownership Assistance to low- and moderate-income Cancelled

Project Number:9999

Restricted Balance

Projected Start Date: Projected End Date:

01/26/2020 12/31/2024

Project Draw Block by HUD: Project Draw Block Date by HUD:

Not Blocked

Activity Draw Block by HUD: Activity Draw Block Date by HUD:

Not Blocked

Block Drawdown By Grantee:

Not Blocked

National Objective:

Low/Mod: Benefit to low- and moderate-income persons/families

Total Budget:

Grant Number	Total Budget	Most Impacted and Distressed Budget
B-17-DM-48-0001	\$ 0.00	\$ 0.00
B-18-DP-48-0001	\$ 0.00	\$ 0.00
<u>Total:</u>	<u>\$ 0.00</u>	<u>\$ 0.00</u>
Other Funds:	\$ 0.00	
Total:	\$ 0.00	

Benefit Report Type:

Direct (Households)

Ancillary Activities

None

Projected Beneficiaries

Total

Low

Mod

Low/Mod%

0.0

of Households 0.0

Projected Accomplishments Total

of Singlefamily Units



of Multifamily Units # of Housing Units

Proposed budgets for organizations carrying out Activity:

Bridge City Local Government \$ 0.00

Location Description:

Activities shall take place in the City of Bridge City. Zip Code 77611.

Activity Description:

The City of Bridge City will provide an acquisition and buyout program for residential dwellings affected by Hurricane Harvey. Assistance will be provided to homeowners who are located in a floodplain or reside in a repetitive flood area and who agree to relocate to outside the floodplain or a location of reduced flood risk. These activities will meet low to moderate income national objective.

Environmental Assessment: UNDERWAY

Environmental Reviews: None

Activity Attributes: None



Grantee Activity Number: LBAP_HMID_LMH_20-066-031-

C225 Jasper RA-09062023130013

Activity Title: Buyout Program - Relocation Assistance

Activity Type: Activity Status:

Relocation payments and assistance Cancelled

Project Number:9999

Restricted Balance

Projected Start Date: Projected End Date:

03/11/2020 02/28/2025

Project Draw Block by HUD: Project Draw Block Date by HUD:

Not Blocked

Activity Draw Block by HUD: Activity Draw Block Date by HUD:

Not Blocked

Block Drawdown By Grantee:

Not Blocked

National Objective:

Low/Mod: Benefit to low- and moderate-income persons/families

Total Budget:

•		
Grant Number	Total Budget	Most Impacted and Distressed Budget
B-17-DM-48-0001	\$ 0.00	\$ 0.00
B-18-DP-48-0001	\$ 0.00	\$ 0.00
<u>Total:</u>	<u>\$ 0.00</u>	<u>\$ 0.00</u>
Other Funds:	\$ 0.00	
Total:	\$ 0.00	

Benefit Report Type:

Direct (Households)

Ancillary Activities

Projected Beneficiaries	Total	Low	Mod	Low/Mod%
# Renter Households				0.0
# Owner Households				0.0
# of Households				0.0



Responsible Organization

Activity Supporting Documents:

Jaspei		Officiown	\$ 0.00
Location Description:			
Activities shall take place in the	City of Jasper. Zip Code 7595	51.	
Activity Description:			
provided to homeowners who a	re located in a floodplain or res	al dwellings affected by Hurricane Harvey side in a repetitive flood area and who ag ies will meet low to moderate income nati	ree to relocate to outside
Environmental Assessı	ment:		
Environmental Reviews:	None		
Activity Attributes:	None		

None

Organization Type

Proposed Budget



Grantee Activity Number: LBAP HMID LMH 20-066-038-

C251 RoseHill DPA-11022023163703

Activity Title: Acquisition Program - Down-Payment

Assistance

Activity Type: Activity Status:

Homeownership Assistance to low- and moderate-income Cancelled

Project Number:9999

Restricted Balance

Projected Start Date: Projected End Date:

06/05/2020 12/31/2024

Project Draw Block by HUD: Project Draw Block Date by HUD:

Not Blocked

Activity Draw Block by HUD: Activity Draw Block Date by HUD:

Not Blocked

Block Drawdown By Grantee:

Not Blocked

National Objective:

Low/Mod: Benefit to low- and moderate-income persons/families

Total Budget:

Grant Number Total Budget Most Impacted and Distressed Budget

B-17-DM-48-0001 \$ 0.00 \$ 0.00 B-18-DP-48-0001 \$ 0.00 \$ 0.00 Total: **\$ 0.00 \$ 0.00**

Other Funds: \$ 0.00
Total: \$ 0.00

Benefit Report Type:

Direct (Households)

Ancillary Activities

None

Projected Beneficiaries Total Low Mod Low/Mod%

Owner Households 0.0
of Households 0.0

Projected Accomplishments Total

of Singlefamily Units



Responsible Organization Organization Type Proposed Budget

Rose Hill Acres, City of Local Government \$ 0.00

Location Description:

Activities shall take place in the City of Rose Hill Acres. Zip Codes 77567.

Activity Description:

The City of Rose Hill will provide an acquisition program for residential dwellings affected by Hurricane Harvey. Assistance will be provided to homeowners who are located in a floodplain or reside in a repetitive flood area and who agree to relocate to outside the floodplain or a location of reduced flood risk. These activities will meet low to moderate income national objective.

Environmental Assessment: UNDERWAY

Environmental Reviews: None

Activity Attributes: None



Grantee Activity Number: LBAP HMID LMHI 20-066-038-C251 RoseHill-

11022023163829

Activity Title: Acquisition Program - Housing Incentives

Activity Type: Activity Status:

Housing incentives to encourage resettlement Cancelled

Project Number:9999

Restricted Balance

Projected Start Date: Projected End Date:

06/04/2020 12/31/2024

Project Draw Block by HUD: Project Draw Block Date by HUD:

Not Blocked

Activity Draw Block by HUD: Activity Draw Block Date by HUD:

Not Blocked

Block Drawdown By Grantee:

Not Blocked

National Objective:

Low/Mod: Benefit to low- and moderate-income persons/families

Total Budget:

Total Budget	Most Impacted and Distressed Budget
\$ 0.00	\$ 0.00
\$ 0.00	\$ 0.00
<u>\$ 0.00</u>	<u>\$ 0.00</u>
\$ 0.00	
\$ 0.00	
	\$ 0.00 \$ 0.00 \$ 0.00 \$ 0.00

Benefit Report Type:

Direct (Households)

Ancillary Activities

None

Projected Beneficiaries	Total	Low	Mod	Low/Mod%
# Renter Households				0.0
# Owner Households				0.0
# of Households				0.0

Projected Accomplishments Total



of Singlefamily Units
of Multifamily Units
of Housing Units

Responsible Organization

Organization Type

Proposed Budget

Rose Hill Acres, City of

Local Government

\$ 0.00

Location Description:

Activities shall take place in the City of Rose Hill Acres. Zip Codes 77567.

Activity Description:

The City of Rose Hill will provide an acquisition program for residential dwellings affected by Hurricane Harvey. Assistance will be provided to homeowners who are located in a floodplain or reside in a repetitive flood area and who agree to relocate to outside the floodplain or a location of reduced flood risk. These activities will meet low to moderate income national objective.

Environmental Assessment: UNDERWAY

Environmental Reviews: None

Activity Attributes: None



Grantee Activity Number: LBAP_HMID_LMHI_20-066-038-

C251 RoseHill RA-11022023163738

Activity Title: Acquisition Program - Relocation Assistance

Activity Type: Activity Status:

Relocation payments and assistance Cancelled

Project Number:9999

Restricted Balance

Projected Start Date: Projected End Date:

06/05/2020 12/31/2024

Project Draw Block by HUD: Project Draw Block Date by HUD:

Not Blocked

Activity Draw Block by HUD: Activity Draw Block Date by HUD:

Not Blocked

Block Drawdown By Grantee:

Not Blocked

National Objective:

Low/Mod: Benefit to low- and moderate-income persons/families

Total Budget:

•		
Grant Number	Total Budget	Most Impacted and Distressed Budget
B-17-DM-48-0001	\$ 0.00	\$ 0.00
B-18-DP-48-0001	\$ 0.00	\$ 0.00
<u>Total:</u>	<u>\$ 0.00</u>	<u>\$ 0.00</u>
Other Funds:	\$ 0.00	
Total:	\$ 0.00	

Benefit Report Type:

Direct (Households)

Ancillary Activities

Projected Beneficiaries	Total	Low	Mod	Low/Mod%
# Owner Households	11		11	100.00
# of Households	11		11	100.00



Responsible OrganizationOrganization TypeProposed BudgetRose Hill Acres, City ofLocal Government\$ 0.00

Location Description:

Activities shall take place in the City of Rose Hill Acres. Zip Codes 77567.

Activity Description:

The City of Rose Hill will provide an acquisition program for residential dwellings affected by Hurricane Harvey. Assistance will be provided to homeowners who are located in a floodplain or reside in a repetitive flood area and who agree to relocate to outside the floodplain or a location of reduced flood risk. These activities will meet low to moderate income national objective.

Environmental Assessment	: UNDERWAY		
Environmental Reviews:	None		
Activity Attributes:	None		
Activity Supporting Documents		None	



Grantee Activity Number: LBAP_HMID_LMHI_20-066-039-C258_Orange-

11022023163907

Activity Title: Acquisition Program - Housing Incentives

Activity Type: Activity Status:

Housing incentives to encourage resettlement Cancelled

Project Number:9999

Restricted Balance

Projected Start Date: Projected End Date:

02/25/2020 12/31/2024

Project Draw Block by HUD: Project Draw Block Date by HUD:

Not Blocked

Activity Draw Block by HUD: Activity Draw Block Date by HUD:

Not Blocked

Block Drawdown By Grantee:

Not Blocked

National Objective:

Low/Mod: Benefit to low- and moderate-income persons/families

Total Budget:

Grant Number	Total Budget	Most Impacted and Distressed Budget
B-17-DM-48-0001	\$ 0.00	\$ 0.00
B-18-DP-48-0001	\$ 0.00	\$ 0.00
<u>Total:</u>	<u>\$ 0.00</u>	<u>\$ 0.00</u>
Other Funds:	\$ 0.00	
Total:	\$ 0.00	

Benefit Report Type:

Direct (Households)

Ancillary Activities

None

Projected Beneficiaries	Total	Low	Mod	Low/Mod%
# Renter Households				0.0
# Owner Households				0.0
# of Households				0.0

Projected Accomplishments Total



#	of	Singlefamily Units
#	of	Multifamily Units
#	٥f	Housing Units

Responsible Organization Organization Type Proposed Budget

Orange Unknown \$ 0.00

Location Description:

Activities shall take place in the City of Orange. Zip Codes 77630 and 77632.

Activity Description:

The City of Orange will provide an acquisition program for residential dwellings affected by Hurricane Harvey. Assistance will be provided to homeowners who are located in a floodplain or reside in a repetitive flood area and who agree to relocate to outside the floodplain or a location of reduced flood risk. These activities will meet low to moderate income national objective.

Environmental Assessment: UNDERWAY

Environmental Reviews: None

Activity Attributes: None



Grantee Activity Number: LBAP HMID UN 20-066-008-

C043 TexasCity HI-03142024132957

Activity Title: Buyout Program - Housing Incentives

Activity Type: Activity Status:

Housing incentives to encourage resettlement Cancelled

Project Number:9999

Restricted Balance

Projected Start Date: Projected End Date:

11/13/2019 02/29/2024

Project Draw Block by HUD: Project Draw Block Date by HUD:

Not Blocked

Activity Draw Block by HUD: Activity Draw Block Date by HUD:

Not Blocked

Block Drawdown By Grantee:

Not Blocked

National Objective:

Urgent Need: A community development need having a particular urgency because existing conditions pose a serious and immediate threat to the health and welfare of the community

Total Budget:

Grant Number	Total Budget	Most Impacted and Distressed Budget
B-17-DM-48-0001	\$ 0.00	\$ 0.00
B-18-DP-48-0001	\$ 0.00	\$ 0.00
<u>Total:</u>	<u>\$ 0.00</u>	<u>\$ 0.00</u>
Other Funds:	\$ 0.00	
Total:	\$ 0.00	

Benefit Report Type:

Direct (Households)

Ancillary Activities

Projected Beneficiaries	Total	Low	Mod	Low/Mod%
# Renter Households				0.0
# Owner Households				0.0
# of Households				0.0



Pro	iected	Accom	plishments
	CULCU	ACCUIII	Diigiiiidiica

of Singlefamily Units

of Multifamily Units

of Housing Units

Proposed budgets for organizations carrying out Activity:

Responsible Organization Organization Type Proposed Budget

Total

Texas City Unknown \$ 0.00

Location Description:

Activities shall take place in the City of Texas City. Zip Codes 77539,77568,77590 - 77592 and 77951.

Activity Description:

The City of Texas City will provide a buyout program for residential dwellings affected by Hurricane Harvey. Assistance will be provided to homeowners who are located in a floodplain or reside in a repetitive flood area and who agree to relocate to outside the floodplain or a location of reduced flood risk. These activities will meet the urgent need national objective.

Environmental Assessment: EXEMPT

Environmental Reviews: None

Activity Attributes: None



Grantee Activity Number: LBAP_HMID_UN_20-066-010-

C063 FayetteCounty HI-11022023163938

Under Way

Activity Title: Buyout Program - Housing Incentives

Activity Type: Activity Status:

Housing incentives to encourage resettlement

Project Number: Project Title:
9999 Restricted Balance

Projected Start Date: Projected End Date:

11/22/2019 04/30/2025

Project Draw Block by HUD: Project Draw Block Date by HUD:

Not Blocked

Activity Draw Block by HUD: Activity Draw Block Date by HUD:

Not Blocked

Block Dra

Block Drawdown By Grantee:

Not Blocked

National Objective:

Urgent Need: A community development need having a particular urgency because existing conditions pose a serious and immediate threat to the health and welfare of the community

Total Budget:

-		
Grant Number	Total Budget	Most Impacted and Distressed Budget
B-17-DM-48-0001	\$ 0.00	\$ 0.00
B-18-DP-48-0001	\$ 0.00	\$ 0.00
<u>Total:</u>	<u>\$ 0.00</u>	<u>\$ 0.00</u>
Other Funds:	\$ 0.00	
Total:	\$ 0.00	

Benefit Report Type:

Direct (Households)

Ancillary Activities

Projected Beneficiaries	Total	Low	Mod	Low/Mod%
# Renter Households				0.0
# Owner Households				0.0
# of Households				0.0



Projected Accomplishments

of Singlefamily Units

of Multifamily Units

of Housing Units

Proposed budgets for organizations carrying out Activity:

Responsible Organization

Organization Type

Total

Proposed Budget

Fayette, County of

Local Government

\$ 0.00

Location Description:

Activities shall take place in Fayette County. Zip Codes 78932, 78938, 78940, 78941, 78945, 78946, 78949, 78952, 78954, 78956, 78960, 78961 and 78963.

Activity Description:

Fayette County will provide a buyout program for residential dwellings affected by Hurricane Harvey. Assistance will be provided to homeowners who are located in a floodplain or reside in a repetitive flood area and who agree to relocate to outside the floodplain or a location of reduced flood risk. These activities will meet the urgent need national objective.

Environmental Assessment: EXEMPT

Environmental Reviews: None

Activity Attributes: None



Grantee Activity Number: LBAP HMID UN 20-066-025-

C202 BridgeCity DPA-02022024102520

Activity Title: Buyout Program - Homeownership Assistance

Activity Type: Activity Status:

Homeownership Assistance (with waiver only)

Cancelled

Project Number:9999

Restricted Balance

Projected Start Date: Projected End Date:

01/26/2020 12/31/2024

Project Draw Block by HUD: Project Draw Block Date by HUD:

Not Blocked

Activity Draw Block by HUD: Activity Draw Block Date by HUD:

Not Blocked

Block Drawdown By Grantee:

Not Blocked

National Objective:

Urgent Need: A community development need having a particular urgency because existing conditions pose a serious and immediate threat to the health and welfare of the community

Total Budget:

Grant Number	Total Budget	Most Impacted and Distressed Budget
B-17-DM-48-0001	\$ 0.00	\$ 0.00
B-18-DP-48-0001	\$ 0.00	\$ 0.00
<u>Total:</u>	<u>\$ 0.00</u>	\$ <u>0.00</u>
Other Funds:	\$ 0.00	
Total:	\$ 0.00	

Benefit Report Type:

Direct (Households)

Ancillary Activities

None

Projected Beneficiaries

Total Low Mod Low/Mod%

Owner Households

Total Low 0.0

of Households 0.0

Projected Accomplishments Total



#	of	Singlefamily Units
#	of	Multifamily Units
#	of	Housing Units

Responsible Organization Organization Type Proposed Budget

Bridge City Local Government \$ 0.00

Location Description:

Activities shall take place in the City of Bridge City. Zip Code 77611.

Activity Description:

The City of Bridge City will provide an acquisition and buyout program for residential dwellings affected by Hurricane Harvey. Assistance will be provided to homeowners who are located in a floodplain or reside in a repetitive flood area and who agree to relocate to outside the floodplain or a location of reduced flood risk. These activities will meet the urgent need national objective.

Environmental Assessment: UNDERWAY

Environmental Reviews: None

Activity Attributes: None



Grantee Activity Number: LBAP_HMID_UN_20-066-025-

C202 BridgeCity HI-02022024102659

Activity Title: Buyout Program - Housing Incentives

Activity Type: Activity Status:

Housing incentives to encourage resettlement Cancelled

Project Number:9999

Restricted Balance

Projected Start Date: Projected End Date:

01/26/2020 12/31/2024

Project Draw Block by HUD: Project Draw Block Date by HUD:

Not Blocked

Activity Draw Block by HUD: Activity Draw Block Date by HUD:

Not Blocked

Block Drawdown By Grantee:

Not Blocked

National Objective:

Urgent Need: A community development need having a particular urgency because existing conditions pose a serious and immediate threat to the health and welfare of the community

Total Budget:

-		
Grant Number	Total Budget	Most Impacted and Distressed Budget
B-17-DM-48-0001	\$ 0.00	\$ 0.00
B-18-DP-48-0001	\$ 0.00	\$ 0.00
<u>Total:</u>	<u>\$ 0.00</u>	<u>\$ 0.00</u>
Other Funds:	\$ 0.00	
Total:	\$ 0.00	

Benefit Report Type:

Direct (Households)

Ancillary Activities

Projected Beneficiaries	Total	Low	Mod	Low/Mod%
# Renter Households				0.0
# Owner Households				0.0
# of Households				0.0



Projected .	Accomp	olishments
-------------	--------	------------

of Singlefamily Units

of Multifamily Units

of Housing Units

Proposed budgets for organizations carrying out Activity:

Responsible Organization

Organization Type

Total

Proposed Budget

Bridge City

Local Government

\$ 0.00

Location Description:

Activities shall take place in the City of Bridge City. Zip Code 77611.

Activity Description:

The City of Bridge City will provide an acquisition and buyout program for residential dwellings affected by Hurricane Harvey. Assistance will be provided to homeowners who are located in a floodplain or reside in a repetitive flood area and who agree to relocate to outside the floodplain or a location of reduced flood risk. These activities will meet the urgent need national objective.

Environmental Assessment: UNDERWAY

Environmental Reviews: None

Activity Attributes: None



Grantee Activity Number: LBAP HMID UN 20-066-038-

C251 RoseHill DPA-08302023102816-

11022023160937

Activity Title: Acquisition Program - Down-Payment

Assistance

Activity Type: Activity Status:

Homeownership Assistance (with waiver only)

Cancelled

Project Number:9999

Restricted Balance

Projected Start Date: Projected End Date:

06/05/2020 12/31/2024

Project Draw Block by HUD: Project Draw Block Date by HUD:

Not Blocked

Activity Draw Block by HUD: Activity Draw Block Date by HUD:

Not Blocked

Block Drawdown By Grantee:

Not Blocked

National Objective:

Urgent Need: A community development need having a particular urgency because existing conditions pose a serious and immediate threat to the health and welfare of the community

Total Budget:

Grant Number Total Budget Most Impacted and Distressed Budget

B-17-DM-48-0001 \$ 0.00 \$ 0.00 B-18-DP-48-0001 \$ 0.00 \$ 0.00 Total: \$ 0.00

Other Funds: \$ 0.00 Total: \$ 0.00

Benefit Report Type:

Direct (Households)

Ancillary Activities

None

Projected Beneficiaries Total Low Mod Low/Mod%

Owner Households 0.0



of Households 0.0

Projected Accomplishments

Total

of Singlefamily Units

of Multifamily Units

of Housing Units

Proposed budgets for organizations carrying out Activity:

Responsible Organization Organization Type Proposed Budget

Rose Hill Acres, City of Local Government \$ 0.00

Location Description:

Activities shall take place in the City of Rose Hill Acres. Zip Codes 77567.

Activity Description:

The City of Rose Hill will provide an acquisition program for residential dwellings affected by Hurricane Harvey. Assistance will be provided to homeowners who are located in a floodplain or reside in a repetitive flood area and who agree to relocate to outside the floodplain or a location of reduced flood risk. These activities will meet the urgent need national objective.

Environmental Assessment: UNDERWAY

Environmental Reviews: None

Activity Attributes: None



Grantee Activity Number: LBAP HMID UN 20-066-038-

C251 RoseHill HI-11022023163812

Activity Title: Acquisition Program - Housing Incentives

Activity Type: Activity Status:

Housing incentives to encourage resettlement Cancelled

Project Number:9999

Restricted Balance

Projected Start Date: Projected End Date:

06/05/2020 12/31/2024

Project Draw Block by HUD: Project Draw Block Date by HUD:

Not Blocked

Activity Draw Block by HUD: Activity Draw Block Date by HUD:

Not Blocked

Block Drawdown By Grantee:

Not Blocked

National Objective:

Urgent Need: A community development need having a particular urgency because existing conditions pose a serious and immediate threat to the health and welfare of the community

Total Budget:

Grant Number	Total Budget	Most Impacted and Distressed Budget
B-17-DM-48-0001	\$ 0.00	\$ 0.00
B-18-DP-48-0001	\$ 0.00	\$ 0.00
<u>Total:</u>	<u>\$ 0.00</u>	<u>\$ 0.00</u>
Other Funds:	\$ 0.00	
Total:	\$ 0.00	

Benefit Report Type:

Direct (Households)

Ancillary Activities

Projected Beneficiaries	Total	Low	Mod	Low/Mod%
# Renter Households				0.0
# Owner Households				0.0
# of Households				0.0



Projected .	Accomp	olishments
-------------	--------	------------

of Singlefamily Units

of Multifamily Units

of Housing Units

Proposed budgets for organizations carrying out Activity:

Responsible Organization

Organization Type

Proposed Budget

Rose Hill Acres, City of

Local Government

Total

\$ 0.00

Location Description:

Activities shall take place in the City of Rose Hill Acres. Zip Codes 77567.

Activity Description:

The City of Rose Hill will provide an acquisition program for residential dwellings affected by Hurricane Harvey. Assistance will be provided to homeowners who are located in a floodplain or reside in a repetitive flood area and who agree to relocate to outside the floodplain or a location of reduced flood risk. These activities will meet the urgent need national objective.

Environmental Assessment: UNDERWAY

Environmental Reviews: None

Activity Attributes: None



Grantee Activity Number: LBAP HMID UN 20-066-038-

C251 RoseHill RA-11022023163721

Activity Title: Acquisition Program - Relocation Assistance

Activity Type: Activity Status:

Relocation payments and assistance Cancelled

Project Number:9999

Restricted Balance

Projected Start Date: Projected End Date:

06/05/2020 12/31/2024

Project Draw Block by HUD: Project Draw Block Date by HUD:

Not Blocked

Activity Draw Block by HUD: Activity Draw Block Date by HUD:

Not Blocked

Block Drawdown By Grantee:

Not Blocked

National Objective:

Urgent Need: A community development need having a particular urgency because existing conditions pose a serious and immediate threat to the health and welfare of the community

Total Budget:

Grant Number	Total Budget	Most Impacted and Distressed Budget
B-17-DM-48-0001	\$ 0.00	\$ 0.00
B-18-DP-48-0001	\$ 0.00	\$ 0.00
<u>Total:</u>	<u>\$ 0.00</u>	<u>\$ 0.00</u>
Other Funds:	\$ 0.00	
Total:	\$ 0.00	

Benefit Report Type:

Direct (Households)

Ancillary Activities

Projected Beneficiaries	Total	Low	Mod	Low/Mod%
# Renter Households				0.0
# Owner Households	4			0.00
# of Households	4			0.00



Responsible OrganizationOrganization TypeProposed BudgetRose Hill Acres, City ofLocal Government\$ 0.00

Location Description:

Activities shall take place in the City of Rose Hill Acres. Zip Codes 77567.

Activity Description:

Activity Supporting Documents:

The City of Rose Hill will provide an acquisition program for residential dwellings affected by Hurricane Harvey. Assistance will be provided to homeowners who are located in a floodplain or reside in a repetitive flood area and who agree to relocate to outside the floodplain or a location of reduced flood risk. These activities will meet the urgent need national objective.

Environmental Assess	sment: UNDERWAY
Environmental Reviews:	None
Activity Attributes:	None



Grantee Activity Number: LBAP_HMID_UN_20-066-039-C258_Orange_HI-

11022023163848

Activity Title: Acquisition Program - Housing Incentives

Activity Type: Activity Status:

Housing incentives to encourage resettlement Cancelled

Project Number:9999

Restricted Balance

Projected Start Date: Projected End Date:

02/25/2020 12/31/2024

Project Draw Block by HUD: Project Draw Block Date by HUD:

Not Blocked

Activity Draw Block by HUD: Activity Draw Block Date by HUD:

Not Blocked

Block Drawdown By Grantee:

Not Blocked

National Objective:

Urgent Need: A community development need having a particular urgency because existing conditions pose a serious and immediate threat to the health and welfare of the community

Total Budget:

-				
Grant Number	Total Budget	Most Impacted and Distressed Budget		
B-17-DM-48-0001	\$ 0.00	\$ 0.00		
B-18-DP-48-0001	\$ 0.00	\$ 0.00		
<u>Total:</u>	<u>\$ 0.00</u>	<u>\$ 0.00</u>		
Other Funds:	\$ 0.00			
Total:	\$ 0.00			

Benefit Report Type:

Direct (Households)

Ancillary Activities

Projected Beneficiaries	Total	Low	Mod	Low/Mod%
# Renter Households				0.0
# Owner Households				0.0
# of Households				0.0



Pro	ected	Accom	plishments	
	COLOG	ACCOIL	Dugilligire	Э.

of Singlefamily Units

of Multifamily Units

of Housing Units

Proposed budgets for organizations carrying out Activity:

Total

Orange Unknown \$ 0.00

Location Description:

Activities shall take place in the City of Orange. Zip Codes 77630 and 77632.

Activity Description:

The City of Orange will provide an acquisition program for residential dwellings affected by Hurricane Harvey. Assistance will be provided to homeowners who are located in a floodplain or reside in a repetitive flood area and who agree to relocate to outside the floodplain or a location of reduced flood risk. These activities will meet the urgent need national objective.

Environmental Assessment: UNDERWAY

Environmental Reviews: None

Activity Attributes: None



Grantee Activity Number: LBAP_HMID_UN_20-066-043-

C300 JasperCounty RA-07102024112816

Activity Title: Buyout Program - Relocation Assistance

Activity Type: Activity Status:

Relocation payments and assistance Cancelled

Project Number:9999

Restricted Balance

Projected Start Date: Projected End Date:

04/13/2020 06/30/2025

Project Draw Block by HUD: Project Draw Block Date by HUD:

Not Blocked

Activity Draw Block by HUD: Activity Draw Block Date by HUD:

Not Blocked

Block Drawdown By Grantee:

Not Blocked

National Objective:

Urgent Need: A community development need having a particular urgency because existing conditions pose a serious and immediate threat to the health and welfare of the community

Total Budget:

_		
Grant Number	Total Budget	Most Impacted and Distressed Budget
B-17-DM-48-0001	\$ 0.00	\$ 0.00
B-18-DP-48-0001	\$ 0.00	\$ 0.00
<u>Total:</u>	<u>\$ 0.00</u>	<u>\$ 0.00</u>
Other Funds:	\$ 0.00	
Total:	\$ 0.00	

Benefit Report Type:

Direct (Households)

Ancillary Activities

Projected Beneficiaries	Total	Low	Mod	Low/Mod%
# Renter Households				0.0
# Owner Households				0.0
# of Households				0.0



Proposed budgets for organizations carrying out Activity:

Responsible Organization

Organization Type

Proposed Budget

Jasper County

Local Government

\$ 0.00

Location Description:

Activities shall take place in Jasper County. Zip Codes 75931, 77951, 77956, 77612 and 77615.

Activity Description:

Jasper County will provide a buyout program for residential dwellings affected by Hurricane Harvey. Assistance will be provided to homeowners who are located in a floodplain or reside in a repetitive flood area and who agree to relocate to outside the floodplain or a location of reduced flood risk. These activities will meet low to moderate income national objective.

Environmental Assessment: EXEMPT

Environmental Reviews: None

Activity Attributes: None



Grantee Activity Number: LBAP_SMID_LMH_20-066-026-

C215 MilamCounty RA-08072024121227

Activity Title: Buyout Program - Relocation Assistance

Activity Type: Activity Status:

Relocation payments and assistance Cancelled

Project Number:9999

Restricted Balance

Projected Start Date: Projected End Date:

02/05/2020 02/28/2025

Project Draw Block by HUD: Project Draw Block Date by HUD:

Not Blocked

Activity Draw Block by HUD: Activity Draw Block Date by HUD:

Not Blocked

Block Drawdown By Grantee:

Not Blocked

National Objective:

Low/Mod: Benefit to low- and moderate-income persons/families

Total Budget:

•		
Grant Number	Total Budget	Most Impacted and Distressed Budget
B-17-DM-48-0001	\$ 0.00	\$ 0.00
B-18-DP-48-0001	\$ 0.00	\$ 0.00
<u>Total:</u>	<u>\$ 0.00</u>	<u>\$ 0.00</u>
Other Funds:	\$ 0.00	
Total:	\$ 0.00	

Benefit Report Type:

Direct (Households)

Ancillary Activities

Projected Beneficiaries	Total	Low	Mod	Low/Mod%
# Renter Households				0.0
# Owner Households				0.0
# of Households				0.0



Proposed budgets for organizations carrying out Activity:

Responsible OrganizationOrganization TypeProposed BudgetMilam CountyUnknown\$ 0.00

Location Description:

Activities shall take place in Milam County. Zip Codes 76511, 76518, 76519, 76520, 76523, 76556, 76557, 76567, 76577, 76578 and 77857.

Activity Description:

Milam County will provide a buyout program for residential dwellings affected by Hurricane Harvey. Assistance will be provided to homeowners who are located in a floodplain or reside in a repetitive flood area and who agree to relocate to outside the floodplain or a location of reduced flood risk. These activities will meet low to moderate income national objective.

Environmental Assessment	: EXEMPT		
Environmental Reviews:	None		
Activity Attributes:	None		
Activity Supporting Documents:		None	



Grantee Activity Number: LBAP SMID LMHI 20-066-002-

B957 AustinCounty-09092024135919

Activity Title: Buyout Program - Housing Incentives

Activity Type: Activity Status:

Housing incentives to encourage resettlement Cancelled

Project Number:9999

Restricted Balance

Projected Start Date: Projected End Date:

11/04/2019 10/31/2025

Project Draw Block by HUD: Project Draw Block Date by HUD:

Not Blocked

Activity Draw Block by HUD: Activity Draw Block Date by HUD:

Not Blocked

Block Drawdown By Grantee:

Not Blocked

National Objective:

Low/Mod: Benefit to low- and moderate-income persons/families

Total Budget:

Grant Number	Total Budget	Most Impacted and Distressed Budget
B-17-DM-48-0001	\$ 0.00	\$ 0.00
B-18-DP-48-0001	\$ 0.00	\$ 0.00
<u>Total:</u>	<u>\$ 0.00</u>	<u>\$ 0.00</u>
Other Funds:	\$ 0.00	
Total:	\$ 0.00	

Benefit Report Type:

Direct (Households)

Ancillary Activities

None

Projected Beneficiaries	Total	Low	Mod	Low/Mod%
# Renter Households				0.0
# Owner Households				0.0
# of Households				0.0

Projected Accomplishments Total



of Singlefamily Units
of Multifamily Units

of Housing Units

Proposed budgets for organizations carrying out Activity:

Responsible Organization Organization Proposed Budget

Austin County Local Government \$ 0.00

Location Description:

Activities shall take place in Austin County. Zip Codes 77418, 77452, 77473, 77474, 77485,78931, 78933, 78944 and 78950.

Activity Description:

Austin County will provide a buyout program for residential dwellings affected by Hurricane Harvey. Assistance will be provided to homeowners who are located in a floodplain or reside in a repetitive flood area and who agree to relocate to outside the floodplain or a location of reduced flood risk. These activities will meet low to moderate income national objective.

Environmental Reviews: None

Environmental Assessment: EXEMPT

Activity Attributes: None



Grantee Activity Number: LBAP SMID UN 20-066-002-

B957 AustinCounty HI-11022023163954

Activity Title: Buyout Program - Housing Incentives

Activity Type: Activity Status:

Housing incentives to encourage resettlement Cancelled

Project Number: Project Title:

9999 Restricted Balance

Projected Start Date: Projected End Date:

11/04/2019 10/31/2024

Project Draw Block by HUD: Project Draw Block Date by HUD:

Not Blocked

Activity Draw Block by HUD: Activity Draw Block Date by HUD:

Not Blocked

Block Drawdown By Grantee:

Not Blocked

National Objective:

Urgent Need: A community development need having a particular urgency because existing conditions pose a serious and immediate threat to the health and welfare of the community

Total Budget:

_		
Grant Number	Total Budget	Most Impacted and Distressed Budget
B-17-DM-48-0001	\$ 0.00	\$ 0.00
B-18-DP-48-0001	\$ 0.00	\$ 0.00
<u>Total:</u>	<u>\$ 0.00</u>	<u>\$ 0.00</u>
Other Funds:	\$ 0.00	
Total:	\$ 0.00	

Benefit Report Type:

Direct (Households)

Ancillary Activities

Projected Beneficiaries	Total	Low	Mod	Low/Mod%
# Renter Households				0.0
# Owner Households				0.0
# of Households				0.0



Projected Accomplishments	Pro	jected	Accom	plishme	nts
---------------------------	-----	--------	-------	---------	-----

of Singlefamily Units

of Multifamily Units

of Housing Units

Proposed budgets for organizations carrying out Activity:

Responsible Organization

Organization Type

Proposed Budget

Austin County

Local Government

Total

\$ 0.00

Location Description:

Activities shall take place in Austin County. Zip Codes 77418, 77452, 77473, 77474, 77485,78931, 78933, 78944 and 78950.

Activity Description:

Austin County will provide a buyout program for residential dwellings affected by Hurricane Harvey. Assistance will be provided to homeowners who are located in a floodplain or reside in a repetitive flood area and who agree to relocate to outside the floodplain or a location of reduced flood risk. These activities will meet the urgent need national objective.

Environmental Assessment: UNDERWAY

Environmental Reviews: None

Activity Attributes: None



Grantee Activity Number: LBAP SMID UN 20-066-026-

C215 MilamCounty RA-08072024121115

Activity Title: Buyout Program - Relocation Assistance

Activity Type: Activity Status:

Relocation payments and assistance Cancelled

Project Number:9999

Restricted Balance

Projected Start Date: Projected End Date:

02/05/2020 02/28/2025

Project Draw Block by HUD: Project Draw Block Date by HUD:

Not Blocked

Activity Draw Block by HUD: Activity Draw Block Date by HUD:

Not Blocked

Block Drawdown By Grantee:

Not Blocked

National Objective:

Low/Mod: Benefit to low- and moderate-income persons/families

Total Budget:

•		
Grant Number	Total Budget	Most Impacted and Distressed Budget
B-17-DM-48-0001	\$ 0.00	\$ 0.00
B-18-DP-48-0001	\$ 0.00	\$ 0.00
<u>Total:</u>	<u>\$ 0.00</u>	<u>\$ 0.00</u>
Other Funds:	\$ 0.00	
Total:	\$ 0.00	

Benefit Report Type:

Direct (Households)

Ancillary Activities

Projected Beneficiaries	Total	Low	Mod	Low/Mod%
# Renter Households				0.0
# Owner Households				0.0
# of Households				0.0



Proposed budgets for organizations carrying out Activity:

Responsible OrganizationOrganization TypeProposed BudgetMilam CountyUnknown\$ 0.00

Location Description:

Activities shall take place in Milam County. Zip Codes 76511, 76518, 76519, 76520, 76523, 76556, 76557, 76567, 76577, 76578 and 77857.

Activity Description:

Milam County will provide a buyout program for residential dwellings affected by Hurricane Harvey. Assistance will be provided to homeowners who are located in a floodplain or reside in a repetitive flood area and who agree to relocate to outside the floodplain or a location of reduced flood risk. These activities will meet low to moderate income national objective.

Environmental Assessment	: EXEMPT		
Environmental Reviews:	None		
Activity Attributes:	None		
Activity Supporting Documents:		None	



Grantee Activity Number: LBAP_SMID_UN_20-066-028-

C222 BastropCounty HI-11022023163922

Activity Title: Pending Cancellation

Activity Type: Activity Status:

Housing incentives to encourage resettlement Cancelled

Project Number:9999

Restricted Balance

Projected Start Date: Projected End Date:

02/05/2020 10/31/2024

Project Draw Block by HUD: Project Draw Block Date by HUD:

Not Blocked

Activity Draw Block by HUD: Activity Draw Block Date by HUD:

Not Blocked

Block Drawdown By Grantee:

Not Blocked

National Objective:

Urgent Need: A community development need having a particular urgency because existing conditions pose a serious and immediate threat to the health and welfare of the community

Total Budget:

Grant Number	Total Budget	Most Impacted and Distressed Budget
B-17-DM-48-0001	\$ 0.00	\$ 0.00
B-18-DP-48-0001	\$ 0.00	\$ 0.00
<u>Total:</u>	<u>\$ 0.00</u>	<u>\$ 0.00</u>
Other Funds:	\$ 0.00	
Total:	\$ 0.00	

Benefit Report Type:

Direct (Households)

Ancillary Activities

Projected Beneficiaries	Total	Low	Mod	Low/Mod%
# Renter Households				0.0
# Owner Households				0.0
# of Households				0.0



Projected Accomplishments

of Singlefamily Units

of Multifamily Units

of Housing Units

Proposed budgets for organizations carrying out Activity:

Responsible Organization

Organization Type

Proposed Budget

Bastrop County

Local Government

Total

\$ 0.00

Location Description:

Activities shall take place in Bastrop County. Zip Codes 78602, 78612, 78616, 78617, 78621, 78650, 78653, 78659, 78662, 78941, 78953 and 78957.

Activity Description:

Bastrop County will provide a buyout program for residential dwellings affected by Hurricane Harvey. Assistance will be provided to homeowners who are located in a floodplain or reside in a repetitive flood area and who agree to relocate to outside the floodplain or a location of reduced flood risk. These activities will meet the urgent need national objective.

Environmental Assessment: UNDERWAY

Environmental Reviews: None

Activity Attributes: None

Activity Supporting Documents: None

Action Plan History

version	Date
P-17-TX-48-HIM1 AP#27	04/14/2025
P-17-TX-48-HIM1 AP#26	01/30/2025
P-17-TX-48-HIM1 AP#25	10/29/2024
P-17-TX-48-HIM1 AP#24	07/30/2024
P-17-TX-48-HIM1 AP#23	04/30/2024
P-17-TX-48-HIM1 AP#22	01/29/2024
P-17-TX-48-HIM1 AP#21	10/27/2023
P-17-TX-48-HIM1 AP#20	07/28/2023
P-17-TX-48-HIM1 AP#19	04/27/2023
P-17-TX-48-HIM1 AP#18	01/27/2023
P-17-TX-48-HIM1 AP#17	10/31/2022



P-17-TX-48-HIM1 AP#16	07/29/2022
P-17-TX-48-HIM1 AP#15	04/29/2022
P-17-TX-48-HIM1 AP#14	01/28/2022
P-17-TX-48-HIM1 AP#13	10/29/2021
P-17-TX-48-HIM1 AP#12	07/29/2021
P-17-TX-48-HIM1 AP#11	05/04/2021
P-17-TX-48-HIM1 AP#10	01/25/2021
P-17-TX-48-HIM1 AP#9	10/22/2020
P-17-TX-48-HIM1 AP#8	07/29/2020
P-17-TX-48-HIM1 AP#7	04/29/2020
P-17-TX-48-HIM1 AP#6	03/04/2020
P-17-TX-48-HIM1 AP#5	01/28/2020
P-17-TX-48-HIM1 AP#4	10/30/2019
P-17-TX-48-HIM1 AP#3	07/30/2019
P-17-TX-48-HIM1 AP#2	06/06/2019
P-17-TX-48-HIM1 AP#1	04/30/2019

